

This electronic version (PDF) was scanned by the International Telecommunication Union (ITU) Library & Archives Service from an original paper document in the ITU Library & Archives collections.

La présente version électronique (PDF) a été numérisée par le Service de la bibliothèque et des archives de l'Union internationale des télécommunications (UIT) à partir d'un document papier original des collections de ce service.

Esta versión electrónica (PDF) ha sido escaneada por el Servicio de Biblioteca y Archivos de la Unión Internacional de Telecomunicaciones (UIT) a partir de un documento impreso original de las colecciones del Servicio de Biblioteca y Archivos de la UIT.

(ITU) نتاج تصوير بالمسح الضوئي أجراه قسم المكتبة والمحفوظات في الاتحاد الدولي للاتصالات (PDF)هذه النسخة الإلكترونية نقلاً من وثيقة ورقية أصلية ضمن الوثائق المتوفرة في قسم المكتبة والمحفوظات.

此电子版(PDF版本)由国际电信联盟(ITU)图书馆和档案室利用存于该处的纸质文件扫描提供。

Настоящий электронный вариант (PDF) был подготовлен в библиотечно-архивной службе Международного союза электросвязи путем сканирования исходного документа в бумажной форме из библиотечно-архивной службы МСЭ. International Telecommunication Union

FINAL ACTS WRC-07 WORLD RADIOCOMMUNICATION

CONFERENCE (GENEVA, 2007)





International Telecommunication Union

Radiocommunication Sector

International Telecommunication Union

FINAL ACTS WRC-07 WORLD RADIOCOMMUNICATION CONFERENCE (GENEVA, 2007)



ternational decommunication

Radiocommunication Sector

© ITU 2008

TABLE OF CONTENTS

FINAL ACTS

of the World Radiocommunication Conference

(WRC-2007)

Geneva, 2007

I

Preamble	XI
Final Protocol	XXVII
Declarations and reservations	XXXII
Additional declarations and reservations	LXI

Partial revision of the Radio Regulations

Articles

ARTICLE 2	Nomenclature	3
ARTICLE 4	Assignment and use of frequencies	4
ARTICLE 5	Frequency allocations	5
ARTICLE 9	Procedure for effecting coordination with or obtaining agreement of other administrations	57
ARTICLE 11	Notification and recording of frequency assignments	59
ARTICLE 15	Interferences	61
ARTICLE 16	International monitoring	62
ARTICLE 19	Identification of stations	63
ARTICLE 20	Service publications and online information systems	67
ARTICLE 21	Terrestrial and space services sharing frequency bands above 1 GHz	69
ARTICLE 22	Space services	72

ARTICLE 28	Radiodetermination services	75
ARTICLE 30	General provisions	76
ARTICLE 31	Frequencies for the global maritime distress and safety system (GMDSS)	77
ARTICLE 32	Operational procedures for distress communications in the global maritime distress and safety system (GMDSS)	78
ARTICLE 33	Operational procedures for urgency and safety communications in the global maritime distress and safety system (GMDSS)	90
ARTICLE 34	Alerting signals in the global maritime distress and safety system (GMDSS)	99
ARTICLE 41	Communications with stations in the maritime services	100
ARTICLE 47	Operator's certificates	101
ARTICLE 50	Working hours of stations	103
ARTICLE 51	Conditions to be observed in the maritime services	104
ARTICLE 52	Special rules relating to the use of frequencies	106
ARTICLE 54	Selective calling	111
ARTICLE 55	Morse radiotelegraphy	112
ARTICLE 56	Narrow-band direct-printing telegraphy	113
ARTICLE 57	Radiotelephony	114
ARTICLE 59	Entry into force and provisional application of the Radio Regulations .	115

Appendices

APPENDIX 1 (Rev.WRC-07): Classification of emissions and necessary bandwidths	119
APPENDIX 4 (Rev.WRC-07): Consolidated list and tables of characteristics for use i the application of the procedures of Chapter III	
APPENDIX 5 (Rev.WRC-07): Identification of administrations with which coord nation is to be effected or agreement sought under the provisions of Article 9	of

FA

Page

7 (Rev.WRC-07): Methods for the determination of the coordination area around an earth station in frequency bands between 100 MHz and	n in frequency bands between 100 MHz and	APPENDIX
105 GHz		
10 (Rev.WRC-07): Report of harmful interference	harmful interference 217	APPENDIX
13 (Rev.WRC-03): Distress and safety communications (non-GMDSS) 218	and safety communications (non-GMDSS) 218	APPENDIX
14 (Rev.WRC-07): Phonetic alphabet and figure code	alphabet and figure code 219	APPENDIX
 15 (Rev.WRC-07): Frequencies for distress and safety communications for the Global Maritime Distress and Safety System (GMDSS)		APPENDIX
16 (Rev.WRC-07): Documents with which stations on board ships and aircraft shall be provided 224		APPENDIX
17 (Rev.WRC-07): Frequencies and channelling arrangements in the high-frequency bands for the maritime mobile service 226	6 6 6	APPENDIX
18 (Rev.WRC-07): Table of transmitting frequencies in the VHF maritime mobile band 227		APPENDIX
19: Technical characteristics of emergency position-indicating radio- beacons operating on the carrier frequency 2182 kHz		APPENDIX
 30 (Rev.WRC-07): Provisions for all services and associated Plans and List for the broadcasting-satellite service in the frequency bands 11.7-12.2 GHz (in Region 3), 11.7-12.5 GHz (in Region 1) and 12.2- 12.7 GHz (in Region 2)	ing-satellite service in the frequency bands ion 3), 11.7-12.5 GHz (in Region 1) and 12.2-	APPENDIX
 30A (Rev.WRC-07): Provisions and associated Plans and List for feeder links for the broadcasting-satellite service (11.7-12.5 GHz in Region 1, 12.2-12.7 GHz in Region 2 and 11.7-12.2 GHz in Region 3) in the frequency bands 14.5-14.8 GHz and 17.3-18.1 GHz in Regions 1 and 3, and 17.3-17.8 GHz in Region 2	oadcasting-satellite service (11.7-12.5 GHz in GHz in Region 2 and 11.7-12.2 GHz in ency bands 14.5-14.8 GHz and 17.3-18.1 GHz	APPENDIX
 30B (Rev.WRC-07): Provisions and associated Plan for the fixed-satellite service in the frequency bands 4500-4800 MHz, 6725-7025 MHz, 10.70-10.95 GHz, 11.20-11.45 GHz and 12.75-13.25 GHz	y bands 4500-4800 MHz, 6725-7025 MHz,	APPENDIX
42 (Rev.WRC-07): Table of allocation of international call sign series	allocation of international call sign series	APPENDIX

Resolutions and Recommendations

List of Resolutions and Recommendations approved for deletion by WRC-07 314

Resolutions

RESOLUTION 18 (Rev.WRC-07): Relating to the procedure for identifying and announcing the position of ships and aircraft of States not parties to an armed conflict	319
RESOLUTION 26 (Rev.WRC-07): Footnotes to the Table of Frequency Allocations in Article 5 of the Radio Regulations	321
RESOLUTION 27 (Rev.WRC-07): Use of incorporation by reference in the Radio Regulations	324
RESOLUTION 49 (Rev.WRC-07): Administrative due diligence applicable to some satellite radiocommunication services	328
RESOLUTION 55 (Rev.WRC-07): Electronic submission of notice forms for satellite networks, earth stations and radio astronomy stations	334
RESOLUTION 63 (Rev.WRC-07): Protection of radiocommunication services against interference caused by radiation from industrial, scientific and medical (ISM) equipment	336
RESOLUTION 72 (Rev.WRC-07): World and regional preparations for world radio- communication conferences	338
RESOLUTION 80 (Rev.WRC-07): Due diligence in applying the principles embodied in the Constitution	340
RESOLUTION 86 (Rev.WRC-07): Implementation of Resolution 86 (Rev. Marrakesh, 2002) of the Plenipotentiary Conference	344
RESOLUTION 95 (Rev.WRC-07): General review of the Resolutions and Recommen- dations of world administrative radio conferences and world radiocommunication conferences	345
RESOLUTION 97 (WRC-07): Provisional application of certain provisions of the Radio Regulations as revised by WRC-07 and abrogation of certain resolutions and recommendations	347
RESOLUTION 122 (Rev.WRC-07): Use of the bands 47.2-47.5 GHz and 47.9- 48.2 GHz by high altitude platform stations in the fixed service and by other services	349

Page

RESOLUTION 143 (Rev.WRC-07): Guidelines for the implementation of high-density applications in the fixed-satellite service in frequency bands identified for these applications	353
RESOLUTION 144 (Rev.WRC-07): Special requirements of geographically small or narrow countries operating earth stations in the fixed-satellite service in the band 13.75-14 GHz	356
RESOLUTION 145 (Rev.WRC-07): Use of the bands 27.9-28.2 GHz and 31-31.3 GHz by high altitude platform stations in the fixed service	358
RESOLUTION 147 (WRC-07): Power flux-density limits for certain systems in the fixed-satellite service using highly-inclined orbits having an apogee altitude greater than 18000 km and an orbital inclination between 35° and 145° in the band 17.7-19.7 GHz	361
RESOLUTION 148 (WRC-07): Satellite systems formerly listed in Part B of the Plan of Appendix 30B (WARC Orb-88)	363
RESOLUTION 149 (WRC-07): Implementation of the decisions of WRC-07 relating to Appendix 30B to the Radio Regulations	365
RESOLUTION 212 (Rev.WRC-07): Implementation of International Mobile Telecom- munications in the bands 1885-2025 MHz and 2110-2200 MHz	368
RESOLUTION 221 (Rev.WRC-07): Use of high altitude platform stations providing IMT in the bands 1885-1980 MHz, 2010-2025 MHz and 2110-2170 MHz in Regions 1 and 3 and 1885-1980 MHz and 2110-2160 MHz in Region 2	370
RESOLUTION 222 (Rev.WRC-07): Use of the bands 1525-1559 MHz and 1626.5- 1660.5 MHz by the mobile-satellite service, and studies to ensure long-term spectrum availability for the aeronautical mobile-satellite (R) service	375
RESOLUTION 223 (Rev.WRC-07): Additional frequency bands identified for IMT	378
RESOLUTION 224 (Rev.WRC-07): Frequency bands for the terrestrial component of International Mobile Telecommunications below 1 GHz	382
RESOLUTION 225 (Rev.WRC-07): Use of additional frequency bands for the satellite component of IMT	387
RESOLUTION 231 (WRC-07): Additional allocations to the mobile-satellite service with particular focus on the bands between 4 GHz and 16 GHz	389

RESOLUTION 331 (Rev.WRC-07): Transition to the Global Maritime Distress and Safety System (GMDSS)	390
RESOLUTION 339 (Rev.WRC-07): Coordination of NAVTEX services	393
RESOLUTION 351 (Rev.WRC-07): Review of the frequency and channel arrange- ments in the HF bands allocated to the maritime mobile service contained in Appendix 17 with a view to improving efficiency through the use of new digital technology by the maritime mobile service	394
RESOLUTION 354 (WRC-07): Distress and safety radiotelephony procedures for 2182 kHz.	396
RESOLUTION 355 (WRC-07): Content, formats and periodicity of the maritime related service publications	402
RESOLUTION 356 (WRC-07): ITU maritime service information registration	404
RESOLUTION 357 (WRC-07): Consideration of regulatory provisions and spectrum allocations for use by enhanced maritime safety systems for ships and ports	406
RESOLUTION 413 (Rev.WRC-07): Use of the band 108-117.975 MHz by the aeronautical mobile (R) service	409
RESOLUTION 416 (WRC-07): Use of the bands 4400-4940 MHz and 5925- 6700 MHz by an aeronautical mobile telemetry application in the mobile service	412
RESOLUTION 417 (WRC-07): Use of the band 960-1164 MHz by the aeronautical mobile (R) service	415
RESOLUTION 418 (WRC-07): Use of the band 5091-5250 MHz by the aeronautical mobile service for telemetry applications	418
RESOLUTION 419 (WRC-07): Considerations for use of the band 5091-5150 MHz by the aeronautical mobile service for certain aeronautical applications	422
RESOLUTION 420 (WRC-07): Consideration of the frequency bands between 5000 and 5030 MHz for aeronautical mobile (R) service surface applications at airports	424
RESOLUTION 421 (WRC-07): Consideration of appropriate regulatory provisions for the operation of unmanned aircraft systems	426
RESOLUTION 517 (Rev.WRC-07): Introduction of digitally modulated emissions in the high-frequency bands between 3200 kHz and 26100 kHz allocated to the broadcasting service	428
RESOLUTION 525 (Rev WRC-07): Introduction of high-definition television systems	

RESOLUTION 525 (Rev.WRC-07): Introduction of high-definition television systems of the broadcasting-satellite service in the band 21.4-22.0 GHz in Regions 1 and 3 430

RESOLUTION 547 (Rev.WRC-07): Updating of the "Remarks" columns in the Tables of Article 9A of Appendix 30A and Article 11 of Appendix 30 of the Radio Regulations.	433
RESOLUTION 549 (WRC-07): Use of the frequency band 620-790 MHz for existing assignments to stations of the broadcasting-satellite service	434
RESOLUTION 550 (WRC-07): Information relating to the high-frequency broad- casting service	436
RESOLUTION 551 (WRC-07): Use of the band 21.4-22 GHz for broadcasting-satellite service and associated feeder-link bands in Regions 1 and 3	437
RESOLUTION 609 (Rev.WRC-07): Protection of aeronautical radionavigation service systems from the equivalent power flux-density produced by radionavigation-satellite service networks and systems in the 1164-1215 MHz frequency band	439
RESOLUTION 611 (WRC-07): Use of portion of the VHF band by the radiolocation service	441
RESOLUTION 612 (WRC-07): Use of the radiolocation service between 3 and 50 MHz to support high-frequency oceanographic radar operations	443
RESOLUTION 613 (WRC-07): Global primary allocation to the radiodetermination- satellite service in the frequency band 2483.5-2500 MHz (space-to-Earth)	445
RESOLUTION 614 (WRC-07): Use of the band 15.4-15.7 GHz by the radiolocation service	447
RESOLUTION 644 (Rev.WRC-07): Radiocommunication resources for early warning, disaster mitigation and relief operations	449
RESOLUTION 647 (WRC-07): Spectrum management guidelines for emergency and disaster relief radiocommunication	452
RESOLUTION 671 (WRC-07): Recognition of systems in the meteorological aids service in the frequency range below 20 kHz	456
RESOLUTION 672 (WRC-07): Extension of the allocation to the meteorological- satellite service in the band 7750-7850 MHz	458
RESOLUTION 673 (WRC-07): Radiocommunications use for Earth observation applications	460
RESOLUTION 703 (Rev.WRC-07): Calculation methods and interference criteria recommended by ITU-R for sharing frequency bands between space radiocommunication and terrestrial radiocommunication services or between space radio-communication services.	462

RESOLUTION 729 (Rev.WRC-07): Use of frequency adaptive systems in the MF and HF bands	464
RESOLUTION 734 (Rev.WRC-07): Studies for spectrum identification for gateway links for high-altitude platform stations in the range from 5850 to 7075 MHz	466
RECOLUTION 720 (Day WDC 07). Compatibility between the radio soften array corrige	

RESOLUTION 744 (Rev.WRC-07): Sharing between the mobile-satellite service (Earth-to-space) and the fixed and mobile services in the band 1 668.4-1 675 MHz	474
RESOLUTION 748 (WRC-07): Compatibility between the aeronautical mobile (R) service and the fixed-satellite service (Earth-to-space) in the band 5 091-5 150 MHz	476
RESOLUTION 749 (WRC-07): Studies on the use of the band 790-862 MHz by mobile applications and by other services.	478

RESOLUTION 750 (WRC-07): Compatibility between the Earth exploration-satellite service (passive) and relevant active services 480 RESOLUTION 751 (WRC-07): Use of the frequency band 10.6-10.68 GHz 484

RESOLUTION 752 (WRC-07): Use of the frequency band 36-37 GHz...... 487

RESOLUTION	753 (WRC	-07): Use	of the	band	22.55-23.15	GHz b	by the space	
research se	rvice							490

RESOLUTION 806 (WRC-07): Preliminary agenda for the 2015 World Radiocommunication Conference 503 RESOLUTION 901 (Rev.WRC-07): Determination of the orbital arc separation for

which coordination would be required be	etween two satellite networks operating in a	
space service not subject to a Plan		05

RESOLUTION 903 (Rev.WRC-07): Transitional measures for certain broadcasting-	
satellite/fixed-satellite service systems in the band 2500-2690 MHz	. 506

RESOLUTION 904 (WRC-07): Transitional measures for coordination between the mobile-satellite service (Earth-to-space) and the space research (passive) service in the band 1 668-1 668.4 MHz for a specific case	508
RESOLUTION 905 (WRC-07): Date of entry into force of certain provisions of the Radio Regulations relating to the non-payment of cost-recovery fees	510
RESOLUTION 906 (WRC-07): Submission of notices for terrestrial services to the Radiocommunication Bureau	512
RESOLUTION 950 (Rev.WRC-07): Consideration of the use of the frequencies between 275 and 3000 GHz	515
RESOLUTION 951 (Rev.WRC-07): Enhancing the international spectrum regulatory framework	517
RESOLUTION 953 (WRC-07): Protection of radiocommunication services from emissions by short-range radio devices	522
RESOLUTION 954 (WRC-07): Harmonization of spectrum for use by terrestrial electronic news gathering systems	524
RESOLUTION 955 (WRC-07): Consideration of procedures for free-space optical links	526
RESOLUTION 956 (WRC-07): Regulatory measures and their relevance to enable the introduction of software-defined radio and cognitive radio systems	527

Recommendations

RECOMMENDATION 206 (WRC-07): Consideration on the possible use of integrated mobile-satellite service and ground component systems in some frequency bands identified for the satellite component of International Mobile Telecommunications	531
RECOMMENDATION 207 (WRC-07): Future IMT systems	534
RECOMMENDATION 608 (Rev.WRC-07): Guidelines for consultation meetings established in Resolution 609 (Rev.WRC-07)	535
RECOMMENDATION 724 (WRC-07): Use by civil aviation of frequency allocations on a primary basis to the fixed-satellite service	537

PAGE LAISSEE EN BLANC INTENTIONNELLEMENT

PAGE INTENTIONALLY LEFT BLANK

Preamble

The World Radiocommunication Conference (Geneva, 2003) resolved, by Resolution **802** (WRC-03), to recommend to the ITU Council that a World Radiocommunication Conference be held in 2007 for a period of four weeks.

At its 2004 session, the Council resolved, by its Resolution 1227, that the Conference be convened in Geneva from 22 October to 16 November 2007, and established its agenda. The agenda, dates and place were approved by the required majority of the Member States of the Union.

The World Radiocommunication Conference (WRC-07) met in Geneva for the stipulated period and worked on the basis of the agenda approved by the Council. It adopted a revision of the Radio Regulations and Appendices thereto, as contained in these Final Acts.

In accordance with its agenda, the Conference also took other decisions that it considered necessary or appropriate, including the review and revision of existing Resolutions and Recommendations and the adoption of various new Resolutions and Recommendations as contained in these Final Acts.

The majority of the provisions revised by WRC-07, as contained in the revision of the Radio Regulations referred to in this Preamble, shall enter into force as from 1 January 2009; the remaining provisions shall apply as from the dates indicated in the Resolutions listed in Article **59** of the revised Radio Regulations.

The delegates signing the revision of the Radio Regulations contained in these Final Acts, which is subject to approval by their competent authorities, declare that, should a Member State of the Union make reservations concerning the application of one or more of the provisions of the revised Radio Regulations, no other Member State shall be obliged to observe that provision or those provisions in its relations with that particular Member State.

IN WITNESS WHEREOF, the delegates of the Member States of the International Telecommunication Union named below have, on behalf of their respective competent authorities, signed one copy of these Final Acts. In case of dispute, the French text shall prevail. This copy shall remain deposited in the archives of the Union. The Secretary-General shall forward one certified true copy to each Member State of the International Telecommunication Union.

For Afghanistan:

Syed Ahmad Shah SADAAT Nadershah ARIAN M. Abrahim ABBASY

For the Republic of Albania:

Alketa MUKAVELATI

For the People's Democratic Republic of Algeria:

Idriss JAZAIRY Cherif DJEDIAI Abdelkader IBRIR Abdelmalek HOUYOU

For the Federal Republic of Germany:

Gerold REICHLE Reiner LIEBLER

For the Principality of Andorra:

Jaume SALVAT FONT Xavier JIMENEZ-BELTRÁN

For the Republic of Angola:

Domingos Carlos OLIVEIRA Etelvino Inácio MORAIS

For the Kingdom of Saudi Arabia:

Mohammed Jamil A. MULLA Habeeb K. AL-SHANKITI Nasser K. AL-OTAIBI Khalid M.S. AL-AYED Sulaiman A. AL SAMNAN Mansur M. AL-OTAIBI Ibrahim S. AL MORSHED Fareed Y. KHASHOGGI Arif Talag AL MUTAIRI Abdulsalam A. AL-SHAIKH Mohammed F. AL-FURDAN Abdulaziz A. AL TUWAIJRI Abdullah S. AL-MEHAIMEED Tariq M. AL AMRI

For the Argentine Republic:

Carlos Eduardo CHHAB Juan Alberto MASCIOTRA Julián GARDELLA

For the Republic of Armenia:

Vruyr ARAKELYAN

For Australia:

Brenton Dale THOMAS

For Austria:

Walter C. MARXT Franz ZIEGELWANGER

For the Azerbaijani Republic:

Iltimas A. MAMMADOV

For the Kingdom of Bahrain:

Mohammed K. AL-KHALIFA

For the People's Republic of Bangladesh: Sohel RANA

For the Republic of Belarus:

Ivan Vasilyevich RAK

For Belgium:

Freddy BAERT Michael VANDROOGENBROEK

For the Republic of Benin:

Adrien DANDJINOU

For the Kingdom of Bhutan:

Jigme WANGDI

For the Republic of Bolivia:

Angélica NAVARRO Zandra RODRIGUEZ

For Bosnia and Herzegovina:

Bozo LJUBIC Jadranka KALMETA

For the Republic of Botswana:

Tshoganetso KEPALETSWE Cynthia JANSEN Tiro Setimela MOSINYI Thapelo MARUPING Thari Gilbert PHEKO

For the Federative Republic of Brazil: Clodoaldo HUGUENEY FILHO

For Brunei Darussalam: Hj Jailani HJ BUNTAR

For the Republic of Bulgaria:

Plamen VATCHKOV

For Burkina Faso:

Eléazar LANKOANDE Pousbilo OUEDRAOGO

For the Republic of Burundi:

Dieudonne KARASAVYE Joseph NSEGANA

For the Kingdom of Cambodia:

Khun Heng KHAY

For the Republic of Cameroon:

Francis NGANTCHA Melouta MEZOM André Bertrand MBOCK André le Sage FOGUIALA

For Canada:

Bruce A. GRACIE Robert W. MCCAUGHERN

For the Republic of Cape Verde:

Luís de JESUS RAMOS

For Chile:

Claudio PEZOA LIZAMA Héctor SOTO MIRANDA

For the People's Republic of China:

Shengli ZHANG Feibo XIE

For the Republic of Cyprus: Andronikos KAKKOURAS

For the Vatican City State:

Sandro PIERVENANZI Constantino PACIFICI Pier Vincenzo GIUDICI

For the Republic of Colombia:

Joaquín RESTREPO MEJIA

For the Union of the Comoros:

Charikane BOUCHRANE

For the Republic of the Congo:

Cyprien MOPENZA Alain Bernard EWENGUE Jean MAKOUNDOU

For the Republic of Korea:

Yoo-Jong SONG

For Costa Rica:

Gustavo MIRANDA NIETO Max VARGAS MORA José Antonio ALPIZAR MORALES

For the Republic of Côte d'Ivoire:

Jean-Baptiste YAO KOUAKOU Nakala KONE Alexis Koffi KOUMAN Simon KOFFI Bi Zeoua TAH

For the Republic of Croatia:

Kreso ANTONOVIC Ivancica SAKAL

For Cuba:

Carlos MARTÍNEZ ALBUERNE Hugo FERNÁNDEZ MAC BEATH

For Denmark:

Per CHRISTENSEN Peter Marlau KNUDSEN Henning ANDERSEN

For the Republic of Djibouti:

Mohamed HOUSSEIN ALI

For the Dominican Republic:

Rafael FERNÁNDEZ Javier GARCÍA

For the Arab Republic of Egypt:

Amr BADAWI Salah EL WARDANI Sayed I. GHARBAWI El Sayed AZZOUZ Mohamed SOLIMAN Wael SAYED Omar HOSNY Amr ASHOUR Mohamed SHOIER

For the Republic of El Salvador:

Saúl VÁSQUEZ

For the United Arab Emirates:

Nasser BIN HAMMAD Tariq AL AWADHI Naser AL RASHEDI

For Ecuador:

Jaime Hernán GUERRERO RUÍZ

For Spain:

Antonio FERNÁNDEZ PANIAGUA Ángel DIEZ de FRUTOS Luiz SANZ GADEA Javier RIESGO ALONSO

For the Republic of Estonia:

Priit SOOM

For the United States of America:

Richard M. RUSSELL

For the Russian Federation:

Valery N. BUGAENKO

For Finland:

Margit HUHTALA

For France:

Arnaud MIQUEL

For the Gabonese Republic:

Rigobert IKAMBOUAYAT-NDEKA Stanislas OKOUMA LEKHOUYI Bernard LIMBONDZI Jean-Jacques MASSIMA-LANDJI Jacques EDANE NKWELE Francis IMOUNGA Jules LEGNONGO

For the Republic of the Gambia:

Rodine S. RENNER

For Georgia:

Sergo SHAVGULIDZE Mikheil GOTOSHIA Zaza GONJIASHVILI

For Ghana:

Philip A. BROCK Florence MARTEY Stephen D. ADUAMA Prince B. BOATENG Kwame A. MFOAMFO Seth Afotey ODAI

For Greece:

Nissim BENMAYOR George DROSSOS Eirini ATHANASSIOU Spyros CHATZILOIZOS

For the Republic of Guatemala:

Marco A. ESCALANTE HERRERA

For the Republic of Guinea:

Oumar A. Aziz BARRY Habib TALL

For the Republic of Guinea-Bissau:

Pedrinho SÁ

For the Republic of Haiti:

Frantz DORSAINVILLE

For the Republic of Hungary:

László ZEKE

For the Republic of India:

Sridhara KASA Ashok CHANDRA A. BHASKARANARAYANA P. MEHRA Har Ravinder SINGH S.M. SHARMA V.K. PANT Ashok KUMAR Srinivasan SAYEENATHAN Santokh SINGH

For the Republic of Indonesia:

Makarim WIBISONO Basuki Yusuf ISKANDAR Ikhsan BAIDIRUS I Gusti A. WESAKA PUJA

For the Islamic Republic of Iran:

Mahmoud KHOSRAWI Saeid MAHDIYOUN Taghi SHAFIEE

For the Republic of Iraq:

Hayam AL-YASIRI Kassim M. JASSIM Baha AL-HASSANI

For Ireland:

John A. C. BREEN Rory HINCHY Jim CONNOLLY Samuel E. RITCHIE

For Iceland:

Hördur R. HARDARSON

For the State of Israel:

Shaul KATZ Henry MEYERHOFF

For Italy:

Francesco AGELLO

For Jamaica:

Delroy A. BROWN

For Japan:

Ichiro FUJISAKI

For the Hashemite Kingdom of Jordan:

Mamoun BALQAR Moh'd Alwathiq SHAQRAH Khalid AL-HMOUD Hisham ATOUM Tamer AZAB Sufian MAHMOUD

For the Republic of Kazakhstan:

K. B. YESSEKEYEV

For the Republic of Kenya:

Shadrack WESECHERE Stanley K. KIBE Patrick AMOGOLA Daniel OBAM

For the State of Kuwait:

Hameed H. ALQATTAN Sameera B. MOHAMMAD Ahmad M. ALHAJ Jamal B. ALHASAWI Tareq A. ALSAIF

For the Kingdom of Lesotho:

Anthony M. MARUPING Tlali MANOSA

For the Republic of Latvia:

Vjaceslavs VOGOLENOKS Inars JEKABSONS Gunnars POSTNIEKS Juris VALENIEKS

For the Former Yugoslav Republic of Macedonia:

Liljana DENKOVSKA Dimitar BUKOVALOV

For Lebanon:

Maurice GHAZAL

For the Principality of Liechtenstein:

Kurt BÜHLER

For the Republic of Lithuania:

Romualdas LEONAVICIUS

For Luxembourg:

Roland THURMES

For the Republic of Madagascar:

Aimé MARCEL Rochel RAKOTONARIVO

For Malaysia:

Halim MAN

For the Republic of Maldives:

Ilyas AHMED

For the Republic of Mali:

Modibo CAMARA Sékou COULIBALY Ibrahim Belco MAÏGA Bangaly Fodé TRAORÉ

For Malta:

Victor CAMILLERI Adrian GALEA Joanna FORMOSA BORG Lawrence SCIBERRAS

For the Kingdom of Morocco:

Mustapha BESSI Sana ZAIRI Abderrahim KHAFAJI Adil ARAMJA

For the Republic of the Marshall Islands:

Richard M. RUSSELL

For the Islamic Republic of Mauritania:

Mohamed V. OULD TABOU Cheikh MINT M. ELHAFEDH

For Mexico:

Carlos A. MERCHÁN ESCALANTE Reynaldo G. BUSTAMANTE Fernando C. VALDERRÁBANO Arturo ROMO RICO

For the Federated States of Micronesia:

Jolden J. JOHNNYBOY

For the Republic of Moldova:

Pavel BUCEATCHI

For the Principality of Monaco:

Robert FILLON

For Mongolia:

Luvsanchimed BANZRAGCH

For the Republic of Montenegro:

Vesna JOKIC Ana VUKCEVIC

For the Republic of Mozambique:

Luís REGO Hilário TAMELE

For the Union of Myanmar:

Nyunt SWE Thant SIN

For the Republic of Namibia:

Barthos HARA-GAEB

For Nepal:

Sohan B. NYACHAYON Dinesh K. SHARMA Kumar J. KARKI

For the Republic of the Niger:

Abdoulkarim SOUMAILA

For the Federal Republic of Nigeria:

Festus Yusufu N. DAUDU Kilyobas N. BINGA Augustine K. NWAULUNE Adekunle J. ADEGUNLOYE Edwin Chukwuka ANEKE Mallam Kamaruddeen MUSA

For Norway:

Geir Jan SUNDAL

For New Zealand:

David KERSHAW Bruce EMIRALI Alex ORANGE Alan JAMIESON Peter LAKE Ian GOODWIN

For the Sultanate of Oman:

Saud Bin S. AL-NABHANI

For the Republic of Uganda:

Jonas M. BANTULAKI Patrick MASAMBU Patrick MWESIGWA Geoffrey SENGENDO Joanita NAMPEWO

For the Republic of Uzbekistan:

Mayram KHALMURATOVA

For the Islamic Republic of Pakistan:

Mudassar HUSSAIN Mohammad K. NOOR

For the Republic of Panama:

Juan A. CASTILLERO C.

For Papua New Guinea:

Kila GULO-VUI

For the Republic of Paraguay:

Carmelo RUGGILO CASTRO Miki SAITO Luis ESCOBAR

For the Kingdom of the Netherlands:

Fokko BOS Chris VAN DIEPENBEEK

For the Republic of the Philippines:

Ruel Villa CANOBAS Pricilla F. DEMITION

For the Republic of Poland:

Jacek LOSIK Krzysztof SLOMCZYNSKI

For Portugal:

Maria Luísa MENDES Jaime A. AFONSO

For the State of Qatar:

Abdulla AL-DOSARI Yousuf ALKUBAISI

For the Syrian Arab Republic:

Nazem BAHSAS Nabil KISRAWI Naseeb IMAD Nabil EL-DEBS Moustafa AJENEH Mohammed HASSAN Nizar HAMED

For the Democratic Republic of the Congo:

Anaclet KABEMBA KALAMBAY Delphin MUTEBA LUTANDA Pierre LUNDULA DIMANDJA

For the Kyrgyz Republic:

Orozobek KAIYKOV

For the Democratic People's Republic of Korea: Yong Il RI

For the Slovak Republic: Anton SMITKA

For the Czech Republic: Pavel DVORÁK

For Romania:

Zoltán SOMODI

For the United Kingdom of Great Britain and Northern Ireland:

Michael GODDARD Stephen BOND

For the Republic of Rwanda:

Diogène MUDENGE Abraham MAKUZA Francis NGABO

For the Republic of San Marino:

Michele GIRI

For the Republic of Senegal:

Makhtar FALL Cheikh Ahmadou T. TOURÉ Khalilou NIANE Pape Ciré CISSÉ

For the Republic of Serbia:

Slobodan LAKETA Momcilo SIMIC Branko BERIC Slavenko RASAJSKI Natalija VARAGIC Marica BUDISIN

For the Republic of Seychelles:

George AH-THEW

For the Republic of Singapore:

Choon Sai LIM Yuk Min LIM Teo JASON

For the Republic of Slovenia:

Matjaz JANSA

For the Republic of the Sudan:

Mustafa ABDELHAFIZ Elfadul GALALELDIN G. Awad KHALAF ALLA

For the Democratic Socialist Republic of Sri Lanka:

R.G.H.K. RANATUNGA

For the Republic of South Africa:

Lyndall F. SHOPE-MAFOLE Rosey SEKESE Ingrid PONI Peter ZIMRI

For Sweden:

Marianne TRESCHOW Jan-Erik LEIJERKRANS Anders FREDERICH

For the Confederation of Switzerland:

Philippe HORISBERGER Dirk-Oliver VON DER EMDEN

For the Republic of Suriname:

Jettie OLFF

For the Kingdom of Swaziland:

Jabulani SIMELANE Vusigama KHUMALO

For the United Republic of Tanzania:

John S. NKOMA Elizabeth M. NZAGI Joseph S. KILONGOLA Johannes A.K. MAGESA Charles THOMAS Joel D. CHACHA

For the Republic of Chad:

Guirdona MOGALBAYE

For Thailand:

Totsaporn GETU-ADISORN Nantakiat SUTHITHAM Srisuda PROMMANUWAT Nattawut ARD-PARU Worapat PATRAM Puttachad SANSRIMAHACHAI Amporn DEELERDCHAROEN Monson SONGSANG Pranot PAJONGSILVIVAT Nopadol LHAOSANGDHAM Choosit KUPTAVIWAT Pongsak NGAMMITSOMBOON

For the Togolese Republic:

Palouki MASSINA Sodéglan MAWOUKO GABA

For Tunisia:

Mohamed BONGUI Lilia ESSOUSSI Meherzia EL OUNI

For Turkey:

Tayfun ACARER

For Ukraine:

Petro YATSUK Olena ULASENKO

For the Eastern Republic of Uruguay:

Alicia FERNÁNDEZ

For the Bolivarian Republic of Venezuela:

María Dolores PEÑA

For the Socialist Republic of Viet Nam:

Doan Quang HOAN

For the Republic of Yemen:

Abdulqader IBRAHIM Abdulhameed S. ALI HAIDARAH Abdulhafidh AL-BUTHIGI Abdullah M. Yeslm BIN SAAD

For the Republic of Zambia:

Patrick M. MUTIMUSHI

For the Republic of Zimbabwe:

Charles M. SIBANDA

Final Protocol

List of countries in alphabetical order giving the number(s) of their declarations and reservations:

Albania (Republic of) (82)

Algeria (People's Democratic Republic of) (106)

Angola (Republic of) (17, 49)

Argentine Republic (41)

Armenia (Republic of) (47)

Australia (29, 92)

Austria (10, 82)

Azerbaijani Republic (47, 98)

Bahrain (Kingdom of) (15, 16, 85)

Belarus (Republic of) (44, 47)

Belgium (10)

Benin (Republic of) (84)

Bhutan (Kingdom of) (42)

Botswana (Republic of) (56)

Brazil (Federative Republic of) (32)

Brunei Darussalam (37)

Bulgaria (Republic of) (4, 10, 82, 92)

Burkina Faso (81)

Burundi (Republic of) (103)

Cambodia (Kingdom of) (100)

Cameroon (Republic of) (94)

Canada (58, 77, 78, 87)

Chile (83)

China (People's Republic of) (62)

Colombia (Republic of) (74)

Costa Rica (31)

XXVIII

Côte d'Ivoire (Republic of) (24)

Croatia (Republic of) (80, 82, 89, 92)

Cuba (71)

Cyprus (Republic of) (10, 55, 82, 92)

Czech Republic (10, 82, 92)

Democratic People's Republic of Korea (9)

Denmark (10, 82, 92)

Djibouti (Republic of) (88)

Dominican Republic (11)

Egypt (Arab Republic of) (90)

Estonia (Republic of) (10, 82)

Finland (10, 82)

France (10, 75, 82, 92)

Gabonese Republic (19)

Georgia (47, 82)

Germany (Federal Republic of) (10, 80, 82, 92)

Ghana (53)

Greece (10, 82, 92)

Guatemala (Republic of) (43)

Hungary (Republic of) (10, 51, 82, 92)

Iceland (2, 82)

India (Republic of) (28)

Indonesia (Republic of) (33)

Iran (Islamic Republic of) (21, 101)

Iraq (Republic of) (85)

Ireland (10, 82, 92)

Israel (State of) (64, 86)

Italy (10, 104)

Japan (36, 92)

- Kenya (Republic of) (14)
- Korea (Republic of) (68)
- Kuwait (State of) (57, 85)
- Kyrgyz Republic (47)
- Latvia (Republic of) (10, 92, 99)
- Lebanon (85)
- Lesotho (Kingdom of) (79)
- Liechtenstein (Principality of) (2, 82, 92)
- Lithuania (Republic of) (10, 82, 92)
- Luxembourg (10, 80, 82, 92)
- Malaysia (50)
- Mali (Republic of) (35)
- Malta (10, 66, 80, 82, 92)
- Marshall Islands (Republic of the) (92, 96)
- Mauritania (Islamic Republic of) (46)
- Mexico (39)
- Moldova (Republic of) (47, 82)
- Mongolia (38)
- Montenegro (Republic of) (70, 80, 82)
- Morocco (Kingdom of) (72)
- Mozambique (Republic of) (18)
- Myanmar (Union of) (5)
- Namibia (Republic of) (69)
- Netherlands (Kingdom of the) (10, 80, 82, 92)
- New Zealand (34, 92)
- Niger (Republic of) (91)
- Nigeria (Federal Republic of) (23)
- Norway (2, 82, 92)
- Oman (Sultanate of) (59)

XXX

- Papua New Guinea (73, 102)
- Paraguay (Republic of) (1)
- Philippines (Republic of the) (97)
- Poland (Republic of) (10, 82, 92)
- Portugal (10, 80, 82, 92)
- Qatar (State of) (61)
- Romania (10)
- Russian Federation (47)
- Rwanda (Republic of) (60)
- San Marino (Republic of) (13)
- Saudi Arabia (Kingdom of) (30, 85)
- Serbia (Republic of) (82)
- Senegal (Republic of) (25)
- Singapore (Republic of) (7)
- Slovak Republic (10, 82, 92)
- Slovenia (Republic of) (10, 82, 92)
- South Africa (Republic of) (26)
- Spain (10, 20, 82)
- Sudan (Republic of the) (65, 85)
- Sweden (10, 82, 92)
- Switzerland (Confederation of) (48, 82, 92)
- Syrian Arab Republic (63, 85)
- Tajikistan (Republic of) (47)
- Tanzania (United Republic of) (52)
- Thailand (105)
- Togolese Republic (27)
- Turkey (22, 80, 92, 93)
- Uganda (Republic of) (45)
- Ukraine (47, 92)

United Arab Emirates (67, 85)

United Kingdom of Great Britain and Northern Ireland (10, 80, 82, 92)

United States of America (76, 77, 78, 92, 95)

Uruguay (Eastern Republic of) (3)

Uzbekistan (Republic of) (47)

Vatican City State (40, 80)

Venezuela (Bolivarian Republic of) (12)

Viet Nam (Socialist Republic of) (6)

Zambia (Republic of) (8)

Zimbabwe (Republic of) (54)

PAGE LAISSEE EN BLANC INTENTIONNELLEMENT

PAGE INTENTIONALLY LEFT BLANK

Declarations and reservations*

FA

At the time of the signing of the Final Acts of the World Radiocommunication Conference (Geneva, 2007), the undersigned delegates take note of the following declarations and reservations made by signatory delegations:

For the Republic of Paraguay:

In signing the Final Acts of the World Radiocommunication Conference (Geneva, 2007), the delegation of the Republic of Paraguay declares that it reserves for its Government the right:

- to take any action it considers necessary to safeguard its interests, should other Members of the International Telecommunication Union fail in any way to observe the Final Acts, the Annexes thereto and the Radio Regulations, or should reservations by other Members jeopardize the proper functioning of its telecommunication services or its full sovereign rights;
- to formulate, under the Vienna Convention on the Law of Treaties of 1969, additional declarations or reservations to these Final Acts at any time it sees fit between the date of the signature and the date of the possible ratification of the international instruments constituting these Final Acts.

2

Original: English

For Iceland, the Principality of Liechtenstein and Norway:

The delegations of the above-mentioned Member States of the European Economic Area declare that the above-mentioned Member States of the European Economic Area will apply the revision of the Radio Regulations adopted at this Conference in accordance with their obligations under the Treaty establishing the European Economic Area.

3

For the Eastern Republic of Uruguay:

In signing the Final Acts of the World Radiocommunication Conference (Geneva, 2007), the delegation of the Eastern Republic of Uruguay declares that it reserves for its Government the right:

- to take any action it considers necessary to safeguard its interests, should other Members of the International Telecommunication Union fail in any way to observe the Final Acts, the Annexes thereto and the Radio Regulations, or should reservations by other Members jeopardize the proper functioning of its telecommunication services or its full sovereign rights;

1

Original: Spanish

Original: Spanish

^{*} Note by the Secretary-General: The texts of the Final Protocol are shown in the chronological order of their deposit.

- to make additional reservations, under the Vienna Convention on the Law of Treaties of 1969, to the Final Acts of the World Radiocommunication Conference (Geneva, 2007) at any time it sees fit between the date of the signature and the date of the possible ratification of the international instruments constituting these Final Acts.

4

For the Republic of Bulgaria:

In signing the Final Acts of the World Radiocommunication Conference (Geneva, 2007), the delegation of the Republic of Bulgaria reserves for its Government the right to take such action as it may consider necessary to safeguard its interests should any Member of the Union fail to comply with the provisions of the Final Acts adopted by the Conference or should reservations by other countries jeopardize the proper operation of its telecommunication services.

5

For the Union of Myanmar:

The delegation of the Union of Myanmar to the World Radiocommunication Conference (WRC-07), reserves the right of its Government to take any action that it deems necessary to safeguard its interests should any Member or Members of the International Telecommunication Union fail, in any way, to comply with the Final Acts of this Conference and the Annexes attached thereto, or should any of the reservations made by other Members jeopardize its telecommunication services or infringe its national sovereignty.

6

For the Socialist Republic of Viet Nam:

In signing the Final Acts of the World Radiocommunication Conference (Geneva, 2007), the delegation of the Socialist Republic of Viet Nam reserves for its Government the right to take any measures and actions as it might deem necessary to safeguard its interests if another Member of the International Telecommunication Union should in any way fail to respect the conditions specified in the Final Acts or if the reservation or declaration made by any Members of the Union should be prejudicial to the operation of telecommunication/information and communication technology services of Viet Nam or infringe fundamental principles of laws and public order of Viet Nam.

The delegation of Viet Nam further declares that it reserves for its Government the right to make any declaration or reservation at any time.

7

For the Republic of Singapore:

The delegation of the Republic of Singapore reserves for its Government the right to take any action it considers necessary to safeguard its interests should any Member of the Union fail in any way to comply with the requirements of the Final Acts of the World Radiocommunication Conference (Geneva, 2007), or should reservations by any Member of the Union jeopardize the Republic of Singapore's telecommunication services, affect its sovereignty or lead to an increase in its contributory share towards defraying the expenses of the Union.

Original: English

Original: English

Original: English

Original: English

English

XXXV

For the Republic of Zambia:

In signing the Final Acts of the World Radiocommunication Conference (Geneva, 2007), the delegation of the Republic of Zambia reserves the right for its Government to take any action and preservation measures it deems necessary to safeguard its national interest should any Member State in any way fail to comply with the provisions of the Radio Regulations, the Constitution and Convention of the International Telecommunication Union and Resolutions of the World Radiocommunication Conference (Geneva, 2007), directly or indirectly affect its sovereignty or be in contravention to the Constitution, Laws and Regulations of the Republic of Zambia as a party to other treaties and conventions and any principles of international law.

9

FA

8

For the Democratic People's Republic of Korea:

In signing the Final Acts of the World Radiocommunication Conference (Geneva, 2007), the delegation of the Democratic People's Republic of Korea reserves for its Government the right to take any measures it might deem necessary to protect its interest, should any Member State of the Union fail to abide by the provisions of these Final Acts or comply with them or should reservations, made by other countries, jeopardize the efficient operation of its telecommunication services.

10

Original: English/ Spanish/ French

For the Federal Republic of Germany, Austria, Belgium, the Republic of Bulgaria, the Republic of Cyprus, Denmark, Spain, Republic of Estonia, Finland, France, Greece, the Republic of Hungary, Ireland, Italy, the Republic of Latvia, the Republic of Lithuania, Luxembourg, Malta, the Kingdom of the Netherlands, the Republic of Poland, Portugal, the Slovak Republic, the Czech Republic, Romania, the United Kingdom of Great Britain and Northern Ireland, the Republic of Slovenia, Sweden:

The delegations of the Member States of the European Union declare that the Member States of the European Union will apply the revision of the Radio Regulations adopted at this Conference in accordance with their obligations under the EC Treaty.

11

Original: Spanish

For the Dominican Republic:

In signing the Final Acts of the World Radiocommunication Conference (Geneva, 2007), the delegation of the Dominican Republic:

reserves for its Administration the right to take any measures it may consider necessary, in a) conformity with its domestic law and with international law, to safeguard its interests should any other Member of the Union fail to respect the Final Acts, or enter reservations that may jeopardize the operation of telecommunication services within its territory;

Original: English b) reserves as well the right to amend the foregoing reservations and declarations and to enter further reservations or declarations at the time of depositing with the International Telecommunication Union its consent to be bound by the revisions to the Radio Regulations adopted by the World Radiocommunication Conference (Geneva, 2007).

12

Original: Spanish

For the Bolivarian Republic of Venezuela:

The delegation of the Bolivarian Republic of Venezuela reserves for its Government the right to take such action as it may consider necessary to safeguard its interests should another Member State of the International Telecommunication Union fail in any way to comply with the provisions of these Final Acts or should reservations entered by any other country be prejudicial to or liable in any way to have an adverse effect on the operation of its telecommunication services.

13

Original: English

For the Republic of San Marino:

In signing the Final Acts of the World Radiocommunication Conference (Geneva, 2007), the delegation of the Republic of San Marino declares that it reserves for its Government the right:

- 1 to take any action and preservation measures it deems necessary should the consequences of reservations by any Member State put in danger San Marino's radiocommunication services or affect its sovereignty to comply with the provisions of the Final Acts, the Annexes thereto or the Radio Regulations;
- 2 to express declarations or reservations with respect to the Final Acts of the World Radiocommunication Conference (Geneva, 2007) at the time of deposit of the corresponding instruments of ratification with the International Telecommunication Union.

14

Original: English

For the Republic of Kenya:

The delegation of the Republic of Kenya to the WRC-07 herewith declares on behalf of its Government and on behalf of the powers conferred on it:

- 1 that it reserves the right of its Government to take any action it may consider necessary to safeguard and protect its interests should any Member fail to comply as required with the provisions in the Final Acts and Annexes thereto adopted by this Conference;
- 2 that the Government of the Republic of Kenya does not accept responsibility for consequences arising out of the reservations made by Members of the Union.

FA

For the Kingdom of of Bahrain:

In signing the Final Acts of the World Radiocommunication Conference (Geneva, 2007), the delegation of the Kingdom of Bahrain reserves for its Government the right to take any actions and measures it deems necessary to protect its interests should any Member State of the International Telecommunication Union (ITU) fail to respect fully the provisions and Resolutions of the Final Acts or to comply with them, or should reservations by any Member State jeopardize in any way the telecommunications service of the Kingdom of Bahrain.

For the Kingdom of of Bahrain:

The delegation of the Kingdom of Bahrain to the World Radiocommunication Conference (Geneva, 2007), declares that the signature and possible ratifications by its Government of the Final Acts of this Conference shall not be valid for the ITU Member under the name of "Israel", and in no way whatsoever implies its recognition by its Government to this Member.

17

For the Republic of Angola:

In signing the Final Acts of the World Radiocommunication Conference (WRC-07) for dealing with frequency allocations in certain parts of the spectrum, the delegation of the Republic of Angola states the intention of its Administration to comply with the provisions of the Final Acts of the Conference without prejudice to the Republic of Angola's sovereign right to safeguard and protect its broadcasting, telecommunication and other services from any Member failing to comply with the provisions of the Radio Regulations as revised by this Conference, particularly new allocations made by this Conference on the condition of causing no harmful interference to existing services.

18

In signing the Final Acts of the World Radiocommunication Conference (WRC-07) for dealing with frequency allocations in certain parts of the spectrum, the delegation of the Republic of Mozambique states the intention of its Administration to comply with the provisions of the Final Acts of the Conference without prejudice to the Republic of Mozambique's sovereign right to safeguard and protect its broadcasting, telecommunication and other services from any Member failing to comply with the provisions of the Radio Regulations as revised by this Conference, particularly new allocations made by this Conference on the condition of causing no harmful interference to existing services.

Original: English

Original: English

XXXVII

Original: English

Original: English

For the Republic of Mozambique:

16

XXXVIII

Original: French

For the Gabonese Republic:

In signing the Final Acts of the ITU World Radiocommunication Conference, held in Geneva (Switzerland) from 22 October to 16 November 2007, the delegation of the Gabonese Republic reserves for its Government the right:

- 1 to take any necessary measures to safeguard its interests should certain Member States fail, in any way, to comply with the provisions of the Radio Regulations of the International Telecommunication Union or the instruments of amendment adopted by the World Radiocommunication Conference (Geneva, 2007), or should the reservations made by other Member States during this Conference be such as to jeopardize the proper functioning of its telecommunication services;
- 2 to accept or not any financial consequences that may arise from such reservations;
- 3 to enter any additional reservations it may deem necessary until such time as the instruments of ratification are deposited.

20

Original: Spanish

For Spain:

- 1 The delegation of Spain declares on behalf of its Government that it reserves for the Kingdom of Spain the right, in accordance with the Vienna Convention on the Law of Treaties of 23 May 1969, to express reservations to the Final Acts adopted by this Conference until such time as, in accordance with Article 54 of the Constitution of the International Telecommunication Union, it consents to be bound by the revision to the Radio Regulations contained in those Final Acts.
- 2 The delegation of Spain declares on behalf of its Government that "country" in any reference in the Radio Regulations and in the Resolutions and Recommendations adopted by this Conference, as subject to rights and obligations, will be understood only as constituting a sovereign State.

21

Original: English

For the Islamic Republic of Iran:

In the Name of God, the Compassionate, the Merciful.

In signing the Final Acts of the World Radiocommunication Conference (Geneva, 2007), the delegation of the Islamic Republic of Iran formally declares that:

- 1 The delegation of the Islamic Republic of Iran reserves for its Government the right to take any action as it may consider necessary to safeguard its interests should they be affected by decisions taken at this Conference, or by failure on the part of any other country or administration in any way to comply with the provisions of the instruments amending the Constitution and Convention of the International Telecommunication Union, or the Annexes or Protocols and Regulations attached thereto, or the Final Acts of this Conference, or should the reservations, declarations or additional reservations and declarations by other countries or administrations jeopardize the proper and efficient operation of its telecommunication services, or infringe the full exercise of the sovereign rights of the Islamic Republic of Iran.
- 2 The delegation of the Islamic Republic of Iran reserves for its Government the right to make additional reservations when ratifying the Final Acts of this Conference.

English

22

Original:

For Turkey:

In signing the Final Acts of the World Radiocommunication Conference (Geneva, 2007), the delegation of Turkey reserves the rights of its Government to take any measures which it deems necessary to protect its interests on the decision taken by the Conference in modifying, amending, deleting and adding provisions, footnotes, tables, Resolutions and Recommendations in the Radio Regulations, should any Member of the Union fail, in any way, to comply with the provisions of the Final Acts, Annexes and the Radio Regulations thereto, in using its existing services and introducing new services for space, terrestrial and other applications or should any reservation made by other Members jeopardize the proper operation of its telecommunication services.

The delegation of Turkey further reserves the rights of its Government to make additional declarations or reservations as may be necessary when depositing its instruments of ratification of the Final Acts of the World Radiocommunication Conference (Geneva, 2007).

23

Original: English

For the Federal Republic of Nigeria:

In signing the Final Acts of the World Radiocommunication Conference (WRC-07) held in Geneva, Switzerland from 22 October to 16 November, 2007, the delegation on behalf of the Administration of the Federal Republic of Nigeria declares as follows:

- that, it acknowledges the need for the development of radiocommunication services and networks worldwide as a means of enhancing sustainable development in the interest of humanity and the environment;
- b) that, the Administration of the Federal Republic of Nigeria reserves the right to take any action it considers necessary to safeguard its interest and in particular its existing and planned radiocommunication services and networks should a Member of the Union not comply with the provisions of the Final Acts of this Conference in such a way that it affects the proper functioning of the radiocommunication systems, services and networks;
- c) further, the Administration of the Federal Republic of Nigeria reserves the right to make additional declarations and reservations at the time of its notification to the ITU of its ratification of these Final Acts.

24

Original: French

For the Republic of Côte d'Ivoire:

In signing the Final Acts of the World Radiocommunication Conference (Geneva, 2007), the Republic of Côte d'Ivoire declares:

1 that it reserves for its Government the right to take any measures it may deem necessary to safeguard its interests should any Member State of the International Telecommunication Union fail, in any way, to comply with or apply the provisions of the Radio Regulations or of the Constitution and the Convention of the International Telecommunication Union;

XL

- 2 that it also reserves for its Government the right to take any safeguard or other measures it may deem necessary should reservations by any Member State jeopardize the radiocommunication services or impair the sovereignty of Côte d'Ivoire;
- 3 that it reserves the right to make additional declarations or reservations with regard to the Final Acts of the World Radiocommunication Conference (Geneva, 2007) at the time of deposit of the corresponding instrument of ratification with the International Telecommunication Union.

25

Original: French

For the Republic of Senegal:

In signing the Final Acts of the World Radiocommunication Conference (Geneva, 2007), the delegation of the Republic of Senegal reserves the right:

- 1 to take all measures necessary to safeguard its interests, should any Members fail in any way whatsoever to comply with the decisions taken by WRC-07 (Geneva, 2007), or should reservations made by other Members be such as to jeopardize the operation of its radiocommunication services;
- 2 to accept, or not accept, the consequences of certain decisions that might impair its sovereignty.

26

Original: English

For the Republic of South Africa:

In signing the Final Acts of the World Radiocommunication Conference (Geneva, 2007), the delegation of the Republic of South Africa reserves its Government's right to take any such action as it may consider or deem necessary:

- 1 to safeguard its interests should any Member of the Union, in any way, fail to comply with the provisions of the Constitution and Convention of the International Telecommunication Union, the Radio Regulations of the ITU and the Final Acts of the World Radiocommunication Conference (Geneva, 2007);
- 2 should any reservation by a Member of the Union, directly or indirectly, affect the operation of its telecommunication services; and
- 3 to protect its telecommunication services, if any Member of the Union contravenes any term or condition of the Final Acts of the World Radiocommunication Conference (Geneva, 2007) either in whole or in part.

The Government of the Republic of South Africa reserves its right to make any such additional declarations and reservations as may be necessary up to, and including, the time of ratification of the Final Acts of the World Radiocommunication Conference (Geneva, 2007).

Further, the Government of the Republic of South Africa reiterates and incorporates by reference, all declarations made at all prior world radiocommunication conferences.

Original: French

For the Togolese Republic:

In signing the Final Acts of the World Radiocommunication Conference (WRC-07), the Togolese delegation declares that the Togolese Republic shall not be bound by any provisions thereof which may impair its sovereignty or infringe its national laws or the international agreements to which it is party.

In addition, the Togolese Republic shall not be obliged to apply the provisions of the Final Acts in respect of parties that fail to apply them, and reserves the right to propose amendments, should the need arise and in accordance with the rules of form and procedure established for that purpose.

28

For the Republic of India:

In signing the Final Acts of the World Radiocommunication Conference (Geneva, 2007), the delegation of the Republic of India reserves for its Government the right to take such actions, as may be considered necessary, to safeguard its interests, should any administration make reservations and/or not accept the provisions of the Final Acts or fail to comply with one or more provisions of the Final Acts, including those which form a part of the Radio Regulations.

29

For Australia:

The delegation of Australia at the 2007 World Radiocommunication Conference hereby declares that it reserves for its Government the right to make declarations or reservations before or at the time of depositing an instrument of ratification for the Final Acts of the 2007 World Radiocommunication Conference of the International Telecommunication Union held in Geneva from 22 October to 16 November 2007, in accordance with Article 32B of the Convention of the International Telecommunication Union (Geneva, 1992), as amended by the Plenipotentiary Conference (Minneapolis, 1998).

30

For the Kingdom of Saudi Arabia:

The delegation of the Kingdom of Saudi Arabia, in signing the Final Acts of the World Radiocommunication Conference (Geneva, 2007), reserves for its Government the full right to take any actions and measures it deems necessary to protect its interests should any Member State of the International Telecommunication Union (ITU) fail to respect fully the provisions and Resolutions of the Final Acts or to comply with them or should any actions or reservations by any Member State jeopardize in any way the telecommunication services of the Kingdom of Saudi Arabia.

Original: English

Original: English

Original: Arabic

Original: Spanish

For Costa Rica:

In signing the Final Acts of the World Radiocommunication Conference (Geneva, 2007), the delegation of the Republic of Costa Rica:

- 1 declares that it reserves for its Government the right to take any measures it considers necessary, in conformity with its domestic legislation and international law, to safeguard its national interests should other Members fail to comply with the provisions of the Final Acts of the World Radiocommunication Conference (Geneva, 2007), or should reservations by representatives of other States jeopardize the telecommunication services of the Republic of Costa Rica or its full sovereign rights;
- 2 declares that the Republic of Costa Rica shall be bound by the provisions contained in the Final Acts of the World Radiocommunication Conference (Geneva, 2007) only insofar as it expressly and duly consents to be bound, and subject to the fulfilment of the appropriate constitutional procedures.

32

Original: English

For the Federative Republic of Brazil:

In signing the Final Acts of the World Radiocommunication Conference (Geneva, 2007), the Brazilian delegation reserves for its Administration the right to take such measures as it might deem necessary to safeguard its interests if any Member State of the Union should in any way fail to respect the conditions specified in the Final Acts, or if the reservation made by any Member State should be prejudicial to the operation of radiocommunication services in Brazil.

Furthermore, Brazil reserves the right to make additional specific declarations or reservations at the time of deposit of its notification to the International Telecommunication Union of its consent to be bound by the revisions to the Radio Regulations adopted by the World Radiocommunication Conference (Geneva, 2007).

33

Original: English

For the Republic of Indonesia:

On behalf of the Republic of Indonesia, the delegation of the Republic of Indonesia to the World Radiocommunication Conference (WRC-07) (Geneva, 2007):

- reserves the right for its Government to take any action and preservation measures it deems necessary to safeguard its national interests should any provision, Recommendation and Resolution of the World Radiocommunication Conference (Geneva, 2007), directly or indirectly affect its sovereignty or be in contravention to the Constitution, Laws and Regulations of the Republic of Indonesia as a party to other treaties and conventions and any principles of international law;
- further reserves the right for its Government to take any action and preservation measures it deems necessary to safeguard its national interests should any Member in any way fail to comply with the provisions of the Radio Regulations, the Constitution and the Convention of the International Telecommunication Union, or should the consequences of reservations by any Member jeopardize its telecommunication services or result in an increase of its contributory share towards defraying expenses of the Union.

XLIII

French

Original: English

In signing the Final Acts of the World Radiocommunication Conference (Geneva, 2007), the New Zealand delegation reserves for its Government the right to take such measures as it might deem necessary to safeguard its interests if any other country should in any way fail to respect the conditions specified in the Final Acts or if the reservations made by any other country should be prejudicial or detrimental to New Zealand's interests. In addition, New Zealand reserves the right to make appropriate specific reservations and statements prior to ratification of the Final Acts.

For the Republic of Mali:

For New Zealand:

In signing the Final Acts of the World Radiocommunication Conference of 2007, the delegation of the Republic of Mali reserves for its Government the right to take any measures it may deem necessary to safeguard its interests should other Members fail to comply with the provisions of these Final Acts or the Annexes thereto, or should reservations by other countries cause harmful interference or jeopardize the smooth operation of its telecommunication services.

36

For Japan:

In signing the Final Acts of the World Radiocommunication Conference (Geneva, 2007), the delegation of Japan reserves for its Government the right to take such actions as it may consider necessary to safeguard its interests should any Member State fail in any way to comply with the requirements of the Constitution and Convention of the International Telecommunication Union, the Radio Regulations of the International Telecommunication Union, or the Final Acts of the World Radiocommunication Conference (Geneva, 2007), or should reservations by other countries jeopardize its interests in any way.

In addition, Japan reserves the right to make additional declarations or reservations prior to its notification to the International Telecommunication Union which expresses its consent to be bound by revisions to the Radio Regulations.

37

For Brunei Darussalam:

The delegation of Brunei Darussalam reserves for its Government the right to take any action which it deems necessary to safeguard its interests should any Member of the Union fail in any way to comply with the Radio Regulations as amended by the Final Acts of the World Radiocommunication Conference (Geneva, 2007), or should any reservations by any Member of the Union jeopardize Brunei Darussalam's radiocommunication or telecommunication services, affect its sovereignty or lead to an increase in its contributory share towards defraying the expenses of the Union.

The delegation of Brunei Darussalam further reserves for its Government the right to make any additional reservations which it deems necessary up to and including the time of its ratification of the Final Acts of the World Radiocommunication Conference (Geneva, 2007).

35

Original:

Original: English

Original: English

Original: English

For Mongolia:

In signing the Final Acts of the World Radiocommunication Conference, (Geneva, 2007), the Mongolian delegation declares on behalf of its Government that:

- 1 to take any action it considers necessary to safeguard its interests, and in particular, to protect its existing or planned telecommunication networks, systems and services, should a Member of the Union not comply or cease to comply with the provisions of the Acts, or should declarations or reservations made by other Members of the Union affect the proper functioning of its telecommunication networks, systems or services.
- 2 The Mongolian delegation reserves the right for its Government to take such action as it may consider necessary to safeguard its interest should any Member State of the Union fail in any way to observe or comply with the provisions of these Final Acts or should reservations by other countries jeopardize the proper operation of its radiocommunication services.
- 3 The Mongolian delegation reserves its right to take any action deemed necessary to protect its interests and to safeguard the operation of its telecommunication services.

39

Original: Spanish

For Mexico:

In signing the Final Acts of the World Radiocommunication Conference (Geneva, 2007), the delegation of the United Mexican States reserves for its Government the right:

- 1 to take any measures it considers necessary to protect and safeguard its sovereignty and interests, and, in particular, to protect its telecommunication networks, systems and services, both existing and planned, should any Member State of the Union in any way fail or neglect to apply the provisions contained in these Acts, including the Decisions, Recommendations, Resolutions and Annexes that form an integral part of the same, or those provisions contained in the Constitution and Convention of the International Telecommunication Union, or should the proper functioning of its telecommunication networks, systems or services be jeopardized by reason of any declarations or reservations expressed by any Member State of the Union;
- 2 to take whatever measures it considers necessary to safeguard its interests with respect to the occupation and use of geostationary orbital positions and the associated radio frequencies, as well as with respect to the use of the radio spectrum to provide telecommunication services, should procedures relating to coordination, notification or associated frequency assignments meet with delays or be hindered, causing prejudice to the country, whether *per se* or by acts of other Member States;

3 to express further reservations, pursuant to the Vienna Convention on the Law of Treaties, with regard to these Acts at any time it sees fit between the date of signature and the date of ratification of the same, in accordance with the procedures established in its domestic legislation; and not to consider itself bound by any provision in these Acts that might limit its right to express any reservations it may think fit; and

in addition to the foregoing, the reservations entered by the Government of the United Mexican States upon signing and ratifying the Final Acts of past World Radiocommunication Conferences and World Administrative Radio Conferences, as well as those entered at the time of the signature and ratification of the Final Acts of the Additional Plenipotentiary Conference (Geneva, 1992), the Plenipotentiary Conference (Kyoto, 1994), the Plenipotentiary Conference (Minneapolis, 1998), the Plenipotentiary Conference (Marrakesh, 2002) and the Plenipotentiary Conference (Antalya, 2006), are reaffirmed and considered to be reproduced herein as if they had been repeated in full.

40

Original: English

For the Vatican City State:

In signing the Final Acts of the World Radiocommunication Conference (Geneva, 2007), the delegation of Vatican City State declares that it reserves for its Government the right:

 to express declarations or reservations with respect to the Final Acts of the World Radiocommunication Conference (Geneva, 2007) at the time of deposit of the corresponding instruments of ratification with the International Telecommunication Union.

41

Original: Spanish

For the Argentine Republic:

In signing the Final Acts of the WRC-07, the delegation of Argentina declares that, having noted the declarations and reservations expressed by the Member States, its reserves for its Government:

- 1 the right to adopt any measures that it may deem necessary to safeguard its interests, should other Members of the International Telecommunication Union fail in any way to comply with the Final Acts, the Annexes thereto or the Radio Regulations;
- 2 the right to express declarations or reservations with respect to the Final Acts of WRC-07 at the time of deposit of the corresponding instrument of ratification with the International Telecommunication Union.

Original: English

For the Kingdom of Bhutan:

In signing the Final Acts of the World Radiocommunication Conference (Geneva, 2007), the delegation of the Kingdom of Bhutan:

- 1 reserves the right of its Government to take any action and preservation measures it deems necessary to safeguard its national interests should any provision, Recommendation and Resolution of the World Radiocommunication Conference (Geneva, 2007), directly or indirectly affect its sovereignty or be in contravention to the Constitution, Laws and Regulations of the Kingdom of Bhutan;
- 2 declares that it reserves for its Government the right to take any measures it might deem necessary to safeguard its interest and to protect the operation of radiocommunication services if any other Member States of the Union should in any way fail to respect the conditions specified in the Final Acts;
- 3 further declares that its Government will not accept responsibilities for the consequences of reservations expressed by the other Members of the Union.

43

Original: Spanish

For the Republic of Guatemala:

In signing the Final Acts of the World Radiocommunication Conference (Geneva, 2007), the delegation of the Republic of Guatemala declares that:

- a) it reserves for its Administration the adoption of any measures it may deem necessary, in accordance with domestic legislation and international law, to safeguard its interests should any other Members of the Union fail to observe those Final Acts or should reservations be expressed that are prejudicial to the operation of telecommunication services within its territory;
- b) the Republic of Guatemala further reserves the right to amend previous reservations and declarations and to express new reservations and declarations when it decides to deposit with the International Telecommunication Union its consent to be bound by the revisions to the Radio Regulations adopted by the 2007 World Radiocommunication Conference.

44

Original: Russian

For the Republic of Belarus:

The Government of the Republic of Belarus reserves the right to take any measures it may consider necessary to protect its interests should any Member State of the Union fail to comply with the provisions of the Final Acts of the 2007 World Radiocommunication Conference, or should reservations made upon signing these Final Acts, or other measures taken by any Member State of the Union, jeopardize the efficient operation of the telecommunication services of the Republic of Belarus.

Original: English

For the Republic of Uganda:

In signing the Final Acts of the World Radiocommunication Conference of 2007 (WRC-07) and having noted some of the declarations of the Member States, the delegation of Uganda (Republic of) to the World Radiocommunication Conference, reserves for its Government the right to take such measures it considers appropriate to safeguard its legitimate interests on the decisions taken by the Conference.

The Government of Uganda, within the provisions of the International Telecommunication Union and the Radio Regulations as revised during the conference deliberations and contained in the Final Acts of WRC-07, further reserves its right to take any action it finds necessary to safeguard its national interests should the reservations by any administration or any administrations affect its national sovereignty.

46

Original: French

For the Islamic Republic of Mauritania:

In signing the Final Acts of the World Radiocommunication Conference (WRC-07) (Geneva, 2007), the delegation of the Islamic Republic of Mauritania reserves for its Government the right:

- 1 to take any measures it deems necessary to safeguard its interests should any Member State of the Union fail to respect or comply with the provisions of these Final Acts, or should reservations by another country be such as to jeopardize the development and smooth functioning of its telecommunication services:
- 2 to accept, or not accept, the consequences of certain decisions that might have a direct adverse effect upon its sovereignty.

47

Original: Russian

For the Republic of Armenia, the Republic of Azerbaijan, the Republic of Belarus, the Russian Federation, Georgia, the Republic of Moldova, the Republic of Uzbekistan, the Kyrgyz Republic, the Republic of Tajikistan and Ukraine:

The delegations of the above-mentioned countries reserve for their respective Governments the right to take any action they may consider necessary to protect their interests should any Member State of the Union fail to comply with the provisions of the Final Acts of this Conference, or should reservations made upon signing the Final Acts, or other measures taken by any Member State of the Union, jeopardize the proper operation of those countries' telecommunication services.

48

Original: French

For the Confederation of Switzerland:

The Swiss delegation reserves for the Government of the Confederation of Switzerland the right to take any measures it deems appropriate to safeguard its interests relating to the broadcasting service and other radiocommunication services should any Member of the Union fail to abide by its obligations arising from the provisions of the Final Acts of the World Radiocommunication Conference (Geneva, 2007), or should reservations made by or actions on the part of a Member State be such as to jeopardize or are aimed at hindering the smooth functioning of the said services in Switzerland.

Original: English

For the Republic of Angola:

World Radiocommunication Conference (WRC-07):

The improvement of the macroeconomic situation of Angola has generated a new dynamics in the sector of telecommunications fostering a considerable growth in recent years, favourable to public investments and to new jobs. This results from the rehabilitation of the main transportation of telecommunication networks, which has improved the traffic flow between provinces, and has also increased the number of users and operators.

Given the fundamental importance of this sector to a developing economy and one with such growth potential, as it is the case of Angola, some legislative reforms have been created to address the management and exploration of the infrastructure, licensing, and equal opportunities.

The modernization of the telecommunication network is one of the concerns of the Angolan Government, which defined it in its development policies as the priority activity sector, and invested in the liberalization of this sector as an incentive to the private sector through public-private partnerships. Other items on the agenda for the restructuring efforts of the sector have been professional education, technical capacity, and technology transfer.

Presently, Angola can rely on the growth and on the significant increase of the number of users of cellular telephony technology, in which the analogue networks have been replaced by the digital networks for better quality of service, reduction of costs, mass distribution of information technology, the extension of the radio and television signal to rural areas in the interior of the country, in order to shorten distances, and to facilitate economic stability by rehabilitating the supporting infrastructure of the sector.

50

Original: English

For Malaysia:

The Permanent Representative of Malaysia to the United Nations Office and other international organizations in Geneva, in her capacity as the Alternate Head of the delegation of Malaysia to the 2007 World Radiocommunication Conference (WRC-07), presents her compliments to the Secretary-General of the International Telecommunication Union in Geneva, and with reference to the Final Acts drawn up in connection with WRC-07, held in Geneva, has the honour to convey the following reservations of Malaysia:

1 The Government of Malaysia reserves the right to take any action or preservation measures it deems necessary to safeguard its national interests should the Final Acts drawn up in the World Radiocommunication Conference (Geneva, 2007) directly or indirectly affect its sovereignty, or be in contravention with the Constitution, Laws and Regulations of Malaysia which exist and may result from any principles of international law, or should reservations by any Member of the Union jeopardize Malaysia's telecommunication and radiocommunication services, or lead to an increase in its contributory share towards defraying the expenses of the Union.

2 The Government of Malaysia further reserves the right to make such reservations as may be necessary up to, and including, the time of ratification of the Final Acts of the World Radio-communication Conference (Geneva, 2007).

The Permanent Representative of Malaysia to the United Nations Office and other international organizations in Geneva avails herself of this opportunity to renew to the Secretary-General of the International Telecommunication Union in Geneva the assurances of her highest consideration.

51

Original: English

For the Republic of Hungary:

In signing the Final Acts of the World Radiocommunication Conference (Geneva, 2007), the delegation of the Republic of Hungary reserves for its Government the right to take such action as it may consider necessary to safeguard its interests should any Member State of the Union fail in any way to observe or comply with the provisions of these Final Acts or should reservations by other countries jeopardize the proper operation of its radiocommunication services.

The delegation of the Republic of Hungary further declares that it reserves for its Government the right:

- to make any additional statements or reservations when depositing its instruments of ratification for the Final Acts of the World Radiocommunication Conference (Geneva, 2007);
- to take action if necessary to protect its broadcasting service covered by the GE06 Agreement in safeguarding its interest and for its satisfactory operation as may be stipulated under its national regulations.

52

Original: English

For the United Republic of Tanzania:

In signing the Final Acts of the World Radiocommunication Conference (Geneva, 2007), the delegation of the United Republic of Tanzania declares that it reserves the right for its Government:

- 1 to take any measures that it may deem necessary to safeguard its interests, should other Members of the International Telecommunication Union, in any way fail to comply with the provisions of the Constitution and Convention of the Union, the Radio Regulations of the Union and the Final Acts of the World Radiocommunication Conference (Geneva, 2007), the Annexes thereto; and
- 2 to make such additional declarations and reservations that it may be necessary up to, and including, the time of ratification of the Final Acts of the World Radiocommunication Conference (Geneva, 2007);
- 3 to take any measures it may deem necessary and appropriate to protect and safeguard its national interests and rights with respect to radiocommunications, should they be affected or prejudiced, directly or indirectly by reservations expressed by other administrations or by actions not in accordance with international laws;
- 4 to accept, or not accept, any financial consequences that may arise from such reservations.

Original: English

For the Republic of Ghana:

- 1 The delegation of Ghana, in signing the Final Acts of the World Radiocommunication Conference (Geneva, 2007) held in Geneva, Switzerland, from October 22 to November 16, 2007, reserves for its Government the right to take any such action it may consider necessary to safeguard its interests, should any Member of the Union fail to comply with the provisions of the Constitution and Convention of the International Telecommunication Union (ITU), the Radio Regulations of the ITU and the Final Acts of the World Radiocommunication Conference (Geneva, 2007).
- 2 The Government of Ghana reserves the right to express reservations on any provisions of the Final Acts deemed to be incompatible with the constitution, laws and regulations of the country.

54

Original: English

For the Republic of Zimbabwe:

In signing the Final Acts of the World Radiocommunication Conference (Geneva, 2007), the delegation of the Republic of Zimbabwe declares that the Government of the Republic of Zimbabwe reserves the right to take all measures it may deem necessary to protect its sovereignty and national interests, if any of the regulations are used by any country against the sovereign right of the Republic of Zimbabwe to regulate the orderly deployment and operation of its national and international telecommunication and radiocommunication networks.

55

Original: English

For the Republic of Cyprus:

In signing the Final Acts of the World Radiocommunication Conference (Geneva, 2007), the delegation of the Republic of Cyprus reserves for its Government the right to take such measures as it may deem necessary to safeguard its interests should other Member States fail to comply with the provisions of these Final Acts or use their radiocommunication services for purposes contrary to those established in the Preamble to the Constitution of the International Telecommunication Union. Accordingly, the Republic of Cyprus reserves the right to make additional declarations or reservations at the time of deposit of its instruments of ratification of these revisions to the Radio Regulations. The Republic of Cyprus shall not be deemed to have consented to be bound by revisions to the Radio Regulations adopted at this Conference without the specific notification to the International Telecommunication Union by the Republic of Cyprus of its consent to be bound.

Original: English

For the Republic of Botswana:

In signing the Final Acts of the World Radiocommunication Conference (Geneva, 2007), the delegation of the Republic of Botswana declares that its Administration will comply with the provisions of the Final Acts without prejudice to its sovereign right to take any measures that the Government of Botswana deems necessary to safeguard its telecommunication services in the event of harmful interference caused to the said services by any Member of the Union failing to comply with the provisions of the Radio Regulations as revised and adopted by this Conference.

The delegation of Botswana further declares that it reserves for its Government the right to make any statements or reservations when depositing its instruments of ratification of the Final Acts of the World Radiocommunication Conference (Geneva, 2007).

57

Original: English

For the State of Kuwait:

In signing the Final Acts of the World Radiocommunication Conference (Geneva, 2007), the delegation of the State of Kuwait reserves for its Government the right to take any actions and measures it deems necessary to protect its interests, should any Member State of the International Telecommunication Union (ITU) fail to respect fully the provisions and Resolutions of the Final Acts or to comply with them, or should reservations by any Member State jeopardize in any way the telecommunication services of the State of Kuwait.

58

Original: English

For Canada:

In signing the Final Acts of the World Radiocommunication Conference (Geneva, 2007), the delegation of Canada reserves for its Government the right to take any measures it might deem necessary to safeguard its interests if another Member State of the Union in any way fails to respect the conditions specified in the Final Acts or if the reservations made by any Member State should be prejudicial to the operation of radiocommunication services in Canada.

The delegation of Canada further declares that it reserves for its Government the right to make declarations or reservations when depositing its instrument of ratification for the amendments adopted at this World Radiocommunication Conference (Geneva, 2007) to the Radio Regulations and the amendments thereto. Canada further reiterates and incorporates by reference all reservations and declarations made at world radiocommunication conferences prior to signature of these Final Acts.

Original: English

For the Sultanate of Oman:

In signing the Final Acts of the World Radiocommunication Conference (WRC-07), the delegation of the Sultanate of Oman reserves for its Government the right:

- to take any actions and measures it may deem necessary and appropriate to protect and safeguard its national interests, should any Member State of the International Telecommunication Union (ITU) fail to fully respect the provisions and Resolutions of the Final Acts or to comply with them or should reservations by any Member State jeopardize in any way the telecommunication services of the Sultanate of Oman;
- to apply the revisions of the Radio Regulations that are adopted at this Conference in accordance with its obligations under its national rules and regulations;
- to express any additional reservations that it may deem necessary up to, and including, the time of its ratification of the Final Acts of this Conference.

In addition, the delegation of Oman to this Conference states the following reservation:

 the Sultanate of Oman is not in favour of authorizing any satellite networks crossing its national airspace that may affect the existing and planned services.

60

Original: French

Original:

English

For the Republic of Rwanda:

In signing the Final Acts of the 2007 World Radiocommunication Conference, the delegation of the Republic of Rwanda reserves for its Government the right to take any measures it may deem necessary to safeguard its interests, in accordance with national legislation and the international treaties to which Rwanda is party, should any Member State of the International Telecommunication Union fail in any way to abide by the provisions of the ITU Constitution and Convention or should reservations expressed by other countries jeopardize its interests.

61

For the State of Qatar:

The delegation of the State of Qatar to the World Radiocommunication Conference (WRC-07) reserves the right of the Government of the State of Qatar to take any action deemed necessary to safeguard the State of Qatar's interests in the event of any Member country failing, in any way, to comply with the provisions, Resolutions or Recommendations contained in the Final Acts of this Conference or in the event of any reservations made by other countries jeopardizing the implementation or operation of the provisions contained therein.

FA

62

Original: Chinese

For the People's Republic of China:

In signing the Final Acts of the World Radiocommunication Conference (Geneva, 2007), the delegation of the People's Republic of China declares:

The Chinese delegation reserves the right of its Government to take any measures and actions it may deem necessary to safeguard its interests should other Member States of the International Telecommunication Union in any way fail to comply with or to execute the provisions of the Final Acts or the Radio Regulations, or should reservations or declarations made by other Member States jeopardize the legitimate use by the Chinese Government of its radio spectrum and satellite orbit resources as well as the security of its radio services or the proper operation of its telecommunication services or affect the full exercise of its sovereign rights. In addition, it also reserves the right of its radification of these Final Acts.

63

Original: Arabic

For the Syrian Arab Republic:

In signing the Final Acts of the World Radiocommunication Conference 2007 (Geneva, WRC-07), the delegation of the Syrian Arab Republic reserves for its Government the following rights when depositing the approval of the said instruments:

- 1 To confirm all written and oral declarations submitted by its delegation separately or jointly with the other Arab delegations attending the Conference, and its right to make any other additional reservations upon ratification.
- 2 To take any measures it deems necessary to protect its interests, particularly its sovereign right to protect its wireless stations on its territory from harmful interference.
- 3 The signature of these Final Acts shall be considered valid only with Member States of the International Telecommunication Union which are recognized by the Syrian Arab Republic.

64

Original: English

For the State of Israel:

The Government of the State of Israel hereby rejects the following decision in the Final Acts of the World Radiocommunication Conference of the International Telecommunication Union (Geneva, 2007) with regard to the addition of the sentence "This allocation is effective until 16 June 2015" to No. 5.316 of the Radio Regulations and with regard to the possible situation pertaining to No. 5.316B in which stations operating under the conditions of No. 5.316 and has the right to claim protection under that footnote, but are according to certain claims (which Israel does not accept) may be subjected to the successful application of the procedure of the GE06 Agreement after 16 June 2015.

Original: English

For the Republic of Sudan:

In signing the Final Acts of the World Radiocommunication Conference (Geneva, 2007) the delegation of the Republic of Sudan reserves for its Government the right to take any actions and measures as it might deem necessary to safeguard its national interests should any Member of the Union, in any way, fail to comply with the provisions of the Constitution and Convention of the International Telecommunication Union (ITU), the Radio Regulations and the Final Acts of the World Radiocommunication Conference (Geneva, 2007), or should reservation by any Member State jeopardize in any way the telecommunication services of the Republic of Sudan.

66

Original: English

For Malta:

In signing the Final Acts of the World Radiocommunication Conference (Geneva, 2007), the delegation of Malta reserves for its Government the right to take such action as it may consider necessary to safeguard its interests should any Member of the Union fail in any way to observe or comply with the provisions of the Final Acts adopted by the Conference or should reservations by other countries jeopardize the proper operation of its telecommunication services.

67

Original: English

For the United Arab Emirates:

In signing the Final Acts of the World Radiocommunication Conference (Geneva, 2007), the delegation of the United Arab Emirates formally declares that:

- 1 The delegation of the United Arab Emirates reserves for its Government the right to take any action as it may consider necessary to safeguard its interests should they be affected by decisions taken at this Conference, or by failure on the part of any other country or administration in any way to comply with the provisions of the instruments amending the Constitution and Convention of the International Telecommunication Union, or the Annexes or Protocols and Regulations attached thereto, or the Final Acts of this Conference, or should the reservations, declarations or additional reservations and declarations by other countries or administrations jeopardize the proper and efficient operation of its telecommunication services, or infringe the full exercise of the sovereign rights of the United Arab Emirates.
- 2 The delegation of the United Arab Emirates reserves for its Government the right to make additional reservations when ratifying the Final Acts of this Conference.

68

Original: English

For the Republic of Korea:

In signing the Final Acts of the World Radiocommunication Conference (Geneva, 2007), the delegation of the Republic of Korea reserves for its Government the right to take any measures as it might deem necessary to safeguard its interests if any other Member State of the Union should in any way fail to respect the conditions specified in the Final Acts or if the reservations made by other countries should be prejudicial to the efficient operation of its telecommunication services.

Original: English

For the Republic of Namibia:

In signing the Final Acts of the World Radiocommunication Conference (WRC-07) for dealing with frequency allocations in certain parts of the spectrum the delegation of the Republic of Namibia states the intention of its Administration to comply with the provisions of the Final Acts of the Conference without prejudice to the Republic of Namibia's sovereign right to take any measures that the Government deems necessary to safeguard and protect its broadcasting, telecommunication and other services in the event of harmful interference caused to the said services by any Member failing to comply with the provisions of the Radio Regulations as revised by this Conference, particularly new allocations made by this Conference on the condition of causing no harmful interference to existing services.

70

Original: English

For the Republic of Montenegro:

In the signing the Final Acts of the World Radiocommunication Conference (Geneva, 2007), the delegation of the Republic of Montenegro declares that it reserves for its Government the right:

- 1 to take any action and preservation measures it deems necessary should the consequences of reservations by any Member State put in danger Montenegro's radiocommunication services or affect its sovereignty to comply with the provisions of the Final Acts, the Annexes thereto or the Radio Regulations;
- 2 to express declarations or reservations with respect to the Final Acts of the World Radiocommunication Conference (Geneva, 2007) at the time of deposit of the corresponding instruments of ratification with the International Telecommunication Union.

71

Original: Spanish

For Cuba:

In signing the Final Acts of the World Radiocommunication Conference (Geneva, 2007), the delegation of Cuba reserves for its Government the right to take such action as it may consider necessary to safeguard its interests, should other Member States:

- fail to comply with the provisions of these Final Acts;
- use their radiocommunication services for purposes contrary to those established in the Preamble to the Constitution of the International Telecommunication Union;
- fail to fulfil their international obligations in regard to radiocommunications or fail to abide by the provisions of the Radio Regulations, and particularly the principle contained in No. 0.4 of the Preamble thereto, or should they use broadcasting stations operating aboard an aircraft to transmit solely into Cuban territory without Cuba's consent, a practice which this Conference has determined to be contrary to the Radio Regulations.

LV

The delegation of Cuba incorporates by reference the declarations and reservations entered in Cuba's name at previous world radiocommunication conferences and in particular Declaration 80 entered at the Plenipotentiary Conference (Antalya, 2006).

The delegation of Cuba reserves for its Government the right to make any additional declaration or reservation that it may consider necessary until the time of its ratification of these Final Acts.

72

Original: French

For the Kingdom of Morocco:

In signing the Final Acts of the World Radiocommunication Conference (Geneva, 2007), the delegation of the Kingdom of Morocco reserves for its Government the right to take any action or measures it may deem necessary to safeguard its interests, should a Member State of the International Telecommunication Union (ITU) fail to respect fully the provisions or Resolutions of the Final Acts, or fail to comply with them, or should reservations entered by another Member State in any way jeopardize the smooth operation of the telecommunication services of the Kingdom of Morocco.

73

Original: English

For Papua New Guinea:

In signing the Final Acts of the World Radiocommunication Conference (Geneva, 2007), the delegation of Papua New Guinea, on behalf of the Government of Papua New Guinea, in light of declarations and reservations deposited by other Member States of ITU, is obliged to reserve for its Government the right to take such actions as it may consider necessary to safeguard and preserve its national interests should any Member State of ITU fail to observe the provisions of the Final Acts adopted by this Conference and in so doing cause harmful and/or unacceptable interference to, or, should reservations or actions of such Member States jeopardize the proper operation of radiocommunication and/or telecommunication systems and services which are under the jurisdiction of the Government of Papua New Guinea.

74

For the Republic of Colombia:

In signing the Final Acts of the World Radiocommunication Conference (Geneva, 2007), the delegation of the Republic of Colombia:

- Declares that it reserves for its Government the right: 1
 - to take any measures it considers necessary, in conformity with its domestic legislation and a) international law, to safeguard its national interests should other members fail to comply with the provisions of the Final Acts of the World Radiocommunication Conference (Geneva, 2007), or should reservations by representatives of other States jeopardize the telecommunication services of the Republic of Colombia or its full sovereign rights;

Original: Spanish

- b) to express reservations, under the Vienna Convention on the Law of Treaties of 1969, with regard to the Final Acts of the World Radiocommunication Conference (Geneva, 2007), at any time it sees fit between the date of the signature and the date of the possible ratification of the international instruments constituting those Final Acts.
- 2 Reaffirms, in their essence, reservations Nos. 40 and 79 made at the World Administrative Radio Conference (Geneva, 1979), and reservation No. 41 entered at the World Radiocommunication Conference (Geneva, 2003), especially with regard to the new provisions included in the documents of the Final Acts.
- 3 Declares that the Republic of Colombia shall only be bound by the instrument contained in the Final Acts insofar as it expressly and duly consents to be bound by that international instrument, and subject to the completion of the appropriate constitutional procedures.
- 4 Declares that, pursuant to its constitutional requirements, its Government cannot give provisional effect to the international instruments which constitute the Final Acts of the World Radio-communication Conference (Geneva, 2007).

For France:

In signing the Final Acts of the World Radiocommunication Conference (Geneva, 2007), the delegation of France reserves for its Government the right to enter further declarations or reservations at the time of depositing its instruments of ratification of these revisions of the Radio Regulations.

More generally, the delegation of France reserves for its Government the right to take any action it might deem necessary to safeguard its interests should any Member State of the Union fail to respect the provisions of these Final Acts or to comply with them or should reservations made by other countries jeopardize the smooth operation of its telecommunication services.

76

Original: English

Original:

French

For the United States of America:

- 1 The United States of America refers to Article 32, section 16(2), of the International Telecommunication Convention (Geneva, 1992), as amended by the Plenipotentiary Conference (Kyoto, 1994), and notes that in considering the Final Acts of the World Radiocommunication Conference (Geneva, 2007), the United States of America may find it necessary to make additional declarations or reservations. Accordingly, the United States of America reserves the right to make additional declarations or reservations at the time of deposit of its instruments of ratification of these revisions of the Radio Regulations.
- 2 The United States shall not be deemed to have consented to be bound by revisions to the Radio Regulations adopted at this Conference without specific notification to the International Telecommunication Union by the United States of America of its consent to be bound.
- 3 The United States of America reiterates and incorporates by reference all declarations and reservations made at prior world administrative radiocommunication conferences and world radiocommunication conferences.

LVIII

77

Original: English

For the United States of America and Canada:

The United States of America and Canada state that, in application of the Final Acts of the World Radiocommunication Conference (Geneva, 2007) pertaining to the use of the 450-470 MHz band, they intend to make use of applications in the mobile service and fixed service, including public safety networks, in the 450-470 MHz band, as appropriate, which will preclude its use for terrestrial International Mobile Telecommunications (IMT).

78

Original: English

For the United States of America and Canada:

The United States of America and Canada refer to footnote number 5.394 of Article 5 of the Radio Regulations concerning the use of the 2300-2390 MHz band in the United States and the 2300-2400 MHz band in Canada and state that, in application of the Final Acts of the World Radio-communication Conference (Geneva, 2007) in those bands, the aeronautical mobile service for telemetry has priority over other uses by the mobile services. Furthermore, in conformity with additional allocations specified in footnote number 5.393 of Article 5 of the Radio Regulations in the 2310-2360 MHz band, the United States of America and Canada state that, in application of the Final Acts of the World Radio-communication Conference (Geneva, 2007) in the band 2310-2360 MHz, they intend to use parts of this band for the broadcasting-satellite service (sound) and complementary terrestrial sound broadcasting service, which may preclude its use for terrestrial International Mobile Telecommunications (IMT).

79

Original: English

For the Kingdom of Lesotho:

In signing the Final Acts of the World Radiocommunication Conference (Geneva, 2007), the delegation of the Kingdom of Lesotho declares that its Administration will comply with the provisions of the Final Acts without prejudice to its sovereign right to take any measures that the Government of Lesotho deems necessary to safeguard its telecommunication services in the event of harmful interference caused to the said services by any Member of the Union failing to comply with the provisions of the Radio Regulations as revised and adopted by this Conference.

The delegation of the Kingdom of Lesotho further declares that it reserves for its Government the right to make any statements or reservations when depositing its instruments of ratification of the Final Acts of the World Radiocommunication Conference (Geneva, 2007).

Original: English

For the Federal Republic of Germany, the Vatican City State, the Republic of Croatia, Luxembourg, Malta, the Republic of Montenegro, the Kingdom of the Netherlands, Portugal, the United Kingdom of Great Britain and Northern Ireland and Turkey:

The delegations of the above-mentioned countries regret that this Conference was unable to agree to any allocation of additional spectrum for high-frequency broadcasting to help address the long-standing inadequacy of spectrum in the 4-10 MHz range referenced in Resolution 544 (WRC-03).

This Conference presented a genuine opportunity to meet this need based on comprehensive ITU-R studies and pragmatic balanced proposals that took into account all of the radio services concerned.

These Administrations reserve the right to take such action as may be necessary, consistent with the Radio Regulations, to meet the needs of their high-frequency broadcasting services.

81

Original: French

For Burkina Faso:

In signing the Final Acts of the World Radiocommunication Conference (Geneva, 2007), the delegation of Burkina Faso reserves for its Government the right to take any action necessary to ensure the effective and efficient utilization of the radio-frequency spectrum within its territory should any Member fail in any way to respect the relevant provisions of the Constitution and Convention of the International Telecommunication Union.

82

Original: English

For the Republic of Albania, the Federal Republic of Germany, Austria, the Republic of Bulgaria, the Republic of Cyprus, the Republic of Croatia, Denmark, Spain, the Republic of Estonia, Finland, France, Georgia, Greece, the Republic of Hungary, Ireland, Iceland, the Principality of Liechtenstein, the Republic of Lithuania, Luxembourg, Malta, the Republic of Moldova, the Republic of Montenegro, Norway, the Kingdom of the Netherlands, the Republic of Poland, Portugal, the Slovak Republic, the Czech Republic, the United Kingdom of Great Britain and Northern Ireland, the Republic of Serbia, the Republic of Slovenia, Sweden and the Confederation of Switzerland:

At the time of signing the Final Acts of the World Radiocommunication Conference (Geneva, 2007), the delegations of the above-mentioned countries formally declare that they maintain the declarations and reservations made by their countries when signing the Final Acts of previous treaty-making conferences of the Union as if they were made in full at this World Radiocommunication Conference.

Original: Spanish

For Chile:

In signing the Final Acts of the World Radiocommunication Conference (Geneva, 2007), the delegation of Chile reserves for its Government the right:

to take any action it considers necessary to protect and safeguard its interests, and, in particular, to protect its telecommunication networks, systems and services, both existing and planned, should any Member State of the Union in any way fail or neglect to apply the provisions contained in these Acts, including the decisions, Recommendations, Resolutions and Annexes that form an integral part of the same, or those provisions contained in the Constitution or Convention of the International Telecommunication Union, or should the proper functioning of its telecommunication networks, systems or services be jeopardized by reason of any declarations or reservations entered by any Member State of the Union.

84

Original: French

For the Republic of Benin:

In signing the Final Acts of the World Radiocommunication Conference (Geneva, 2007), the delegation of the Republic of Benin declares:

- 1 that it reserves for its Government the right to take any action that it deems necessary to safeguard the interests of Benin and to protect its telecommunication service installations should any other Member country of the Union breach the provisions of the Final Acts or provisions of the Constitution or Convention;
- 2 that its Government will not accept responsibility for the consequences of failure by Member States to respect the basic texts of the Union.

85

Original: Arabic

For the Kingdom of Saudi Arabia, the Kingdom of Bahrain, the United Arab Emirates, the Republic of Iraq, the State of Kuwait, Lebanon, the Syrian Arab Republic and the Republic of the Sudan:

The above-mentioned delegations to the World Radiocommunication Conference (Geneva, 2007) declare that the signature and possible ratification by their respective Governments of the Final Acts of this Conference should not be valid for the Union Member under the name "Israel", and in no way whatsoever imply its recognition by those Governments.

Additional declarations and reservations

86

Original: English

For the State of Israel:

- 1 Declarations Nos. 16, 63 and 85 made by certain Member States in respect of the Final Acts, contravene the principles and purposes of the International Telecommunication Union, and are therefore devoid of legal validity.
- 2 The Government of the State of Israel wishes to put on record that it rejects these aforesaid declarations, which politicize and undermine the work of the ITU.
- 3 Should any Member State that has made the foregoing declaration act towards Israel in a manner which violates Israel's rights as a Member State of the ITU, or breaches such Member State's obligations towards Israel as such, the State of Israel reserves its right to act toward such Member State in a reciprocal fashion.

87

Original: English

For Canada:

Having noted the declarations and reservations contained in Document 427 of the World Radiocommunication Conference of the International Telecommunication Union (Geneva, 2007), the delegation of Canada further reserves on behalf of its Government the right to take whatever measures it may consider necessary to safeguard its interests should other Member States fail to comply with the provisions of the Radio Regulations, particularly to those pertaining to the use of radio frequencies and any associated orbits, including the geostationary-satellite orbit.

For the Republic of Djibouti:

Having regard to the declarations set forth in Document 427 of the World Radiocommunication Conference (Geneva, 2007), the delegation of the Republic of Djibouti:

- a) reserves for its Administration the right to take any measures it may consider necessary, in conformity with its domestic law and with international law, to safeguard its interests should any other Member of the Union fail to respect the Final Acts, or enter reservations that may jeopardize the operation of telecommunication services within its territory;
- b) reserves as well the right to amend the foregoing reservations and declarations and to enter further reservations or declarations at the time of depositing with the International Telecommunication Union its consent to be bound by the revisions to the Radio Regulations adopted by the World Radiocommunication Conference (Geneva, 2007).

88

Original: French

For the Republic of Croatia:

In reviewing the declarations and reservations made by Member States and contained in Document 427, the delegation of the Republic of Croatia, on behalf of its Government, declares the additional declaration as follows:

In signing the Final Acts of the World Radiocommunication Conference (Geneva, 2007), the delegation of the Republic of Croatia reserves for its Government the right to take such action as it may consider necessary to safeguard its interests should any Member of the Union fail to comply with the provisions of the Final Acts adopted by the World Radiocommunication Conference (Geneva, 2007) or should reservations made by other countries jeopardize the proper operation of its electronic communication services.

The delegation of the Republic of Croatia further declares that the Republic of Croatia, as a candidate country for future membership of the European Union, will apply the revision of the Radio Regulations adopted at this Conference, but from the date of its accession to the European Community the application of these acts will be in accordance with its obligations under the EC Treaty.

90

Original: English

For the Arab Republic of Egypt:

In reviewing the declarations made by Member States and contained in Document 427, the delegation of Egypt, on behalf of its Government, declares the additional declaration as follows:

In signing the Final Acts of the World Radiocommunication Conference (WRC-07), the delegation of Egypt reserves for its Government the following rights:

- 1 To take any necessary actions and measures it deems to protect its interests should any Member State of the International Telecommunication Union (ITU) fail to fully respect the provisions and Resolutions of the Final Acts or to comply with them, or should reservations by any Member State jeopardize in any way the telecommunication services in Egypt.
- 2 To make additional reservations when ratifying the Final Acts of this Conference.

91

For the Republic of the Niger:

Having taken note of the declarations contained in Document 427, the delegation of the Republic of the Niger declares, in the name of its Government, that the latter reserves the right:

- to make reservations to the Final Acts of the World Radiocommunication Conference (Geneva, 2007) by virtue of the Vienna Convention on the Law of Treaties of 1969, at any time it may think fit between the date of signature and the date of ratification of the international instruments constituting such Final Acts.

Original: French

LXIII

92

Original: English

For the Federal Republic of Germany, Australia, the Republic of Bulgaria, the Republic of Cyprus, the Republic of Croatia, Denmark, the United States of America, France, Greece, the Republic of Hungary, Ireland, Japan, the Republic of Latvia, the Principality of Liechtenstein, the Republic of Lithuania, Luxembourg, Malta, the Republic of the Marshall Islands, Norway, New Zealand, the Kingdom of the Netherlands, the Republic of Poland, Portugal, the Slovak Republic, the Czech Republic, the United Kingdom of Great Britain and Northern Ireland, the Republic of Slovenia, Sweden, the Confederation of Switzerland, Turkey, Ukraine:

The delegations of the above-mentioned States, referring to the declaration made by the Republic of Colombia (No. 74), inasmuch as these and any similar statements refer to the Bogota Declaration of 3 December 1976 made by equatorial countries and to the claims of those countries to exercise sovereign rights over segments of the geostationary-satellite orbit, and to any related claims, consider that the claims in question cannot be recognized by this Conference.

The above-mentioned delegations also wish to state that reference in Article 44 of the Constitution to the "geographical situation of particular countries" does not imply recognition of a claim to any preferential rights to the geostationary-satellite orbit.

93

Original: English

For Turkey:

The delegation of the Republic of Turkey, in signing the Final Acts of the World Radiocommunication Conference (WRC-07) and having read the declarations and reservations in Document 427, declares that it reserves the right for its Government to implement the provisions of the Final Acts only to the State parties with which it has diplomatic relations.

94

Original: French

For the Republic of Cameroon:

In signing the Final Acts of the World Radiocommunication Conference held in Geneva from 22 October 2007 to 16 November 2007, the delegation of the Republic of Cameroon, after having noted the declarations made in Document 427 by other administrations present at the conference, declares:

- 1 that it reserves for its Government the sovereign right to take any measures that it may deem necessary and appropriate to safeguard its interests should any Member State of the International Telecommunication Union (ITU) fail to comply with the provisions of these Final Acts;
- 2 that its Government will not accept responsibility for the consequences of reservations made by Member States of ITU;
- 3 that its Government reserves the right to make any additional reservations that it may deem necessary up to the time of deposit of the instruments of ratification.

Original: English

For the United States of America:

- 1 The United States of America refers to declarations made by various Member States, including Nos. 51 and 39, reserving their right to take such actions as they may consider necessary to safeguard their interests with respect to application of the provisions of the Constitution and Convention of the International Telecommunication Union (Geneva, 1992), and any amendments thereto. The United States of America reserves the right to take whatever measures it deems necessary to safeguard U.S. interests in response to such actions.
- 2 The United States of America, noting Statement 71 entered by the delegation of Cuba, recalls its right to broadcast to Cuba on appropriate frequencies free of jamming or other wrongful interference and reserves its rights with respect to existing interference and any future interference by Cuba with U.S. broadcasting. The United States also incorporates by reference as if fully stated herein Additional Declaration No. 104 entered in the Final Acts of the International Telecommunication Union Plenipotentiary Conference (Antalya, 2006).

96

Original: English

For the Republic of the Marshall Islands:

Having considered the declarations and reservations contained in Document 427, the delegation of the United States of America, acting on behalf of the Government of the Republic of the Marshall Islands, pursuant to Article 31 of the International Telecommunication Union Convention (Geneva, 1992), as amended by the Plenipotentiary Conference (Kyoto, 1994), declares that it reserves for the Government of the Republic of the Marshall Islands the right to make any declarations or reservations necessary to Marshallese interests should declarations or reservations made by other Member States jeopardize the proper operation of the telecommunication services of the Republic of the Marshall Islands.

97

Original: English

For the Republic of the Philippines:

The delegation of the Republic of the Philippines, having considered Document 427 of WRC-07, declares that it reserves for its Government the right to take any action it deems necessary and appropriate, consistent with its national law to safeguard its interests, should any Member or Members of the International Telecommunication Union (ITU) fail in any way to observe the Final Acts of WRC-07 and the Annexes thereto, or should reservations made by representatives of other Member States jeopardize the operation of its telecommunications, broadcast and radiocommunication network services or prejudice its rights as a sovereign country.

For the Republic of Azerbaijan:

Having considered the declarations included in Document 427, the delegation of the Republic of Azerbaijan in signing the Final Acts of the World Radiocommunication Conference (Geneva, 2007), reserves for its Government the right:

- to take any measures it might deem necessary to safeguard its interests if another Member State of the Union should in any way fail to observe or violate the provisions contained in the Constitution and Convention of the International Telecommunication Union, or those set out in the Resolutions, Decisions, Recommendations, Annexes and Protocols constituting the Final Acts of the World Radiocommunication Conference (Geneva, 2007) or if the reservations made by any Member State should be prejudicial to the operation of radiocommunication services in the Republic of Azerbaijan;
- to take any measures that may be thought fit in order to regulate its domestic telecommunications in accordance with the applicable national laws and regulations on the territories of Azerbaijan. In this context, all radio transmitters or radiocommunication equipment operating within the territories of the Republic of Azerbaijan, without prior agreement of the Government of Azerbaijan, will be assumed as operating illegally.

99

For the Republic of Latvia:

After having considered the declarations and reservations contained in Document 427, the delegation of the Republic of Latvia maintains the declarations and reservations made by itself when signing the Final Acts of previous treaty-making conferences of the Union as if they were in full at this World Radio-communication Conference.

100

For the Kingdom of Cambodia:

After having considered the declarations and reservations contained in Document 427 of the World Radiocommunication Conference (Geneva, 2007), the delegation of Cambodia declares that the Royal Government of the Kingdom of Cambodia reserves the right to take all measures it may deem necessary to protect its sovereignty and national interests, if any of the regulations are used by any country against the sovereign right of the Kingdom of Cambodia to regulate the orderly deployment and operation of its national and international telecommunication and radiocommunication networks.

The delegation of Cambodia further declares that it reserves for its Royal Government the right to make any declaration or reservation at any time if necessary.

101

For the Islamic Republic of Iran:

In the Name of God, the Compassionate, the Merciful.

With respect to Declaration No. 64, the delegation of the Islamic Republic of Iran to the World Radiocommunication Conference (Geneva, 2007) declares that the signature and possible ratification by its Government of the Final Acts of this Conference should not be valid for the Union Member under the name "Israel", and in no way whatsoever imply its recognition by the Islamic Republic of Iran.

Original: English

Original: English

Original: English

Original: English

For Papua New Guinea:

After having considered the declarations and reservations contained in Conference Document 427, the delegation of Papua New Guinea further declares that it reserves for its Government the right to make any additional statements or reservations it may consider necessary up to and including the time when it deposits its instruments of ratification for the Final Acts of the World Radiocommunication Conference (Geneva, 2007).

103

Original: French

For the Republic of Burundi:

Having taken note of the declarations made in Document 427 of the World Radiocommunication Conference (Geneva, 2007), the delegation of the Republic of Burundi declares that its Administration will comply with the provisions of the Final Acts without prejudice to its sovereign right to take any measures that the Government of Burundi may deem necessary to safeguard its telecommunication services in the event of harmful interference caused to the said services by any Member of the Union failing to comply with the provisions of the Radio Regulations as revised and adopted by this Conference.

The delegation of the Republic of Burundi further declares that it reserves for its Government the right to make any declaration or reservation when depositing its instrument of ratification of the Final Acts of the World Radiocommunication Conference (Geneva, 2007).

104

Original: English

For Italy:

Having reviewed the text of the declarations contained in Document 427 and in signing the Final Acts of the World Radiocommunication Conference (Geneva, 2007), the delegation of the Republic of Italy declares that it reserves for its Government the right:

- 1 to take any action and preservation measures it deems necessary should the consequences of reservations by any Member State put in danger Italy's radiocommunication services or affect its sovereignty to comply with the provisions of the Final Acts, the Annexes thereto or the Radio Regulations;
- 2 to express declarations or reservations with respect to the Final Acts of the World Radiocommunication Conference (Geneva, 2007) at the time of deposit of the corresponding instruments of ratification with the International Telecommunication Union.

LXVII

Original: English

For Thailand:

After having considered the declarations and reservations contained in Document 427 and in signing the Final Acts of the World Radiocommunication Conference (Geneva, 2007), the delegation of the Kingdom of Thailand reserves for its Government the right to take any actions and measures it deems necessary to protect its interests should any Member State of the International Telecommunication Union (ITU) fail to fully respect the provisions and Resolutions of the Final Acts or to comply with them, or should reservations by any Member State jeopardize in any way the telecommunication services of the Kingdom of Thailand.

106

Original: French

For the People's Democratic Republic of Algeria:

After having noted the declarations expressed in Document 427 of the World Radiocommunication Conference (Geneva, 2007), the delegation of the People's Democratic Republic of Algeria to WRC-07 hereby declares, in the name of its Government, and by virtue of the powers with which it has been invested,

that it reserves for its Government the right:

- 1 to take any measures that it may deem necessary to safeguard its national interests should they be affected by the decisions taken at this Conference, or should other countries or administrations fail in any way whatsoever to comply with the provisions of the instruments amending the Constitution and Convention of ITU or the Annexes, Protocols or Rules attached thereto, or the Final Acts of this Conference, or should any reservations, declarations, or additional reservations or declarations made by other countries or administrations infringe the normal operation of its telecommunication services or threaten the full exercise of the sovereign rights of the People's Democratic Republic of Algeria;
- 2 not to accept responsibility in respect of the consequences of any reservations made by other Members of the Union;
- 3 to make any additional declarations or reservations concerning the Final Acts of the World Radiocommunication Conference (Geneva, 2007) when it deposits the corresponding instruments of ratification with the International Telecommunication Union.

ARTICLES

PAGE LAISSEE EN BLANC INTENTIONNELLEMENT

PAGE INTENTIONALLY LEFT BLANK

ARTICLE 2

Nomenclature

Section I - Frequency and wavelength bands

MOD COM6/382/1 (B20/414/1)

2.1 The radio spectrum shall be subdivided into nine frequency bands, which shall be designated by progressive whole numbers in accordance with the following table. As the unit of frequency is the hertz (Hz), frequencies shall be expressed:

- in kilohertz (kHz), up to and including 3 000 kHz;
- in megahertz (MHz), above 3 MHz, up to and including 3 000 MHz;
- in gigahertz (GHz), above 3 GHz, up to and including 3 000 GHz.

However, where adherence to these provisions would introduce serious difficulties, for example in connection with the notification and registration of frequencies, the lists of frequencies and related matters, reasonable departures may be made¹. (WRC-07)

¹ 2.1.1

In the application of the Radio Regulations, the Radiocommunication Bureau uses the following units: kHz for frequencies up to 28000 kHz inclusive

MHz for frequencies above 28 000 kHz up to 10 500 MHz inclusive

GHz for frequencies above 10 500 MHz.

ARTICLE 4

Assignment and use of frequencies

Section I – General rules

MOD COM4/296/8 (B9/305/1) (R4/335/1)

4.19 In certain cases provided for in Articles **31** and **51**, aircraft stations are authorized to use frequencies in the bands allocated to the maritime mobile service for the purpose of communicating with stations of that service (see No. **51.73**). (WRC-07)

ARTICLE 5

Frequency allocations

Section I - Regions and areas

MOD COM6/227/1 (B3/224/38) (R6/410/1)

5.14 The "European Broadcasting Area" is bounded on the west by the western boundary of Region 1, on the east by the meridian 40° East of Greenwich and on the south by the parallel 30° North so as to include the northern part of Saudi Arabia and that part of those countries bordering the Mediterranean within these limits. In addition, Armenia, Azerbaijan, Georgia and those parts of the territories of Iraq, Jordan, Syrian Arab Republic, Turkey and Ukraine lying outside the above limits are included in the European Broadcasting Area. (WRC-07)

Section IV – Table of Frequency Allocations (See No. 2.1)

MOD COM5/264/1 (B6/268/1) (R3/292/1)

5.55 Additional allocation: in Armenia, Azerbaijan, the Russian Federation, Georgia, Kyrgyzstan, Tajikistan and Turkmenistan, the band 14-17 kHz is also allocated to the radionavigation service on a primary basis. (WRC-07)

MOD COM5/264/2 (B6/268/2) (R3/292/2)

5.56 The stations of services to which the bands 14-19.95 kHz and 20.05-70 kHz and in Region 1 also the bands 72-84 kHz and 86-90 kHz are allocated may transmit standard frequency and time signals. Such stations shall be afforded protection from harmful interference. In Armenia, Azerbaijan, Belarus, Bulgaria, the Russian Federation, Georgia, Kazakhstan, Mongolia, Kyrgyzstan, Slovakia, Tajikistan and Turkmenistan, the frequencies 25 kHz and 50 kHz will be used for this purpose under the same conditions. (WRC-07)

MOD COM4/296/57 (B9/305/2) (R4/335/2)

110-255 kHz

Allocation to services			
Region 1Region 2Region 3			
130-135.7	130-135.7	130-135.7	
FIXED	FIXED	FIXED	
MARITIME MOBILE	MARITIME MOBILE	MARITIME MOBILE	
		RADIONAVIGATION	
5.64 5.67	5.64	5.64	
135.7-137.8	135.7-137.8	135.7-137.8	
FIXED	FIXED	FIXED	
MARITIME MOBILE	MARITIME MOBILE	MARITIME MOBILE	
Amateur 5.67A	Amateur 5.67A	RADIONAVIGATION	
		Amateur 5.67A	
5.64 5.67 5.67B	5.64	5.64 5.67B	
137.8-148.5	137.8-160	137.8-160	
FIXED	FIXED	FIXED	
MARITIME MOBILE	MARITIME MOBILE	MARITIME MOBILE	
5.64 5.67		RADIONAVIGATION	
	5.64	5.64	

MOD COM5/264/3 (B6/268/3) (R3/292/3)

5.67 Additional allocation: in Mongolia, Kyrgyzstan and Turkmenistan, the band 130-148.5 kHz is also allocated to the radionavigation service on a secondary basis. Within and between these countries this service shall have an equal right to operate. (WRC-07)

ADD COM4/296/58 (B9/305/3) (R4/335/3)

5.67A Stations in the amateur service using frequencies in the band 135.7-137.8 kHz shall not exceed a maximum radiated power of 1 W (e.i.r.p.) and shall not cause harmful interference to stations of the radionavigation service operating in countries listed in No. **5.67**. (WRC-07)

ADD COM4/296/59 (B9/305/4) (R4/335/4)

5.67B The use of the band 135.7-137.8 kHz in Algeria, Egypt, Iran (Islamic Republic of), Iraq, Libyan Arab Jamahiriya, Lebanon, Syrian Arab Republic, Sudan and Tunisia is limited to the fixed and maritime mobile services. The amateur service shall not be used in the above-mentioned countries in the band 135.7-137.8 kHz, and this should be taken into account by the countries authorizing such use. (WRC-07)

MOD COM5/264/4 (B6/268/4) (R3/292/4)

5.70 Alternative allocation: in Angola, Botswana, Burundi, the Central African Rep., Congo (Rep. of the), Ethiopia, Kenya, Lesotho, Madagascar, Malawi, Mozambique, Namibia, Nigeria, Oman, the Dem. Rep. of the Congo, Rwanda, South Africa, Swaziland, Tanzania, Chad, Zambia and Zimbabwe, the band 200-283.5 kHz is allocated to the aeronautical radionavigation service on a primary basis. (WRC-07)

MOD COM4/332/1 (B13/347/1) (R7/411/1)

Allocation to services			
Region 1 Region 2 Region 3			
415-435	415-495	1	
MARITIME MOBILE 5.79	MARITIME MOBILE 5.79 5.	79A	
AERONAUTICAL RADIONAVIGATION	Aeronautical radionavigation 5.80		
5.72			
435-495			
MARITIME MOBILE 5.79 5.79A			
Aeronautical radionavigation			
5.72 5.82	5.77 5.78 5.82		

200-495 kHz

MOD COM5/264/5 (B6/268/5) (R3/292/5)

5.75 *Different category of service:* in Armenia, Azerbaijan, Belarus, the Russian Federation, Georgia, Moldova, Kyrgyzstan, Tajikistan, Turkmenistan, Ukraine and the Black Sea areas of Romania, the allocation of the band 315-325 kHz to the maritime radionavigation service is on a primary basis under the condition that in the Baltic Sea area, the assignment of frequencies in this band to new stations in the maritime or aeronautical radionavigation services shall be subject to prior consultation between the administrations concerned. (WRC-07)

MOD COM6/341/1 (B14/365/1) (R7/411/2)

5.77 Different category of service: in Australia, China, the French Overseas Communities of Region 3, India, Iran (Islamic Republic of), Japan, Pakistan, Papua New Guinea and Sri Lanka, the allocation of the band 415-495 kHz to the aeronautical radionavigation service is on a primary basis. Administrations in these countries shall take all practical steps necessary to ensure that aeronautical radionavigation stations in the band 435-495 kHz do not cause interference to reception by coast stations of ship stations transmitting on frequencies designated for ship stations on a worldwide basis (see No. **52.39**). (WRC-07)

MOD COM4/332/3 (B13/347/2) (R7/411/3)

5.79A When establishing coast stations in the NAVTEX service on the frequencies 490 kHz, 518 kHz and 4209.5 kHz, administrations are strongly recommended to coordinate the operating characteristics in accordance with the procedures of the International Maritime Organization (IMO) (see Resolution **339** (**Rev.WRC-07**). (WRC-07)

MOD COM4/332/5 (B13/347/4) (R7/411/5)

5.82 In the maritime mobile service, the frequency 490 kHz is to be used exclusively for the transmission by coast stations of navigational and meteorological warnings and urgent information to ships, by means of narrow-band direct-printing telegraphy. The conditions for use of the frequency 490 kHz are prescribed in Articles **31** and **52**. In using the band 415-495 kHz for the aeronautical radionavigation service, administrations are requested to ensure that no harmful interference is caused to the frequency 490 kHz. (WRC-07)

MOD COM4/332/2 (B13/347/5) (R7/411/6)

Allocation to services			
Region 1 Region 2 Region 3			
495-505 MOBILE 5.82A			
	5.82B		
505-526.5	505-510	505-526.5	
MARITIME MOBILE 5.79 5.79A 5.84	MARITIME MOBILE 5.79	MARITIME MOBILE 5.79 5.79A 5.84	
AERONAUTICAL RADIONAVIGATION		AERONAUTICAL RADIONAVIGATION	
		Aeronautical mobile	
	510-525	Land mobile	
	MOBILE 5.79A 5.84		
	AERONAUTICAL RADIONAVIGATION		
5.72			

495-1800 kHz

ADD COM4/332/4 (B13/347/3) (R7/411/4)

5.82A The use of the band 495-505 kHz is limited to radiotelegraphy. (WRC-07)

ADD COM4/332/7 (B13/347/7) (R7/411/8)

5.82B Administrations authorizing the use of frequencies in the band 495-505 kHz by services other than the maritime mobile service shall ensure that no harmful interference is caused to the maritime mobile service in this band or to the services having allocations in the adjacent bands, noting in particular the conditions of use of the frequencies 490 kHz and 518 kHz, as prescribed in Articles **31** and **52**. (WRC-07)

SUP COM4/332/6 (B13/347/6) (R7/411/7)

5.83

MOD COM4/332/8 (B13/347/8) (R7/411/9)

5.84 The conditions for the use of the frequency 518 kHz by the maritime mobile service are prescribed in Articles **31** and **52**. (WRC-07)

MOD COM5/264/6 (B6/268/6) (R3/292/6)

5.93 Additional allocation: in Angola, Armenia, Azerbaijan, Belarus, the Russian Federation, Georgia, Hungary, Kazakhstan, Latvia, Lithuania, Moldova, Mongolia, Nigeria, Uzbekistan, Poland, Kyrgyzstan, Slovakia, the Czech Rep., Tajikistan, Chad, Turkmenistan and Ukraine, the bands 1625-1635 kHz, 1800-1810 kHz and 2160-2170 kHz are also allocated to the fixed and land mobile services on a primary basis, subject to agreement obtained under No. **9.21**. (WRC-07)

MOD COM5/264/7 (B6/268/7) (R3/292/7)

5.98 Alternative allocation: in Angola, Armenia, Azerbaijan, Belarus, Belgium, Cameroon, Congo (Rep. of the), Denmark, Egypt, Eritrea, Spain, Ethiopia, the Russian Federation, Georgia, Greece, Italy, Kazakhstan, Lebanon, Lithuania, Moldova, the Syrian Arab Republic, Kyrgyzstan, Somalia, Tajikistan, Tunisia, Turkmenistan, Turkey and Ukraine, the band 1810-1830 kHz is allocated to the fixed and mobile, except aeronautical mobile, services on a primary basis. (WRC-07)

MOD COM5/264/8 (B6/268/8) (R3/292/8)

5.99 Additional allocation: in Saudi Arabia, Austria, Iraq, the Libyan Arab Jamahiriya, Uzbekistan, Slovakia, Romania, Serbia, Slovenia, Chad, and Togo, the band 1810-1830 kHz is also allocated to the fixed and mobile, except aeronautical mobile, services on a primary basis. (WRC-07)

MOD COM5/264/9 (B6/268/9) (R3/292/9)

5.102 Alternative allocation: in Bolivia, Chile, Mexico, Paraguay, Peru and Uruguay, the band 1 850-2 000 kHz is allocated to the fixed, mobile except aeronautical mobile, radiolocation and radionavigation services on a primary basis. (WRC-07)

MOD COM4/332/9 (B13/347/9) (R7/411/10)

5.108 The carrier frequency 2 182 kHz is an international distress and calling frequency for radiotelephony. The conditions for the use of the band 2 173.5-2 190.5 kHz are prescribed in Articles **31** and **52**. (WRC-07)

MOD COM4/332/10 (B13/347/10) (R7/411/11)

5.111 The carrier frequencies 2182 kHz, 3023 kHz, 5680 kHz, 8364 kHz and the frequencies 121.5 MHz, 156.525 MHz, 156.8 MHz and 243 MHz may also be used, in accordance with the procedures in force for terrestrial radiocommunication services, for search and rescue operations concerning manned space vehicles. The conditions for the use of the frequencies are prescribed in Article **31**.

The same applies to the frequencies 10 003 kHz, 14 993 kHz and 19 993 kHz, but in each of these cases emissions must be confined in a band of ± 3 kHz about the frequency. (WRC-07)

MOD COM5/264/10 (B6/268/10) (R3/292/10)

5.112 Alternative allocation: in Denmark, Malta, Serbia and Sri Lanka, the band 2194-2300 kHz is allocated to the fixed and mobile, except aeronautical mobile, services on a primary basis. (WRC-07)

MOD COM5/264/11 (B6/268/11) (R3/292/11)

5.114 Alternative allocation: in Denmark, Iraq, Malta and Serbia, the band 2 502-2 625 kHz is allocated to the fixed and mobile, except aeronautical mobile, services on a primary basis. (WRC-07)

MOD COM4/332/11 (B13/347/11) (R7/411/12)

5.115 The carrier (reference) frequencies 3023 kHz and 5680 kHz may also be used, in accordance with Article **31**, by stations of the maritime mobile service engaged in coordinated search and rescue operations. (WRC-07)

MOD COM5/264/12 (B6/268/12) (R3/292/12)

5.117 Alternative allocation: in Côte d'Ivoire, Denmark, Egypt, Liberia, Malta, Serbia, Sri Lanka and Togo, the band 3155-3200 kHz is allocated to the fixed and mobile, except aeronautical mobile, services on a primary basis. (WRC-07)

MOD COM5/264/13 (B6/268/13) (R3/292/13)

5.119 Additional allocation: in Honduras, Mexico and Peru, the band 3 500-3 750 kHz is also allocated to the fixed and mobile services on a primary basis. (WRC-07)

MOD COM5/264/14 (B6/268/14) (R3/292/14)

5.122 Alternative allocation: in Bolivia, Chile, Ecuador, Paraguay, Peru and Uruguay, the band 3750-4000 kHz is allocated to the fixed and mobile, except aeronautical mobile, services on a primary basis. (WRC-07)

MOD COM4/380/63 (B17/404/1)

5.128 Frequencies in the bands 4063-4123 kHz and 4130-4438 kHz may be used exceptionally by stations in the fixed service, communicating only within the boundary of the country in which they are located, with a mean power not exceeding 50 W, on condition that harmful interference is not caused to the maritime mobile service. In addition, in Afghanistan, Argentina, Armenia, Azerbaijan, Belarus, Botswana, Burkina Faso, the Central African Rep., China, the Russian Federation, Georgia, India, Kazakhstan, Mali, Niger, Kyrgyzstan, Tajikistan, Chad, Turkmenistan and Ukraine, in the bands 4063-4123 kHz, 4130-4133 kHz and 4408-4438 kHz, stations in the fixed service, with a mean power not exceeding 1 kW, can be operated on condition that they are situated at least 600 km from the coast and that harmful interference is not caused to the maritime mobile service. (WRC-07)

SUP COM4/380/64 (B17/404/2)

5.129

MOD COM4/332/12 (B13/347/12) (R7/411/13)

5.130 The conditions for the use of the carrier frequencies 4125 kHz and 6215 kHz are prescribed in Articles **31** and **52**. (WRC-07)

MOD COM5/264/15 (B6/268/15) (R3/292/15)

5.133 Different category of service: in Armenia, Azerbaijan, Belarus, the Russian Federation, Georgia, Kazakhstan, Latvia, Lithuania, Uzbekistan, Kyrgyzstan, Tajikistan, Turkmenistan and Ukraine, the allocation of the band 5 130-5 250 kHz to the mobile, except aeronautical mobile, service is on a primary basis (see No. **5.33**). (WRC-07)

MOD COM4/380/65 (B17/404/3)

5.134 The use of the bands $5\,900-5\,950\,$ kHz, $7\,300-7\,350\,$ kHz, $9\,400-9\,500\,$ kHz, $11\,600-11\,650\,$ kHz, $12\,050-12\,100\,$ kHz, $13\,570-13\,600\,$ kHz, $13\,800-13\,870\,$ kHz, $15\,600-15\,800\,$ kHz, $17\,480-17\,550\,$ kHz and $18\,900-19\,020\,$ kHz by the broadcasting service is subject to the application of the procedure of Article **12**. Administrations are encouraged to use these bands to facilitate the introduction of digitally modulated emissions in accordance with the provisions of Resolution **517 (Rev.WRC-07)**. (WRC-07)

MOD COM4/380/66 (B17/404/4)

5.136 Additional allocation: frequencies in the band 5 900-5 950 kHz may be used by stations in the following services, communicating only within the boundary of the country in which they are located: fixed service (in Regions), land mobile service (in Region 1), mobile except aeronautical mobile (R) service (in Regions 2 and 3), on condition that harmful interference is not caused to the broadcasting service. When using frequencies for these services, administrations are urged to use the minimum power required and to take account of the seasonal use of frequencies by the broadcasting service published in accordance with the Radio Regulations. (WRC-07)

MOD COM5/264/16 (B6/268/16) (R3/292/16)

5.139 Different category of service: until 29 March 2009, in Armenia, Azerbaijan, Belarus, the Russian Federation, Georgia, Kazakhstan, Latvia, Lithuania, Mongolia, Uzbekistan, Kyrgyzstan, Tajikistan, Turkmenistan and Ukraine, the allocation of the band 6765-7000 kHz to the land mobile service is on a primary basis (see No. **5.33**). (WRC-07)

MOD COM4/380/67 (B17/404/5)

5.143 Additional allocation: frequencies in the band 7300-7350 kHz may be used by stations in the fixed service and in the land mobile service, communicating only within the boundary of the country in which they are located, on condition that harmful interference is not caused to the broadcasting service. When using frequencies for these services, administrations are urged to use the minimum power required and to take account of the seasonal use of frequencies by the broadcasting service published in accordance with the Radio Regulations. (WRC-07)

MOD COM4/332/13 (B13/347/13) (R7/411/14)

5.145 The conditions for the use of the carrier frequencies 8 291 kHz, 12 290 kHz and 16 420 kHz are prescribed in Articles 31 and 52. (WRC-07)

MOD COM4/380/68 (B17/404/6)

5.146 Additional allocation: frequencies in the bands 9400-9500 kHz, 11600-11650 kHz, 12050-12100 kHz, 15600-15800 kHz, 17480-17550 kHz and 18900-19020 kHz may be used by stations in the fixed service, communicating only within the boundary of the country in which they are located, on condition that harmful interference is not caused to the broadcasting service. When using frequencies in the fixed service, administrations are urged to use the minimum power required and to take account of the seasonal use of frequencies by the broadcasting service published in accordance with the Radio Regulations. (WRC-07)

(MOD) COM5/198/1 COM5/228/1

5.149 In making assignments to stations of other services to which the bands:

13 360-13 410 kHz,	4950-4990 MHz,	102-109.5 GHz,
25 550-25 670 kHz,	4 990-5 000 MHz,	111.8-114.25 GHz,
37.5-38.25 MHz,	6650-6675.2 MHz,	128.33-128.59 GHz,
73-74.6 MHz in Regions 1 and 3,	10.6-10.68 GHz,	129.23-129.49 GHz,
150.05-153 MHz in Region 1,	14.47-14.5 GHz,	130-134 GHz,
322-328.6 MHz,	22.01-22.21 GHz,	136-148.5 GHz,
406.1-410 MHz,	22.21-22.5 GHz,	151.5-158.5 GHz,
608-614 MHz in Regions 1 and 3,	22.81-22.86 GHz,	168.59-168.93 GHz,
1 330-1 400 MHz,	23.07-23.12 GHz,	171.11-171.45 GHz,
1 610.6-1 613.8 MHz,	31.2-31.3 GHz,	172.31-172.65 GHz,
1 660-1 670 MHz,	31.5-31.8 GHz in Regions 1 and 3,	173.52-173.85 GHz,
1718.8-1722.2 MHz,	36.43-36.5 GHz,	195.75-196.15 GHz,
2 655-2 690 MHz,	42.5-43.5 GHz,	209-226 GHz,
3 260-3 267 MHz,	48.94-49.04 GHz,	241-250 GHz,
3 332-3 339 MHz,	76-86 GHz,	252-275 GHz
3 345.8-3 352.5 MHz,	92-94 GHz,	
4825-4835 MHz,	94.1-100 GHz,	

are allocated, administrations are urged to take all practicable steps to protect the radio astronomy service from harmful interference. Emissions from spaceborne or airborne stations can be particularly serious sources of interference to the radio astronomy service (see Nos. **4.5** and **4.6** and Article **29**). (WRC-07)

MOD COM4/380/69 (B17/404/7)

5.151 Additional allocation: frequencies in the bands 13 570-13 600 kHz and 13 800-13 870 kHz may be used by stations in the fixed service and in the mobile except aeronautical mobile (R) service, communicating only within the boundary of the country in which they are located, on the condition that harmful interference is not caused to the broadcasting service. When using frequencies in these services, administrations are urged to use the minimum power required and to take account of the seasonal use of frequencies by the broadcasting service published in accordance with the Radio Regulations. (WRC-07)

MOD COM5/264/17 (B6/268/17) (R3/292/17)

5.155 Additional allocation: in Armenia, Azerbaijan, Belarus, the Russian Federation, Georgia, Kazakhstan, Moldova, Mongolia, Uzbekistan, Kyrgyzstan, Slovakia, Tajikistan, Turkmenistan and Ukraine, the band 21850-21870 kHz is also allocated to the aeronautical mobile (R) service on a primary basis. (WRC-07)

MOD COM5/264/18 (B6/268/18) (R3/292/18)

5.155A In Armenia, Azerbaijan, Belarus, the Russian Federation, Georgia, Kazakhstan, Moldova, Mongolia, Uzbekistan, Kyrgyzstan, Slovakia, Tajikistan, Turkmenistan and Ukraine, the use of the band 21 850-21 870 kHz by the fixed service is limited to provision of services related to aircraft flight safety. (WRC-07)

MOD COM5/264/19 (B6/268/19) (R3/292/19)

5.162A Additional allocation: in Germany, Austria, Belgium, Bosnia and Herzegovina, China, Vatican, Denmark, Spain, Estonia, the Russian Federation, Finland, France, Ireland, Iceland, Italy, Latvia, The Former Yugoslav Republic of Macedonia, Liechtenstein, Lithuania, Luxembourg, Monaco, Montenegro, Norway, the Netherlands, Poland, Portugal, Slovakia, the Czech Rep., the United Kingdom, Serbia, Slovenia, Sweden and Switzerland the band 46-68 MHz is also allocated to the radiolocation service on a secondary basis. This use is limited to the operation of wind profiler radars in accordance with Resolution **217 (WRC-97)**. (WRC-07)

MOD COM5/264/20 (B6/268/20) (R3/292/20)

5.163 Additional allocation: in Armenia, Belarus, the Russian Federation, Georgia, Hungary, Kazakhstan, Latvia, Lithuania, Moldova, Uzbekistan, Kyrgyzstan, Slovakia, the Czech Rep., Tajikistan, Turkmenistan and Ukraine, the bands 47-48.5 MHz and 56.5-58 MHz are also allocated to the fixed and land mobile services on a secondary basis. (WRC-07)

MOD COM5/264/21 (B6/268/21) (R3/292/21)

5.164 Additional allocation: in Albania, Germany, Austria, Belgium, Bosnia and Herzegovina, Botswana, Bulgaria, Côte d'Ivoire, Denmark, Spain, Estonia, Finland, France, Gabon, Greece, Ireland, Israel, Italy, the Libyan Arab Jamahiriya, Jordan, Lebanon, Liechtenstein, Luxembourg, Madagascar, Mali, Malta, Morocco, Mauritania, Monaco, Montenegro, Nigeria, Norway, the Netherlands, Poland, Syrian Arab Republic, Romania, the United Kingdom, Serbia, Slovenia, Sweden, Switzerland, Swaziland, Chad, Togo, Tunisia and Turkey, the band 47-68 MHz, in South Africa the band 47-50 MHz, in the Czech Rep. the band 66-68 MHz, and in Latvia and Lithuania the band 48.5-56.5 MHz, are also allocated to the land mobile service on a primary basis. However, stations of the land mobile service in the countries mentioned in connection with each band referred to in this footnote shall not cause harmful interference to, or claim protection from, existing or planned broadcasting stations of countries other than those mentioned in connection with the band. (WRC-07)

MOD COM5/264/22 (B6/268/22) (R3/292/22)

5.167 Alternative allocation: in Bangladesh, Brunei Darussalam, India, Iran (Islamic Republic of), Pakistan, Singapore and Thailand, the band 50-54 MHz is allocated to the fixed, mobile and broadcasting services on a primary basis. (WRC-07)

ADD COM5/264/23 (B6/268/23) (R3/292/23)

5.167A Additional allocation: in Indonesia, the band 50-54 MHz is also allocated to the fixed, mobile and broadcasting services on a primary basis. (WRC-07)

SUP COM5/264/24 (B6/268/24) (R3/292/24)

5.174

MOD COM5/264/25 (B6/268/25) (R3/292/25)

5.175 Alternative allocation: in Armenia, Azerbaijan, Belarus, the Russian Federation, Georgia, Kazakhstan, Moldova, Uzbekistan, Kyrgyzstan, Tajikistan, Turkmenistan and Ukraine, the bands 68-73 MHz and 76-87.5 MHz are allocated to the broadcasting service on a primary basis. In Latvia and Lithuania, the bands 68-73 MHz and 76-87.5 MHz are allocated to the broadcasting and mobile, except aeronautical mobile, services on a primary basis. The services to which these bands are allocated in other countries and the broadcasting service in the countries listed above are subject to agreements with the neighbouring countries concerned. (WRC-07)

MOD COM5/264/26 (B6/268/26) (R3/292/26)

5.176 Additional allocation: in Australia, China, Korea (Rep. of), the Philippines, the Dem. People's Rep. of Korea and Samoa, the band 68-74 MHz is also allocated to the broadcasting service on a primary basis. (WRC-07)

MOD COM5/264/27 (B6/268/27) (R3/292/27)

5.177 Additional allocation: in Armenia, Azerbaijan, Belarus, the Russian Federation, Georgia, Kazakhstan, Uzbekistan, Kyrgyzstan, Tajikistan, Turkmenistan and Ukraine, the band 73-74 MHz is also allocated to the broadcasting service on a primary basis, subject to agreement obtained under No. **9.21**. (WRC-07)

MOD COM5/264/28 (B6/268/28) (R3/292/28)

5.179 Additional allocation: in Armenia, Azerbaijan, Belarus, China, the Russian Federation, Georgia, Kazakhstan, Lithuania, Mongolia, Kyrgyzstan, Slovakia, Tajikistan, Turkmenistan and Ukraine, the bands 74.6-74.8 MHz and 75.2-75.4 MHz are also allocated to the aeronautical radionavigation service, on a primary basis, for ground-based transmitters only. (WRC-07)

MOD COM4/318/5 (B11/329/1) (R6/410/2) COM4/332/15 (B13/347/14) (R7/411/15) COM5/265/1 (B6/268/29) (R3/292/29)

Allocation to services			
Region 1	Region 2	Region 3	
108-117.975	AERONAUTICAL RADIONAVIGAT	TION	
	5.197 5.197A		
117.975-137	AERONAUTICAL MOBILE (R)		
	5.111 5.200 5.201 5.202		
137-137.025	SPACE OPERATION (space-to-Earth))	
	METEOROLOGICAL-SATELLITE (space-to-Earth)	
	MOBILE-SATELLITE (space-to-Earth) 5.208A 5.208B 5.209		
	SPACE RESEARCH (space-to-Earth)		
	Fixed		
	Mobile except aeronautical mobile (R)		
	5.204 5.205 5.206 5.207 5.208		
137.025-137.175	SPACE OPERATION (space-to-Earth)		
	METEOROLOGICAL-SATELLITE (space-to-Earth)		
	SPACE RESEARCH (space-to-Earth)		
	Fixed		
	Mobile-satellite (space-to-Earth) 5.208	3A 5.208B 5.209	
	Mobile except aeronautical mobile (R)		
	5.204 5.205 5.206 5.207 5.208		

75.2-137.175 MHz

SUP COM5/264/29 (B6/268/30) (R3/292/30)

5.184

MOD COM5/264/30 (B6/268/31) (R3/292/31)

5.194 Additional allocation: in Azerbaijan, Kyrgyzstan, Somalia and Turkmenistan, the band 104-108 MHz is also allocated to the mobile, except aeronautical mobile (R), service on a secondary basis. (WRC-07)

MOD COM5/264/31 (B6/268/32) (R3/292/32)

5.197 Additional allocation: in Pakistan and the Syrian Arab Republic, the band 108-111.975 MHz is also allocated to the mobile service on a secondary basis, subject to agreement obtained under No. **9.21**. In order to ensure that harmful interference is not caused to stations of the aeronautical radionavigation service, stations of the mobile service shall not be introduced in the band until it is no longer required for the aeronautical radionavigation service by any administration which may be identified in the application of the procedures invoked under No. **9.21**. (WRC-07)

MOD COM4/318/6 (B11/329/3) (R6/410/4)

5.197A Additional allocation: the band 108-117.975 MHz is also allocated on a primary basis to the aeronautical mobile (R) service, limited to systems operating in accordance with recognized international aeronautical standards. Such use shall be in accordance with Resolution **413** (**Rev.WRC-07**). The use of the band 108-112 MHz by the aeronautical mobile (R) service shall be limited to systems composed of ground-based transmitters and associated receivers that provide navigational information in support of air navigation functions in accordance with recognized international aeronautical standards. (WRC-07)

SUP	COM4/318/3	(B11/329/4)	(R6/410/5)
5.198			
SUP	COM4/332/14	(B13/347/15)	(R7/411/17)
5.199			

MOD COM4/332/16 (B13/347/16) (R7/411/18)

5.200 In the band 117.975-137 MHz, the frequency 121.5 MHz is the aeronautical emergency frequency and, where required, the frequency 123.1 MHz is the aeronautical frequency auxiliary to 121.5 MHz. Mobile stations of the maritime mobile service may communicate on these frequencies under the conditions laid down in Article **31** for distress and safety purposes with stations of the aeronautical mobile service. (WRC-07)

SUP	COM6/341/3	(B14/365/3)	(R7/411/19)
5.203			
SUP 5.203A	COM5/264/32	(B6/268/33)	(R3/292/33)
SUP	COM6/341/4	(B14/365/4)	(R7/411/20)
5.203B		~ /	
MOD	COM5/264/33	(B6/268/34)	(R3/292/34)

5.204 Different category of service: in Afghanistan, Saudi Arabia, Bahrain, Bangladesh, Brunei Darussalam, China, Cuba, the United Arab Emirates, India, Indonesia, Iran (Islamic Republic of), Iraq, Kuwait, Montenegro, Oman, Pakistan, the Philippines, Qatar, Serbia, Singapore, Thailand and Yemen, the band 137-138 MHz is allocated to the fixed and mobile, except aeronautical mobile (R), services on a primary basis (see No. **5.33**). (WRC-07)

MOD COM5/265/3 (B6/268/35) (R3/292/35)

5.208A In making assignments to space stations in the mobile-satellite service in the bands 137-138 MHz, 387-390 MHz and 400.15-401 MHz, administrations shall take all practicable steps to protect the radio astronomy service in the bands 150.05-153 MHz, 322-328.6 MHz, 406.1-410 MHz and 608-614 MHz from harmful interference from unwanted emissions. The threshold levels of interference detrimental to the radio astronomy service are shown in the relevant ITU-R Recommendation. (WRC-07)

MOD	COM5/265/6	(B6/268/57)	(R3/292/57)
5.208B*	In the bands:		

137-138 MHz, 387-390 MHz, 400.15-401 MHz, 1 452-1 492 MHz, 1 525-1 610 MHz, 1 613.8-1 626.5 MHz, 2 655-2 690 MHz, 2 1.4-22 GHz.

~~~~

MOD

Resolution 739 (Rev.WRC-07) applies. (WRC-07)

<sup>\*</sup> This provision was previously numbered as No. **5.347A**. It was renumbered to preserve the sequential order. Consequential modifications, if any, to other parts of the Table will be made in the 2008 Edition of the Radio Regulations.

| MOD COM5/265/2 | (B6/268/36) | (R3/292/36) |
|----------------|-------------|-------------|
|----------------|-------------|-------------|

# Allocation to services Region 2 Region 1 Region 3 137.175-137.825 SPACE OPERATION (space-to-Earth) METEOROLOGICAL-SATELLITE (space-to-Earth) MOBILE-SATELLITE (space-to-Earth) 5.208A 5.208B 5.209 SPACE RESEARCH (space-to-Earth) Fixed Mobile except aeronautical mobile (R) 5.204 5.205 5.206 5.207 5.208 137.825-138 SPACE OPERATION (space-to-Earth) METEOROLOGICAL-SATELLITE (space-to-Earth) SPACE RESEARCH (space-to-Earth) Fixed Mobile-satellite (space-to-Earth) 5.208A 5.208B 5.209 Mobile except aeronautical mobile (R) 5.204 5.205 5.206 5.207 5.208

#### 137.175-148 MHz

MOD COM5/264/34 (B6/268/37) (R3/292/37)

**5.210** Additional allocation: in Italy, the Czech Rep. and the United Kingdom, the bands 138-143.6 MHz and 143.65-144 MHz are also allocated to the space research service (space-to-Earth) on a secondary basis. (WRC-07)

MOD COM5/264/35 (B6/268/38) (R3/292/38)

**5.211** Additional allocation: in Germany, Saudi Arabia, Austria, Bahrain, Belgium, Denmark, the United Arab Emirates, Spain, Finland, Greece, Ireland, Israel, Kenya, Kuwait, The Former Yugoslav Republic of Macedonia, Lebanon, Liechtenstein, Luxembourg, Mali, Malta, Montenegro, Norway, the Netherlands, Qatar, the United Kingdom, Serbia, Slovenia, Somalia, Sweden, Switzerland, Tanzania, Tunisia and Turkey, the band 138-144 MHz is also allocated to the maritime mobile and land mobile services on a primary basis. (WRC-07)

MOD COM5/264/36 (B6/268/39) (R3/292/39)

**5.212** Alternative allocation: in Angola, Botswana, Burundi, Cameroon, the Central African Rep., Congo (Rep. of the), Gabon, Gambia, Ghana, Guinea, Iraq, Libyan Arab Jamahiriya, Jordan, Lesotho, Liberia, Malawi, Mozambique, Namibia, Oman, Uganda, Syrian Arab Republic, the Dem. Rep. of the Congo, Rwanda, Sierra Leone, South Africa, Swaziland, Chad, Togo, Zambia and Zimbabwe, the band 138-144 MHz is allocated to the fixed and mobile services on a primary basis. (WRC-07)

MOD COM5/264/37 (B6/268/40) (R3/292/40)

**5.214** *Additional allocation:* in Eritrea, Ethiopia, Kenya, The Former Yugoslav Republic of Macedonia, Malta, Montenegro, Serbia, Somalia, Sudan and Tanzania, the band 138-144 MHz is also allocated to the fixed service on a primary basis. (WRC-07)

# **MOD** COM4/332/17 (B13/347/17) (R7/411/21)

| Allocation to services                |                                  |                 |  |
|---------------------------------------|----------------------------------|-----------------|--|
| Region 1                              | Region 2                         | Region 3        |  |
| <br>150.05-153                        | 150.05-156.4875                  |                 |  |
|                                       |                                  |                 |  |
| FIXED                                 | FIXED                            |                 |  |
| MOBILE except aeronautical<br>mobile  | MOBILE                           |                 |  |
| RADIO ASTRONOMY                       |                                  |                 |  |
| 5.149                                 |                                  |                 |  |
| 153-154                               |                                  |                 |  |
| FIXED                                 |                                  |                 |  |
| MOBILE except aeronautical mobile (R) |                                  |                 |  |
| Meteorological Aids                   |                                  |                 |  |
| 154-156.4875                          |                                  |                 |  |
| FIXED                                 |                                  |                 |  |
| MOBILE except aeronautical mobile (R) |                                  |                 |  |
| 5.226                                 | 5.225 5.226                      |                 |  |
| 156.4875-156.5625                     | MARITIME MOBILE (distress and ca | alling via DSC) |  |
|                                       | 5.111 5.226 5.227                |                 |  |
| 156.5625-156.7625                     | 156.5625-156.7625                |                 |  |
| FIXED                                 | FIXED                            |                 |  |
| MOBILE except aeronautical mobile (R) | MOBILE                           |                 |  |
| 5.226                                 | 5.225 5.226                      |                 |  |
| 156.7625-156.8375                     | MARITIME MOBILE (distress and ca | alling)         |  |
|                                       | 5.111 5.226                      |                 |  |
| 156.8375-174                          | 156.8375-174                     |                 |  |
| FIXED                                 | FIXED                            |                 |  |
| MOBILE except aeronautical<br>mobile  | MOBILE                           |                 |  |
| 5.226 5.227A 5.229                    | 5.226 5.227A 5.230 5.231         |                 |  |

# 148-223 MHz

MOD COM5/264/38 (B6/268/41) (R3/292/41)

**5.221** Stations of the mobile-satellite service in the band 148-149.9 MHz shall not cause harmful interference to, or claim protection from, stations of the fixed or mobile services operating in accordance with the Table of Frequency Allocations in the following countries: Albania, Algeria, Germany, Saudi Arabia, Australia, Australia, Bahrain, Bangladesh, Barbados, Belarus, Belgium, Benin, Bosnia and Herzegovina, Botswana, Brunei Darussalam, Bulgaria, Cameroon, China, Cyprus, Congo (Rep. of the), Korea (Rep. of), Côte d'Ivoire, Croatia, Cuba, Denmark, Egypt, the United Arab Emirates, Eritrea, Spain, Estonia, Ethiopia, the Russian Federation, Finland, France, Gabon, Ghana, Greece, Guinea, Guinea Bissau, Hungary, India, Iran (Islamic Republic of), Ireland, Iceland, Israel, Italy, the Libyan Arab Jamahiriya, Jamaica, Japan, Jordan, Kazakhstan, Kenya, Kuwait, The Former Yugoslav Republic of Macedonia, Lesotho, Latvia, Lebanon, Liechtenstein, Lithuania, Luxembourg, Malaysia, Mali, Malta, Mauritania, Moldova, Mongolia, Montenegro, Mozambique, Namibia, Norway, New Zealand, Oman, Uganda, Uzbekistan, Pakistan, Panama, Papua New Guinea, Paraguay, the Netherlands, the Philippines, Poland, Portugal, Qatar, the Syrian Arab Republic, Kyrgyzstan, Dem. People's Rep. of Korea, Slovakia, Romania, the United Kingdom, Senegal, Serbia, Sierra Leone, Singapore, Slovenia, Sri Lanka, South Africa, Sweden, Switzerland, Swaziland, Tanzania, Chad, Thailand, Togo, Tonga, Trinidad and Tobago, Tunisia, Turkey, Ukraine, Viet Nam, Yemen, Zambia and Zimbabwe. (WRC-07)

MOD COM4/332/18 (B13/347/18) (R7/411/22)

**5.226** The frequency 156.525 MHz is the international distress, safety and calling frequency for the maritime mobile VHF radiotelephone service using digital selective calling (DSC). The conditions for the use of this frequency and the band 156.4875-156.5625 MHz are contained in Articles **31** and **52**, and in Appendix **18**.

The frequency 156.8 MHz is the international distress, safety and calling frequency for the maritime mobile VHF radiotelephone service. The conditions for the use of this frequency and the band 156.7625-156.8375 MHz are contained in Article **31** and Appendix **18**.

In the bands 156-156.4875 MHz, 156.5625-156.7625 MHz, 156.8375-157.45 MHz, 160.6-160.975 MHz and 161.475-162.05 MHz, each administration shall give priority to the maritime mobile service on only such frequencies as are assigned to stations of the maritime mobile service by the administration (see Articles **31** and **52**, and Appendix **18**).

Any use of frequencies in these bands by stations of other services to which they are allocated should be avoided in areas where such use might cause harmful interference to the maritime mobile VHF radiocommunication service.

However, the frequencies 156.8 MHz and 156.525 MHz and the frequency bands in which priority is given to the maritime mobile service may be used for radiocommunications on inland waterways subject to agreement between interested and affected administrations and taking into account current frequency usage and existing agreements. (WRC-07)

MOD COM4/332/19 (B13/347/19) (R7/411/23)

**5.227** Additional allocation: the bands 156.4875-156.5125 MHz and 156.5375-156.5625 MHz are also allocated to the fixed and land mobile services on a primary basis. The use of these bands by the fixed and land mobile services shall not cause harmful interference to nor claim protection from the maritime mobile VHF radio-communication service. (WRC-07)

ADD COM4/332/20 (B13/347/20) (R7/411/24)

**5.227A** Additional allocation: the bands 161.9625-161.9875 MHz and 162.0125-162.0375 MHz are also allocated to the mobile-satellite service (Earth-to-space) on a secondary basis for the reception of automatic identification system (AIS) emissions from stations operating in the maritime-mobile service (see Appendix **18**). (WRC-07)

MOD COM5/264/39 (B6/268/42) (R3/292/42)

**5.237** Additional allocation: in Congo (Rep. of the), Eritrea, Ethiopia, Gambia, Guinea, the Libyan Arab Jamahiriya, Malawi, Mali, Sierra Leone, Somalia and Chad, the band 174-223 MHz is also allocated to the fixed and mobile services on a secondary basis. (WRC-07)

# MOD

### 220-335.4 MHz

| Allocation to services         |                                    |  |  |  |
|--------------------------------|------------------------------------|--|--|--|
| Region 1   Region 2   Region 3 |                                    |  |  |  |
|                                |                                    |  |  |  |
| 328.6-335.4                    | AERONAUTICAL RADIONAVIGATION 5.258 |  |  |  |
|                                | 5.259                              |  |  |  |

# MOD COM4/332/21 (B13/347/21) (R7/411/25)

**5.256** The frequency 243 MHz is the frequency in this band for use by survival craft stations and equipment used for survival purposes. (WRC-07)

MOD COM5/264/40 (B6/268/43) (R3/292/43)

**5.259** Additional allocation: in Egypt, Israel and the Syrian Arab Republic, the band 328.6-335.4 MHz is also allocated to the mobile service on a secondary basis, subject to agreement obtained under No. **9.21**. In order to ensure that harmful interference is not caused to stations of the aeronautical radionavigation service, stations of the mobile service shall not be introduced in the band until it is no longer required for the aeronautical radionavigation service by any administration which may be identified in the application of the procedure invoked under No. **9.21**. (WRC-07)

MOD COM5/265/4 (B6/268/44) (R3/292/44)

#### 335.4-410 MHz

| Allocation to services |                                                             |  |  |  |
|------------------------|-------------------------------------------------------------|--|--|--|
| Region 1               | Region 2 Region 3                                           |  |  |  |
|                        |                                                             |  |  |  |
| 387-390                | FIXED                                                       |  |  |  |
|                        | MOBILE                                                      |  |  |  |
|                        | Mobile-satellite (space-to-Earth) 5.208A 5.208B 5.254 5.255 |  |  |  |
|                        |                                                             |  |  |  |
| 400.15-401             | METEOROLOGICAL AIDS                                         |  |  |  |
|                        | METEOROLOGICAL-SATELLITE (space-to-Earth)                   |  |  |  |
|                        | MOBILE-SATELLITE (space-to-Earth) 5.208A 5.208B 5.209       |  |  |  |
|                        | SPACE RESEARCH (space-to-Earth) 5.263                       |  |  |  |
|                        | Space operation (space-to-Earth)                            |  |  |  |
|                        | 5.262 5.264                                                 |  |  |  |
|                        |                                                             |  |  |  |

MOD COM5/264/41 (B6/268/45) (R3/292/45)

**5.262** Additional allocation: in Saudi Arabia, Armenia, Azerbaijan, Bahrain, Belarus, Botswana, Colombia, Costa Rica, Cuba, Egypt, the United Arab Emirates, Ecuador, the Russian Federation, Georgia, Hungary, Iran (Islamic Republic of), Iraq, Israel, Jordan, Kazakhstan, Kuwait, Liberia, Malaysia, Moldova, Uzbekistan, Pakistan, the Philippines, Qatar, the Syrian Arab Republic, Kyrgyzstan, Romania, Singapore, Somalia, Tajikistan, Turkmenistan and Ukraine, the band 400.05-401 MHz is also allocated to the fixed and mobile services on a primary basis. (WRC-07)

# MOD COM4/332/22 (B13/347/22) (R7/411/26)

**5.266** The use of the band 406-406.1 MHz by the mobile-satellite service is limited to low power satellite emergency position-indicating radiobeacons (see also Article **31**). (WRC-07)

MOD COM4/394/1 (B22/416/1)

|                                            | Allocation to services                                       |                                            |  |
|--------------------------------------------|--------------------------------------------------------------|--------------------------------------------|--|
| Region 1   Region 2   Region 3             |                                                              |                                            |  |
| <br>450-455                                | FIXED                                                        |                                            |  |
|                                            | MOBILE 5.286AA                                               |                                            |  |
|                                            | 5.209 5.271 5.286 5.286A 5.286                               | 6B 5.286C 5.286D 5.286E                    |  |
| 455-456                                    | 455-456                                                      | 455-456                                    |  |
| FIXED                                      | FIXED                                                        | FIXED                                      |  |
| MOBILE 5.286AA                             | MOBILE 5.286AA                                               | MOBILE 5.286AA                             |  |
|                                            | MOBILE-SATELLITE<br>(Earth-to-space) 5.286A<br>5.286B 5.286C |                                            |  |
| 5.209 5.271 5.286A 5.286B<br>5.286C 5.286E | 5.209                                                        | 5.209 5.271 5.286A 5.286B<br>5.286C 5.286E |  |
| 456-459                                    | FIXED                                                        |                                            |  |
|                                            | MOBILE 5.286AA                                               |                                            |  |
|                                            | 5.271 5.287 5.288                                            |                                            |  |
| 459-460                                    | 459-460                                                      | 459-460                                    |  |
| FIXED                                      | FIXED                                                        | FIXED                                      |  |
| MOBILE 5.286AA                             | MOBILE 5.286AA                                               | MOBILE 5.286AA                             |  |
|                                            | MOBILE-SATELLITE<br>(Earth-to-space) 5.286A<br>5.286B 5.286C |                                            |  |
| 5.209 5.271 5.286A 5.286B<br>5.286C 5.286E | 5.209                                                        | 5.209 5.271 5.286A 5.286B<br>5.286C 5.286E |  |

#### 410-460 MHz

MOD COM5/264/42 (B6/268/46) (R3/292/46)

**5.271** Additional allocation: in Belarus, China, India, Kyrgyzstan and Turkmenistan, the band 420-460 MHz is also allocated to the aeronautical radionavigation service (radio altimeters) on a secondary basis. (WRC-07)

MOD COM5/264/43 (B6/268/47) (R3/292/47)

**5.275** Additional allocation: in Croatia, Estonia, Finland, Libyan Arab Jamahiriya, The Former Yugoslav Republic of Macedonia, Montenegro, Serbia and Slovenia, the bands 430-432 MHz and 438-440 MHz are also allocated to the fixed and mobile, except aeronautical mobile, services on a primary basis. (WRC-07)

MOD COM5/264/44 (B6/268/48) (R3/292/48)

**5.276** Additional allocation: in Afghanistan, Algeria, Saudi Arabia, Bahrain, Bangladesh, Brunei Darussalam, Burkina Faso, Burundi, Egypt, the United Arab Emirates, Ecuador, Eritrea, Ethiopia, Greece, Guinea, India, Indonesia, Iran (Islamic Republic of), Iraq, Israel, Italy, Libyan Arab Jamahiriya, Jordan, Kenya, Kuwait, Lebanon, Malaysia, Malta, Nigeria, Oman, Pakistan, the Philippines, Qatar, the Syrian Arab Republic, the Dem. People's Rep. of Korea, Singapore, Somalia, Switzerland, Tanzania, Thailand, Togo, Turkey and Yemen, the band 430-440 MHz is also allocated to the fixed service on a primary basis and the bands 430-435 MHz and 438-440 MHz are also allocated to the mobile, service on a primary basis. (WRC-07)

MOD COM5/264/45 (B6/268/49) (R3/292/49)

**5.277** Additional allocation: in Angola, Armenia, Azerbaijan, Belarus, Cameroon, Congo (Rep. of the), Djibouti, the Russian Federation, Georgia, Hungary, Israel, Kazakhstan, Mali, Moldova, Mongolia, Uzbekistan, Poland, Kyrgyzstan, Slovakia, Romania, Rwanda, Tajikistan, Chad, Turkmenistan and Ukraine, the band 430-440 MHz is also allocated to the fixed service on a primary basis. (WRC-07)

MOD COM5/264/46 (B6/268/50) (R3/292/50)

**5.280** In Germany, Austria, Bosnia and Herzegovina, Croatia, The Former Yugoslav Republic of Macedonia, Liechtenstein, Montenegro, Portugal, Serbia, Slovenia and Switzerland, the band 433.05-434.79 MHz (centre frequency 433.92 MHz) is designated for industrial, scientific and medical (ISM) applications. Radiocommunication services of these countries operating within this band must accept harmful interference which may be caused by these applications. ISM equipment operating in this band is subject to the provisions of No. **15.13**. (WRC-07)

ADD COM4/394/2 (B22/416/3)

**5.286AA** The band 450-470 MHz is identified for use by administrations wishing to implement International Mobile Telecommunications (IMT). See Resolution **224 (Rev.WRC-07)**. This identification does not preclude the use of this band by any application of the services to which it is allocated and does not establish priority in the Radio Regulations. (WRC-07)

MOD COM5/264/47 (B6/268/51) (R3/292/51)

**5.286D** Additional allocation: in Canada, the United States and Panama, the band 454-455 MHz is also allocated to the mobile-satellite service (Earth-to-space) on a primary basis. (WRC-07)

MOD COM5/264/48 (B6/268/52) (R3/292/52)

**5.286E** Additional allocation: in Cape Verde, Nepal and Nigeria, the bands 454-456 MHz and 459-460 MHz are also allocated to the mobile-satellite (Earth-to-space) service on a primary basis. (WRC-07)

MOD COM4/332/25 (B13/347/24) (R7/411/28)

**5.287** In the maritime mobile service, the frequencies 457.525 MHz, 457.550 MHz, 457.575 MHz, 467.525 MHz, 467.550 MHz and 467.575 MHz may be used by on-board communication stations. Where needed, equipment designed for 12.5 kHz channel spacing using also the additional frequencies 457.5375 MHz, 457.5625 MHz, 467.5375 MHz and 467.5625 MHz may be introduced for on-board communications. The use of these frequencies in territorial waters may be subject to the national regulations of the administration concerned. The characteristics of the equipment used shall conform to those specified in Recommendation ITU-R M.1174-2. (WRC-07)

| MOD | COM4/211/1 | (B3/224/1) | (B23/418/1) | (R9/425/1) |
|-----|------------|------------|-------------|------------|
|-----|------------|------------|-------------|------------|

460-890 MHz

| Allocation to services                                                                                                                                              |                                                                                                                              |                                                                                         |  |
|---------------------------------------------------------------------------------------------------------------------------------------------------------------------|------------------------------------------------------------------------------------------------------------------------------|-----------------------------------------------------------------------------------------|--|
| Region 1                                                                                                                                                            | Region 2                                                                                                                     | Region 3                                                                                |  |
| 460-470                                                                                                                                                             | FIXED<br>MOBILE 5.286AA<br>Meteorological-satellite (space-to-Ear<br>5.287 5.288 5.289 5.290                                 | th)                                                                                     |  |
| <b>470-790</b><br>BROADCASTING                                                                                                                                      | 470-512<br>BROADCASTING<br>Fixed<br>Mobile<br>5.292 5.293<br>512-608<br>BROADCASTING<br>5.297<br>608-614                     | 470-585<br>FIXED<br>MOBILE<br>BROADCASTING<br>5.291 5.298<br>585-610<br>FIXED<br>MOBILE |  |
|                                                                                                                                                                     | RADIO ASTRONOMY<br>Mobile-satellite except<br>aeronautical mobile-satellite<br>(Earth-to-space)                              | BROADCASTING<br>RADIONAVIGATION<br>5.149 5.305 5.306 5.307<br>610-890                   |  |
| 5.149 5.291A 5.294 5.296 5.300<br>5.302 5.304 5.306 5.311A 5.312                                                                                                    | 614-698<br>BROADCASTING<br>Fixed<br>Mobile<br>5.293 5.309 5.311A<br>698-806<br>BROADCASTING<br>Fixed<br>MOBILE 5.313B 5.317A | FIXED<br>MOBILE 5.313A 5.317A<br>BROADCASTING                                           |  |
| <b>790-862</b><br>FIXED<br>BROADCASTING<br>MOBILE except aeronautical<br>mobile 5.316B 5.317A<br>5.312 5.314 5.315 5.316<br>5.316A 5.319<br><b>862-890</b><br>FIXED | 5.293 5.309 5.311A<br>806-890<br>FIXED<br>MOBILE 5.317A<br>BROADCASTING                                                      |                                                                                         |  |
| MOBILE except aeronautical<br>mobile 5.317A<br>BROADCASTING 5.322<br>5.319 5.323                                                                                    | 5.317 5.318                                                                                                                  | 5.149 5.305 5.306 5.307<br>5.311A 5.320                                                 |  |

MOD COM5/264/49 (B6/268/53) (R3/292/53)

**5.290** Different category of service: in Afghanistan, Azerbaijan, Belarus, China, the Russian Federation, Japan, Mongolia, Kyrgyzstan, Slovakia, Tajikistan, Turkmenistan and Ukraine, the allocation of the band 460-470 MHz to the meteorological-satellite service (space-to-Earth) is on a primary basis (see No. **5.33**), subject to agreement obtained under No. **9.21**. (WRC-07)

### MOD COM4/380/79 (B19/413/1)

**5.292** Different category of service: in Mexico, the allocation of the band 470-512 MHz to the fixed and mobile services, and in Argentina, Uruguay and Venezuela to the mobile service, is on a primary basis (see No. **5.33**), subject to agreement obtained under No. **9.21**. (WRC-07)

# MOD (R9/425/2)

**5.293** Different category of service: in Canada, Chile, Colombia, Cuba, the United States, Guyana, Honduras, Jamaica, Mexico, Panama and Peru, the allocation of the bands 470-512 MHz and 614-806 MHz to the fixed service is on a primary basis (see No. **5.33**), subject to agreement obtained under No. **9.21**. In Canada, Chile, Colombia, Cuba, the United States, Guyana, Honduras, Jamaica, Mexico, Panama and Peru, the allocation of the bands 470-512 MHz and 614-698 MHz to the mobile service is on a primary basis (see No. **5.33**), subject to agreement obtained under No. **9.21**. In Canada, Chile, Colombia, Cuba, the 104-698 MHz to the mobile service is on a primary basis (see No. **5.33**), subject to agreement obtained under No. **9.21**. In Argentina and Ecuador, the allocation of the band 470-512 MHz to the fixed and mobile services is on a primary basis (see No. **5.33**), subject to agreement obtained under No. **9.21**. (WRC-07)

MOD COM4/380/80 (B19/413/2)

**5.294** Additional allocation: in Saudi Arabia, Burundi, Cameroon, Côte d'Ivoire, Egypt, Ethiopia, Israel, the Libyan Arab Jamahiriya, Kenya, Malawi, the Syrian Arab Republic, Sudan, Chad and Yemen, the band 470-582 MHz is also allocated to the fixed service on a secondary basis. (WRC-07)

# MOD COM4/380/81 (B19/413/3)

**5.296** Additional allocation: in Germany, Saudi Arabia, Austria, Belgium, Côte d'Ivoire, Denmark, Egypt, Spain, Finland, France, Ireland, Israel, Italy, the Libyan Arab Jamahiriya, Jordan, Lithuania, Malta, Morocco, Monaco, Norway, Oman, the Netherlands, Portugal, the Syrian Arab Republic, the United Kingdom, Sweden, Switzerland, Swaziland and Tunisia, the band 470-790 MHz is also allocated on a secondary basis to the land mobile service, intended for applications ancillary to broadcasting. Stations of the land mobile service in the countries listed in this footnote shall not cause harmful interference to existing or planned stations operating in accordance with the Table in countries other than those listed in this footnote. (WRC-07)

MOD COM4/380/82 (B19/413/4)

**5.297** Additional allocation: in Canada, Costa Rica, Cuba, El Salvador, the United States, Guatemala, Guyana, Honduras, Jamaica and Mexico, the band 512-608 MHz is also allocated to the fixed and mobile services on a primary basis, subject to agreement obtained under No. **9.21**. (WRC-07)

### MOD COM4/380/83 (B19/413/5)

**5.300** Additional allocation: in Saudi Arabia, Egypt, Israel, the Libyan Arab Jamahiriya, Jordan, Oman, the Syrian Arab Republic and Sudan, the band 582-790 MHz is also allocated to the fixed and mobile, except aeronautical mobile, services on a secondary basis. (WRC-07)

SUP COM4/211/2 (B3/224/2)

5.311

**ADD** (R9/425/3)

5.311A For the frequency band 620-790 MHz, see also Resolution 549 (WRC-07). (WRC-07)

ADD (R9/425/5)

**5.313A** The band, or portions of the band 698-790 MHz, in Bangladesh, China, Korea (Rep. of), India, Japan, New Zealand, Papua New Guinea, Philippines and Singapore are identified for use by these administrations wishing to implement International Mobile Telecommunications (IMT). This identification does not preclude the use of these bands by any application of the services to which they are allocated and does not establish priority in the Radio Regulations. In China, the use of IMT in this band will not start until 2015. (WRC-07)

ADD (R9/425/9)

**5.313B** Different category of service: in Brazil, the allocation of the band 698-806 MHz to the mobile service is on a secondary basis (see No. **5.32**). (WRC-07)

MOD COM4/380/84 (B19/413/6)

**5.314** Additional allocation: in Austria, Italy, Moldova, Uzbekistan, Kyrgyzstan, the United Kingdom and Swaziland, the band 790-862 MHz is also allocated to the land mobile service on a secondary basis. (WRC-07)

# MOD (R9/425/4)

**5.316** Additional allocation: in Germany, Saudi Arabia, Bosnia and Herzegovina, Burkina Faso, Cameroon, Côte d'Ivoire, Croatia, Denmark, Egypt, Finland, Greece, Israel, the Libyan Arab Jamahiriya, Jordan, Kenya, The Former Yugoslav Republic of Macedonia, Liechtenstein, Mali, Monaco, Montenegro, Norway, the Netherlands, Portugal, the United Kingdom, the Syrian Arab Republic, Serbia, Sweden and Switzerland, the band 790-830 MHz, and in these same countries and in Spain, France, Gabon and Malta, the band 830-862 MHz, are also allocated to the mobile, except aeronautical mobile, service on a primary basis. However, stations of the mobile service in the countries mentioned in connection with each band referred to in this footnote shall not cause harmful interference to, or claim protection from, stations of services operating in accordance with the Table in countries other than those mentioned in connection with the band. This allocation is effective until 16 June 2015. (WRC-07)

### **ADD** (R9/425/6)

**5.316A** Additional allocation: in Spain, France, Gabon and Malta, the band 790-830 MHz, in Angola, Bahrain, Benin, Botswana, Congo (Rep. of the), French Overseas Departments and Communities of Region 1, Gambia, Ghana, Guinea, Kuwait, Lesotho, Lebanon, Malawi, Morocco, Mauritania, Mozambique, Namibia, Niger, Oman, Uganda, Poland, Qatar, Rwanda, Senegal, Sudan, South Africa, Swaziland, Tanzania, Chad, Togo, Yemen, Zambia and Zimbabwe, the band 790-862 MHz, in Georgia, the band 806-862 MHz, and in Lithuania, the band 830-862 MHz is also allocated to the mobile, except aeronautical mobile, service on a primary basis subject to the agreement by the administrations mentioned in No. **5.312** where appropriate. However, stations of the mobile service in the countries mentioned in connection with each band referred to in this footnote shall not cause unacceptable interference to, nor claim protection from, stations of services operating in accordance with the Table in countries other than those mentioned shall not be used without the agreement of the Russian Federation and Belarus. This allocation is effective until 16 June 2015. (WRC-07)

# **ADD** (R9/425/8)

**5.316B** In Region 1, the allocation to the mobile, except aeronautical mobile, service on a primary basis in the frequency band 790-862 MHz shall come into effect from 17 June 2015 and shall be subject to agreement obtained under No. **9.21** with respect to the aeronautical radionavigation service in countries mentioned in No. **5.312**. For countries party to the GE06 Agreement, the use of stations of the mobile service is also subject to the successful application of the procedures of that Agreement. Resolutions **224** (**Rev.WRC-07**) and **749** (**WRC-07**) shall apply.

# MOD (R9/425/7)

**5.317A** Those parts of the band 698-960 MHz in Region 2 and the band 790-960 MHz in Regions 1 and 3 which are allocated to the mobile service on a primary basis are identified for use by administrations wishing to implement International Mobile Telecommunications (IMT). See Resolutions **224** (**Rev.WRC-07**) and **749** (**WRC-07**). This identification does not preclude the use of these bands by any application of the services to which they are allocated and does not establish priority in the Radio Regulations. (WRC-07)

SUP COM6/382/3 (B20/414/3)

5.321

MOD COM5/264/50 (B6/268/54) (R3/292/54)

**5.323** Additional allocation: in Armenia, Azerbaijan, Belarus, Bulgaria, the Russian Federation, Hungary, Kazakhstan, Moldova, Uzbekistan, Poland, Kyrgyzstan, Romania, Tajikistan, Turkmenistan and Ukraine, the band 862-960 MHz is also allocated to the aeronautical radionavigation service on a primary basis. Such use is subject to agreement obtained under No. **9.21** with administrations concerned and limited to ground-based radiobaccons in operation on 27 October 1997 until the end of their lifetime. (WRC-07)

MOD COM4/318/8 (B11/329/5) (R6/410/6)

| Allocation to services                      |                                          |                               |  |  |
|---------------------------------------------|------------------------------------------|-------------------------------|--|--|
| Region 1                                    | Region 2                                 | Region 3                      |  |  |
| 890-942                                     | 890-902                                  | 890-942                       |  |  |
| FIXED                                       | FIXED                                    | FIXED                         |  |  |
| MOBILE except aeronautical<br>mobile 5.317A | MOBILE except aeronautical mobile 5.317A | MOBILE 5.317A<br>BROADCASTING |  |  |
| BROADCASTING 5.322                          | Radiolocation                            | Radiolocation                 |  |  |
| Radiolocation                               | 5.318 5.325                              |                               |  |  |
|                                             | 902-928                                  |                               |  |  |
|                                             | FIXED                                    |                               |  |  |
|                                             | Amateur                                  |                               |  |  |
|                                             | Mobile except aeronautical mobile 5.325A |                               |  |  |
|                                             | Radiolocation                            |                               |  |  |
|                                             | 5.150 5.325 5.326                        |                               |  |  |
|                                             | 928-942                                  |                               |  |  |
|                                             | FIXED                                    |                               |  |  |
|                                             | MOBILE except aeronautical mobile 5.317A |                               |  |  |
|                                             | Radiolocation                            |                               |  |  |
| 5.323                                       | 5.325                                    | 5.327                         |  |  |
| 942-960                                     | 942-960                                  | 942-960                       |  |  |
| FIXED                                       | FIXED                                    | FIXED                         |  |  |
| MOBILE except aeronautical<br>mobile 5.317A | MOBILE 5.317A                            | MOBILE 5.317A<br>BROADCASTING |  |  |
| BROADCASTING 5.322                          |                                          |                               |  |  |
| 5.323                                       |                                          | 5.320                         |  |  |
| 960-1164                                    | AERONAUTICAL RADIONAVIGAT                | TION 5.328                    |  |  |
| AERONAUTICAL MOBILE (R) 5.327A              |                                          |                               |  |  |
|                                             |                                          |                               |  |  |

#### 890-1 300 MHz

ADD COM4/318/9 (B11/329/6) (R6/410/7)

**5.327A** The use of the band 960-1164 MHz by the aeronautical mobile (R) service is limited to systems that operate in accordance with recognized international aeronautical standards. Such use shall be in accordance with Resolution **417 (WRC-07)**. (WRC-07)

MOD COM6/341/5 (B14/365/5) (R7/411/30)

5.328A Stations in the radionavigation-satellite service in the band 1 164-1215 MHz shall operate in accordance with the provisions of Resolution 609 (Rev.WRC-07) and shall not claim protection from stations in the aeronautical radionavigation service in the band 960-1215 MHz. No. 5.43A does not apply. The provisions of No. 21.18 shall apply. (WRC-07)

MOD COM5/216/1 (B3/224/4)

**5.328B** The use of the bands 1164-1300 MHz, 1559-1610 MHz and 5010-5030 MHz by systems and networks in the radionavigation-satellite service for which complete coordination or notification information, as appropriate, is received by the Radiocommunication Bureau after 1 January 2005 is subject to the application of the provisions of Nos. **9.12**, **9.12A** and **9.13**. Resolution **610** (WRC-03) shall also apply; however, in the case of radionavigation-satellite service (space-to-space) networks and systems, Resolution **610** (WRC-03) shall only apply to transmitting space stations. In accordance with No. **5.329A**, for systems and networks in the radionavigation-satellite service (space-to-space) in the bands 1215-1300 MHz and 1559-1610 MHz, the provisions of Nos. **9.7**, **9.12**, **9.12A** and **9.13** shall only apply with respect to other systems and networks in the radionavigation-satellite service (space-to-space). (WRC-07)

MOD COM5/216/2 (B3/224/5)

**5.329A** Use of systems in the radionavigation-satellite service (space-to-space) operating in the bands 1215-1300 MHz and 1559-1610 MHz is not intended to provide safety service applications, and shall not impose any additional constraints on radionavigation-satellite service (space-to-Earth) systems or on other services operating in accordance with the Table of Frequency Allocations. (WRC-07)

MOD COM5/264/51 (B6/268/55) (R3/292/55)

**5.331** Additional allocation: in Algeria, Germany, Saudi Arabia, Australia, Austrai, Bahrain, Belarus, Belgium, Benin, Bosnia and Herzegovina, Brazil, Burkina Faso, Burundi, Cameroon, China, Korea (Rep. of), Croatia, Denmark, Egypt, the United Arab Emirates, Estonia, the Russian Federation, Finland, France, Ghana, Greece, Guinea, Equatorial Guinea, Hungary, India, Indonesia, Iran (Islamic Republic of), Iraq, Ireland, Israel, Jordan, Kenya, Kuwait, The Former Yugoslav Republic of Macedonia, Lesotho, Latvia, Lebanon, Liechtenstein, Lithuania, Luxembourg, Madagascar, Mali, Mauritania, Montenegro, Nigeria, Norway, Oman, the Netherlands, Poland, Portugal, Qatar, the Syrian Arab Republic, Dem. People's Rep. of Korea, Slovakia, the United Kingdom, Serbia, Slovenia, Somalia, Sudan, Sri Lanka, South Africa, Sweden, Switzerland, Thailand, Togo, Turkey, Venezuela and Viet Nam, the band 1215-1300 MHz is also allocated to the radionavigation service on a primary basis. In Canada and the United States, the band 1240-1300 MHz is also allocated to the radionavigation service, and use of the radionavigation service shall be limited to the arcanavigation service. (WRC-07)

| MOD | COM5/372/1   | (B15/396/1) | COM6/341/6 | (B14/365/6) | (R7/411/31) | COM4/332/75 |
|-----|--------------|-------------|------------|-------------|-------------|-------------|
|     | (B13/347/26) | (R7/411/32) |            |             |             |             |

# 1 300-1 525 MHz

|                                                                              | Allocation to services                                             |                                                                    |  |
|------------------------------------------------------------------------------|--------------------------------------------------------------------|--------------------------------------------------------------------|--|
| Region 1Region 2Region 3                                                     |                                                                    |                                                                    |  |
|                                                                              | 1.0.0.1.00                                                         |                                                                    |  |
| 1350-1400                                                                    | 1350-1400                                                          |                                                                    |  |
| FIXED                                                                        | RADIOLOCATION 5.338A                                               |                                                                    |  |
| MOBILE                                                                       |                                                                    |                                                                    |  |
| RADIOLOCATION                                                                | 5 1 40 5 22 4 5 220                                                |                                                                    |  |
| 5.149 5.338 5.338A 5.339                                                     | 5.149 5.334 5.339                                                  |                                                                    |  |
| 1 400-1 427                                                                  | EARTH EXPLORATION-SATELLIT                                         | E (passive)                                                        |  |
|                                                                              | RADIO ASTRONOMY                                                    |                                                                    |  |
|                                                                              | SPACE RESEARCH (passive)                                           |                                                                    |  |
| 1 405 1 400                                                                  | 5.340 5.341                                                        | <u></u>                                                            |  |
| 1 427-1 429                                                                  | SPACE OPERATION (Earth-to-space                                    | )                                                                  |  |
|                                                                              | FIXED                                                              |                                                                    |  |
|                                                                              | MOBILE except aeronautical mobile                                  |                                                                    |  |
|                                                                              | 5.338A 5.341                                                       |                                                                    |  |
| 1429-1452                                                                    | 1 429-1 452                                                        |                                                                    |  |
| FIXED                                                                        | FIXED                                                              |                                                                    |  |
| MOBILE except aeronautical<br>mobile                                         | MOBILE 5.343                                                       |                                                                    |  |
| 5.338A 5.341 5.342                                                           | 5.338A 5.341                                                       |                                                                    |  |
| 1 452-1 492                                                                  | 1 452-1 492                                                        |                                                                    |  |
| FIXED                                                                        | FIXED                                                              |                                                                    |  |
| MOBILE except aeronautical                                                   | MOBILE 5.343                                                       |                                                                    |  |
| mobile                                                                       | BROADCASTING 5.345                                                 |                                                                    |  |
| BROADCASTING 5.345                                                           | BROADCASTING-SATELL                                                | ITE 5.208B 5.345                                                   |  |
| BROADCASTING-SATELLITE 5.208B 5.345                                          |                                                                    |                                                                    |  |
| 5.341 5.342                                                                  | 5.341 5.344                                                        |                                                                    |  |
|                                                                              | 1                                                                  |                                                                    |  |
| 1 518-1 525                                                                  | 1 518-1 525                                                        | 1 518-1 525                                                        |  |
| FIXED                                                                        | FIXED                                                              | FIXED                                                              |  |
| MOBILE except aeronautical                                                   | MOBILE 5.343                                                       | MOBILE                                                             |  |
| mobile<br>MOBILE-SATELLITE<br>(space-to-Earth) 5.348 5.348A<br>5.348B 5.351A | MOBILE-SATELLITE<br>(space-to-Earth) 5.348 5.348A<br>5.348B 5.351A | MOBILE-SATELLITE<br>(space-to-Earth) 5.348 5.348A<br>5.348B 5.351A |  |
| 5.341 5.342                                                                  | 5.341 5.344                                                        | 5.341                                                              |  |

MOD COM5/264/52 (B6/268/56) (R3/292/56)

**5.338** In Mongolia, Kyrgyzstan, Slovakia, the Czech Rep. and Turkmenistan, existing installations of the radionavigation service may continue to operate in the band 1 350-1 400 MHz. (WRC-07)

ADD COM5/372/6 (B15/396/11)

**5.338A** In the bands 1 350-1 400 MHz, 1 427-1 452 MHz, 22.55-23.55 GHz, 30-31.3 GHz, 49.7-50.2 GHz, 50.4-50.9 GHz and 51.4-52.6 GHz, Resolution **750 (WRC-07)** applies. (WRC-07)

| SUP     | COM5/173/5  | (B1/196/3)   | (R1/221/2)  |
|---------|-------------|--------------|-------------|
| 5.339A  |             |              |             |
| SUP     | COM6/341/7  | (B14/365/7)  | (R7/411/33) |
| 5.347   |             |              |             |
| SUP     |             |              |             |
| 5.347A* |             |              |             |
| SUP     | COM4/332/76 | (B13/347/27) | (R7/411/34) |
| 5.348C  |             |              |             |
| MOD     | COM5/265/5  | (B6/268/58)  | (R3/292/58) |

1525-1610 MHz

| Allocation to services         |                                                                                  |  |  |  |  |
|--------------------------------|----------------------------------------------------------------------------------|--|--|--|--|
| Region 1   Region 2   Region 3 |                                                                                  |  |  |  |  |
|                                |                                                                                  |  |  |  |  |
| 1 559-1 610                    | AERONAUTICAL RADIONAVIGATION                                                     |  |  |  |  |
|                                | RADIONAVIGATION-SATELLITE (space-to-Earth) (space-to-space) 5.208B 5.328B 5.329A |  |  |  |  |
| 5.341 5.362B 5.362C            |                                                                                  |  |  |  |  |

MOD COM5/264/53 (B6/268/59) (R3/292/59)

**5.349** Different category of service: in Saudi Arabia, Azerbaijan, Bahrain, Cameroon, Egypt, France, Iran (Islamic Republic of), Iraq, Israel, Kazakhstan, Kuwait, The Former Yugoslav Republic of Macedonia, Lebanon, Morocco, Qatar, Syrian Arab Republic, Kyrgyzstan, Turkmenistan and Yemen, the allocation of the band 1 525-1 530 MHz to the mobile, except aeronautical mobile, service is on a primary basis (see No. **5.33**). (WRC-07)

<sup>\*</sup> Note by the Secretariat: This provision has been modified by WRC-07, and subsequently renumbered No. **5.208B** in order to preserve the sequential order.

# MOD COM4/332/77 (B13/347/28) (R7/411/35)

**5.351A** For the use of the bands 1518-1544 MHz, 1545-1559 MHz, 1610-1 645.5 MHz, 1646.5-1660.5 MHz, 1668-1675 MHz, 1980-2010 MHz, 2170-2200 MHz, 2483.5-2520 MHz and 2670-2690 MHz by the mobile-satellite service, see Resolutions **212 (Rev.WRC-07)** and **225 (Rev.WRC-07)**. (WRC-07)

MOD COM5/264/54 (B6/268/60) (R3/292/60)

**5.359** Additional allocation: in Germany, Saudi Arabia, Armenia, Austria, Azerbaijan, Belarus, Benin, Bulgaria, Cameroon, Spain, the Russian Federation, France, Gabon, Georgia, Greece, Guinea, Guinea-Bissau, the Libyan Arab Jamahiriya, Jordan, Kazakhstan, Kuwait, Lebanon, Lithuania, Mauritania, Moldova, Uganda, Uzbekistan, Pakistan, Poland, the Syrian Arab Republic, Kyrgyzstan, the Dem. People's Rep. of Korea, Romania, Swaziland, Tajikistan, Tanzania, Tunisia, Turkmenistan and Ukraine, the bands 1550-1559 MHz, 1610-1645.5 MHz and 1646.5-1 660 MHz are also allocated to the fixed service on a primary basis. Administrations are urged to make all practicable efforts to avoid the implementation of new fixed-service stations in these bands. (WRC-07)

MOD COM6/341/8 (B14/365/8) (R7/411/36)

**5.362B** Additional allocation: The band 1559-1610 MHz is also allocated to the fixed service on a primary basis until 1 January 2010 in Algeria, Saudi Arabia, Cameroon, Libyan Arab Jamahiriya, Jordan, Mali, Mauritania, Syrian Arab Republic and Tunisia. After this date, the fixed service may continue to operate on a secondary basis until 1 January 2015, at which time this allocation shall no longer be valid. The band 1559-1610 MHz is also allocated to the fixed service on a secondary basis in Algeria, Germany, Armenia, Azerbaijan, Belarus, Benin, Bulgaria, Spain, Russian Federation, France, Gabon, Georgia, Guinea, Guinea-Bissau, Kazakhstan, Lithuania, Moldova, Nigeria, Uganda, Uzbekistan, Pakistan, Poland, Kyrgyzstan, Dem. People's Rep. of Korea, Romania, Senegal, Swaziland, Tajikistan, Tanzania, Turkmenistan and Ukraine until 1 January 2015, at which time this allocation shall no longer be valid. Administrations are urged to take all practicable steps to protect the radionavigation-satellite service and the aeronautical radionavigation service and not authorize new frequency assignments to fixed-service systems in this band. (WRC-07)

MOD COM5/264/55 (B6/268/61) (R3/292/61)

**5.362C** Additional allocation: in Congo (Rep. of the), Egypt, Eritrea, Iraq, Israel, Jordan, Malta, Qatar, the Syrian Arab Republic, Somalia, Sudan, Chad, Togo and Yemen, the band 1559-1610 MHz is also allocated to the fixed service on a secondary basis until 1 January 2015, at which time this allocation shall no longer be valid. Administrations are urged to take all practicable steps to protect the radionavigation-satellite service and not authorize new frequency assignments to fixed-service systems in this band. (WRC-07)

SUP COM5/173/3 (B1/196/4) (R1/221/3)

5.363

# MOD COM4/332/78 (B13/347/29) (R7/411/37)

| Allocation to services |                                                                           |                            |  |  |
|------------------------|---------------------------------------------------------------------------|----------------------------|--|--|
| Region 1               | Region 2                                                                  | Region 3                   |  |  |
|                        |                                                                           |                            |  |  |
| 1 668-1 668.4          | MOBILE-SATELLITE (Earth-to-sp                                             | bace) 5.351A 5.379B 5.379C |  |  |
|                        | RADIO ASTRONOMY                                                           |                            |  |  |
|                        | SPACE RESEARCH (passive)                                                  |                            |  |  |
|                        | Fixed                                                                     |                            |  |  |
|                        | Mobile except aeronautical mobile                                         |                            |  |  |
|                        | 5.149 5.341 5.379 5.379A                                                  |                            |  |  |
| 1 668.4-1 670          | METEOROLOGICAL AIDS                                                       |                            |  |  |
|                        | FIXED                                                                     |                            |  |  |
|                        | MOBILE except aeronautical mobile                                         |                            |  |  |
|                        | MOBILE-SATELLITE (Earth-to-space) 5.351A 5.379B 5.379C<br>RADIO ASTRONOMY |                            |  |  |
|                        | 5.149 5.341 5.379D 5.379E                                                 |                            |  |  |
| 1 670-1 675            | METEOROLOGICAL AIDS                                                       |                            |  |  |
|                        | FIXED                                                                     |                            |  |  |
|                        | METEOROLOGICAL-SATELLITE (space-to-Earth)                                 |                            |  |  |
|                        | MOBILE                                                                    |                            |  |  |
|                        | MOBILE-SATELLITE (Earth-to-sp                                             | bace) 5.351A 5.379B        |  |  |
|                        | 5.341 5.379D 5.379E 5.380A                                                |                            |  |  |

#### 1660-1710 MHz

MOD COM5/230/3 (B4/234/3) (R3/292/63)

**5.379B** The use of the band 1668-1675 MHz by the mobile-satellite service is subject to coordination under No. **9.11A**. In the band 1668-1668.4 MHz, Resolution **904 (WRC-07)** shall apply. (WRC-07)

MOD COM5/230/4 (B4/234/4) (R3/292/64)

**5.379D** For sharing of the band 1 668.4-1 675 MHz between the mobile-satellite service and the fixed and mobile services, Resolution **744** (**Rev.WRC-07**) shall apply. (WRC-07)

SUP COM5/230/5 (B4/234/5) (R3/292/65)

5.380

MOD COM6/382/4 (B20/414/4)

**5.380A** In the band 1 670-1 675 MHz, stations in the mobile-satellite service shall not cause harmful interference to, nor constrain the development of, existing earth stations in the meteorological-satellite service notified before 1 January 2004. Any new assignment to these earth stations in this band shall also be protected from harmful interference from stations in the mobile-satellite service. (WRC-07)

# MOD COM5/264/56 (B6/268/62) (R3/292/66)

**5.382** Different category of service: in Saudi Arabia, Armenia, Azerbaijan, Bahrain, Belarus, Congo (Rep. of the), Egypt, the United Arab Emirates, Eritrea, Ethiopia, the Russian Federation, Guinea, Iraq, Israel, Jordan, Kazakhstan, Kuwait, the Former Yugoslav Republic of Macedonia, Lebanon, Mauritania, Moldova, Mongolia, Oman, Uzbekistan, Poland, Qatar, the Syrian Arab Republic, Kyrgyzstan, Serbia, Somalia, Tajikistan, Tanzania, Turkmenistan, Ukraine and Yemen, the allocation of the band 1 690-1 700 MHz to the fixed and mobile, except aeronautical mobile, services is on a primary basis (see No. **5.33**), and in the Dem. People's Rep. of Korea, the allocation of the band 1 690-1 700 MHz to the mobile, except aeronautical mobile, service on a secondary basis. (WRC-07)

| MOD COM5/230/2 | (B4/234/2) | (R3/292/67) | COM6/382/5 | (B20/414/5) |
|----------------|------------|-------------|------------|-------------|
|----------------|------------|-------------|------------|-------------|

| Allocation to services |                                      |                      |  |
|------------------------|--------------------------------------|----------------------|--|
| Region 1               | Region 2                             | Region 3             |  |
| 1710-1930              | FIXED                                | 1                    |  |
|                        | MOBILE 5.384A 5.388A 5.388           | 8B                   |  |
|                        | 5.149 5.341 5.385 5.386 5.387        | 5.388                |  |
|                        |                                      |                      |  |
| 2010-2025              | 2010-2025                            | 2010-2025            |  |
| FIXED                  | FIXED                                | FIXED                |  |
| MOBILE 5.388A 5.388B   | MOBILE                               | MOBILE 5.388A 5.388B |  |
|                        | MOBILE-SATELLITE<br>(Earth-to-space) |                      |  |
| 5.388                  | 5.388 5.389C 5.389E                  | 5.388                |  |
| 2160-2170              | 2160-2170                            | 2 160-2 170          |  |
| 2100-2170<br>FIXED     | 2100-2170<br>FIXED                   | FIXED                |  |
|                        |                                      |                      |  |
| MOBILE 5.388A 5.388B   | MOBILE                               | MOBILE 5.388A 5.388B |  |
|                        | MOBILE-SATELLITE<br>(space-to-Earth) |                      |  |
|                        |                                      |                      |  |
| 5.388                  | 5.388 5.389C 5.389E                  | 5.388                |  |

#### 1710-2170 MHz

**MOD** COM4/332/81 (B13/347/30) (R7/411/39) (R8/424/1)

**5.384A** The bands, or portions of the bands, 1710-1885 MHz, 2300-2400 MHz and 2500-2690 MHz, are identified for use by administrations wishing to implement International Mobile Telecommunications (IMT) in accordance with Resolution **223 (Rev.WRC-07)**. This identification does not preclude the use of these bands by any application of the services to which they are allocated and does not establish priority in the Radio Regulations. (WRC-07)

MOD COM5/264/57 (B6/268/63) (R3/292/68)

**5.387** Additional allocation: in Belarus, Georgia, Kazakhstan, Mongolia, Kyrgyzstan, Slovakia, Romania, Tajikistan and Turkmenistan, the band 1770-1790 MHz is also allocated to the meteorological-satellite service on a primary basis, subject to agreement obtained under No. **9.21**. (WRC-07)

MOD COM6/382/6 (B20/414/6)

**5.389A** The use of the bands 1 980-2 010 MHz and 2 170-2 200 MHz by the mobile-satellite service is subject to coordination under No. **9.11A** and to the provisions of Resolution **716 (Rev.WRC-2000)**. (WRC-07)

MOD COM6/382/7 (B20/414/7)

5.389C The use of the bands 2010-2025 MHz and 2160-2170 MHz in Region 2 by the mobile-satellite service is subject to coordination under No. 9.11A and to the provisions of Resolution 716 (Rev.WRC-2000). (WRC-07)

| SUP    | COM6/382/8  | (B20/414/8)  |             |            |             |
|--------|-------------|--------------|-------------|------------|-------------|
| 5.390  |             |              |             |            |             |
| SUP    | COM6/341/10 | (B14/365/10) | (R7/411/40) |            |             |
| 5.392A |             |              |             |            |             |
| MOD    | COM5/264/60 | (B6/268/64)  | (R8/424/3)  | COM4/392/1 | (B19/413/7) |

### 2170-2520 MHz

| Allocation to services                   |                                             |                                                                    |  |  |
|------------------------------------------|---------------------------------------------|--------------------------------------------------------------------|--|--|
| Region 1                                 | Region 2                                    | Region 3                                                           |  |  |
|                                          |                                             | •                                                                  |  |  |
| 2 300-2 450                              | 2 300-2 450                                 |                                                                    |  |  |
| FIXED                                    | FIXED                                       | FIXED                                                              |  |  |
| MOBILE 5.384A                            | MOBILE 5.384A                               | MOBILE 5.384A                                                      |  |  |
| Amateur                                  | RADIOLOCATION                               | RADIOLOCATION                                                      |  |  |
| Radiolocation                            | Amateur                                     |                                                                    |  |  |
| 5.150 5.282 5.395                        | 5.150 5.282 5.393 5.394 5.396               |                                                                    |  |  |
| 2450-2483.5                              | 2450-2483.5                                 |                                                                    |  |  |
| FIXED                                    | FIXED                                       | FIXED                                                              |  |  |
| MOBILE                                   | MOBILE                                      | MOBILE                                                             |  |  |
| Radiolocation                            | RADIOLOCATION                               | RADIOLOCATION                                                      |  |  |
| 5.150 5.397                              | 5.150                                       |                                                                    |  |  |
|                                          |                                             |                                                                    |  |  |
| 2 500-2 520                              | 2 500-2 520                                 | 2 500-2 520                                                        |  |  |
| FIXED 5.410                              | FIXED 5.410                                 | FIXED 5.410                                                        |  |  |
| MOBILE except aeronautical mobile 5.384A | FIXED-SATELLITE (space-to-<br>Earth) 5.415  | FIXED-SATELLITE (space-to-<br>Earth) 5.415                         |  |  |
|                                          | MOBILE except aeronautical<br>mobile 5.384A | MOBILE except aeronautical<br>mobile 5.384A                        |  |  |
|                                          |                                             | MOBILE-SATELLITE (space-to-<br>Earth) 5.351A 5.407 5.414<br>5.414A |  |  |
| 5.405 5.412                              | 5.404                                       | 5.404 5.415A                                                       |  |  |

MOD COM5/264/58 (B6/268/65) (R8/424/4)

**5.393** Additional allocation: in Canada, the United States, India and Mexico, the band 2310-2360 MHz is also allocated to the broadcasting-satellite service (sound) and complementary terrestrial sound broadcasting service on a primary basis. Such use is limited to digital audio broadcasting and is subject to the provisions of Resolution **528** (**Rev.WRC-03**), with the exception of *resolves* 3 in regard to the limitation on broadcasting-satellite systems in the upper 25 MHz. (WRC-07)

MOD COM5/264/59 (B6/268/66) (R8/424/5)

**5.394** In the United States, the use of the band 2 300-2 390 MHz by the aeronautical mobile service for telemetry has priority over other uses by the mobile services. In Canada, the use of the band 2 360-2 400 MHz by the aeronautical mobile service for telemetry has priority over other uses by the mobile services. (WRC-07)

MOD COM4/392/4 (B19/413/8)

**5.403** Subject to agreement obtained under No. **9.21**, the band 2 520-2 535 MHz may also be used for the mobile-satellite (space-to-Earth), except aeronautical mobile-satellite, service for operation limited to within national boundaries. The provisions of No. **9.11A** apply. (WRC-07)

SUP COM4/392/5 (B19/413/9)

5.409

MOD COM4/392/6 (B19/413/10)

5.410 The band 2500-2690 MHz may be used for tropospheric scatter systems in Region 1, subject to agreement obtained under No. 9.21. Administrations shall make all practicable efforts to avoid developing new tropospheric scatter systems in this band. When planning new tropospheric scatter radio-relay links in this band, all possible measures shall be taken to avoid directing the antennas of these links towards the geostationary-satellite orbit. (WRC-07)

SUP COM4/392/7 (B19/413/11)

5.411

MOD COM5/264/61 (B6/268/67) (R3/292/69)

**5.412** Alternative allocation: in Azerbaijan, Kyrgyzstan and Turkmenistan, the band 2 500-2 690 MHz is allocated to the fixed and mobile, except aeronautical mobile, services on a primary basis. (WRC-07)

MOD COM4/392/8 (B19/413/12)

5.414 The allocation of the frequency band 2 500-2 520 MHz to the mobile-satellite service (space-to-Earth) is subject to coordination under No. 9.11A. (WRC-07)

# ADD COM4/392/3 (B19/413/14)

**5.414A** In Japan and India, the use of the bands 2 500-2 520 MHz and 2 520-2 535 MHz, under No. **5.403**, by a satellite network in the mobile-satellite service (space-to-Earth) is limited to operation within national boundaries and subject to the application of No. **9.11A**. The following pfd values shall be used as a threshold for coordination under No. **9.11A**, for all conditions and for all methods of modulation, in an area of 1 000 km around the territory of the administration notifying the mobile-satellite service network:

| -136 dB(W/(m <sup>2</sup> · MHz))                       | for | $0^{\circ} \leq \theta \leq 5^{\circ}$ |
|---------------------------------------------------------|-----|----------------------------------------|
| $-136 + 0.55 (\theta - 5)$ dB(W/(m <sup>2</sup> · MHz)) | for | $5^\circ < \theta \le 25^\circ$        |
| -125 dB(W/(m <sup>2</sup> · MHz))                       | for | $25^\circ < \theta \leq 90^\circ$      |

where  $\theta$  is the angle of arrival of the incident wave above the horizontal plane, in degrees. Outside this area Table **21-4** of Article **21** shall apply. Furthermore, the coordination thresholds in Table 5-2 of Annex 1 to Appendix **5** of the Radio Regulations (Edition of 2004), in conjunction with the applicable provisions of Articles **9** and **11** associated with No. **9.11A**, shall apply to systems for which complete notification information has been received by the Radicommunication Bureau by 14 November 2007 and that have been brought into use by that date. (WRC-07)

# MOD COM4/392/9 (B19/413/13)

**5.415** The use of the bands 2500-2690 MHz in Region 2 and 2500-2535 MHz and 2655-2690 MHz in Region 3 by the fixed-satellite service is limited to national and regional systems, subject to agreement obtained under No. **9.21**, giving particular attention to the broadcasting-satellite service in Region 1. (WRC-07)

# MOD COM4/392/2 (B19/413/15)

2 520-2 700 MHz

| Allocation to services                           |                                                             |                                             |  |  |
|--------------------------------------------------|-------------------------------------------------------------|---------------------------------------------|--|--|
| Region 1                                         | Region 2                                                    | Region 3                                    |  |  |
| 2 520-2 655                                      | 2 520-2 655                                                 | 2 520-2 535                                 |  |  |
| FIXED 5.410                                      | FIXED 5.410                                                 | FIXED 5.410                                 |  |  |
| MOBILE except aeronautical<br>mobile 5.384A      | FIXED-SATELLITE<br>(space-to-Earth) 5.415                   | FIXED-SATELLITE<br>(space-to-Earth) 5.415   |  |  |
| BROADCASTING-SATELLITE 5.413 5.416               | MOBILE except aeronautical<br>mobile 5.384A                 | MOBILE except aeronautical<br>mobile 5.384A |  |  |
|                                                  | BROADCASTING-SATELLITE<br>5.413 5.416                       | BROADCASTING-SATELLITE 5.413 5.416          |  |  |
|                                                  |                                                             | 5.403 5.414A 5.415A                         |  |  |
|                                                  |                                                             | 2 535-2 655                                 |  |  |
|                                                  |                                                             | FIXED 5.410                                 |  |  |
|                                                  |                                                             | MOBILE except aeronautical<br>mobile 5.384A |  |  |
|                                                  |                                                             | BROADCASTING-SATELLITE 5.413 5.416          |  |  |
|                                                  |                                                             | 5.339 5.417A 5.417B 5.417C                  |  |  |
| 5.339 5.405 5.412 5.417C<br>5.417D 5.418B 5.418C | 5.339 5.417C 5.417D 5.418B<br>5.418C                        | 5.417D 5.418 5.418A 5.418B<br>5.418C        |  |  |
| 2655-2670                                        | 2655-2670                                                   | 2655-2670                                   |  |  |
| FIXED 5.410                                      | FIXED 5.410                                                 | FIXED 5.410                                 |  |  |
| MOBILE except aeronautical                       | FIXED-SATELLITE                                             | FIXED-SATELLITE                             |  |  |
| mobile 5.384A                                    | (Earth-to-space)                                            | (Earth-to-space) 5.415                      |  |  |
| BROADCASTING-SATELLITE<br>5.208B 5.413 5.416     | (space-to-Earth) 5.415<br>MOBILE except aeronautical        | MOBILE except aeronautical<br>mobile 5.384A |  |  |
| Earth exploration-satellite                      | mobile 5.384A                                               | BROADCASTING-SATELLITE                      |  |  |
| (passive)                                        | BROADCASTING-SATELLITE                                      | 5.413 5.416                                 |  |  |
| Radio astronomy                                  | 5.413 5.416                                                 | Earth exploration-satellite                 |  |  |
| Space research (passive)                         | Earth exploration-satellite                                 | (passive)                                   |  |  |
|                                                  | (passive)                                                   | Radio astronomy                             |  |  |
|                                                  | Radio astronomy                                             | Space research (passive)                    |  |  |
|                                                  | Space research (passive)                                    |                                             |  |  |
| 5.149 5.412                                      | 5.149 5.208B                                                | 5.149 5.208B 5.420                          |  |  |
| 2 670-2 690                                      | 2 670-2 690                                                 | 2 670-2 690                                 |  |  |
| FIXED 5.410                                      | FIXED 5.410                                                 | FIXED 5.410                                 |  |  |
| MOBILE except aeronautical<br>mobile 5.384A      | FIXED-SATELLITE<br>(Earth-to-space)                         | FIXED-SATELLITE<br>(Earth-to-space) 5.415   |  |  |
| Earth exploration-satellite (passive)            | (space-to-Earth) 5.208B 5.415<br>MOBILE except aeronautical | MOBILE except aeronautical<br>mobile 5.384A |  |  |
| Radio astronomy                                  | mobile 5.384A                                               | MOBILE-SATELLITE                            |  |  |
| Space research (passive)                         | Earth exploration-satellite                                 | (Earth-to-space) 5.351A 5.419               |  |  |
|                                                  | (passive)<br>Radio astronomy                                | Earth exploration-satellite (passive)       |  |  |
|                                                  | Space research (passive)                                    | Radio astronomy                             |  |  |
|                                                  | Space research (passive)                                    | Space research (passive)                    |  |  |
| 5.149 5.412                                      | 5.149                                                       | 5.149                                       |  |  |
| 5.117 5.712                                      | 5.115                                                       | 5.1.12                                      |  |  |

# MOD COM4/392/10 (B19/413/16)

**5.416** The use of the band 2520-2670 MHz by the broadcasting-satellite service is limited to national and regional systems for community reception, subject to agreement obtained under No. **9.21**. The provisions of No. **9.19** shall be applied by administrations in this band in their bilateral and multilateral negotiations. (WRC-07)

#### MOD COM4/392/11 (B19/413/17)

5.418 Additional allocation: in Korea (Rep. of), India, Japan, Pakistan and Thailand, the band 2535-2655 MHz is also allocated to the broadcasting-satellite service (sound) and complementary terrestrial broadcasting service on a primary basis. Such use is limited to digital audio broadcasting and is subject to the provisions of Resolution 528 (Rev.WRC-03). The provisions of No. 5.416 and Table 21-4 of Article 21, do not apply to this additional allocation. Use of non-geostationary-satellite systems in the broadcasting-satellite service (sound) is subject to Resolution 539 (Rev.WRC-03). Geostationary broadcasting-satellite service (sound) systems for which complete Appendix 4 coordination information has been received after 1 June 2005 are limited to systems intended for national coverage. The power flux-density at the Earth's surface produced by emissions from a geostationary broadcasting-satellite service (sound) space station operating in the band 2630-2655 MHz, and for which complete Appendix 4 coordination information has been received after 1 June 2005, shall not exceed the following limits, for all conditions and for all methods of modulation:

| -130 dB(W/(m <sup>2</sup> ·MHz))                       | for   | $0^{\circ} \le \theta \le 5^{\circ}$ |
|--------------------------------------------------------|-------|--------------------------------------|
| $-130 + 0.4 (\theta - 5)$ dB(W/(m <sup>2</sup> · MHz)) | for   | $5^\circ < \theta \le 25^\circ$      |
| $-122  dB(W/(m^2 \cdot MHz))$                          | for 2 | $25^\circ < \theta \le 90^\circ$     |

where  $\theta$  is the angle of arrival of the incident wave above the horizontal plane, in degrees. These limits may be exceeded on the territory of any country whose administration has so agreed. As an exception to the limits above, the pfd value of -122 dB(W/(m<sup>2</sup> · MHz)) shall be used as a threshold for coordination under No. **9.11** in an area of 1 500 km around the territory of the administration notifying the broadcasting-satellite service (sound) system.

In addition, an administration listed in this provision shall not have simultaneously two overlapping frequency assignments, one under this provision and the other under No. **5.416** for systems for which complete Appendix **4** coordination information has been received after 1 June 2005. (WRC-07)

# MOD COM4/392/12 (B19/413/18)

**5.419** When introducing systems of the mobile-satellite service in the band 2670-2690 MHz, administrations shall take all necessary steps to protect the satellite systems operating in this band prior to 3 March 1992. The coordination of mobile-satellite systems in the band shall be in accordance with No. **9.11A**. (WRC-07)

# MOD COM4/392/13 (B19/413/19)

5.420 The band 2655-2670 MHz may also be used for the mobile-satellite (Earth-to-space), except aeronautical mobile-satellite, service for operation limited to within national boundaries, subject to agreement obtained under No. 9.21. The coordination under No. 9.11A applies. (WRC-07)

SUP COM4/392/14 (B19/413/20)

5.420A

# MOD COM5/264/62 (B6/268/68) (R3/292/70)

**5.422** Additional allocation: in Saudi Arabia, Armenia, Azerbaijan, Bahrain, Belarus, Brunei Darussalam, Congo (Rep. of the), Côte d'Ivoire, Cuba, Egypt, the United Arab Emirates, Eritrea, Ethiopia, Gabon, Georgia, Guinea, Guinea-Bissau, Iran (Islamic Republic of), Iraq, Israel, Jordan, Kuwait, Lebanon, Mauritania, Moldova, Mongolia, Montenegro, Nigeria, Oman, Pakistan, the Philippines, Qatar, Syrian Arab Republic, Kyrgyzstan, the Dem. Rep. of the Congo, Romania, Somalia, Tajikistan, Tunkia, Turkmenistan, Ukraine and Yemen, the band 2690-2700 MHz is also allocated to the fixed and mobile, except aeronautical mobile, services on a primary basis. Such use is limited to equipment in operation by 1 January 1985. (WRC-07)

MOD COM4/296/1 (B9/305/5) (R4/335/5) (R9/425/10)

| Allocation to services                                                       |                                               |                                                                                                                                      |  |  |
|------------------------------------------------------------------------------|-----------------------------------------------|--------------------------------------------------------------------------------------------------------------------------------------|--|--|
| Region 1                                                                     | Region 2                                      | Region 3                                                                                                                             |  |  |
|                                                                              | 3 400-3 500                                   | 3400-3500                                                                                                                            |  |  |
| 5400-5600<br>FIXED                                                           | 5400-3500<br>FIXED                            | 5400-3500<br>FIXED                                                                                                                   |  |  |
| FIXED<br>FIXED-SATELLITE<br>(space-to-Earth)                                 | FIXED<br>FIXED-SATELLITE (space-to-<br>Earth) | FIXED<br>FIXED-SATELLITE (space-to-<br>Earth)                                                                                        |  |  |
| Mobile 5.430A                                                                | Amateur                                       | Amateur                                                                                                                              |  |  |
| Radiolocation                                                                | Mobile 5.431A                                 | Mobile 5.432B                                                                                                                        |  |  |
|                                                                              | Radiolocation 5.433                           | Radiolocation 5.433                                                                                                                  |  |  |
|                                                                              | 5.282                                         | 5.282 5.432 5.432A                                                                                                                   |  |  |
|                                                                              | 3 500-3 700                                   | 3 500-3 600                                                                                                                          |  |  |
|                                                                              | FIXED                                         | FIXED                                                                                                                                |  |  |
|                                                                              | FIXED-SATELLITE (space-to-<br>Earth)          | FIXED-SATELLITE (space-to-<br>Earth)                                                                                                 |  |  |
|                                                                              | MOBILE except aeronautical mobile             | MOBILE except aeronautical mobile 5.433A                                                                                             |  |  |
| 5.431                                                                        | Radiolocation 5.433                           | Radiolocation 5.433                                                                                                                  |  |  |
| <b>3 600-4 200</b><br>FIXED<br>FIXED-SATELLITE<br>(space-to-Earth)<br>Mobile |                                               | 3 600-3 700<br>FIXED<br>FIXED-SATELLITE (space-to-<br>Earth)<br>MOBILE except aeronautical<br>mobile<br>Radiolocation 5.433<br>5.435 |  |  |
|                                                                              | 3700-4200                                     |                                                                                                                                      |  |  |
|                                                                              |                                               | FIXED                                                                                                                                |  |  |
|                                                                              |                                               | FIXED-SATELLITE (space to-Earth)                                                                                                     |  |  |
|                                                                              | MOBILE except aeronautical mob                | 11e                                                                                                                                  |  |  |
| 4 400-4 500                                                                  | FIVED                                         |                                                                                                                                      |  |  |
| 4 400-4 300                                                                  | FIXED<br>MOBILE 5.440A                        |                                                                                                                                      |  |  |
| 4 500-4 800                                                                  | FIXED                                         |                                                                                                                                      |  |  |
|                                                                              | FIXED-SATELLITE (space-to-Earth) 5.441        |                                                                                                                                      |  |  |
|                                                                              | MOBILE 5.440A                                 |                                                                                                                                      |  |  |
| WOBILE 5.TTOA                                                                |                                               |                                                                                                                                      |  |  |

### 2700-4800 MHz

MOD COM5/264/63 (B6/268/69) (R3/292/71)

**5.428** Additional allocation: in Azerbaijan, Mongolia, Kyrgyzstan, Romania and Turkmenistan, the band 3 100-3 300 MHz is also allocated to the radionavigation service on a primary basis. (WRC-07)

MOD COM5/264/64 (B6/268/70) (R3/292/72)

**5.429** Additional allocation: in Saudi Arabia, Bahrain, Bangladesh, Brunei Darussalam, China, Congo (Rep. of the), Korea (Rep. of), Côte d'Ivoire, the United Arab Emirates, India, Indonesia, Iran (Islamic Republic of), Iraq, Israel, the Libyan Arab Jamahiriya, Japan, Jordan, Kenya, Kuwait, Lebanon, Malaysia, Oman, Uganda, Pakistan, Qatar, the Syrian Arab Republic, the Dem. People's Rep. of Korea and Yemen, the band 3 300-3 400 MHz is also allocated to the fixed and mobile services on a primary basis. The countries bordering the Mediterranean shall not claim protection for their fixed and mobile services from the radiolocation service. (WRC-07)

MOD COM5/264/65 (B6/268/71) (R3/292/73)

**5.430** Additional allocation: in Azerbaijan, Mongolia, Kyrgyzstan, Romania and Turkmenistan, the band 3 300-3 400 MHz is also allocated to the radionavigation service on a primary basis. (WRC-07)

## ADD (R9/425/12)

5.430A Different category of service: in Albania, Algeria, Germany, Andorra, Saudi Arabia, Austria, Azerbaijan, Bahrain, Belgium, Benin, Bosnia and Herzegovina, Botswana, Bulgaria, Burkina Faso, Cameroon, Cyprus, Vatican, Congo (Rep. of the), Côte d'Ivoire, Croatia, Denmark, Egypt, Spain, Estonia, Finland, France and French Overseas Departments and Communities in Region 1, Gabon, Georgia, Greece, Guinea, Hungary, Ireland, Iceland, Israel, Italy, Jordan, Kuwait, Lesotho, Latvia, The Former Yugoslav Republic of Macedonia, Liechtenstein, Lithuania, Malawi, Mali, Malta, Morocco, Mauritania, Moldova, Monaco, Mongolia, Montenegro, Mozambique, Namibia, Niger, Norway, Oman, Netherlands, Poland, Portugal, Qatar, the Syrian Arab Republic, Slovakia, Czech Rep., Romania, United Kingdom, San Marino, Senegal, Serbia, Sierra Leone, Slovenia, South Africa, Sweden, Switzerland, Swaziland, Chad, Togo, Tunisia, Turkey, Ukraine, Zambia and Zimbabwe, the band 3400-3600 MHz is allocated to the mobile, except aeronautical mobile, service on a primary basis subject to agreement obtained under No. 9.21 with other administrations and is identified for International Mobile Telecommunications (IMT). This identification does not preclude the use of this band by any application of the services to which it is allocated and does not establish priority in the Radio Regulations. At the stage of coordination the provisions of Nos. 9.17 and 9.18 also apply. Before an administration brings into use a (base or mobile) station of the mobile service in this band, it shall ensure that the power flux-density (pfd) produced at 3 m above ground does not exceed  $-154.5 \text{ dB}(W/(m^2 \cdot 4 \text{ kHz}))$  for more than 20% of time at the border of the territory of any other administration. This limit may be exceeded on the territory of any country whose administration has so agreed. In order to ensure that the pfd limit at the border of the territory of any other administration is met, the calculations and verification shall be made, taking into account all relevant information, with the mutual agreement of both administrations (the administration responsible for the terrestrial station and the administration responsible for the earth station), with the assistance of the Bureau if so requested. In case of disagreement, the calculation and verification of the pfd shall be made by the Bureau, taking into account the information referred to above. Stations of the mobile service in the band 3400-3600 MHz shall not claim more protection from space stations than that provided in Table 21-4 of the Radio Regulations (Edition of 2004). This allocation is effective from 17 November 2010. (WRC-07)

## ADD (R9/425/16)

5.431A Different category of service: in Argentina, Brazil, Chile, Costa Rica, Cuba, Dominican Republic, El Salvador, Guatemala, Mexico, Paraguay, Suriname, Uruguay, Venezuela and French Overseas Departments and Communities in Region 2, the band 3 400-3 500 MHz is allocated to the mobile, except aeronautical mobile, service on a primary basis, subject to agreement obtained under No. 9.21. Stations of the mobile service in the band 3 400-3 500 MHz is allocated to the mobile service in the band 3 400-3 500 MHz shall not claim more protection from space stations than that provided in Table 21-4 of the Radio Regulations (Edition of 2004). (WRC-07)

### ADD (R9/425/13)

**5.432A** In Korea (Rep. of), Japan and Pakistan, the band 3 400-3 500 MHz is identified for International Mobile Telecommunications (IMT). This identification does not preclude the use of this band by any application of the services to which it is allocated and does not establish priority in the Radio Regulations. At the stage of coordination the provisions of Nos. **9.17** and **9.18** also apply. Before an administration brings into use a (base or mobile) station of the mobile service in this band it shall ensure that the power flux-density (pfd) produced at 3 m above ground does not exceed  $-154.5 \text{ dB}(W/(m^2 \cdot 4 \text{ kHz}))$  for more than 20% of time at the border of the territory of any other administration. This limit may be exceeded on the territory of any country whose administration has so agreed. In order to ensure that the pfd limit at the border of the territories and verification shall be made, taking into account all relevant information, with the mutual agreement of both administrations, with the assistance of the Bureau if so requested. In case of disagreement, the calculation and verification of the pfd shall be made by the Bureau, taking into account the information referred to above. Stations of the mobile service in the band 3400-3500 MHz shall not claim more protection from space stations than that provided in Table **21-4** of the Radio Regulations (Edition of 2004).

### ADD (R9/425/14)

5.432B Different category of service: in Bangladesh, China, India, Iran (Islamic Republic of), New Zealand, Singapore and French Overseas Communities in Region 3, the band 3 400-3 500 MHz is allocated to the mobile, except aeronautical mobile, service on a primary basis, subject to agreement obtained under No. 9.21 with other administrations and is identified for International Mobile Telecommunications (IMT). This identification does not preclude the use of this band by any application of the services to which it is allocated and does not establish priority in the Radio Regulations. At the stage of coordination the provisions of Nos. 9.17 and 9.18 also apply. Before an administration brings into use a (base or mobile) station of the mobile service in this band it shall ensure that the power flux-density (pfd) produced at 3 m above ground does not exceed  $-154.5 \text{ dB}(W/(m^2 \cdot 4 \text{ kHz}))$  for more than 20% of time at the border of the territory of any other administration. This limit may be exceeded on the territory of any country whose administration has so agreed. In order to ensure that the pfd limit at the border of the territory of any other administration is met, the calculations and verification shall be made, taking into account all relevant information, with the mutual agreement of both administrations (the administration responsible for the terrestrial station and the administration responsible for the earth station) with the assistance of the Bureau if so requested. In case of disagreement, the calculation and verification of the pfd shall be made by the Bureau, taking into account the information referred to above. Stations of the mobile service in the band 3400-3500 MHz shall not claim more protection from space stations than that provided in Table 21-4 of the Radio Regulations (Edition of 2004). This allocation is effective from 17 November 2010. (WRC-07)

#### ADD (R9/425/15)

5.433A In Bangladesh, China, Korea (Rep. of), India, Iran (Islamic Republic of), Japan, New Zealand, Pakistan and French Overseas Communities in Region 3, the band 3 500-3 600 MHz is identified for International Mobile Telecommunications (IMT). This identification does not preclude the use of this band by any application of the services to which it is allocated and does not establish priority in the Radio Regulations. At the stage of coordination the provisions of Nos. 9.17 and 9.18 also apply. Before an administration brings into use a (base or mobile) station of the mobile service in this band it shall ensure that the power flux-density (pfd) produced at 3 m above ground does not exceed  $-154.5 \text{ dB}(W/(\text{m}^2 \cdot 4 \text{ kHz}))$  for more than 20% of time at the border of the territory of any other administration. This limit may be exceeded on the territory of any country whose administration has so agreed. In order to ensure that the pfd limit at the border of the territory of any other administration is met, the calculations and verification shall be made, taking into account all relevant information, with the mutual agreement of both administrations (the administration responsible for the terrestrial station and the administration responsible for the earth station), with the assistance of the Bureau if so requested. In case of disagreement, the calculation and verification of the pfd shall be made by the Bureau, taking into account the information referred to above. Stations of the mobile service in the band 3 500-3 600 MHz shall not claim more protection from space stations than that provided in Table 21-4 of the Radio Regulations (Edition of 2004). (WRC-07)

## ADD COM4/296/4 (B9/305/6) (R4/335/6)

5.440A In Region 2 (except Brazil, Cuba, French Overseas Departments and Communities, Guatemala, Paraguay, Uruguay and Venezuela), and in Australia, the band 4400-4940 MHz may be used for aeronautical mobile telemetry for flight testing by aircraft stations (see No. 1.83). Such use shall be in accordance with Resolution 416 (WRC-07) and shall not cause harmful interference to, nor claim protection from, the fixed-satellite and fixed services. Any such use does not preclude the use of these bands by other mobile service applications or by other services to which these bands are allocated on a co-primary basis and does not establish priority in the Radio Regulations. (WRC-07)

| MOD | COM4/296/2<br>(B17/404/9) | (B9/305/7)<br>COM4/380/3 | (R4/335/7)<br>(B17/404/10) | COM4/380/1 | (B17/404/8) | COM4/380/2 |
|-----|---------------------------|--------------------------|----------------------------|------------|-------------|------------|
|     | (                         | 2 2                      | ()                         |            |             |            |

| Allocation to services |                                         |               |  |  |  |
|------------------------|-----------------------------------------|---------------|--|--|--|
| Region 1               | Region 1 Region 2 Region 3              |               |  |  |  |
| 800-4990               | FIXED                                   |               |  |  |  |
|                        | MOBILE 5.440A 5.442                     |               |  |  |  |
|                        | Radio astronomy                         |               |  |  |  |
|                        | 5.149 5.339 5.443                       |               |  |  |  |
|                        |                                         |               |  |  |  |
| 030-5 091              | AERONAUTICAL RADIONAVIGA                | TION          |  |  |  |
|                        | 5.367 5.444                             |               |  |  |  |
| 5 091-5 150            | AERONAUTICAL RADIONAVIGATION            |               |  |  |  |
|                        | AERONAUTICAL MOBILE 5.444B              |               |  |  |  |
|                        | 5.367 5.444 5.444A                      |               |  |  |  |
| 5 150-5 250            | AERONAUTICAL RADIONAVIGAT               | ΓION          |  |  |  |
|                        | FIXED-SATELLITE (Earth-to-space) 5.447A |               |  |  |  |
|                        | MOBILE except aeronautical mobile       | 5.446A 5.446B |  |  |  |
|                        | 5.446 5.446C 5.447 5.447B 5.447C        |               |  |  |  |

#### 4800-5570 MHz

MOD COM4/296/5 (B9/305/8) (R4/335/8)

5.442 In the bands 4 825-4 835 MHz and 4 950-4 990 MHz, the allocation to the mobile service is restricted to the mobile, except aeronautical mobile, service. In Region 2 (except Brazil, Cuba, Guatemala, Paraguay, Uruguay and Venezuela), and in Australia, the band 4 825-4 835 MHz is also allocated to the aeronautical mobile service, limited to aeronautical mobile telemetry for flight testing by aircraft stations. Such use shall be in accordance with Resolution 416 (WRC-07) and shall not cause harmful interference to the fixed service. (WRC-07)

MOD COM4/380/4 (B17/404/11)

**5.444** The band 5030-5150 MHz is to be used for the operation of the international standard system (microwave landing system) for precision approach and landing. In the band 5 030-5 091 MHz, the requirements of this system shall take precedence over other uses of this band. For the use of the band 5 091-5 150 MHz, No. **5.444A** and Resolution **114 (Rev.WRC-03)** apply. (WRC-07)

### MOD COM4/380/5 (B17/404/12)

**5.444A** Additional allocation: the band 5 091-5 150 MHz is also allocated to the fixed-satellite service (Earth-to-space) on a primary basis. This allocation is limited to feeder links of non-geostationary satellite systems in the mobile-satellite service and is subject to coordination under No. **9.11A**.

In the band 5091-5150 MHz, the following conditions also apply:

- prior to 1 January 2018, the use of the band 5 091-5 150 MHz by feeder links of non-geostationarysatellite systems in the mobile-satellite service shall be made in accordance with Resolution 114 (Rev.WRC-03);
- after 1 January 2016, no new assignments shall be made to earth stations providing feeder links of non-geostationary mobile-satellite systems;
- after 1 January 2018, the fixed-satellite service will become secondary to the aeronautical radionavigation service. (WRC-07)

ADD COM4/380/6 (B17/404/13)

- 5.444B The use of the band 5 091-5 150 MHz by the aeronautical mobile service is limited to:
  - systems operating in the aeronautical mobile (R) service and in accordance with international aeronautical standards, limited to surface applications at airports. Such use shall be in accordance with Resolution 748 (WRC-07);
  - aeronautical telemetry transmissions from aircraft stations (see No. 1.83) in accordance with Resolution 418 (WRC-07);
  - aeronautical security transmissions. Such use shall be in accordance with Resolution 419 (WRC-07). (WRC-07)

MOD COM4/380/8 (B17/404/15)

5.446A The use of the bands 5150-5350 MHz and 5470-5725 MHz by the stations in the mobile, except aeronautical mobile, service shall be in accordance with Resolution 229 (WRC-03). (WRC-07)

ADD COM4/380/7 (B17/404/14)

**5.446C** Additional allocation: in Region 1 (except in Algeria, Saudi Arabia, Bahrain, Egypt, United Arab Emirates, Jordan, Kuwait, Lebanon, Morocco, Oman, Qatar, Syrian Arab Republic, Sudan and Tunisia) and in Brazil, the band 5 150-5 250 MHz is also allocated to the aeronautical mobile service on a primary basis, limited to aeronautical telemetry transmissions from aircraft stations (see No. **1.83**), in accordance with Resolution **418** (WRC-07). These stations shall not claim protection from other stations operating in accordance with Article **5**. No. **5.43A** does not apply. (WRC-07)

MOD COM5/264/66 (B6/268/72) (R3/292/74)

**5.447** *Additional allocation:* in Côte d'Ivoire, Israel, Lebanon, Pakistan, the Syrian Arab Republic and Tunisia, the band 5 150-5 250 MHz is also allocated to the mobile service, on a primary basis, subject to agreement obtained under No. **9.21**. In this case, the provisions of Resolution **229 (WRC-03)** do not apply. (WRC-07)

## MOD COM5/264/67 (B6/268/73) (R3/292/75)

**5.447E** Additional allocation: The band 5 250-5 350 MHz is also allocated to the fixed service on a primary basis in the following countries in Region 3: Australia, Korea (Rep. of), India, Indonesia, Iran (Islamic Republic of), Japan, Malaysia, Papua New Guinea, the Philippines, Dem. People's Rep. of Korea, Sri Lanka, Thailand and Viet Nam. The use of this band by the fixed service is intended for the implementation of fixed wireless access systems and shall comply with Recommendation ITU-R F.1613. In addition, the fixed service shall not claim protection from the radiodetermination, Earth exploration-satellite (active) and space research (active) services, but the provisions of No. **5.43A** do not apply to the fixed service with respect to the Earth exploration-satellite (active) and space research (active) services. After implementation of fixed wireless access systems in the fixed service with protection for the existing radiodetermination systems, no more stringent constraints should be imposed on the fixed wireless access systems by future radiodetermination implementations. (WRC-07)

MOD COM4/296/3 (B9/305/9) (R4/335/9)

| Allocation to services |                                                |  |  |  |  |
|------------------------|------------------------------------------------|--|--|--|--|
| Region 1               | Region 1Region 2Region 3                       |  |  |  |  |
|                        |                                                |  |  |  |  |
| 5925-6700              | FIXED                                          |  |  |  |  |
|                        | FIXED-SATELLITE (Earth-to-space) 5.457A 5.457B |  |  |  |  |
| MOBILE 5.457C          |                                                |  |  |  |  |
|                        | 5.149 5.440 5.458                              |  |  |  |  |

#### 5 570-7 250 MHz

MOD COM5/264/68 (B6/268/74) (R3/292/76)

**5.454** *Different category of service:* in Azerbaijan, the Russian Federation, Georgia, Mongolia, Kyrgyzstan, Tajikistan and Turkmenistan, the allocation of the band 5670-5725 MHz to the space research service is on a primary basis (see No. **5.33**). (WRC-07)

MOD COM5/264/69 (B6/268/75) (R3/292/77)

**5.455** Additional allocation: in Armenia, Azerbaijan, Belarus, Cuba, the Russian Federation, Georgia, Hungary, Kazakhstan, Moldova, Mongolia, Uzbekistan, Kyrgyzstan, Tajikistan, Turkmenistan and Ukraine, the band 5670-5850 MHz is also allocated to the fixed service on a primary basis. (WRC-07)

ADD COM4/296/6 (B9/305/10) (R4/335/10)

5.457C In Region 2 (except Brazil, Cuba, French Overseas Departments and Communities, Guatemala, Paraguay, Uruguay and Venezuela), the band 5 925-6 700 MHz may be used for aeronautical mobile telemetry for flight testing by aircraft stations (see No. 1.83). Such use shall be in accordance with Resolution 416 (WRC-07) and shall not cause harmful interference to, nor claim protection from, the fixed-satellite and fixed services. Any such use does not preclude the use of these bands by other mobile service applications or by other services to which these bands are allocated on a co-primary basis and does not establish priority in the Radio Regulations. (WRC-07)

| MOD | (COM4/272/1) | (B7/283/1) | (R4/335/11) | COM4/332/83 | (B13/347/32) | (R7/411/43) |
|-----|--------------|------------|-------------|-------------|--------------|-------------|
|     | COM4/417/1   | COM4/417/2 |             |             |              |             |

Allocation to services Region 1 **Region 2** Region 3 9 000-9 200 AERONAUTICAL RADIONAVIGATION 5.337 RADIOLOCATION 5.471 5.473A 9 200-9 300 RADIOLOCATION MARITIME RADIONAVIGATION 5.472 5.473 5.474 9 300-9 500 RADIONAVIGATION EARTH EXPLORATION-SATELLITE (active) SPACE RESEARCH (active) RADIOLOCATION 5.427 5.474 5.475 5.475A 5.475B 5.476A 9 500-9 800 EARTH EXPLORATION-SATELLITE (active) RADIOLOCATION RADIONAVIGATION SPACE RESEARCH (active) 5.476A RADIOLOCATION 9800-9900 Earth exploration-satellite (active) Space research (active) Fixed 5.477 5.478 5.478A 5.478B 9900-10000 RADIOLOCATION Fixed 5.477 5.478 5.479

8 500-10 000 MHz

MOD (COM4/272/5) (B7/283/2) (R4/335/12)

**5.471** Additional allocation: in Algeria, Germany, Bahrain, Belgium, China, Egypt, the United Arab Emirates, France, Greece, Indonesia, Iran (Islamic Republic of), the Libyan Arab Jamahiriya, the Netherlands, Qatar and Sudan, the bands 8825-8850 MHz and 9000-9200 MHz are also allocated to the maritime radionavigation service, on a primary basis, for use by shore-based radars only. (WRC-07)

MOD COM5/264/71 (B6/268/77) (R3/292/79)

**5.473** *Additional allocation:* in Armenia, Austria, Azerbaijan, Belarus, Cuba, the Russian Federation, Georgia, Hungary, Mongolia, Uzbekistan, Poland, Kyrgyzstan, Romania, Tajikistan, Turkmenistan and Ukraine, the bands 8850-9000 MHz and 9200-9300 MHz are also allocated to the radionavigation service on a primary basis. (WRC-07)

ADD (COM4/272/3) (B7/283/4) (R4/335/14)

**5.473A** In the band 9000-9200 MHz, stations operating in the radiolocation service shall not cause harmful interference to, nor claim protection from, systems identified in No. **5.337** operating in the aeronautical radionavigation service, or radar systems in the maritime radionavigation service operating in this band on a primary basis in the countries listed in No. **5.471**. (WRC-07)

MOD (COM4/272/2) (B7/283/3) (R4/335/13)

**5.475** The use of the band 9 300-9 500 MHz by the aeronautical radionavigation service is limited to airborne weather radars and ground-based radars. In addition, ground-based radar beacons in the aeronautical radionavigation service are permitted in the band 9 300-9 320 MHz on condition that harmful interference is not caused to the maritime radionavigation service. (WRC-07)

ADD COM4/332/85 (B13/347/34) (R7/411/46)

5.475A The use of the band 9300-9500 MHz by the Earth exploration-satellite service (active) and the space research service (active) is limited to systems requiring necessary bandwidth greater than 300 MHz that cannot be fully accommodated within the 9500-9800 MHz band. (WRC-07)

ADD (COM4/272/4) (B7/283/5) (R4/335/15)

**5.475B** In the band 9300-9500 MHz, stations operating in the radiolocation service shall not cause harmful interference to, nor claim protection from, radars operating in the radionavigation service in conformity with the Radio Regulations. Ground-based radars used for meteorological purposes have priority over other radiolocation uses. (WRC-07)

SUP COM6/341/12 (B14/365/12) (R7/411/44)

5.476

MOD COM4/332/84 (B13/347/33) (R7/411/45)

5.476A In the band 9300-9800 MHz, stations in the Earth exploration-satellite service (active) and space research service (active) shall not cause harmful interference to, nor claim protection from, stations of the radionavigation and radiolocation services. (WRC-07)

MOD COM5/264/72 (B6/268/78) (R3/292/80)

**5.477** Different category of service: in Algeria, Saudi Arabia, Bahrain, Bangladesh, Brunei Darussalam, Cameroon, Egypt, the United Arab Emirates, Eritrea, Ethiopia, Guyana, India, Indonesia, Iran (Islamic Republic of), Iraq, Jamaica, Japan, Jordan, Kuwait, Lebanon, Liberia, Malaysia, Nigeria, Oman, Pakistan, Qatar, Syrian Arab Republic, the Dem. People's Rep. of Korea, Singapore, Somalia, Sudan, Trinidad and Tobago, and Yemen, the allocation of the band 9 800-10 000 MHz to the fixed service is on a primary basis (see No. **5.33**). (WRC-07)

MOD COM5/264/73 (B6/268/79) (R3/292/81)

**5.478** Additional allocation: in Azerbaijan, Mongolia, Kyrgyzstan, Romania, Turkmenistan and Ukraine, the band 9 800-10 000 MHz is also allocated to the radionavigation service on a primary basis. (WRC-07)

ADD COM4/417/3

**5.478A** The use of the band 9800-9900 MHz by the Earth exploration-satellite service (active) and the space research service (active) is limited to systems requiring necessary bandwidth greater than 500 MHz that cannot be fully accommodated within the 9300-9800 MHz band. (WRC-07)

## ADD COM4/417/4

**5.478B** In the band 9800-9900 MHz, stations in the Earth exploration-satellite service (active) and space research service (active) shall not cause harmful interference to, nor claim protection from stations of the fixed service to which this band is allocated on a secondary basis. (WRC-07)

MOD COM5/373/1 (B15/396/2)

| Allocation to services                                  |                                   |                   |  |  |  |
|---------------------------------------------------------|-----------------------------------|-------------------|--|--|--|
| Region 1                                                | Region 1 Region 2 Region          |                   |  |  |  |
| <br>10.6-10.68                                          | EARTH EXPLORATION-SATELLI         | TE (passive)      |  |  |  |
|                                                         | FIXED                             |                   |  |  |  |
|                                                         | MOBILE except aeronautical mobile |                   |  |  |  |
|                                                         | RADIO ASTRONOMY                   |                   |  |  |  |
|                                                         | SPACE RESEARCH (passive)          |                   |  |  |  |
|                                                         | Radiolocation                     |                   |  |  |  |
|                                                         | 5.149 5.482 5.482A                |                   |  |  |  |
|                                                         |                                   |                   |  |  |  |
| 10.7-11.7                                               | 10.7-11.7                         |                   |  |  |  |
| FIXED                                                   | FIXED                             |                   |  |  |  |
| FIXED-SATELLITE                                         | FIXED-SATELLITE (space-to-Ear     | rth) 5.441 5.484A |  |  |  |
| (space-to-Earth) 5.441 5.484A<br>(Earth-to-space) 5.484 | MOBILE except aeronautical mobi   | le                |  |  |  |
| MOBILE except aeronautical<br>mobile                    |                                   |                   |  |  |  |

#### 10-11.7 GHz

MOD COM5/264/74 (B6/268/80) (R3/292/82)

**5.480** Additional allocation: in Argentina, Brazil, Chile, Costa Rica, Cuba, El Salvador, Ecuador, Guatemala, Honduras, Mexico, Paraguay, the Netherlands Antilles, Peru and Uruguay, the band 10-10.45 GHz is also allocated to the fixed and mobile services on a primary basis. In Venezuela, the band 10-10.45 GHz is also allocated to the fixed service on a primary basis. (WRC-07)

MOD COM5/264/75 (B6/268/81) (R3/292/83)

**5.481** Additional allocation: in Germany, Angola, Brazil, China, Costa Rica, Côte d'Ivoire, El Salvador, Ecuador, Spain, Guatemala, Hungary, Japan, Kenya, Morocco, Nigeria, Oman, Uzbekistan, Paraguay, Peru, the Dem. People's Rep. of Korea, Romania, Tanzania, Thailand and Uruguay, the band 10.45-10.5 GHz is also allocated to the fixed and mobile services on a primary basis. (WRC-07)

MOD COM5/373/2 (B15/396/3)

**5.482** In the band 10.6-10.68 GHz, the power delivered to the antenna of stations of the fixed and mobile, except aeronautical mobile, services shall not exceed -3 dBW. This limit may be exceeded, subject to agreement obtained under No. **9.21**. However, in Algeria, Saudi Arabia, Armenia, Azerbaijan, Bahrain, Bangladesh, Belarus, Egypt, United Arab Emirates, Georgia, India, Indonesia, Iran (Islamic Republic of), Iraq, Jordan, Libyan Arab Jamahiriya, Kazakhstan, Kuwait, Lebanon, Morocco, Mauritania, Moldova, Nigeria, Oman, Uzbekistan, Pakistan, Philippines, Qatar, Syrian Arab Republic, Kyrgyzstan, Singapore, Tajikistan, Tunkisia, Turkmenistan and Viet Nam, this restriction on the fixed and mobile, except aeronautical mobile, service is not applicable. (WRC-07)

### ADD COM5/373/3 (B15/396/4)

**5.482A** For sharing of the band 10.6-10.68 GHz between the Earth exploration-satellite (passive) service and the fixed and mobile, except aeronautical mobile, services, Resolution **751 (WRC-07)** applies. (WRC-07)

MOD COM5/264/76 (B6/268/82) (R3/292/84)

**5.483** Additional allocation: in Saudi Arabia, Armenia, Azerbaijan, Bahrain, Belarus, China, Colombia, Korea (Rep. of), Costa Rica, Egypt, the United Arab Emirates, Georgia, Iran (Islamic Republic of), Iraq, Israel, Jordan, Kazakhstan, Kuwait, Lebanon, Mongolia, Qatar, Kyrgyzstan, the Dem. People's Rep. of Korea, Romania, Tajikistan, Turkmenistan and Yemen, the band 10.68-10.7 GHz is also allocated to the fixed and mobile, except aeronautical mobile, services on a primary basis. Such use is limited to equipment in operation by 1 January 1985. (WRC-07)

## MOD

| Allocation to services               |                                                  |                                     |  |  |
|--------------------------------------|--------------------------------------------------|-------------------------------------|--|--|
| Region 1                             | Region 2                                         | Region 3                            |  |  |
| 11.7-12.5                            | 11.7-12.1                                        | 11.7-12.2                           |  |  |
| FIXED                                | FIXED 5.486                                      | FIXED                               |  |  |
| MOBILE except aeronautical<br>mobile | FIXED-SATELLITE<br>(space-to-Earth) 5.484A 5.488 | MOBILE except aeronautical mobile   |  |  |
| BROADCASTING                         | Mobile except aeronautical mobile                | BROADCASTING                        |  |  |
| BROADCASTING-SATELLITE               | 5.485                                            | BROADCASTING-SATELLITE              |  |  |
| 5.492                                | 12.1-12.2                                        | 5.492                               |  |  |
|                                      | FIXED-SATELLITE<br>(space-to-Earth) 5.484A 5.488 |                                     |  |  |
|                                      | 5.485 5.489                                      | 5.487 5.487A                        |  |  |
|                                      | 12.2-12.7                                        | 12.2-12.5                           |  |  |
|                                      | FIXED                                            | FIXED                               |  |  |
|                                      | MOBILE except aeronautical mobile                | FIXED-SATELLITE<br>(space-to-Earth) |  |  |
|                                      | BROADCASTING                                     | MOBILE except aeronautical          |  |  |
|                                      | BROADCASTING-SATELLITE                           | mobile                              |  |  |
|                                      | 5.492                                            | BROADCASTING                        |  |  |
| 5.487 5.487A                         |                                                  | 5.484A 5.487                        |  |  |
|                                      | 5.487A 5.488 5.490                               |                                     |  |  |
|                                      | <u> </u>                                         | -                                   |  |  |

#### 11.7-14 GHz

MOD COM5/264/77 (B6/268/83) (R3/292/85)

**5.495** Additional allocation: in Bosnia and Herzegovina, France, Greece, Liechtenstein, Monaco, Montenegro, Uganda, Romania, Serbia, Switzerland, Tanzania and Tunisia, the band 12.5-12.75 GHz is also allocated to the fixed and mobile, except aeronautical mobile, services on a secondary basis. (WRC-07)

MOD COM5/264/78 (B6/268/84) (R3/292/86)

**5.501** Additional allocation: in Azerbaijan, Hungary, Japan, Mongolia, Kyrgyzstan, Romania and Turkmenistan, the band 13.4-14 GHz is also allocated to the radionavigation service on a primary basis. (WRC-07)

#### (MOD) COM5/198/9 COM5/228/9

**5.502** In the band 13.75-14 GHz, an earth station of a geostationary fixed-satellite service network shall have a minimum antenna diameter of 1.2 m and an earth station of a non-geostationary fixed-satellite service system shall have a minimum antenna diameter of 4.5 m. In addition, the e.i.r.p., averaged over one second, radiated by a station in the radiolocation or radionavigation services shall not exceed 59 dBW for elevation angles above  $2^{\circ}$  and 65 dBW at lower angles. Before an administration brings into use an earth station in a geostationary-satellite network in the fixed-satellite service in this band with an antenna diameter smaller than 4.5 m, it shall ensure that the power flux-density produced by this earth station does not exceed:

- 115 dB(W/(m<sup>2</sup> · 10 MHz)) for more than 1% of the time produced at 36 m above sea level at the low water mark, as officially recognized by the coastal State;
- -115 dB(W/(m<sup>2</sup> · 10 MHz)) for more than 1% of the time produced 3 m above ground at the border of the territory of an administration deploying or planning to deploy land mobile radars in this band, unless prior agreement has been obtained.

For earth stations within the fixed-satellite service having an antenna diameter greater than or equal to 4.5 m, the e.i.r.p. of any emission should be at least 68 dBW and should not exceed 85 dBW. (WRC-03)

### (MOD) COM5/198/10 COM5/228/10

| Allocation to services                                             |                                                                    |                                                           |  |  |  |  |
|--------------------------------------------------------------------|--------------------------------------------------------------------|-----------------------------------------------------------|--|--|--|--|
| Region 1Region 2Region 3                                           |                                                                    |                                                           |  |  |  |  |
| 14-14.25                                                           | FIXED-SATELLITE (Earth-to-space) 5.457A 5.457B 5.484A 5.506 5.506B |                                                           |  |  |  |  |
|                                                                    | RADIONAVIGATION 5.504                                              |                                                           |  |  |  |  |
|                                                                    | Mobile-satellite (Earth-to-space) 5.504B 5.504C 5.506A             |                                                           |  |  |  |  |
|                                                                    | Space research                                                     |                                                           |  |  |  |  |
|                                                                    | 5.504A 5.505                                                       |                                                           |  |  |  |  |
| 14.25-14.3                                                         | FIXED-SATELLITE (Earth-to-space)<br>5.506 5.506B                   | 5.457A 5.457B 5.484A                                      |  |  |  |  |
|                                                                    | RADIONAVIGATION 5.504                                              |                                                           |  |  |  |  |
|                                                                    | Mobile-satellite (Earth-to-space) 5.50                             | 4B 5.506A 5.508A                                          |  |  |  |  |
|                                                                    | Space research                                                     |                                                           |  |  |  |  |
|                                                                    | 5.504A 5.505 5.508 5.509                                           |                                                           |  |  |  |  |
| 14.3-14.4                                                          | 14.3-14.4                                                          | 14.3-14.4                                                 |  |  |  |  |
| FIXED                                                              | FIXED-SATELLITE                                                    | FIXED                                                     |  |  |  |  |
| FIXED-SATELLITE<br>(Earth-to-space) 5.457A                         | (Earth-to-space) 5.457A<br>5.484A 5.506 5.506B                     | FIXED-SATELLITE<br>(Earth-to-space) 5.457A                |  |  |  |  |
| 5.457B 5.484A 5.506 5.506B                                         | Mobile-satellite (Earth-to-space)                                  | 5.484A 5.506 5.506B                                       |  |  |  |  |
| MOBILE except aeronautical<br>mobile                               | 5.506A<br>Radionavigation-satellite                                | MOBILE except aeronautical mobile                         |  |  |  |  |
| Mobile-satellite (Earth-to-space)<br>5.504B 5.506A 5.509A          |                                                                    | Mobile-satellite (Earth-to-space)<br>5.504B 5.506A 5.509A |  |  |  |  |
| Radionavigation-satellite                                          |                                                                    | Radionavigation-satellite                                 |  |  |  |  |
| 5.504A                                                             | 5.504A                                                             | 5.504A                                                    |  |  |  |  |
| 14.4-14.47                                                         | FIXED                                                              |                                                           |  |  |  |  |
| FIXED-SATELLITE (Earth-to-space) 5.457A 5.457B 5.484A 5.506 5.506B |                                                                    |                                                           |  |  |  |  |
|                                                                    | MOBILE except aeronautical mobile                                  |                                                           |  |  |  |  |
|                                                                    | Mobile-satellite (Earth-to-space) 5.504B 5.506A 5.509A             |                                                           |  |  |  |  |
|                                                                    | Space research (space-to-Earth)                                    |                                                           |  |  |  |  |
|                                                                    | 5.504A                                                             |                                                           |  |  |  |  |

#### 14-15.4 GHz

## (MOD) COM5/264/79 (B6/268/85) (R3/292/87)

**5.505** Additional allocation: in Algeria, Angola, Saudi Arabia, Bahrain, Botswana, Brunei Darussalam, Cameroon, China, Congo (Rep. of the), Korea (Rep. of), Egypt, the United Arab Emirates, Gabon, Guinea, India, Indonesia, Iran (Islamic Republic of), Iraq, Israel, Japan, Jordan, Kuwait, Lesotho, Lebanon, Malaysia, Mali, Morocco, Mauritania, Oman, Pakistan, the Philippines, Qatar, the Syrian Arab Republic, the Dem. People's Rep. of Korea, Singapore, Somalia, Sudan, Swaziland, Tanzania, Chad, Viet Nam and Yemen, the band 14-14.3 GHz is also allocated to the fixed service on a primary basis. (WRC-07)

MOD COM5/264/80 (B6/268/86) (R3/292/88)

**5.508** Additional allocation: in Germany, Bosnia and Herzegovina, France, Italy, Libyan Arab Jamahiriya, The Former Yugoslav Rep. of Macedonia and the United Kingdom, the band 14.25-14.3 GHz is also allocated to the fixed service on a primary basis. (WRC-07)

SUP COM5/173/2 (B1/196/6) (R1/221/5)

5.509

MOD COM5/264/81 (B6/268/87) (R3/292/89)

**5.511** Additional allocation: in Saudi Arabia, Bahrain, Bosnia and Herzegovina, Cameroon, Egypt, the United Arab Emirates, Guinea, Iran (Islamic Republic of), Iraq, Israel, the Libyan Arab Jamahiriya, Kuwait, Lebanon, Pakistan, Qatar, the Syrian Arab Republic and Somalia, the band 15.35-15.4 GHz is also allocated to the fixed and mobile services on a secondary basis. (WRC-07)

MOD COM5/287/1 (B8/293/1) (R4/335/17)

#### 15.4-18.4 GHz

| Allocation to services                                                      |                                                                      |                                                                      |  |  |
|-----------------------------------------------------------------------------|----------------------------------------------------------------------|----------------------------------------------------------------------|--|--|
| Region 1                                                                    | Region 2                                                             | Region 3                                                             |  |  |
|                                                                             |                                                                      |                                                                      |  |  |
| 17.3-17.7                                                                   | 17.3-17.7                                                            | 17.3-17.7                                                            |  |  |
| FIXED-SATELLITE<br>(Earth-to-space) 5.516<br>(space-to-Earth) 5.516A 5.516B | FIXED-SATELLITE<br>(Earth-to-space) 5.516                            | FIXED-SATELLITE<br>(Earth-to-space) 5.516                            |  |  |
| Radiolocation                                                               | BROADCASTING-SATELLITE<br>Radiolocation                              | Radiolocation                                                        |  |  |
| 5.514                                                                       | 5.514 5.515                                                          | 5.514                                                                |  |  |
| <b>17.7-18.1</b><br>FIXED                                                   | 17.7-17.8<br>FIXED                                                   | <b>17.7-18.1</b><br>FIXED                                            |  |  |
| FIXED-SATELLITE<br>(space-to-Earth) 5.484A<br>(Earth-to-space) 5.516        | FIXED-SATELLITE<br>(space-to-Earth) 5.517<br>(Earth-to-space) 5.516  | FIXED-SATELLITE<br>(space-to-Earth) 5.484A<br>(Earth-to-space) 5.516 |  |  |
| MOBILE                                                                      | BROADCASTING-SATELLITE<br>Mobile                                     | MOBILE                                                               |  |  |
|                                                                             | 5.515                                                                |                                                                      |  |  |
|                                                                             | 17.8-18.1                                                            |                                                                      |  |  |
|                                                                             | FIXED                                                                |                                                                      |  |  |
|                                                                             | FIXED-SATELLITE<br>(space-to-Earth) 5.484A<br>(Earth-to-space) 5.516 |                                                                      |  |  |
|                                                                             | MOBILE                                                               |                                                                      |  |  |
|                                                                             | 5.519                                                                |                                                                      |  |  |
| 18.1-18.4                                                                   | FIXED                                                                | •                                                                    |  |  |
| FIXED-SATELLITE (space-to-Earth) 5.484A 5.516B<br>(Earth-to-space) 5.520    |                                                                      |                                                                      |  |  |
|                                                                             | MOBILE                                                               |                                                                      |  |  |
|                                                                             | 5.519 5.521                                                          |                                                                      |  |  |

MOD COM5/264/82 (B6/268/88) (R3/292/90)

**5.512** Additional allocation: in Algeria, Angola, Saudi Arabia, Austria, Bahrain, Bangladesh, Brunei Darussalam, Cameroon, Congo (Rep. of the), Costa Rica, Egypt, El Salvador, the United Arab Emirates, Eritrea, Finland, Guatemala, India, Indonesia, Iran (Islamic Republic of), the Libyan Arab Jamahiriya, Jordan, Kenya, Kuwait, Lebanon, Malaysia, Mali, Morocco, Mauritania, Montenegro, Mozambique, Nepal, Nicaragua, Oman, Pakistan, Qatar, Syrian Arab Republic, Serbia, Singapore, Somalia, Sudan, Swaziland, Tanzania, Chad, Togo and Yemen, the band 15.7-17.3 GHz is also allocated to the fixed and mobile services on a primary basis. (WRC-07)

MOD COM5/264/83 (B6/268/89) (R3/292/91)

**5.514** Additional allocation: in Algeria, Angola, Saudi Arabia, Bahrain, Bangladesh, Cameroon, Costa Rica, El Salvador, the United Arab Emirates, Guatemala, India, Iran (Islamic Republic of), Iraq, Israel, Italy, the Libyan Arab Jamahiriya, Japan, Jordan, Kuwait, Lithuania, Nepal, Nicaragua, Nigeria, Oman, Uzbekistan, Pakistan, Qatar, Kyrgyzstan and Sudan, the band 17.3-17.7 GHz is also allocated to the fixed and mobile services on a secondary basis. The power limits given in Nos. **21.3** and **21.5** shall apply. (WRC-07)

MOD COM5/287/2 (B8/293/2) (R4/335/18)

5.517 In Region 2, use of the fixed-satellite (space-to-Earth) service in the band 17.7-17.8 GHz shall not cause harmful interference to nor claim protection from assignments in the broadcasting-satellite service operating in conformity with the Radio Regulations. (WRC-07)

SUP COM5/287/3 (B8/293/3) (R4/335/19)

5.518

MOD COM5/287/4 (B8/293/4) (R4/335/20)

**5.519** Additional allocation: the bands 18-18.3 GHz in Region 2 and 18.1-18.4 GHz in Regions 1 and 3 are also allocated to the meteorological-satellite service (space-to-Earth) on a primary basis. Their use is limited to geostationary satellites. (WRC-07)

MOD COM5/264/84 (B6/268/90) (R3/292/92)

**5.524** Additional allocation: in Afghanistan, Algeria, Angola, Saudi Arabia, Bahrain, Brunei Darussalam, Cameroon, China, Congo (Rep. of the), Costa Rica, Egypt, the United Arab Emirates, Gabon, Guatemala, Guinea, India, Iran (Islamic Republic of), Iraq, Israel, Japan, Jordan, Kuwait, Lebanon, Malaysia, Mali, Morocco, Mauritania, Nepal, Nigeria, Oman, Pakistan, the Philippines, Qatar, the Syrian Arab Republic, the Dem. Rep. of the Congo, the Dem. People's Rep. of Korea, Singapore, Somalia, Sudan, Tanzania, Chad, Togo and Tunisia, the band 19.7-21.2 GHz is also allocated to the fixed and mobile services on a primary basis. This additional use shall not impose any limitation on the power flux-density of space stations in the fixed-satellite service in the band 19.7-21.2 GHz and of space stations in the mobile-satellite service in the band 19.7-20.2 GHz where the allocation to the mobile-satellite service is on a primary basis in the latter band. (WRC-07)

MOD COM6/341/13 (B14/365/13) (R7/411/47)

**5.530** In Regions 1 and 3, the use of the band 21.4-22 GHz by the broadcasting-satellite service is subject to the provisions of Resolution **525 (Rev.WRC-07)**. (WRC-07)

50

## MOD COM5/372/2 (B15/396/5)

22-24.75 GHz

| Allocation to services     |                                           |  |  |  |
|----------------------------|-------------------------------------------|--|--|--|
| Region 1 Region 2 Region 3 |                                           |  |  |  |
| L I                        |                                           |  |  |  |
| FIXED                      |                                           |  |  |  |
| INTER-SATELLITE 5.338A     |                                           |  |  |  |
| MOBILE                     |                                           |  |  |  |
| 5.149                      |                                           |  |  |  |
|                            | FIXED<br>INTER-SATELLITE 5.338A<br>MOBILE |  |  |  |

#### 24.75-29.9 GHz

| Allocation to services |                                                               |                                   |  |  |  |  |
|------------------------|---------------------------------------------------------------|-----------------------------------|--|--|--|--|
| Region 1               | Region 1 Region 2 Region 3                                    |                                   |  |  |  |  |
|                        |                                                               |                                   |  |  |  |  |
| 25.5-27                | EARTH EXPLORATION-S                                           | SATELLITE (space-to Earth) 5.536E |  |  |  |  |
|                        | FIXED                                                         |                                   |  |  |  |  |
|                        | INTER-SATELLITE 5.536                                         |                                   |  |  |  |  |
|                        | MOBILE                                                        |                                   |  |  |  |  |
|                        | SPACE RESEARCH (space-to-Earth) 5.536C                        |                                   |  |  |  |  |
|                        | Standard frequency and time signal-satellite (Earth-to-space) |                                   |  |  |  |  |
|                        | 5.536A                                                        |                                   |  |  |  |  |

## MOD COM5/264/85 (B6/268/91) (R3/292/93)

**5.536B** In Germany, Saudi Arabia, Austria, Belgium, Brazil, Bulgaria, China, Korea (Rep. of), Denmark, Egypt, United Arab Emirates, Spain, Estonia, Finland, France, Hungary, India, Iran (Islamic Republic of), Ireland, Israel, Italy, the Libyan Arab Jamahiriya, Jordan, Kenya, Kuwait, Lebanon, Liechtenstein, Lithuania, Moldova, Norway, Oman, Uganda, Pakistan, the Philippines, Poland, Portugal, the Syrian Arab Republic, Dem. People's Rep. of Korea, Slovakia, the Czech Rep., Romania, the United Kingdom, Singapore, Sweden, Switzerland, Tanzania, Turkey, Viet Nam and Zimbabwe, earth stations operating in the Earth exploration-satellite service in the band 25.5-27 GHz shall not claim protection from, or constrain the use and deployment of, stations of the fixed and mobile services. (WRC-07)

MOD COM5/284/1 (B8/293/5) (R4/335/21)

**5.537A** In Bhutan, Cameroon, Korea (Rep. of), the Russian Federation, India, Indonesia, Iran (Islamic Republic of), Japan, Kazakhstan, Lesotho, Malaysia, Maldives, Mongolia, Myanmar, Uzbekistan, Pakistan, the Philippines, Kyrgyzstan, the Dem. People's Rep. of Korea, Sri Lanka, Thailand and Viet Nam, the allocation to the fixed service in the band 27.9-28.2 GHz may also be used by high altitude platform stations (HAPS) within the territory of these countries. Such use of 300 MHz of the fixed-service allocation by HAPS in the above countries is further limited to operation in the HAPS-to-ground direction and shall not cause harmful interference to, nor claim protection from, other types of fixed-service systems or other co-primary services. Furthermore, the development of these other services shall not be constrained by HAPS. See Resolution **145 (Rev.WRC-07)**. (WRC-07)

MOD COM5/216/3 (B3/224/6)

**5.538** Additional allocation: the bands 27.500-27.501 GHz and 29.999-30.000 GHz are also allocated to the fixed-satellite service (space-to-Earth) on a primary basis for the beacon transmissions intended for up-link power control. Such space-to-Earth transmissions shall not exceed an equivalent isotropically radiated power (e.i.r.p.) of +10 dBW in the direction of adjacent satellites on the geostationary-satellite orbit. (WRC-07)

MOD COM5/264/86 (B6/268/92) (R3/292/94)

**5.542** Additional allocation: in Algeria, Saudi Arabia, Bahrain, Brunei Darussalam, Cameroon, China, Congo (Rep. of the), Egypt, the United Arab Emirates, Eritrea, Ethiopia, Guinea, India, Iran (Islamic Republic of), Iraq, Japan, Jordan, Kuwait, Lebanon, Malaysia, Mali, Morocco, Mauritania, Nepal, Pakistan, Philippines, Qatar, the Syrian Arab Republic, the Dem. People's Rep. of Korea, Somalia, Sudan, Sri Lanka and Chad, the band 29.5-31 GHz is also allocated to the fixed and mobile services on a secondary basis. The power limits specified in Nos. **21.3** and **21.5** shall apply. (WRC-07)

MOD COM5/372/3 (B15/396/6)

| Allocation to services |                                                               |              |  |  |
|------------------------|---------------------------------------------------------------|--------------|--|--|
| Region 1               | Region 2                                                      | Region       |  |  |
| <br>30-31              | FIXED-SATELLITE (Earth-to-spa                                 | acc) 5 228 A |  |  |
| 50-51                  | · ·                                                           | ,            |  |  |
|                        | MOBILE-SATELLITE (Earth-to-space)                             |              |  |  |
|                        | Standard frequency and time signal-satellite (space-to-Earth) |              |  |  |
|                        | 5.542                                                         | 5.542        |  |  |
| 31-31.3                | FIXED 5.338A 5.543A                                           |              |  |  |
|                        | MOBILE                                                        |              |  |  |
|                        | Standard frequency and time signal-satellite (space-to-Earth) |              |  |  |
|                        | Space research 5.544 5.545                                    |              |  |  |
|                        | 5.149                                                         |              |  |  |

#### 29.9-34.2 GHz

MOD COM5/284/2 (B8/293/6) (R4/335/22)

**5.543A** In Bhutan, Cameroon, Korea (Rep. of), the Russian Federation, India, Indonesia, Iran (Islamic Republic of), Japan, Kazakhstan, Lesotho, Malaysia, Maldives, Mongolia, Myammar, Uzbekistan, Pakistan, the Philippines, Kyrgyzstan, the Dem. People's Rep. of Korea, Sri Lanka, Thailand and Viet Nam, the allocation to the fixed service in the band 31-31.3 GHz may also be used by systems using high altitude platform stations (HAPS) in the ground-to-HAPS direction. The use of the band 31-31.3 GHz by systems using HAPS is limited to the territory of the countries listed above and shall not cause harmful interference to, nor claim protection from, other types of fixed-service systems, systems in the mobile service and systems operated under No. **5.545**. Furthermore, the development of these services shall not be constrained by HAPS. Systems using HAPS in the band 31-31.3 GHz, taking into account the protection criterion as given in Recommendation ITU-R RA.769. In order to ensure the protection of satellite passive services, the level of unwanted power density into a HAPS ground station antenna in the band 31.3-31.8 GHz shall be limited to ~106 dB(W/MHz) under relear-sky conditions, and may be increased up to ~100 dB(W/MHz) under rainy conditions to mitigate fading due to rain, provided the effective impact on the passive satellite does not exceed the impact under clear-sky conditions. See Resolution **145 (Rev.WRC-07)**. (WRC-07)

MOD COM5/264/87 (B6/268/93) (R3/292/95)

**5.545** Different category of service: in Armenia, Georgia, Mongolia, Kyrgyzstan, Tajikistan and Turkmenistan, the allocation of the band 31-31.3 GHz to the space research service is on a primary basis (see No. **5.33**). (WRC-07)

MOD COM5/264/88 (B6/268/94) (R3/292/96)

**5.546** Different category of service: in Saudi Arabia, Armenia, Azerbaijan, Belarus, Egypt, the United Arab Emirates, Spain, Estonia, the Russian Federation, Georgia, Hungary, Iran (Islamic Republic of), Israel, Jordan, Lebanon, Moldova, Mongolia, Uzbekistan, Poland, the Syrian Arab Republic, Kyrgyzstan, Romania, the United Kingdom, South Africa, Tajikistan, Turkmenistan and Turkey, the allocation of the band 31.5-31.8 GHz to the fixed and mobile, except aeronautical mobile, services is on a primary basis (see No. **5.33**). (WRC-07)

MOD COM6/382/9 (B20/414/9)

**5.547** The bands 31.8-33.4 GHz, 37-40 GHz, 40.5-43.5 GHz, 51.4-52.6 GHz, 55.78-59 GHz and 64-66 GHz are available for high-density applications in the fixed service (see Resolution **75** (**WRC-2000**)). Administrations should take this into account when considering regulatory provisions in relation to these bands. Because of the potential deployment of high-density applications in the fixed-satellite service in the bands 39.5-40 GHz and 40.5-42 GHz (see No. **5.516B**), administrations should further take into account potential constraints to high-density applications in the fixed service, as appropriate. (WRC-07)

**MOD** COM5/373/6 (B15/396/7)

#### 34.2-40 GHz

| Allocation to services                      |                          |  |  |  |  |
|---------------------------------------------|--------------------------|--|--|--|--|
| Region 1   Region 2   Region 3              |                          |  |  |  |  |
|                                             |                          |  |  |  |  |
| 36-37 EARTH EXPLORATION-SATELLITE (passive) |                          |  |  |  |  |
|                                             |                          |  |  |  |  |
|                                             | MOBILE                   |  |  |  |  |
|                                             | SPACE RESEARCH (passive) |  |  |  |  |
|                                             | 5.149 5.550A             |  |  |  |  |
|                                             |                          |  |  |  |  |

MOD COM5/264/89 (B6/268/95) (R3/292/97)

**5.550** *Different category of service:* in Armenia, Azerbaijan, Belarus, the Russian Federation, Georgia, Mongolia, Kyrgyzstan, Tajikistan and Turkmenistan, the allocation of the band 34.7-35.2 GHz to the space research service is on a primary basis (see No. **5.33**). (WRC-07)

ADD COM5/373/7 (B15/396/8)

5.550A For sharing of the band 36-37 GHz between the Earth exploration-satellite (passive) service and the fixed and mobile services, Resolution 752 (WRC-07) shall apply. (WRC-07)

MOD COM6/341/14 (B14/365/14) (R7/411/48)

**5.551H** The equivalent power flux-density (epfd) produced in the band 42.5-43.5 GHz by all space stations in any non-geostationary-satellite system in the fixed-satellite service (space-to-Earth), or in the broadcasting-satellite service operating in the 42-42.5 GHz band, shall not exceed the following values at the site of any radio astronomy station for more than 2% of the time:

 $-230 \text{ dB}(\text{W/m}^2)$  in 1 GHz and  $-246 \text{ dB}(\text{W/m}^2)$  in any 500 kHz of the 42.5-43.5 GHz band at the site of any radio astronomy station registered as a single-dish telescope; and

 $-209 \text{ dB}(\text{W/m}^2)$  in any 500 kHz of the 42.5-43.5 GHz band at the site of any radio astronomy station registered as a very long baseline interferometry station.

These epfd values shall be evaluated using the methodology given in Recommendation ITU-R S.1586-1 and the reference antenna pattern and the maximum gain of an antenna in the radio astronomy service given in Recommendation ITU-R RA.1631 and shall apply over the whole sky and for elevation angles higher than the minimum operating angle  $\theta_{min}$  of the radiotelescope (for which a default value of 5° should be adopted in the absence of notified information).

These values shall apply at any radio astronomy station that either:

- was in operation prior to 5 July 2003 and has been notified to the Bureau before 4 January 2004; or
- was notified before the date of receipt of the complete Appendix 4 information for coordination or notification, as appropriate, for the space station to which the limits apply.

Other radio astronomy stations notified after these dates may seek an agreement with administrations that have authorized the space stations. In Region 2, Resolution **743** (WRC-03) shall apply. The limits in this footnote may be exceeded at the site of a radio astronomy station of any country whose administration so agreed. (WRC-07)

## (MOD) COM5/198/14 COM5/228/14

**5.5511** The power flux-density in the band 42.5-43.5 GHz produced by any geostationary space station in the fixed-satellite service (space-to-Earth), or the broadcasting-satellite service operating in the 42-42.5 GHz band, shall not exceed the following values at the site of any radio astronomy station:

 $-137 \text{ dB}(\text{W/m}^2)$  in 1 GHz and  $-153 \text{ dB}(\text{W/m}^2)$  in any 500 kHz of the 42.5-43.5 GHz band at the site of any radio astronomy station registered as a single-dish telescope; and

 $-116 \text{ dB}(\text{W/m}^2)$  in any 500 kHz of the 42.5-43.5 GHz band at the site of any radio astronomy station registered as a very long baseline interferometry station.

These values shall apply at the site of any radio astronomy station that either:

- was in operation prior to 5 July 2003 and has been notified to the Bureau before 4 January 2004; or
- was notified before the date of receipt of the complete Appendix 4 information for coordination or notification, as appropriate, for the space station to which the limits apply.

Other radio astronomy stations notified after these dates may seek an agreement with administrations that have authorized the space stations. In Region 2, Resolution **743** (WRC-03) shall apply. The limits in this footnote may be exceeded at the site of a radio astronomy station of any country whose administration so agreed. (WRC-03)

MOD COM5/284/3 (B8/293/7) (R4/335/23)

**5.552A** The allocation to the fixed service in the bands 47.2-47.5 GHz and 47.9-48.2 GHz is designated for use by high altitude platform stations. The use of the bands 47.2-47.5 GHz and 47.9-48.2 GHz is subject to the provisions of Resolution **122 (Rev.WRC-07)**. (WRC-07)

# MOD COM5/372/4 (B15/396/9)

47.5-51.4 GHz

|                                                                                              | Allocation to services                                        |                                |
|----------------------------------------------------------------------------------------------|---------------------------------------------------------------|--------------------------------|
| Region 1                                                                                     | Region 2                                                      | Region 3                       |
| 47.5-47.9                                                                                    | 47.5-47.9                                                     |                                |
| FIXED                                                                                        | FIXED                                                         |                                |
| FIXED-SATELLITE<br>(Earth-to-space) 5.552<br>(space-to-Earth) 5.516B 5.554A                  | FIXED-SATELLITE (Earth-to-space<br>MOBILE                     | e) 5.552                       |
| MOBILE                                                                                       |                                                               |                                |
| 47.9-48.2                                                                                    | FIXED<br>FIXED-SATELLITE (Earth-to-space)<br>MOBILE<br>5.552A | 5.552                          |
| 48.2-48.54                                                                                   | 48.2-50.2                                                     |                                |
| FIXED                                                                                        | FIXED                                                         |                                |
| FIXED-SATELLITE<br>(Earth-to-space) 5.552<br>(space-to-Earth) 5.516B<br>5.554A 5.555B        |                                                               | -to-space) 5.516B 5.338A 5.552 |
| MOBILE                                                                                       |                                                               |                                |
| 48.54-49.44                                                                                  | _                                                             |                                |
| FIXED                                                                                        |                                                               |                                |
| FIXED-SATELLITE<br>(Earth-to-space) 5.552                                                    |                                                               |                                |
| MOBILE                                                                                       |                                                               |                                |
| 5.149 5.340 5.555                                                                            |                                                               |                                |
| 49.44-50.2                                                                                   |                                                               |                                |
| FIXED                                                                                        |                                                               |                                |
| FIXED-SATELLITE<br>(Earth-to-space) 5.338A 5.552<br>(space-to-Earth) 5.516B<br>5.554A 5.555B |                                                               |                                |
| MOBILE                                                                                       | 5.149 5.340 5.555                                             |                                |
| 50.2-50.4                                                                                    | EARTH EXPLORATION-SATELLIT                                    | Έ (passive)                    |
|                                                                                              | SPACE RESEARCH (passive)                                      |                                |
|                                                                                              | 5.340                                                         |                                |
| 50.4-51.4                                                                                    | FIXED                                                         |                                |
|                                                                                              | FIXED-SATELLITE (Earth-to-space)<br>MOBILE                    | 5.338A                         |
|                                                                                              | Mobile-satellite (Earth-to-space)                             |                                |

## MOD COM5/372/5 (B15/396/10)

51.4-55.78 GHz

| Allocation to services         |                   |  |  |  |  |
|--------------------------------|-------------------|--|--|--|--|
| Region 1   Region 2   Region 3 |                   |  |  |  |  |
|                                | <u> </u>          |  |  |  |  |
| 51.4-52.6                      | 52.6 FIXED 5.338A |  |  |  |  |
|                                | MOBILE            |  |  |  |  |
| 5.547 5.556                    |                   |  |  |  |  |

| MOD | COM6/341/15 | (B14/365/15) | (R7/411/49) |
|-----|-------------|--------------|-------------|
|     |             |              |             |

66-81 GHz

| Allocation to services |                                  |          |  |  |
|------------------------|----------------------------------|----------|--|--|
| Region 1               | Region 2                         | Region 3 |  |  |
| <br>74-76              | FIXED                            |          |  |  |
|                        | FIXED-SATELLITE (space-to-Earth) |          |  |  |
|                        | MOBILE                           |          |  |  |
|                        | BROADCASTING                     |          |  |  |
|                        | BROADCASTING-SATELLITE           |          |  |  |
|                        | Space research (space-to-Earth)  |          |  |  |
|                        | 5.561                            |          |  |  |
|                        |                                  |          |  |  |

SUP COM6/341/16 (B14/365/16) (R7/411/50)

5.559A

(MOD) COM5/198/16 COM5/228/16

#### 151.5-158.5 GHz

| Allocation to services          |                                       |  |  |  |  |  |  |
|---------------------------------|---------------------------------------|--|--|--|--|--|--|
| Region 1 Region 2 Region 3      |                                       |  |  |  |  |  |  |
| 155.5-158.5                     | EARTH EXPLORATION-SATELLITE (passive) |  |  |  |  |  |  |
|                                 | FIXED                                 |  |  |  |  |  |  |
|                                 | MOBILE                                |  |  |  |  |  |  |
|                                 | RADIO ASTRONOMY                       |  |  |  |  |  |  |
| SPACE RESEARCH (passive) 5.562B |                                       |  |  |  |  |  |  |
|                                 | 5.149 5.562F 5.562G                   |  |  |  |  |  |  |

## **Procedure for effecting coordination with or obtaining agreement of other administrations**<sup>1, 2, 3, 4, 5, 6, 7, 8</sup> (WRC-07)

## Section I – Advance publication of information on satellite networks or satellite systems

MOD COM5/308/1 (B10/326/1) (R6/410/8)

<sup>10</sup> **9.2B.1** If the payments are not received in accordance with the provisions of Council Decision 482, as amended, on the implementation of cost recovery for satellite network filings, the Bureau shall cancel the publication, after informing the administration concerned. The Bureau shall inform all administrations of such action, and that the network specified in the publication in question no longer has to be taken into consideration by the Bureau and other administrations. The Bureau shall send a reminder to the notifying administration not later than two months prior to the deadline for the payment in accordance with the above-mentioned Council Decision 482 unless the payment has already been received. (WRC-07)

## **Section II** – **Procedure for effecting coordination**<sup>12, 13</sup>

## Sub-Section IIA - Requirement and request for coordination

MOD COM5/216/5 (B3/224/8) (R2/266/1)

**9.14** *i)* for a transmitting space station of a satellite network for which the requirement to coordinate is included in a footnote to the Table of Frequency Allocations referring to this provision or to No. **9.11A** in respect of receiving stations of terrestrial services where the threshold value is exceeded; (WRC-07)

MOD COM5/308/2 (B10/326/2) (R6/410/9)

<sup>&</sup>lt;sup>22</sup> 9.38.1 If the payments are not received in accordance with the provisions of Council Decision 482, as amended, on the implementation of cost recovery for satellite network filings, the Bureau shall cancel the publication, after informing the administration concerned. The Bureau shall inform all administrations of such action and that the network specified in the publication in question no longer has to be taken into consideration by the Bureau and other administrations. The Bureau shall send a reminder to the notifying administration not later than two months prior to the deadline for the payment in accordance with the above-mentioned Council Decision 482 unless the payment has already been received. (WRC-07)

MOD COM5/287/5 (B8/293/8) (R4/335/24)

**9.41** Following receipt of the BR IFIC referring to requests for coordination under Nos. **9.7** to **9.7B**, an administration believing that it should have been included in the request or the initiating administration believing that an administration identified under No. **9.36** in accordance with the provisions of No. **9.7** (GSO/GSO) (items 1) to 8) of the frequency band column), No. **9.7A** (GSO earth station/non-GSO system) or No. **9.7B** (non-GSO system/GSO earth station) of Table 5-1 of Appendix **5** should not have been included in the request, shall, within four months of the date of publication of the relevant BR IFIC, inform the initiating administration or the identified administration, as appropriate, and the Bureau, giving its technical reasons for doing so, and shall request that its name be included or that the name of the identified administration be excluded, as appropriate. (WRC-07)

# Notification and recording of frequency assignments <sup>1, 2, 3, 4, 5, 6, 6A</sup> (WRC-07)

| ADD COM5/308/4 (B1 | 0/326/4) (R6/410/11) |
|--------------------|----------------------|
|--------------------|----------------------|

<sup>6A</sup> **A.11.6** If the payments are not received in accordance with the provisions of Council Decision 482, as amended, on the implementation of cost recovery for satellite network filings, the Bureau shall cancel the publication specified in Nos. **11.28** and **11.43** and the corresponding entries in the Master Register under Nos. **11.36**, **11.37**, **11.38**, **11.39**, **11.41**, **11.43B** or **11.43C**, as appropriate, after informing the administration concerned. The Bureau shall inform all administrations of such action and that the entries specified in the publication in question no longer have to be taken into consideration by the Bureau and other administrations and that any resubmitted notice shall be considered to be a new notice. The Bureau shall send a reminder to the notifying administration not later than two months prior to the deadline for the payment in accordance with the above-mentioned Council Decision 482 unless the payment has already been received. See also Resolution **905 (WRC-07)**. (WRC-07)

#### Section I – Notification

 SUP
 COM5/344/1
 (B14/365/17)
 (R7/411/51)

 11.3A

MOD COM5/379/1 (B16/401/1)

**11.9** Similar notification shall be made for a frequency assignment to a receiving earth station or space station, or to a receiving high altitude platform station in the fixed service using the bands mentioned in Nos. **5.543A** and **5.552A** or to a land station for reception from mobile stations, when: (WRC-07)

MOD COM5/307/1 (B11/329/7) (R6/410/12)

**11.15** When notifying a frequency assignment, the administration<sup>7</sup> shall provide the relevant characteristics listed in Appendix **4**. (WRC-07)

MOD COM5/284/4 (B8/293/9) (R4/335/25)

**11.26** Notices relating to assignments for high altitude platform stations in the fixed service in the bands identified in provisions **5.537A**, **5.543A** and **5.552A** shall reach the Bureau not earlier than five years before the assignments are brought into use. (WRC-07)

### Section II – Examination of notices and recording of frequency assignments in the Master Register

MOD COM5/379/2 (B16/401/2)

**11.43A** A notice of a change in the characteristics of an assignment already recorded, as specified in Appendix **4**, shall be examined by the Bureau under Nos. **11.31** to **11.34**, as appropriate. Any change to the characteristics of an assignment that has been recorded and confirmed as having been brought into use shall be brought into use within five years from the date of the notification of the modification. Any change to the characteristics of an assignment that has been recorded but not yet brought into use shall be brought into use within the period provided for in No. **11.44**. (WRC-07)

MOD COM5/379/3 (B16/401/3)

**11.46** In applying the provisions of this Article, any resubmitted notice which is received by the Bureau more than six months after the date on which the original notice was returned by the Bureau shall be considered to be a new notification with a new date of receipt. For frequency assignments to a space station, should the new date of receipt of such a notice not comply with the period specified in No. **11.44.1** or No. **11.43A**, as appropriate, the notice shall be returned to the notifying administration in the case of No. **11.44.1**, and the notice shall be examined as a new notice of a change in the characteristics of an assignment already recorded with a new date of receipt in the case of No. **11.43A**. (WRC-07)

MOD COM5/216/7 (B3/224/10) (R2/266/2)

**11.47** All frequency assignments notified in advance of their being brought into use shall be entered provisionally in the Master Register. Any frequency assignment to a space station provisionally recorded under this provision shall be brought into use no later than the end of the period provided under No. **11.44**. Any other frequency assignment provisionally recorded under this provision shall be brought into use no later than the end of the period granted under No. **11.45**, as the case may be. Unless the Bureau has been informed by the notifying administration of the bringing into use of the assignment, it shall, no later than fifteen days before either the notified date of bringing into use, in the case of an earth station, or the end of the requesting confirmation that the assignment has been brought into use within that regulatory period. If the Bureau does not receive that confirmation within thirty days following the notified date of No. **11.45**, as the case of an earth station, or the period provided under No. **11.44** or No. **11.45**, as the case of an earth station. (wRC-07)

## Interferences

## Section I – Interference from Radio Stations

MOD COM4/211/10 (B3/224/11) (R2/266/3)

**15.8** § 4 Special consideration shall be given to avoiding interference on distress and safety frequencies, those related to distress and safety identified in Article **31** and those related to safety and regularity of flight identified in Appendix **27**. (WRC-07)

### Section VI – Procedure in a case of harmful interference

MOD COM4/211/11 (B3/224/12) (R2/266/4)

**15.28** § 20 Recognizing that transmissions on distress and safety frequencies and frequencies used for the safety and regularity of flight (see Article **31** and Appendix **27**) require absolute international protection and that the elimination of harmful interference to such transmissions is imperative, administrations undertake to act immediately when their attention is drawn to any such harmful interference. (WRC-07)

## **International monitoring**

**MOD** COM6/341/17 (B14/365/18) (R7/411/52)

**16.2** The international monitoring system comprises only those monitoring stations which have been so nominated by administrations in the information sent to the Secretary-General in accordance with Resolution ITU-R 23-1 and Recommendation ITU-R SM.1139. These stations may be operated by an administration or, in accordance with an authorization granted by the appropriate administration, by a public or private enterprise, by a common monitoring service established by two or more countries, or by an international organization. (WRC-07)

## **Identification of stations**

#### Section II - Allocation of international series and assignment of call signs

MOD COM4/332/181 (B14/365/19) (R7/411/53)

**19.30** 2) As the need arises, ship stations and ship earth stations to which the provisions of Chapter **IX** apply, and coast stations, coast earth stations, or other non-shipborne stations capable of communicating with such ship stations, shall have assigned to them maritime mobile service identities in accordance with Section VI of this Article. (WRC-07)

MOD COM4/332/89 (B13/347/35) (R7/411/54)

MOD COM4/332/90 (B13/347/36) (R7/411/55)

**19.38** § 19 1) Each administration shall choose the call signs from the international series allocated or supplied to it; and shall notify this information to the Secretary-General together with the information which is to appear in Lists I, IV and V. These notifications do not include call signs assigned to amateur and experimental stations. (WRC-07)

#### Section III – Formation of call signs

MOD COM4/211/12 (B3/224/13) (R2/266/5)

- **19.55** § 24
  - two characters and two letters, or
  - two characters, two letters and one digit (other than the digits 0 or 1), or
  - two characters (provided that the second is a letter) followed by four digits (other than the digits 0 or 1 in cases where they immediately follow a letter), or
  - two characters and one letter followed by four digits (other than the digits 0 or 1 in cases where they immediately follow a letter). (WRC-07)

<sup>&</sup>lt;sup>2</sup> **19.36.1** In no circumstances may an administration claim more MIDs than the total number of its ship stations notified to ITU divided by 1000, plus one. Administrations shall make every attempt to reuse the Maritime Mobile Service Identities (MMSI) assigned from earlier MID resources, which become redundant after ships leave their national ship registry. Such numbers should be considered for reassignment after being absent from at least two successive editions of List V of the ITU service publications. Administrations seeking additional MID resources must meet the criteria of having notified all previous assignments, in accordance with No. **20.16**. This criteria applies only to MMSIs in the basic category and to all MIDs assigned to the administration. (WRC-07)

| SUP   | COM4/211/13 | (B3/224/14) | (R2/266/6) |
|-------|-------------|-------------|------------|
| 19.56 |             |             |            |
| ADD   | COM4/211/14 | (B3/224/15) | (R2/266/7) |

**19.68.1** In the case of half series (i.e. when the first two characters are allocated to more than one Member State), the first three characters are required for nationality identification. In such cases, the call sign shall consist of three characters followed by a single digit and a group of not more than three characters, the last of which shall be a letter. (WRC-07)

### Section IV - Identification of stations using radiotelephony

- MOD COM4/332/91 (B13/347/37) (R7/411/56)
- **19.73** § 33 1) *Coast stations* 
  - a call sign (see No. **19.52**); or
  - the geographical name of the place as it appears in the List of Coast Stations and Special Service Stations, followed preferably by the word RADIO or by any other appropriate indication. (WRC-07)
- MOD COM4/211/15 (B3/224/16) (R2/266/8)
- **19.76** 4) Emergency position-indicating radiobeacon stations

When speech transmission is used:

 the name and/or the call sign of the parent ship to which the radiobeacon belongs. (WRC-07)

### Section V – Selective call numbers in the maritime mobile service

MOD COM4/332/92 (B13/347/38) (R7/411/57)

**19.83** § 36 When stations of the maritime mobile service use selective calling devices in accordance with Recommendations ITU-R M.476-5 and ITU-R M.625-3, their call numbers shall be assigned by the responsible administrations in accordance with the provisions below. (WRC-07)

MOD COM4/332/93 (B13/347/39) (R7/411/58)

**19.92** § 38 1) In cases where selective call numbers for ship stations and identification numbers for coast stations are required for use in the maritime mobile service, the selective call numbers and identification numbers shall be supplied by the Secretary-General on request. Upon notification by an administration of the introduction of selective calling for use in the maritime mobile service: (WRC-07)

MOD COM4/332/94 (B13/347/40) (R7/411/59)

**19.96A** 3) Five-digit ship station selective call numbers shall be assigned for narrow-band direct printing (NBDP) equipment (as described in Recommendation ITU-R M.476-5). (WRC-07)

MOD COM4/332/182 (B14/365/20) (R7/411/60)

### Section VI - Maritime mobile service identities (WRC-07)

MOD COM4/332/183 (B14/365/21) (R7/411/61)

**19.99** § 39 When a station<sup>5</sup> operating in the maritime mobile service or the maritime mobile-satellite service is required to use maritime mobile service identities, the responsible administration shall assign the identity to the station in accordance with the provisions described in Annexes 1 to 5 of Recommendation ITU-R M.585-4. In accordance with No. **20.16**, administrations shall notify the Radiocommunication Bureau immediately when assigning maritime mobile service identities. (WRC-07)

MOD COM4/332/184 (B14/365/22) (R7/411/62)

**19.100** § 40 1) Maritime mobile service identities are formed of a series of nine digits which are transmitted over the radio path in order to uniquely identify ship stations, ship earth stations, coast stations, coast earth stations, and other non-shipborne stations operating in the maritime mobile service or the maritime mobile-satellite service, and group calls. (WRC-07)

MOD COM4/332/185 (B14/365/23) (R7/411/63)

**19.102** 3) The types of maritime mobile service identities shall be as described in Annexes 1 to 5 of Recommendation ITU-R M.585-4. (WRC-07)

SUP COM4/332/186 (B14/365/24) (R7/411/64)

19.103 to 19.107

MOD COM4/332/187 (B14/365/25) (R7/411/65)

**19.108A** § 41 The maritime identification digits  $M_1I_2D_3$  are an integral part of the maritime mobile service identity and denote the geographical area of the administration responsible for the station so identified. (WRC-07)

MOD COM4/332/188 (B14/365/26) (R7/411/66)

**19.110** C - Maritime mobile service identities (WRC-07)

MOD COM4/332/189 (B14/365/27) (R7/411/67)

**19.111** § 43 1) Administrations shall follow Annexes 1 to 5 of Recommendation ITU-R M.585-4 concerning the assignment and use of maritime mobile service identities. (WRC-07)

MOD COM4/332/190 (B14/365/28) (R7/411/68)

**19.112** 2) Administrations should: (WRC-07)

MOD COM4/332/191 (B14/365/29) (R7/411/69)

- **19.113** *a)* make optimum use of the possibilities of forming identities from the single MID allocated to them; (WRC-07)
- MOD COM4/332/192 (B14/365/30) (R7/411/70)
- **19.114** b) take particular care in assigning ship station identities with six significant digits (i.e. having three-trailing-zero identities), which should be assigned only to ship stations which can reasonably be expected to require such an identity for automatic access on a worldwide basis to public switched networks, in particular for mobile-satellite systems accepted for use in the GMDSS on or before 1 February 2002, as long as those systems maintain the MMSI as part of their numbering scheme. (WRC-07)

SUP COM4/332/193 (B14/365/31) (R7/411/71)

19.115 to 19.126

## Service publications and online information systems (WRC-07)

## Section I – Titles and contents of service publications (WRC-07)

MOD COM4/296/9 (B9/305/11) (R4/335/26)

**20.1** § 1 The following publications shall be issued by the Secretary-General. As circumstances warrant and in response to individual requests by administrations, the published information shall also be available in various formats and by appropriate means. (WRC-07)

| MOD         | COM4/296/10 (B9/305/12) (R4/335/27)                                                               |
|-------------|---------------------------------------------------------------------------------------------------|
| 20.5        | b) the frequencies prescribed by these Regulations for common use by certain services; $(WRC-07)$ |
| MOD         | COM4/296/11 (B9/305/13) (R4/335/28)                                                               |
| 20.7        | § 3 List IV – List of Coast Stations and Special Service Stations. (WRC-07)                       |
| MOD         | COM4/296/12 (B9/305/14) (R4/335/29)                                                               |
| 20.8        | § 4 List V – List of Ship Stations and Maritime Mobile Service Identity<br>Assignments. (WRC-07)  |
| SUP         | COM4/296/13 (B9/305/15) (R4/335/30)                                                               |
| 20.9 and 20 | ).10                                                                                              |
| ADD         | COM4/296/14 (B9/305/16) (R4/335/31)                                                               |

### Section II – Online information systems (WRC-07)

ADD COM4/296/15 (B9/305/17) (R4/335/32)

**20.14A** § 10A The following online information system(s) are made available by the Radiocommunication Bureau:

the ITU Maritime mobile Access and Retrieval System (MARS). (WRC-07)

MOD COM4/296/16 (B9/305/18) (R4/335/33)

### Section III – Preparation and amendment of service publications and online information systems (WRC-07)

MOD COM4/296/17 (B9/305/19) (R4/335/34)

**20.15** § 11 The form, the content and the periodicity of each publication shall be decided by the Radiocommunication Bureau in consultation with administrations and the international organizations concerned. Similar consultation shall be made with regard to the maritime online information systems. (WRC-07)

MOD COM4/296/18 (B9/305/20) (R4/335/35)

**20.16** § 12 1) Administrations shall take all appropriate measures to notify the Radiocommunication Bureau immediately of any changes in the operational information contained in Lists IV and V, in view of the importance of this information, particularly with regard to safety. In the case of the data published in List V, which is also made available online through MARS, administrations shall communicate those changes at least once a month. In the case of other publications, administrations shall communicate the changes in the information contained in them as soon as possible. (WRC-07)

ADD COM4/296/19 (B9/305/21) (R4/335/36)

**20.16A** 2) The names of the administrations which have failed to notify the Radiocommunication Bureau of the changes in the operational information contained in Lists IV and V shall be published in these Lists.

**20.16B** 3) The Radiocommunication Bureau will periodically request administrations to reconfirm the information published in Lists IV and V. If no information has been received by the Radiocommunication Bureau for two consecutive editions of Lists IV and V, unvalidated information shall be deleted. The Radiocommunication Bureau shall however inform the administration concerned before taking such action. (WRC-07)

# Terrestrial and space services sharing frequency bands above 1 GHz

## Section II - Power limits for terrestrial stations

MOD COM5/307/2 (B11/329/8) (R6/410/13)

| Frequency band                                                                                                                                                                                                                                                                                                                                                                                                                                                                                                                                                                                                                                                                                                                                                                           | Service                                                                                                                             | Limit as specified in Nos.                |
|------------------------------------------------------------------------------------------------------------------------------------------------------------------------------------------------------------------------------------------------------------------------------------------------------------------------------------------------------------------------------------------------------------------------------------------------------------------------------------------------------------------------------------------------------------------------------------------------------------------------------------------------------------------------------------------------------------------------------------------------------------------------------------------|-------------------------------------------------------------------------------------------------------------------------------------|-------------------------------------------|
| $\begin{array}{c} 1427\text{-}1429\ \text{MHz}\\ 1610\text{-}1645.5\ \text{MHz}\ (\text{No.} 5.359)\\ 1646.5\text{-}1660\ \text{MHz}\ (\text{No.} 5.359)\\ 1980\text{-}2010\ \text{MHz}\\ 2010\text{-}2025\ \text{MHz}\ (\text{Region 2})\\ 2025\text{-}2110\ \text{MHz}\\ 2200\text{-}2290\ \text{MHz}\\ 2200\text{-}2290\ \text{MHz}\\ 2655\text{-}2670\ \text{MHz}^5\ (\text{Regions 2 and 3})\\ 2670\text{-}2690\ \text{MHz}\\ 5670\text{-}5725\ \text{MHz}\ (\text{Nos.}5.453\ \text{and}5.455)\\ 5725\text{-}5755\ \text{MHz}^5\ (\text{Region 1 countries listed in}\\ \text{Nos.}5.451, 5.453\ \text{and}5.455)\\ 5755\text{-}5850\ \text{MHz}^5\ (\text{Region 1 countries listed in}\\ \text{Nos.}5.451, 5.453\ \text{and}5.456)\\ 5850\text{-}7075\ \text{MHz}\\ \end{array}$ | Fixed-satellite<br>Meteorological-satellite<br>Space research<br>Space operation<br>Earth exploration-satellite<br>Mobile-satellite | 21.2, 21.3,<br>21.4 and 21.5              |
| 7 145-7 235 MHz*<br>7 900-8 400 MHz<br>10.7-11.7 GHz <sup>5</sup> (Region 1)                                                                                                                                                                                                                                                                                                                                                                                                                                                                                                                                                                                                                                                                                                             | Fixed-satellite                                                                                                                     | <b>21.2</b> , <b>21.3</b> and <b>21.5</b> |
| 12.5-12.75 GHz <sup>5</sup> (Nos. <b>5.494</b> and <b>5.496</b> )<br>12.7-12.75 GHz <sup>5</sup> (Region 2)<br>12.75-13.25 GHz<br>13.75-14 GHz (Nos. <b>5.499</b> and <b>5.500</b> )<br>14.0-14.25 GHz (Nos. <b>5.505</b> )<br>14.25-14.3 GHz (Nos. <b>5.505</b> and <b>5.508</b> )<br>14.3-14.4 GHz <sup>5</sup> (Regions 1 and 3)<br>14.4-14.5 GHz<br>14.5-14.8 GHz                                                                                                                                                                                                                                                                                                                                                                                                                    |                                                                                                                                     |                                           |
| 17.7-18.4 GHz<br>18.6-18.8 GHz<br>19.3-19.7 GHz<br>22.55-23.55 GHz<br>24.45-24.75 GHz (Regions 1 and 3)<br>24.75-25.25 GHz (Region 3)<br>25.25-29.5 GHz                                                                                                                                                                                                                                                                                                                                                                                                                                                                                                                                                                                                                                  | Fixed-satellite<br>Earth exploration-satellite<br>Space research<br>Inter-satellite                                                 | 21.2, 21.3, 21.5<br>and 21.5A             |

TABLE **21-2** (Rev.WRC-07)

MOD

<sup>\*</sup> For this frequency band only the limits of Nos. 21.3 and 21.5 apply.

<sup>&</sup>lt;sup>5</sup> 21.6.1 The equality of right to operate when a band of frequencies is allocated in different Regions to different services of the same category is established in No. 4.8. Therefore any limits concerning inter-Regional interference which may appear in ITU-R Recommendations should, as far as practicable, be observed by administrations.

# Section V – Limits of power flux-density from space stations

MOD COM4/392/15 (B19/413/21)

| Frequency band                           | Limit in dB(W/m <sup>2</sup> ) for<br>Service* of arrival (ð) above the horiz |                    |                                  |                    | Reference   |
|------------------------------------------|-------------------------------------------------------------------------------|--------------------|----------------------------------|--------------------|-------------|
|                                          |                                                                               | 0°-5°              | 5°-25°                           | 25°-90°            | - bandwidth |
|                                          |                                                                               | •                  |                                  |                    |             |
| 2 500-2 690 MHz                          | Fixed-satellite                                                               | -136 <sup>9A</sup> | $-136 + 11/20(\delta - 5)^{-9A}$ | -125 <sup>9A</sup> | 1 MHz       |
| 2 520-2 670 MHz                          | Broadcasting-satellite                                                        |                    |                                  |                    |             |
| 2 500-2 516.5 MHz<br>(No. <b>5.404</b> ) | Radiodetermination-satellite                                                  |                    |                                  |                    |             |
| 2 500-2 520 MHz                          | Mobile-satellite                                                              |                    |                                  |                    |             |
| 2 520-2 535 MHz<br>(No. <b>5.403</b> )   | Mobile-satellite (except aeronautical mobile-satellite)                       |                    |                                  |                    |             |

### TABLE 21-4 (Rev.WRC-07)

# ADD

<sup>9A</sup> **21.16.3A** Resolution **903 (WRC-07)** shall apply. (WRC-07)

MOD COM5/344/2 (B14/365/32) (R7/411/72)

| TABLE | 21-4 | (continued | ) ( | Rev.WRC-07) |
|-------|------|------------|-----|-------------|
|-------|------|------------|-----|-------------|

| Frequency band                                                                             | Service*                                                                                                                                         | Limit in $dB(W/m^2)$ for angles of arrival ( $\delta$ ) above the horizontal plane |                                                        |                                                                         |                                                     |             |
|--------------------------------------------------------------------------------------------|--------------------------------------------------------------------------------------------------------------------------------------------------|------------------------------------------------------------------------------------|--------------------------------------------------------|-------------------------------------------------------------------------|-----------------------------------------------------|-------------|
|                                                                                            |                                                                                                                                                  | 0°-5°                                                                              | 55                                                     | P-25°                                                                   | 25°-90°                                             | - bandwidth |
| <br>17.7-19.3 GHz <sup>7,8</sup>                                                           | Fixed-satellite<br>(space-to-Earth)<br>Meteorological-satellite<br>(space-to-Earth)                                                              | or                                                                                 |                                                        | $5(\delta - 5)^{13, 13A}$<br>or<br>$\cdot ((10 + X)/20)$<br>$- 5)^{12}$ | -105 <sup>13, 13A</sup><br>or<br>-105 <sup>12</sup> | 1 MHz       |
| 17.7-19.3 GHz <sup>7,8</sup>                                                               | Fixed-satellite<br>(space-to-Earth)                                                                                                              | <b>0°-3°</b><br>-120 <sup>13B</sup>                                                | <b>3°-12°</b><br>-120 +<br>(8/9)(δ - 3) <sup>13B</sup> | 12°-25°<br>-112 +<br>(7/13)(δ - 12) <sup>13B</sup>                      | -105 <sup>13B</sup>                                 | 1 MHz       |
| 19.3-19.7 GHz                                                                              | Fixed-satellite<br>(space-to-Earth)                                                                                                              | <b>0°-3°</b>                                                                       | <b>3°-12°</b><br>-120 +                                |                                                                         | -105 <sup>13B</sup>                                 | 1 MHz       |
| 19.3-19.7 GHz<br>22.55-23.55 GHz<br>24.45-24.75 GHz<br>25.25-27.5 GHz<br>27.500-27.501 GHz | Fixed-satellite<br>(space-to-Earth)<br>Earth exploration-<br>satellite (space-to-Earth)<br>Inter-satellite<br>Space research<br>(space-to-Earth) | <b>0°-5°</b><br>-115 <sup>13A</sup>                                                | 5°-25°<br>-115 + 0.5(δ - 5) <sup>13A</sup>             |                                                                         | -105 <sup>13A</sup>                                 | 1 MHz       |

ADD COM5/344/3 (B14/365/33) (R7/411/73)

<sup>13A</sup> **21.16.6B** These limits also apply to fixed-satellite service space stations using highly-inclined orbits having an apogee altitude greater than 18 000 km and an orbital inclination between 35° and 145° in the band 17.7-19.7 GHz to which Resolution **147 (WRC-07)** applies. (WRC-07)

ADD COM5/344/4 (B14/365/34) (R7/411/74)

<sup>&</sup>lt;sup>13B</sup> **21.16.6C** These limits apply to all space stations in the fixed-satellite service that use highly-inclined orbits having an apogee altitude greater than 18 000 km and an orbital inclination between 35° and 145° in the band 17.7-19.7 GHz that are not covered by Resolution **147** (WRC-07), and for which complete coordination or notification information, as appropriate, was received by the Radiocommunication Bureau after 16 November 2007. (WRC-07)

# Space services<sup>1</sup>

### Section II - Control of interference to geostationary-satellite systems

MOD COM5/379/4 (B16/401/4)

**22.2** § 2 1) Non-geostationary-satellite systems shall not cause unacceptable interference to and, unless otherwise specified in these Regulations, shall not claim protection from geostationary-satellite networks in the fixed-satellite service and the broadcasting-satellite service operating in accordance with these Regulations. No. **5.43A** does not apply in this case. (WRC-07)

MOD COM6/341/18 (B14/365/35) (R7/411/75)

TABLE 22-1D (Rev.WRC-07)

Limits to the epfd↓ radiated by non-geostationary-satellite systems in the fixed-satellite service in certain frequency bands into 30 cm, 45 cm, 60 cm, 90 cm, 120 cm, 180 cm, 240 cm and 300 cm broadcasting-satellite service antennas<sup>6, 9, 10, 11</sup>

| Frequency<br>band<br>(GHz)                                                                           | $\begin{array}{c} epfd_{\downarrow}\\ (dB(W/m^2))\end{array}$              | Percentage of time during<br>which epfd↓ may not<br>be exceeded    | Reference<br>bandwidth<br>(kHz) | <b>Reference antenna</b><br>diameter and reference<br>radiation pattern <sup>12</sup> |
|------------------------------------------------------------------------------------------------------|----------------------------------------------------------------------------|--------------------------------------------------------------------|---------------------------------|---------------------------------------------------------------------------------------|
| 11.7-12.5<br>in Region 1;<br>11.7-12.2 and<br>12.5-12.75<br>in Region 3;<br>12.2-12.7<br>in Region 2 | -165.841<br>-165.541<br>-164.041<br>-158.6<br>-158.6<br>-158.33<br>-158.33 | 0<br>25<br>96<br>98.857<br>99.429<br>99.429<br>100                 | 40                              | 30 cm<br>Recommendation<br>ITU-R BO.1443-2,<br>Annex 1                                |
|                                                                                                      | -175.441<br>-172.441<br>-169.441<br>-164<br>-160.75<br>-160<br>-160        | 0<br>66<br>97.75<br>99.357<br>99.809<br>99.986<br>100              | 40                              | 45 cm<br>Recommendation<br>ITU-R BO.1443-2,<br>Annex 1                                |
|                                                                                                      | -176.441<br>-173.191<br>-167.75<br>-162<br>-161<br>-160.2<br>-160<br>-160  | 0<br>97.8<br>99.371<br>99.886<br>99.943<br>99.971<br>99.997<br>100 | 40                              | 60 cm<br>Recommendation<br>ITU-R BO.1443-2,<br>Annex 1                                |

MOD COM6/341/19 (B14/365/36) (R7/411/76)

<sup>12</sup> **22.5C.11** For this Table, reference patterns of Annex 1 to Recommendation ITU-R BO.1443-2 shall be used only for the calculation of interference from non-geostationary-satellite systems in the fixed-satellite service into geostationary-satellite systems in the broadcasting-satellite service. (WRC-07)

# MOD COM6/341/19*bis* (B14/365/37) (R7/411/77)

| Frequency<br>band | epfd↓                   | Percentage of time during<br>which epfd↓ may not | Reference<br>bandwidth | Reference antenna<br>diameter and reference |
|-------------------|-------------------------|--------------------------------------------------|------------------------|---------------------------------------------|
| (GHz)             | (dB(W/m <sup>2</sup> )) | be exceeded                                      | (kHz)                  | radiation pattern <sup>12</sup>             |
| 11.7-12.5         | -178.94                 | 0                                                | 40                     | 90 cm                                       |
| in Region 1;      | -178.44                 | 33                                               |                        | Recommendation                              |
| 11.7-12.2 and     | -176.44                 | 98                                               |                        | ITU-R BO.1443-2,                            |
| 12.5-12.75        | -171                    | 99.429                                           |                        | Annex 1                                     |
| in Region 3;      | -165.5                  | 99.714                                           |                        |                                             |
| 12.2-12.7         | -163<br>-161            | 99.857                                           |                        |                                             |
| in Region 2       | -161<br>-160            | 99.943<br>99.991                                 |                        |                                             |
|                   | -160<br>-160            | 100                                              |                        |                                             |
|                   | -182.44                 | 0                                                | 40                     | 120 cm                                      |
|                   | -180.69                 | 90                                               |                        | Recommendation                              |
|                   | -179.19                 | 98.9                                             |                        | ITU-R BO.1443-2,                            |
|                   | -178.44                 | 98.9                                             |                        | Annex 1                                     |
|                   | -174.94                 | 99.5                                             |                        |                                             |
|                   | -173.75                 | 99.68                                            |                        |                                             |
|                   | -173                    | 99.68                                            |                        |                                             |
|                   | -169.5                  | 99.85                                            |                        |                                             |
|                   | -167.8                  | 99.915                                           |                        |                                             |
|                   | -164<br>-161.9          | 99.94<br>99.97                                   |                        |                                             |
|                   | -161.9<br>-161          | 99.97                                            |                        |                                             |
|                   | -160.4                  | 99.998                                           |                        |                                             |
|                   | -160                    | 100                                              |                        |                                             |
|                   | -184.941                | 0                                                | 40                     | 180 cm                                      |
|                   | -184.101                | 33                                               |                        | Recommendation                              |
|                   | -181.691                | 98.5                                             |                        | ITU-R BO.1443-2,                            |
|                   | -176.25                 | 99.571                                           |                        | Annex 1                                     |
|                   | -163.25                 | 99.946                                           |                        |                                             |
|                   | -161.5<br>-160.35       | 99.974<br>99.993                                 |                        |                                             |
|                   | -160.55<br>-160         | 99.993                                           |                        |                                             |
|                   | -160                    | 100                                              |                        |                                             |
|                   | -187.441                | 0                                                | 40                     | 240 cm                                      |
|                   | -186.341                | 33                                               |                        | Recommendation                              |
|                   | -183.441                | 99.25                                            |                        | ITU-R BO.1443-2,                            |
|                   | -178                    | 99.786                                           |                        | Annex 1                                     |
|                   | -164.4                  | 99.957                                           |                        |                                             |
|                   | -161.9                  | 99.983                                           |                        |                                             |
|                   | -160.5                  | 99.994                                           |                        |                                             |
|                   | -160                    | 99.999                                           |                        |                                             |
|                   | -160                    | 100                                              |                        |                                             |
|                   | -191.941                | 0                                                | 40                     | 300 cm                                      |
|                   | -189.441                | 33                                               |                        | Recommendation                              |
|                   | -185.941                | 99.5<br>00.857                                   |                        | ITU-R BO.1443-2,                            |
|                   | -180.5<br>-173          | 99.857<br>99.914                                 |                        | Annex 1                                     |
|                   | -167                    | 99.914                                           |                        |                                             |
|                   | -162                    | 99.983                                           |                        |                                             |
|                   | -160                    | 99.991                                           |                        |                                             |
|                   | -160                    | 100                                              | 1                      |                                             |

TABLE 22-1D (end) (Rev.WRC-07)

#### MOD COM6/229/6

#### TABLE 22-4A (Rev.WRC-07)

| Frequency band<br>(GHz)           | epfd↓<br>(dB(W/m²)) | Percentage of<br>time during<br>which epfd↓ may<br>not be exceeded | Reference<br>bandwidth<br>(kHz) | Geostationary-<br>satellite system<br>receive earth station<br>antenna diameter <sup>24</sup><br>(m) | Orbital<br>inclination of<br>the geostationary<br>satellite<br>(degrees) |
|-----------------------------------|---------------------|--------------------------------------------------------------------|---------------------------------|------------------------------------------------------------------------------------------------------|--------------------------------------------------------------------------|
| 10.7-11.7 in all Regions          | -163                | 100                                                                | 40                              | 3                                                                                                    | ≤ 2.5                                                                    |
| 11.7-12.2                         | -166                |                                                                    |                                 | 6                                                                                                    |                                                                          |
| in Region 2                       | -167.5              |                                                                    |                                 | 9                                                                                                    |                                                                          |
| 12.2-12.5                         | -169.5              |                                                                    |                                 | ≥ 18                                                                                                 |                                                                          |
| in Region 3, and<br>12.5-12.75 in | -160                | 100                                                                | 40                              | 3                                                                                                    | > 2.5 and ≤ 4.5                                                          |
| Regions 1 and 3                   | -163                |                                                                    |                                 | 6                                                                                                    |                                                                          |
| (prior to                         | -164.5              |                                                                    |                                 | 9                                                                                                    |                                                                          |
| 31 December 2005)                 | -166.5              |                                                                    |                                 | ≥ 18                                                                                                 |                                                                          |
| 10.7-11.7 in all Regions          | -161.25             | 100                                                                | 40                              | 3                                                                                                    | ≤ 2.5                                                                    |
| 11.7-12.2                         | -164                |                                                                    |                                 | 6                                                                                                    |                                                                          |
| in Region 2                       | -165.5              |                                                                    |                                 | 9                                                                                                    |                                                                          |
| 12.2-12.5                         | -167.5              |                                                                    |                                 | ≥18                                                                                                  |                                                                          |
| in Region 3, and<br>12.5-12.75 in | -158.25             | 100                                                                | 40                              | 3                                                                                                    | $> 2.5$ and $\le 4.5$                                                    |
| Regions 1 and 3                   | -161                |                                                                    |                                 | 6                                                                                                    |                                                                          |
| (from 31 December                 | -162.5              |                                                                    |                                 | 9                                                                                                    |                                                                          |
| 2005)                             | -164.5              |                                                                    |                                 | ≥ 18                                                                                                 |                                                                          |

## Operational limits to the epfd $\downarrow$ radiated by non-geostationary-satellite systems in the fixed-satellite service in certain frequency bands<sup>21, 22, 23</sup>

# Section VI – Off-axis power limits on earth stations of a geostationary-satellite network in the fixed-satellite service<sup>33, 34</sup> (WRC-2000)

MOD COM6/341/20 (B14/365/38) (R7/411/78)

**22.36** Earth stations operating in the frequency band 29.5-30 GHz should be designed in such a manner that 90% of their peak off-axis e.i.r.p. density levels do not exceed the values given in No. **22.32**. Further study is needed to determine the off-axis angular range over which these exceedences would be permitted, taking into account the interference level into adjacent satellites. The statistical processing of the off-axis e.i.r.p. density peaks should be carried out using the method given in the most recent version of Recommendation ITU-R S.732. (WRC-07)

### **Radiodetermination services**

#### Section I - General provisions

**MOD** COM4/332/95 (B13/347/41) (R7/411/79)

**28.3** § 3 Administrations shall notify to the Bureau the characteristics of each radiodetermination station providing an international service of value to the maritime mobile service and, if considered necessary, for each station or group of stations, the sectors in which the information furnished is normally reliable. This information is published in the List of Coast Stations and Special Service Stations (List IV), and the Bureau shall be notified of any change of a permanent nature. (WRC-07)

### **General provisions**

#### Section I – Introduction

MOD COM4/211/16 (B3/224/18) (R2/266/10)

**30.1** § 1 This Chapter contains the provisions for the operational use of the global maritime distress and safety system (GMDSS), whose functional requirements, system elements and equipment carriage requirements are set forth in the International Convention for the Safety of Life at Sea (SOLAS), 1974, as amended. This Chapter also contains provisions for initiating distress, urgency and safety communications by means of radiotelephony on the frequency 156.8 MHz (VHF channel 16). (WRC-07)

#### Section II - Maritime provisions

MOD COM4/211/17 (B3/224/19) (R2/266/11)

**30.4** § 4 The provisions specified in this Chapter are obligatory in the maritime mobile service and the maritime mobile-satellite service for all stations using the frequencies and techniques prescribed for the functions set out herein (see also No. **30.5**). (WRC-07)

#### Section III - Aeronautical provisions

ADD COM4/211/18 (B3/224/20) (R2/266/12)

**30.11A** § 11A Aircraft, when conducting search and rescue operations, are also permitted to operate digital selective calling (DSC) equipment on the VHF DSC frequency 156.525 MHz, and automatic identification system (AIS) equipment on the AIS frequencies 161.975 MHz and 162.025 MHz. (WRC-07)

## Frequencies for the global maritime distress and safety system (GMDSS)

#### Section I – General

MOD COM4/296/20 (B9/305/22) (R4/335/37)

**31.1** § 1 The frequencies to be used for the transmission of distress and safety information under the GMDSS are contained in Appendix **15**. In addition to the frequencies listed in Appendix **15**, ship stations and coast stations should use other appropriate frequencies for the transmission of safety messages and general radiocommunications to and from shore-based radio systems or networks. (WRC-07)

MOD COM4/296/21 (B9/305/23) (R4/335/38)

**31.2** § 2 Any emission causing harmful interference to distress and safety communications on any of the discrete frequencies identified in Appendix **15** is prohibited. (WRC-07)

#### Section III - Watchkeeping

**MOD** COM4/332/96 (B13/347/42) (R7/411/80)

**31.13** § 6 Those coast stations assuming a watch-keeping responsibility in the GMDSS shall maintain an automatic digital selective calling watch on frequencies and for periods of time as indicated in the information published in the List of Coast Stations and Special Service Stations (List IV). (WRC-07)

MOD COM4/296/22 (B9/305/24) (R4/335/39)

**31.17** § 8 1) Ship stations, where so equipped, shall, while at sea, maintain an automatic digital selective calling watch on the appropriate distress and safety calling frequencies in the frequency bands in which they are operating. Ship stations, where so equipped, shall also maintain watch on the appropriate frequencies for the automatic reception of transmissions of meteorological and navigational warnings and other urgent information to ships. (WRC-07)

MOD COM4/296/23 (B9/305/25) (R4/335/40)

**31.18** 2) Ship stations complying with the provisions of this Chapter should, where practicable, maintain a watch on the frequency 156.800 MHz (VHF channel 16). (WRC-07)

**MOD** COM4/332/97 (B13/347/43) (R7/411/81)

## ARTICLE 32

## Operational procedures for distress communications in the global maritime distress and safety system (GMDSS)

#### Section I – General

MOD COM4/332/98 (B13/347/44) (R7/411/82)

**32.1** § 1 Distress communications rely on the use of terrestrial MF, HF and VHF radiocommunications and communications using satellite techniques. Distress communications shall have absolute priority over all other transmissions. The following terms apply:

- *a)* The distress alert is a digital selective call (DSC) using a distress call format, in the bands used for terrestrial radiocommunication, or a distress message format, in which case it is relayed through space stations.
- b) The distress call is the initial voice or text procedure.
- *c)* The distress message is the subsequent voice or text procedure.
- *d*) The distress alert relay is a DSC transmission on behalf of another station.
- The distress call relay is the initial voice or text procedure for a station not itself in distress. (WRC-07)

MOD COM4/332/99 (B13/347/45) (R7/411/83)

**32.2** § 2 1) The distress alert shall be sent through a satellite either with absolute priority in general communication channels, on exclusive distress and safety frequencies reserved for satellite EPIRBs in the Earth-to-space direction or on the distress and safety frequencies designated in the MF, HF and VHF bands for digital selective calling (see Appendix **15**). (wRC-07)

ADD COM4/332/100 (B13/347/46) (R7/411/84)

**32.2A** 1A)The distress call shall be sent on the distress and safety frequencies designated in the MF, HF and VHF bands for radiotelephony. (WRC-07)

MOD COM4/332/101 (B13/347/47) (R7/411/85)

**32.3** 2) The distress alert or call and subsequent messages shall be sent only on the authority of the person responsible for the ship, aircraft or other vehicle carrying the mobile station or the mobile earth station. (WRC-07)

MOD COM4/332/102 (B13/347/48) (R7/411/86)

**32.4** § 3 All stations which receive a distress alert or call transmitted on the distress and safety frequencies in the MF, HF and VHF bands shall immediately cease any transmission capable of interfering with distress traffic and prepare for subsequent distress traffic. (WRC-07)

MOD COM4/332/103 (B13/347/49) (R7/411/87)

32.5 § 4 Distress alerts or distress alert relays using DSC should use the technical structures and content set forth in the most recent version of Recommendations ITU-R M.493 and ITU-R M.541. (WRC-07)

MOD COM4/332/104 (B13/347/50) (R7/411/88)

**32.5A** § 4A Each administration shall ensure that suitable arrangements are made for assigning and registering identities used by ships participating in the GMDSS, and shall make registration information available to rescue coordination centres on a 24-hour day, 7-day week basis. Where appropriate, administrations shall notify responsible organizations immediately of additions, deletions and other changes in these assignments (see Nos. **19.39**, **19.96** and **19.99**). Registration information submitted shall be in accordance with Resolution **340** (WRC-97)\*. (WRC-07)

MOD COM4/332/105 (B13/347/51) (R7/411/89)

**32.5B** § 4B Any GMDSS shipboard equipment which is capable of transmitting position coordinates as part of a distress alert and which does not have an integral electronic position-fixing system receiver shall be interconnected to a separate navigation receiver, if one is installed, to provide that information automatically. (WRC-07)

MOD COM4/332/106 (B13/347/52) (R7/411/90)

#### Section II – Distress alerting and distress calling (WRC-07)

**32.8** *A* – *General* 

MOD COM4/332/107 (B13/347/53) (R7/411/91)

**32.9** § 7 1) The transmission of a distress alert or a distress call indicates that a mobile  $unit^2$  or person<sup>3</sup> is threatened by grave and imminent danger and requires immediate assistance. (WRC-07)

<sup>\*</sup> *Note by the Secretariat:* This Resolution has been suppressed by WRC-07. The subject matter is now covered by Resolution **355 (WRC-07)**.

<sup>&</sup>lt;sup>2</sup> **32.9.1** Mobile unit: a ship, aircraft or other vehicle.

<sup>&</sup>lt;sup>3</sup> **32.9.2** In this Article, where the case is of a person in distress, the application of the procedures may require adaptation to meet the needs of the particular circumstances.

MOD COM4/332/108 (B13/347/54) (R7/411/92)

**32.10A** § 7A 1) A distress alert is false if it was transmitted without any indication that a mobile unit or person was in distress and required immediate assistance (see No. **32.9**). Administrations receiving a false distress alert shall report this infringement in accordance with Section V of Article **15**, if that alert:

- *a)* was transmitted intentionally;
- b) was not cancelled in accordance with No. 32.53A and Resolution 349 (WRC-97);
- could not be verified as a result of either the ship's failure to keep watch on appropriate frequencies in accordance with Nos. 31.16 to 31.20, or its failure to respond to calls from an authorized rescue authority;
- d) was repeated; or
- *e*) was transmitted using a false identity.

Administrations receiving such a report shall take appropriate steps to ensure that the infringement does not recur. No action should normally be taken against any ship or mariner for reporting and cancelling a false distress alert. (WRC-07)

ADD COM4/332/109 (B13/347/55) (R7/411/93)

**32.10B** 2) Administrations shall take practicable and necessary steps to ensure the avoidance of false distress alerts, including those transmitted inadvertently. (WRC-07)

MOD COM4/332/110 (B13/347/56) (R7/411/94)

**32.11** B - Transmission of a distress alert or a distress call (WRC-07)

B1 – Transmission of a distress alert or a distress call by a ship station or a ship earth station (WRC-07)

MOD COM4/332/111 (B13/347/57) (R7/411/95)

**32.12** § 8 Ship-to-shore distress alerts or calls are used to alert rescue coordination centres via coast stations or coast earth stations that a ship is in distress. These alerts are based on the use of transmissions via satellites (from a ship earth station or a satellite EPIRB) and terrestrial services (from ship stations and EPIRBs). (WRC-07)

MOD COM4/332/112 (B13/347/58) (R7/411/96)

**32.13** § 9 1) Ship-to-ship distress alerts are used to alert other ships in the vicinity of the ship in distress and are based on the use of digital selective calling in the VHF and MF bands. Additionally, the HF band may be used. (WRC-07)

ADD COM4/332/113 (B13/347/59) (R7/411/97)

**32.13A** 2) Ship stations equipped for digital selective calling procedures may transmit a distress call and distress message immediately following the distress alert in order to attract attention from as many ship stations as possible. (WRC-07)

ADD COM4/332/114 (B13/347/60) (R7/411/98)

**32.13B** 3) Ship stations not equipped for digital selective calling procedures shall, where practical, initiate the distress communications by transmitting a radio telephony distress call and message on the frequency 156.8 MHz (VHF channel 16). (WRC-07)

ADD COM4/332/115 (B13/347/61) (R7/411/99)

**32.13BA** § 9A The radiotelephone distress signal consists of the word MAYDAY pronounced as the French expression "m'aider". (WRC-07)

ADD COM4/332/116 (B13/347/62) (R7/411/100)

**32.13C** § 9B 1) The distress call sent on the frequency 156.8 MHz (VHF channel 16) shall be given in the following form:

- the distress signal MAYDAY, spoken three times;
- the words THIS IS;
- the name of the vessel in distress, spoken three times;
- the call sign or other identification;
- the MMSI (if the initial alert has been sent by DSC). (WRC-07)

ADD COM4/332/117 (B13/347/63) (R7/411/101)

**32.13D** 2) The distress message which follows the distress call should be given in the following form:

- the distress signal MAYDAY;
- the name of the vessel in distress;
- the call sign or other identification;
- the MMSI (if the initial alert has been sent by DSC);
- the position, given as the latitude and longitude, or if the latitude and longitude are not known or if time is insufficient, in relation to a known geographical location;
- the nature of the distress;
- the kind of assistance required;
- any other useful information. (WRC-07)

ADD COM4/332/118 (B13/347/64) (R7/411/102)

**32.13E** § 9C DSC procedures use a combination of automated functions and manual intervention to generate the appropriate distress call format in the most recent version of Recommendation ITU-R M.541. A distress alert sent by DSC consists of one or more distress alert attempts in which a message format is transmitted identifying the station in distress, giving its last recorded position and, if entered, the nature of the distress. In MF and HF bands, distress alert attempts may be sent as a single-frequency attempt or a multi-frequency attempt on up to six frequencies within one minute. In VHF bands, only single-frequency call attempts are used. The distress alert will repeat automatically at random intervals, a few minutes apart, until an acknowledgement sent by DSC is received. (WRC-07)

MOD COM4/332/119 (B13/347/65) (R7/411/103)

B2 - Transmission of a shore-to-ship distress alert relay or a distress call relay (WRC-07)

MOD COM4/332/120 (B13/347/66) (R7/411/104)

**32.14** § 10 1) A station or a rescue coordination centre which receives a distress alert or call and a distress message shall initiate the transmission of a shore-to-ship distress alert relay addressed, as appropriate, to all ships, to a selected group of ships, or to a specific ship, by satellite and/or terrestrial means. (WRC-07)

MOD COM4/332/121 (B13/347/67) (R7/411/105)

**32.15** 2) The distress alert relay and the distress call relay shall contain the identification of the mobile unit in distress, its position and all other information which might facilitate rescue. (WRC-07)

MOD COM4/332/122 (B13/347/68) (R7/411/106)

B3 – Transmission of a distress alert relay or a distress call relay by a station not itself in distress (WRC-07)

MOD COM4/332/123 (B13/347/69) (R7/411/107)

**32.16** § 11 A station in the mobile or mobile-satellite service which learns that a mobile unit is in distress (for example, by a radio call or by observation) shall initiate and transmit a distress alert relay or a distress call relay on behalf of the mobile unit in distress once it has ascertained that any of the following circumstances apply: (WRC-07)

MOD COM4/332/124 (B13/347/70) (R7/411/108)

**32.17** *a)* on receiving a distress alert or call which is not acknowledged by a coast station or another vessel within five minutes (see also Nos. **32.29A** and **32.31**); (WRC-07)

MOD COM4/332/125 (B13/347/71) (R7/411/109)

**32.18** b) on learning that the mobile unit in distress is otherwise unable or incapable of participating in distress communications, if the master or other person responsible for the mobile unit not in distress considers that further help is necessary. (WRC-07)

MOD COM4/332/126 (B13/347/72) (R7/411/110)

**32.19** § 12 1) The distress relay on behalf of a mobile unit in distress shall be sent in a form appropriate to the circumstances (see Nos. **32.19A** to **32.19D**) using either a distress call relay by radiotelephony (see Nos. **32.19D** and **32.19E**), an individually addressed distress alert relay by DSC (see No. **32.19B**), or a distress priority message through a ship earth station. (WRC-07)

ADD COM4/332/127 (B13/347/73) (R7/411/111)

**32.19A** 2) A station transmitting a distress alert relay or a distress call relay in accordance with Nos. **32.16** to **32.18** shall indicate that it is not itself in distress. (WRC-07)

ADD COM4/332/128 (B13/347/74) (R7/411/112)

**32.19B** 3) A distress alert relay sent by DSC should use the call format, as found in the most recent version of Recommendations ITU-R M.493 and ITU-R M.541, and should preferably be addressed to an individual coast station or rescue coordination centre<sup>aa</sup>. (WRC-07)

ADD COM4/332/129 (B13/347/75) (R7/411/113)

<sup>aa</sup> **32.19B.1** Vessels making a distress alert relay or a distress call relay should ensure that a suitable coast station or rescue coordination centre is informed of any distress communications previously exchanged. (WRC-07)

ADD COM4/332/130 (B13/347/76) (R7/411/114)

**32.19C** 4) However, a ship shall not transmit a distress alert relay to all ships by digital selective calling on the VHF or MF distress frequencies following receipt of a distress alert sent by digital selective calling by the ship in distress. (WRC-07)

ADD COM4/332/131 (B13/347/77) (R7/411/115)

**32.19D** 5) When an aural watch is being maintained on shore and reliable ship-to-shore communications can be established by radiotelephony, a distress call relay is sent by radiotelephony and addressed to the relevant coast station or rescue coordination centre<sup>bb</sup> on the appropriate frequency. (WRC-07)

ADD COM4/332/132 (B13/347/78) (R7/411/116)

<sup>bb</sup> **32.19D.1** Vessels making a distress call relay should ensure that a suitable coast station or rescue coordination centre is informed of any distress communications previously exchanged. (WRC-07)

ADD COM4/332/133 (B13/347/79) (R7/411/117)

**32.19E** 6) The distress call relay sent by radiotelephony should be given in the following form:

- the distress signal MAYDAY RELAY, spoken three times;
- ALL STATIONS or coast station name, as appropriate, spoken three times;
- the words THIS IS;
- the name of the relaying station, spoken three times;
- the call sign or other identification of the relaying station;
- the MMSI (if the initial alert has been sent by DSC) of the relaying station (the vessel not in distress). (WRC-07)

ADD COM4/332/134 (B13/347/80) (R7/411/118)

**32.19F** 7) This call shall be followed by a distress message which shall, as far as possible, repeat the information<sup>cc</sup> contained in the original distress alert or distress message. (WRC-07)

ADD COM4/332/135 (B13/347/81) (R7/411/119)

ADD COM4/332/136 (B13/347/82) (R7/411/120)

**32.19G** 8) When no aural watch is being maintained on shore, or there are other difficulties in establishing reliable ship-to-shore communications by radiotelephony, an appropriate coast station or rescue coordination centre may be contacted by sending an individual distress alert relay by DSC, addressed solely to that station and using the appropriate call formats. (WRC-07)

ADD COM4/332/137 (B13/347/83) (R7/411/121)

**32.19H** 9) In the event of continued failure to contact a coast station or rescue coordination centre directly, it may be appropriate to send a distress call relay by radiotelephony addressed to all ships, or to all ships in a certain geographical area. See also No. **32.19C**. (WRC-07)

MOD COM4/332/138 (B13/347/84) (R7/411/122)

**32.20** C - Receipt and acknowledgement of distress alerts and distress calls (WRC-07)

C1 – Procedure for acknowledgement of receipt of distress alerts or a distress call (WRC-07)

MOD COM4/332/139 (B13/347/85) (R7/411/123)

**32.21** § 13 1) Acknowledgement of receipt of a distress alert, including a distress alert relay, shall be made in the manner appropriate to the method of transmission of the alert and within the time-scale appropriate to the role of the station in receipt of the alert. Acknowledgement by satellite shall be sent immediately. (WRC-07)

ADD COM4/332/140 (B13/347/86) (R7/411/124)

**32.21A** 2) When acknowledging receipt of a distress alert sent by DSC<sup>dd</sup>, the acknowledgement in the terrestrial services shall be made by DSC, radiotelephony or narrow-band directprinting telegraphy as appropriate to the circumstances, on the associated distress and safety frequency in the same band in which the distress alert was received, taking due account of the directions given in the most recent versions of Recommendations ITU-R M.493 and ITU-R M.541. (WRC-07)

<sup>&</sup>lt;sup>cc</sup> **32.19F.1** If the station in distress cannot be identified, then it will be necessary to originate the distress message as well, using, for example, terms such as "Unidentified trawler" refer to the mobile unit in distress. (WRC-07)

ADD COM4/332/141 (B13/347/87) (R7/411/125)

<sup>dd</sup> **32.21A.1** In order to ensure that no unnecessary delay occurs before the shore-based authorities become aware of a distress incident, the acknowledgement by DSC to a distress alert sent by DSC shall normally only be made by a coast station or a rescue coordination centre. An acknowledgement by DSC will cancel any further automated repetition of the distress alert using DSC. (WRC-07)

ADD COM4/332/142 (B13/347/88) (R7/411/126)

**32.21B** Acknowledgement by DSC of a distress alert sent by DSC addressed to stations in the maritime mobile service shall be addressed to all stations<sup>dd</sup>. (WRC-07)

SUP COM4/332/143 (B13/347/89) (R7/411/127)

32.22

MOD COM4/332/144 (B13/347/90) (R7/411/128)

**32.23** § 15 1) When acknowledging by radiotelephony the receipt of a distress alert or a distress call from a ship station or a ship earth station, the acknowledgement should be given in the following form:

- the distress signal MAYDAY;
- the name followed by the call sign, or the MMSI or other identification of the station sending the distress message;
- the words THIS IS;
- the name and call sign or other identification of the station acknowledging receipt;
- the word RECEIVED;
- the distress signal MAYDAY. (WRC-07)

MOD COM4/332/145 (B13/347/91) (R7/411/129)

**32.24** 2) When acknowledging by narrow-band direct-printing telegraphy the receipt of a distress alert from a ship station, the acknowledgement should be given in the following form:

- the distress signal MAYDAY;
- the call sign or other identification of the station sending the distress alert;
- the word DE;
- the call sign or other identification of the station acknowledging receipt of the distress alert;
- the signal RRR;
- the distress signal MAYDAY. (WRC-07)
- SUP COM4/332/146 (B13/347/92) (R7/411/130)

32.25

MOD COM4/332/147 (B13/347/93) (R7/411/131)

C2 – Receipt and acknowledgement by a coast station, a coast earth station or a rescue coordination centre (WRC-07)

MOD COM4/332/148 (B13/347/94) (R7/411/132)

**32.26** § 17 Coast stations and the appropriate coast earth stations in receipt of distress alerts or distress calls shall ensure that they are routed as soon as possible to a rescue coordination centre. In addition, receipt of a distress alert or a distress call is to be acknowledged as soon as possible by a coast station, or by a rescue coordination centre via a coast station or an appropriate coast earth station. A shore-to-ship distress alert relay or a distress call relay (see Nos. **32.14** and **32.15**) shall also be made when the method of receipt warrants a broadcast alert to shipping or when the circumstances of the distress incident indicate that further help is necessary. (WRC-07)

MOD COM4/332/149 (B13/347/95) (R7/411/133)

**32.27** § 18 A coast station using DSC to acknowledge a distress alert shall transmit the acknowledgement on the distress calling frequency on which the distress alert was received and should address it to all ships. The acknowledgement shall include the identification of the ship whose distress alert is being acknowledged. (WRC-07)

MOD COM4/332/150 (B13/347/96) (R7/411/134)

C3 – Receipt and acknowledgement by a ship station or ship earth station (WRC-07)

MOD COM4/332/151 (B13/347/97) (R7/411/135)

**32.28** § 19 1) Ship or ship earth stations in receipt of a distress alert or a distress call shall, as soon as possible, inform the master or person responsible for the ship of the contents of the distress alert. (WRC-07)

MOD COM4/332/152 (B13/347/98) (R7/411/136)

**32.29** 2) In areas where reliable communications with one or more coast stations are practicable, ship stations in receipt of a distress alert or a distress call from another vessel should defer acknowledgement for a short interval so that a coast station may acknowledge receipt in the first instance. (WRC-07)

ADD COM4/332/153 (B13/347/99) (R7/411/137)

**32.29A** 3) Ship stations in receipt of a distress call sent by radiotelephony on the frequency 156.8 MHz (VHF channel 16) shall, if the call is not acknowledged by a coast station or another vessel within five minutes, acknowledge receipt to the vessel in distress and use any means available to relay the distress call to an appropriate coast station or coast earth station (see also Nos. **32.16** to **32.19F**). (WRC-07)

MOD COM4/332/154 (B13/347/100) (R7/411/138)

**32.30** § 20 1) Ship stations operating in areas where reliable communications with a coast station are not practicable which receive a distress alert or call from a ship station which is, beyond doubt, in their vicinity, shall, as soon as possible and if appropriately equipped, acknowledge receipt to the vessel in distress and inform a rescue coordination centre through a coast station or coast earth station (see also Nos. **32.16** to **32.19H**). (WRC-07)

MOD COM4/332/155 (B13/347/101) (R7/411/139)

**32.31** 2) However in order to avoid making unnecessary or confusing transmissions in response, a ship station, which may be at a considerable distance from the incident, receiving an HF distress alert, shall not acknowledge it but shall observe the provisions of Nos. **32.36** to **32.38**, and shall, if the distress alert is not acknowledged by a coast station within five minutes, relay the distress alert, but only to an appropriate coast station or coast earth station (see also Nos. **32.16** to **32.19H**). (WRC-07)

MOD COM4/332/156 (B13/347/102) (R7/411/140)

**32.32** § 21 A ship station acknowledging receipt of a distress alert sent by DSC should, in accordance with No. **32.29** or No. **32.30**: (WRC-07)

MOD COM4/332/157 (B13/347/103) (R7/411/141)

**32.33** *a)* in the first instance, acknowledge receipt of the distress alert by using radiotelephony on the distress and safety traffic frequency in the band used for the alert, taking into account any instructions which may be issued by a responding coast station; (WRC-07)

ADD COM4/332/158 (B13/347/104) (R7/411/142)

**32.34A** § 21A However, unless instructed to do so by a coast station or a rescue coordination centre, a ship station may only send an acknowledgement by DSC in the event that:

- *a*) no acknowledgement by DSC from a coast station has been observed; and
- *b)* no other communication by radiotelephony or narrow-band direct-printing telegraphy to or from the vessel in distress has been observed; and
- c) at least five minutes have elapsed and the distress alert by DSC has been repeated (see No. 32.21A.1). (WRC-07)

MOD COM4/332/159 (B13/347/105) (R7/411/143)

**32.35** § 22 A ship station in receipt of a shore-to-ship distress alert relay or distress call relay (see No. **32.14**) should establish communication as directed and render such assistance as required and appropriate. (WRC-07)

MOD COM4/332/160 (B13/347/106) (R7/411/144)

**32.37** § 23 On receipt of a distress alert or a distress call, ship stations and coast stations shall set watch on the radiotelephone distress and safety traffic frequency associated with the distress and safety calling frequency on which the distress alert was received. (WRC-07)

MOD COM4/332/161 (B13/347/107) (R7/411/145)

**32.38** § 24 Coast stations and ship stations with narrow-band direct-printing equipment shall set watch on the narrow-band direct-printing frequency associated with the distress alert if it indicates that narrow-band direct-printing is to be used for subsequent distress communications. If practicable, they should additionally set watch on the radiotelephone frequency associated with the distress alert frequency. (WRC-07)

#### Section III - Distress traffic

SUP COM4/332/162 (B13/347/108) (R7/411/146)

32.41

MOD COM4/332/163 (B13/347/109) (R7/411/147)

**32.45** § 28 1) The rescue coordination centre responsible for controlling a search and rescue operation shall also coordinate the distress traffic relating to the incident or may appoint another station to do so. (WRC-07)

MOD COM4/332/164 (B13/347/110) (R7/411/148)

**32.51** § 31 When distress traffic has ceased on frequencies which have been used for distress traffic, the station controlling the search and rescue operation shall initiate a message for transmission on these frequencies indicating that distress traffic has finished. (WRC-07)

MOD COM4/332/165 (B13/347/111) (R7/411/149)

**32.52** § 32 1) In radiotelephony, the message referred to in No. **32.51** should consist of:

- the distress signal MAYDAY;
- the call "ALL STATIONS", spoken three times;
- the words THIS IS;
- the name of the station sending that message, spoken three times;
- the call sign or other identification of the station sending the message;
- the time of handing in of the message;
- the MMSI (if the initial alert has been sent by DSC), the name and the call sign of the mobile station which was in distress;
- the words SEELONCE FEENEE pronounced as the French words "silence fini". (WRC-07)

ADD COM4/332/166 (B13/347/112) (R7/411/150)

**32.53A** Cancellation of an inadvertent distress alert (WRC-07)

ADD COM4/332/167 (B13/347/113) (R7/411/151)

**32.53B** § 32A 1) A station transmitting an inadvertent distress alert or call shall cancel the transmission. (WRC-07)

ADD COM4/332/168 (B13/347/114) (R7/411/152)

**32.53C** 2) An inadvertent DSC alert shall be cancelled by DSC, if the DSC equipment is so capable. The cancellation should be in accordance with the most recent version of Recommendation ITU-R M.493. In all cases, cancellations shall also be transmitted by radiotelephone in accordance with **32.53E**. (WRC-07)

ADD COM4/332/169 (B13/347/115) (R7/411/153)

**32.53D** 3) An inadvertent distress call shall be cancelled by radiotelephone in accordance with the procedure in **32.53E**. (WRC-07)

ADD COM4/332/170 (B13/347/116) (R7/411/154)

**32.53E** 4) Inadvertent distress transmissions shall be cancelled orally on the associated distress and safety frequency in the same band on which the distress transmission was sent, using the following procedure:

- the call "ALL STATIONS", spoken three times;
- the words THIS IS;
- the name of the vessel, spoken three times;
- the call sign or other identification;
- the MMSI (if the initial alert has been sent by DSC);
- PLEASE CANCEL MY DISTRESS ALERT OF time in UTC.

Monitor the same band on which the inadvertent distress transmission was sent and respond to any communications concerning that distress transmission as appropriate. (WRC-07)

MOD COM4/332/171 (B13/347/117) (R7/411/155)

3) Locating signals may be transmitted in the following frequency bands:

117.975-137 MHz; 156-174 MHz; 406-406.1 MHz; and 9 200-9 500 MHz. (WRC-07)

SUP COM4/332/172 (B13/347/118) (R7/411/156)

32.64

<sup>32.63</sup> 

## Operational procedures for urgency and safety communications in the global maritime distress and safety system (GMDSS)

#### Section I – General

MOD COM4/332/26 (B13/347/119) (R7/411/157)

**33.1** § 1 1) Urgency and safety communications include: (WRC-07)

ADD COM4/332/27 (B13/347/120) (R7/411/158)

**33.7A** 2) Urgency communications shall have priority over all other communications, except distress. (WRC-07)

ADD COM4/332/28 (B13/347/121) (R7/411/159)

**33.7B** 3) Safety communications shall have priority over all other communications, except distress and urgency. (WRC-07)

#### Section II – Urgency communications

- ADD COM4/332/29 (B13/347/122) (R7/411/160)
- **33.7C** § 1A The following terms apply:
  - *a)* The urgency announcement is a digital selective call using an urgency call format<sup>1</sup>, in the bands used for terrestrial radiocommunication, or an urgency message format, in which case it is relayed through space stations.
  - b) The urgency call is the initial voice or text procedure.
  - c) The urgency message is the subsequent voice or text procedure. (WRC-07)

ADD COM4/332/31 (B13/347/123) (R7/411/161)

<sup>&</sup>lt;sup>1</sup> **33.7C.1** The format of urgency calls and urgency messages should be in accordance with the relevant ITU-R Recommendations. (WRC-07)

MOD COM4/332/30 (B13/347/124) (R7/411/162)

**33.8** § 2 1) In a terrestrial system, urgency communications consist of an announcement, transmitted using digital selective calling, followed by the urgency call and message transmitted using radiotelephony, narrow-band direct-printing, or data. The announcement of the urgency message shall be made on one or more of the distress and safety calling frequencies specified in Section I of Article **31** using either digital selective calling and the urgency call format, or if not available, radio telephony procedures and the urgency signal. Announcements using digital selective calling should use the technical structure and content set forth in the most recent version of Recommendations ITU-R M.493 and ITU-R M.541. A separate announcement need not be made if the urgency message is to be transmitted through the maritime mobile-satellite service. (WRC-07)

ADD COM4/332/32 (B13/347/125) (R7/411/163)

**33.8A** 2) Ship stations not equipped for digital selective calling procedures may announce an urgency call and message by transmitting the urgency signal by radiotelephony on the frequency 156.8 MHz (channel 16), while taking into account that other stations outside VHF range may not receive the announcement. (WRC-07)

ADD COM4/332/33 (B13/347/126) (R7/411/164)

**33.8B** 3) In the maritime mobile service, urgency communications may be addressed either to all stations or to a particular station. When using digital selective calling techniques, the urgency announcement shall indicate which frequency is to be used to send the subsequent message and, in the case of a message to all stations, shall use the "All Ships" format setting. (WRC-07)

ADD COM4/332/34 (B13/347/127) (R7/411/165)

**33.8C** 4) Urgency announcements from a coast station may also be directed to a group of vessels or to vessels in a defined geographical area. (WRC-07)

MOD COM4/332/35 (B13/347/128) (R7/411/166)

**33.9** § 3 1) The urgency call and message shall be transmitted on one or more of the distress and safety traffic frequencies specified in Section I of Article **31**. (WRC-07)

ADD COM4/332/36 (B13/347/129) (R7/411/167)

**33.9A** 2) However, in the maritime mobile service, the urgency message shall be transmitted on a working frequency:

- a) in the case of a long message or a medical call; or
- b) in areas of heavy traffic when the message is being repeated.

An indication to this effect shall be included in the urgency announcement or call. (WRC-07)

ADD COM4/332/37 (B13/347/130) (R7/411/168)

**33.9B** 3) In the maritime mobile-satellite service, a separate urgency announcement or call does not need to be made before sending the urgency message. However, if available, the appropriate network priority access settings should be used for sending the message. (WRC-07)

MOD COM4/332/38 (B13/347/131) (R7/411/169)

**33.11** § 5 1) The urgency call format and the urgency signal indicate that the calling station has a very urgent message to transmit concerning the safety of a mobile unit or a person. (WRC-07)

ADD COM4/332/39 (B13/347/132) (R7/411/170)

**33.11A** 2) Communications concerning medical advice may be preceded by the urgency signal. Mobile stations requiring medical advice may obtain it through any of the land stations shown in the List of Coast Stations and Special Service Stations. (WRC-07)

ADD COM4/332/40 (B13/347/133) (R7/411/171)

**33.11B** 3) Urgency communications to support search and rescue operations need not be preceded by the urgency signal. (WRC-07)

MOD COM4/332/41 (B13/347/134) (R7/411/172)

**33.12** § 6 1) The urgency call should consist of:

the urgency signal PAN PAN, spoken three times;

- the name of the called station or "all stations", spoken three times;
- the words THIS IS;
- the name of the station transmitting the urgency message, spoken three times;
- the call sign or any other identification;
- the MMSI (if the initial announcement has been sent by DSC),

followed by the urgency message or followed by the details of the channel to be used for the message in the case where a working channel is to be used.

In radiotelephony, on the selected working frequency, the urgency call and message consists of:

- the urgency signal PAN PAN, spoken three times;
- the name of the called station or "all stations", spoken three times;
- the words THIS IS;
- the name of the station transmitting the urgency message, spoken three times;
- the call sign or any other identification;
- the MMSI (if the initial announcement has been sent by DSC);
- the text of the urgency message. (WRC-07)

MOD COM4/332/42 (B13/347/135) (R7/411/173)

**33.14** § 7 1) The urgency call format or urgency signal shall be sent only on the authority of the person responsible for the ship, aircraft or other vehicle carrying the mobile station or mobile earth station. (WRC-07)

ADD COM4/332/43 (B13/347/136) (R7/411/174)

**33.15A** § 7A 1) Ship stations in receipt of an urgency announcement or call addressed to all stations shall not acknowledge. (WRC-07)

ADD COM4/332/44 (B13/347/137) (R7/411/175)

**33.15B** 2) Ship stations in receipt of an urgency announcement or call of an urgency message shall monitor the frequency or channel indicated for the message for at least five minutes. If, at the end of the five-minute monitoring period, no urgency message has been received, a coast station should, if possible, be notified of the missing message. Thereafter, normal working may be resumed. (WRC-07)

ADD COM4/332/45 (B13/347/138) (R7/411/176)

**33.15C** 3) Coast and ship stations which are in communication on frequencies other than those used for the transmission of the urgency signal or the subsequent message may continue their normal work without interruption, provided that the urgency message is not addressed to them nor broadcast to all stations. (WRC-07)

MOD COM4/332/46 (B13/347/139) (R7/411/177)

**33.16** § 8 When an urgency announcement or call and message was transmitted to more than one station and action is no longer required, an urgency cancellation should be sent by the station responsible for its transmission.

The urgency cancellation should consist of:

- the urgency signal PAN PAN, spoken three times;
- "all stations", spoken three times;
- the words THIS IS;
- the name of the station transmitting the urgency message, spoken three times;
- the call sign or any other identification;
- the MMSI (if the initial announcement has been sent by DSC);
- PLEASE CANCEL URGENCY MESSAGE OF time in UTC. (WRC-07)

#### Section III - Medical transports

MOD COM4/332/47 (B13/347/140) (R7/411/178)

**33.20** § 11 1) For the purpose of announcing and identifying medical transports which are protected under the above-mentioned Conventions, the procedure of Section II of this Article is used. The urgency call shall be followed by the addition of the single word MEDICAL in narrow-band direct-printing and by the addition of the single word MAY-DEE-CAL pronounced as in French "médical", in radiotelephony. (WRC-07)

ADD COM4/332/48 (B13/347/141) (R7/411/179)

**33.20A** 2) When using digital selective calling techniques, the urgency announcement on the appropriate Digital Selective Calling distress and safety frequencies shall always be addressed to all stations on VHF and to a specified geographical area on MF and HF and shall indicate "Medical transport" in accordance with the most recent version of Recommendations ITU-R M.493 and ITU-R M.541. (WRC-07)

ADD COM4/332/49 (B13/347/142) (R7/411/180)

**33.20B** 3) Medical transports may use one or more of the distress and safety traffic frequencies specified in Section I of Article **31** for the purpose of self-identification and to establish communications. As soon as practicable, communications shall be transferred to an appropriate working frequency. (WRC-07)

MOD COM4/332/50 (B13/347/143) (R7/411/181)

**33.21** § 12 The use of the signals described in Nos. **33.20** and **33.20A** indicates that the message which follows concerns a protected medical transport. The message shall convey the following data: (WRC-07)

SUP COM4/332/51 (B13/347/144) (R7/411/182)

33.28

SUP COM4/332/52 (B13/347/145) (R7/411/183)

33.29

#### Section IV - Safety communications

ADD COM4/332/53 (B13/347/146) (R7/411/184)

**33.30A** § 14A The following terms apply:

- a) the safety announcement is a digital selective call using a safety call format in the bands used for terrestrial radiocommunication or a safety message format, in which case it is relayed through space stations;
- b) the safety call is the initial voice or text procedure;
- c) the safety message is the subsequent voice or text procedure. (WRC-07)

MOD COM4/332/54 (B13/347/147) (R7/411/185)

**33.31** § 15 1) In a terrestrial system, safety communications consist of a safety announcement, transmitted using digital selective calling, followed by the safety call and message transmitted using radiotelephony, narrow-band direct-printing or data. The announcement of the safety message shall be made on one or more of the distress and safety calling frequencies specified in Section I of Article **31** using either digital selective calling techniques and the safety call format, or radiotelephony procedures and the safety signal. (WRC-07)

MOD COM4/332/55 (B13/347/148) (R7/411/186)

**33.31A** 2) However, in order to avoid unnecessary loading of the distress and safety calling frequencies specified for use with digital selective calling techniques:

- *a)* safety messages transmitted by coast stations in accordance with a predefined timetable should not be announced by digital selective calling techniques;
- *b)* safety messages which only concern vessels sailing in the vicinity should be announced using radiotelephony procedures. (WRC-07)

ADD COM4/332/56 (B13/347/149) (R7/411/187)

**33.31B** 3) In addition, ship stations not equipped for digital selective calling procedures may announce a safety message by transmitting the safety call by radiotelephony. In such cases the announcement shall be made using the frequency 156.8 MHz (VHF channel 16), while taking into account that other stations outside VHF range may not receive the announcement. (WRC-07)

ADD COM4/332/57 (B13/347/150) (R7/411/188)

**33.31C** 4) In the maritime mobile service, safety messages shall generally be addressed to all stations. In some cases, however, they may be addressed to a particular station. When using digital selective calling techniques, the safety announcement shall indicate which frequency is to be used to send the subsequent message and, in the case of a message to all stations, shall use the "All Ships" format setting. (WRC-07)

MOD COM4/332/58 (B13/347/151) (R7/411/189)

**33.32** § 16 1) In the maritime mobile service, the safety message shall, where practicable, be transmitted on a working frequency in the same band(s) as those used for the safety announcement or call. A suitable indication to this effect shall be made at the end of the safety call. In the case that no other option is practicable, the safety message may be sent by radiotelephony on the frequency 156.8 MHz (VHF channel 16). (WRC-07)

ADD COM4/332/59 (B13/347/152) (R7/411/190)

**33.32A** 2) In the maritime mobile-satellite service, a separate safety announcement or call does not need to be made before sending the safety message. However, if available, the appropriate network priority access settings should be used for sending the message. (WRC-07)

MOD COM4/332/60 (B13/347/153) (R7/411/191)

**33.34** § 18 1) The safety call format or the safety signal indicates that the calling station has an important navigational or meteorological warning to transmit. (WRC-07)

ADD COM4/332/61 (B13/347/154) (R7/411/192)

**33.34A** 2) Messages from ship stations containing information concerning the presence of cyclones shall be transmitted, with the least possible delay, to other mobile stations in the vicinity and to the appropriate authorities through a coast station, or through a rescue coordination centre via a coast station or an appropriate coast earth station. These transmissions shall be preceded by the safety announcement or call. (WRC-07)

ADD COM4/332/62 (B13/347/155) (R7/411/193)

**33.34B** 3) Messages from ship stations, containing information on the presence of dangerous ice, dangerous wrecks, or any other imminent danger to marine navigation, shall be transmitted as soon as possible to other ships in the vicinity, and to the appropriate authorities through a coast station, or through a rescue coordination centre via a coast station or an appropriate coast earth station. These transmissions shall be preceded by the safety announcement or call. (WRC-07)

MOD COM4/332/63 (B13/347/156) (R7/411/194)

- **33.35** § 19 1) The complete safety call should consist of:
  - the safety signal SÉCURITÉ, spoken three times;
  - the name of the called station or "all stations", spoken three times;
  - the words THIS IS;
  - the name of the station transmitting the safety message, spoken three times;
  - the call sign or any other identification;
  - the MMSI (if the initial announcement has been sent by DSC),

followed by the safety message or followed by the details of the channel to be used for the message in the case where a working channel is to be used.

In radiotelephony, on the selected working frequency, the safety call and message should consist of:

- the safety signal SÉCURITÉ, spoken three times;
- the name of the called station or "all stations", spoken three times;
- the words THIS IS;
- the name of the station transmitting the safety message, spoken three times;
- the call sign or any other identification;
- the MMSI (if the initial alert has been sent by DSC);
- the text of the safety message. (WRC-07)

ADD COM4/332/64 (B13/347/157) (R7/411/195)

**33.38A** § 20A 1) Ship stations in receipt of a safety announcement using digital selective calling techniques and the "All Ships" format setting, or otherwise addressed to all stations, shall not acknowledge. (WRC-07)

ADD COM4/332/65 (B13/347/158) (R7/411/196)

**33.38B** 2) Ship stations in receipt of a safety announcement or safety call and message shall monitor the frequency or channel indicated for the message and shall listen until they are satisfied that the message is of no concern to them. They shall not make any transmission likely to interfere with the message. (WRC-07)

#### Section V – Transmission of maritime safety information<sup>1)</sup>

MOD COM4/332/66 (B13/347/159) (R7/411/197)

<sup>1</sup> **33.V.1** Maritime safety information includes navigation and meteorological warnings, meteorological forecasts and other urgent messages pertaining to safety transmitted from coast stations or coast earth stations. (WRC-07)

 SUP
 COM4/332/67
 (B13/347/160)
 (R7/411/198)

 33.39A
 SUP
 COM4/332/68
 (B13/347/161)
 (R7/411/199)

 33.39B
 SUP
 COM4/332/69
 (B13/347/162)
 (R7/411/200)

 33.40

MOD COM4/332/70 (B13/347/163) (R7/411/201)

#### Section VII – Use of other frequencies for safety (WRC-07)

MOD COM4/332/71 (B13/347/164) (R7/411/202)

**33.53** § 28 Radiocommunications for safety purposes concerning ship reporting communications, communications relating to the navigation, movements and needs of ships and weather observation messages may be conducted on any appropriate communications frequency, including those used for public correspondence. In terrestrial systems, the bands 415-535 kHz (see Article **52**), 1606.5-4000 kHz (see Article **52**), 4000-27500 kHz (see Appendix **17**), and 156-174 MHz (see Appendix **18**) are used for this function. In the maritime mobile-satellite service, frequencies in the bands 1530-1544 MHz and 1626.5-1645.5 MHz are used for this function as well as for distress alerting purposes (see No. **32.2**). (WRC-07)

SUP

#### Section VIII – Medical advice

| SUP   | COM4/332/72 | (B13/347/165) | (R7/411/203) |
|-------|-------------|---------------|--------------|
| 33.54 |             |               |              |
| SUP   | COM4/332/73 | (B13/347/166) | (R7/411/204) |
| 33.55 |             |               |              |

## Alerting signals in the global maritime distress and safety system (GMDSS)

## Section I – Emergency position-indicating radiobeacon (EPIRB) and satellite EPIRB signals

MOD COM4/296/24 (B9/305/26) (R4/335/41)

**34.1** § 1 The emergency position-indicating radiobeacon signal in the band 406-406.1 MHz shall be in accordance with Recommendation ITU-R M.633-3. (WRC-07)

## Communications with stations in the maritime services

MOD COM4/296/25 (B9/305/27) (R4/335/42)

**41.1** Stations on board aircraft may communicate, for purposes of distress, and for public correspondence<sup>1</sup>, with stations of the maritime mobile or maritime mobile-satellite services. For these purposes, they shall conform to the relevant provisions of Chapter VII and Chapter IX, Articles **51** (Section III), **53**, **54**, **55**, **57** and **58** (see also Nos. **4.19**, **4.20** and **43.4**). (WRC-07)

## **Operator's certificates**

#### Section I – General provisions

MOD COM4/380/13 (B17/404/16)

**47.2** § 1 1) The service of every ship radiotelephone station, ship earth station and ship station using the frequencies and techniques for GMDSS, as prescribed in Chapter **VII**, shall be controlled by an operator holding a certificate issued or recognized by the government to which the station is subject. Provided the station is so controlled, other persons besides the holder of the certificate may use the equipment. (WRC-07)

SUP COM4/380/14 (B17/404/17)

47.6 to 47.8

MOD COM4/380/15 (B17/404/18)

**47.18** § 5 1) Each administration may determine the conditions under which personnel holding certificates specified in Section II may be granted certificates specified in Nos. **47.20** to **47.23B**. (WRC-07)

ADD COM4/380/16 (B17/404/19)

**47.18A** 2) Each administration may determine the conditions under which personnel holding certificates for equipment that operate with non-GMDSS frequencies and techniques may be granted certificates specified in Nos. **47.26** and **47.27**. (WRC-07)

#### Section II - Categories of operator's certificates

ADD COM4/380/17 (B17/404/20)

A – GMDSS certificates (WRC-07)

MOD COM4/380/18 (B17/404/21)

**47.19** § 6 1) There are six categories of certificates, shown in descending order of requirements, for personnel of ship stations and ship earth stations using the frequencies and techniques prescribed in Chapter **VII**. An operator meeting the requirements of a certificate automatically meets all of the requirements of lower order certificates. (WRC-07)

ADD COM4/380/19 (B17/404/22)

**47.23A** *e*) Long range certificate (for non-SOLAS vessels). (WRC-07)

ADD COM4/380/20 (B17/404/23)

**47.23B** *f*) Short range certificate (for non-SOLAS vessels). (WRC-07)

ADD COM4/380/21 (B17/404/24)

B – Non-GMDSS certificates (WRC-07)

#### Section III - Conditions for the issue of certificates

MOD COM4/380/22 (B17/404/25)

**47.25** § 7 1) There are six categories of certificates. Existing certificates of the categories listed in No. **47.26** may continue to be used for the purposes they were issued for. (WRC-07)

SUP COM4/380/26 (B17/404/27)

## Section IV – Qualifying service<sup>1</sup> (WRC-03)

MOD COM4/380/23 (B17/404/28)

47.26 § 8 The following maritime radio operator's certificates are still valid:

1 Radiocommunication operator's general certificate.

2 First-class radio telegraph operator's certificate.

3 Second-class radio telegraph operator's certificate.

4 Radiotelegraph operator's special certificate.

5 Radiotelephone operator's general certificate.

6 Restricted radiotelephone operator's certificate. (WRC-07)

MOD COM4/380/24 (B17/404/29)

**47.27** § 9 The requirements for the certificates of this section, for which candidates must show proof of technical and professional knowledge and qualification, are shown in Table **47-1**. (WRC-07)

#### TABLE **47-1**

#### Requirements for radio electronic and operator's certificates

ADD COM4/380/25 (B17/404/26)

NOTE 2 – The conditions for the issuing of the long-range and short-range Certificates are contained in Resolution **343** (WRC-97). (WRC-07)

SUP COM4/380/27 (B17/404/30)

47.28 to 47.29

## Working hours of stations

MOD COM4/380/70 (B17/404/31)

**50.4** 2) These hours of service shall be notified to the Radiocommunication Bureau, who shall publish them in the List of Coast Stations and Special Service Stations (List IV). (WRC-07)

MOD COM4/380/71 (B17/404/32)

**50.5** § 4 Coast stations whose service is not continuous shall not close before finishing all operations resulting from a distress call or from an urgency or safety signal. (WRC-07)

SUP COM4/380/72 (B17/404/33)

50.6 to 50.9

## Conditions to be observed in the maritime services

#### Section I - Maritime mobile service

| SUP COM4/296/26 (B9/305/28) | (R4/335/43) |
|-----------------------------|-------------|
|-----------------------------|-------------|

#### 51.8 to 51.23

MOD COM4/380/28 (B17/404/34)

- 51.35 b) send and receive class F1B or J2B emissions on an international calling channel (specified in Recommendation ITU-R M.541-9) in each of the HF maritime mobile bands necessary for their service; (WRC-07)
- MOD COM4/296/27 (B9/305/29) (R4/335/44)
- **51.53** *a)* send class J3E emissions on a carrier frequency of 2182 kHz and receive class J3E emissions on a carrier frequency of 2182 kHz, except for such apparatus as is referred to in No. **51.56**; (WRC-07)
- MOD COM4/296/28 (B9/305/30) (R4/335/45)

**51.58** § 23 All ship stations equipped with radiotelephony to work in the authorized bands between 4000 kHz and 27 500 kHz and which do not comply with the provisions of Chapter **VII** should be able to send and receive on the carrier frequencies 4125 kHz and 6215 kHz. However, all ship stations which comply with the provisions of Chapter **VII** shall be able to send and receive on the carrier frequencies designated in Article **31** for distress and safety traffic by radiotelephony for the frequency bands in which they are operating. (WRC-07)

## Section III – Stations on board aircraft communicating with stations of the maritime mobile service and the maritime mobile-satellite service

MOD COM6/341/21 (B14/365/39) (R7/411/206)

**51.71** § 28 In the case of communication between stations on board aircraft and stations of the maritime mobile service, radiotelephone calling may be renewed as specified in the most recent version of Recommendation ITU-R M.1171 and radiotelegraph calling may be renewed after an interval of five minutes, notwithstanding the procedure contained in the most recent version of Recommendation ITU-R M.1170. (WRC-07)

MOD COM4/296/29 (B9/305/31) (R4/335/46)

**51.79** 2) The frequency 156.3 MHz may be used by stations on board aircraft for safety purposes. It may also be used for communication between ship stations and stations on board aircraft engaged in coordinated search and rescue operations (see Appendix **15**). (WRC-07)

MOD COM4/296/30 (B9/305/32) (R4/335/47)

**51.80** 3) The frequency 156.8 MHz may be used by stations on board aircraft for safety purposes only (see Appendix **15**). (WRC-07)

## Special rules relating to the use of frequencies

 SUP
 COM4/296/31
 (B9/305/33)
 (R4/335/48)

 Section II
 COM4/296/32
 (B9/305/34)
 (R4/335/49)

52.16 to 52.93

#### Section III - Use of frequencies for narrow-band direct-printing telegraphy

MOD COM4/380/29 (B17/404/35)

**52.95** § 44 Frequencies assigned to coast stations for narrow-band direct-printing telegraphy shall be indicated in the List of Coast Stations and Special Service Stations (List IV). This List shall also indicate any other useful information concerning the service performed by each coast station. (WRC-07)

MOD COM4/296/33 (B9/305/35) (R4/335/50)

**52.101** 2) Narrow-band direct-printing telegraphy is forbidden in the band 2170-2194 kHz, except as provided for in Appendix **15** and Resolution **354 (WRC-07)**. (WRC-07)

#### Section IV - Use of frequencies for digital selective-calling

MOD COM4/380/30 (B17/404/36)

**52.112** § 51 The characteristics of the digital selective-calling equipment shall be in accordance with Recommendation ITU-R M.541-9 and should be in accordance with the most recent version of Recommendation ITU-R M.493. (WRC-07)

MOD COM4/380/31 (B17/404/37)

**52.113** § 52 The frequencies on which coast stations provide services using digital selectivecalling techniques shall be indicated in the List of Coast Stations and Special Service Stations (List IV), which shall also supply any other useful information concerning such services. (WRC-07)

MOD COM4/380/32 (B17/404/38)

**52.122** § 59 1) A coast station providing international public correspondence service using digital selective-calling techniques within the bands between 415 kHz and 526.5 kHz should, during its hours of service, maintain automatic digital selective-calling watch on appropriate national or international calling frequencies. The hours and frequencies shall be indicated in the List of Coast Stations and Special Service Stations (List IV). (WRC-07)

MOD COM4/380/33 (B17/404/39)

**52.137** § 63 The frequency to be used for transmission of an acknowledgement shall normally be the frequency paired with the frequency used for the call received, as indicated in the List of Coast Stations and Special Service Stations (List IV) (see also No. **52.113**). (WRC-07)

MOD COM4/380/34 (B17/404/40)

**52.139** 2) A coast station providing international public correspondence service using digital selective-calling techniques within the bands between 1 606.5 kHz and 4000 kHz should, during its hours of service, maintain automatic digital selective-calling watch on appropriate national or international calling frequencies. The hours and frequencies shall be indicated in the List of Coast Stations and Special Service Stations (List IV). (WRC-07)

MOD COM4/380/35 (B17/404/41)

**52.148** b) subject to the provisions of No. **52.149**, one of the international digital selectivecalling frequencies. (WRC-07)

MOD COM4/380/36 (B17/404/42)

**52.149** 2) The international digital selective-calling frequencies shall be as indicated in Recommendation ITU-R M.541-9 and may be used by any ship station. In order to reduce interference on these frequencies, they shall only be used when calling cannot be made on nationally assigned frequencies. (WRC-07)

MOD COM4/380/37 (B17/404/43)

- **52.152** *b)* subject to the provisions of No. **52.153**, one of the international digital selectivecalling frequencies. (WRC-07)
- MOD COM4/380/38 (B17/404/44)

**52.153** 2) The international digital selective-calling frequencies shall be as indicated in Recommendation ITU-R M.541-9 and may be assigned to any coast station. In order to reduce interference on these frequencies, they may be used as a general rule by coast stations to call ships of another nationality, or in cases where it is not known on which digital selective-calling frequencies within the bands concerned the ship station is maintaining watch. (WRC-07)

MOD COM4/380/39 (B17/404/45)

**52.155** 2) A coast station providing international public correspondence service using digital selective-calling techniques within the bands between 4000 kHz and 27 500 kHz should, during its hours of service, maintain automatic digital selective-calling watch on the appropriate digital selective-calling frequencies as indicated in the List of Coast Stations and Special Service Stations (List IV). (WRC-07)

MOD COM4/380/40 (B17/404/46)

**52.159** § 71 1) The frequency 156.525 MHz is an international frequency in the maritime mobile service used for distress, urgency, safety and calling by digital selective-calling techniques (see Nos. **33.8** and **33.31** and Appendix **15**). (WRC-07)

MOD COM4/380/41 (B17/404/47)

**52.161** § 72 Information concerning watch-keeping by automatic digital selective-calling on the frequency 156.525 MHz by coast stations shall be given in the List of Coast Stations and Special Service Stations (List IV) (see also No. **31.13**). (WRC-07)

#### Section VI – Use of frequencies for radiotelephony

MOD COM4/380/42 (B17/404/48)

**52.180** § 84 The frequencies of transmission (and reception when these frequencies are in pairs as in the case of duplex radiotelephony) assigned to each coast station shall be indicated in the List of Coast Stations and Special Service Stations (List IV). This List shall also indicate any other useful information concerning the service performed by each coast station. (WRC-07)

MOD COM4/296/34 (B9/305/36) (R4/335/51)

**52.183** § 86 1) Unless otherwise specified in the Radio Regulations (see Nos. **51.53**, **52.188**, **52.189** and **52.199**), the class of emission to be used in the bands between 1 606.5 kHz and 4 000 kHz shall be J3E. (WRC-07)

MOD COM4/380/43 (B17/404/49)

**52.187** 3) The normal mode of operation for each coast station shall be indicated in the List of Coast Stations and Special Service Stations (List IV). (WRC-07)

MOD COM4/380/44 (B17/404/50)

**52.188** 4) Transmissions in the bands 2170-2173.5 kHz and 2190.5-2194 kHz with the carrier frequency 2170.5 kHz and the carrier frequency 2191 kHz, respectively, are limited to class J3E emissions and are limited to a peak envelope power of 400 W. (WRC-07)

MOD COM4/296/35 (B9/305/37) (R4/335/52)

**52.189** § 87 1) The frequency  $2182 \text{ kHz}^2$  is an international distress frequency for radiotelephony (see Appendix **15** and Resolution **354 (WRC-07)**). (WRC-07)

MOD COM4/380/45 (B17/404/51)

**52.200** 4) One of the frequencies which coast stations are required to be able to use (see No. **52.197**) is printed in heavy type in the List of Coast Stations and Special Service Stations (List IV) to indicate that it is the normal working frequency of the stations. Supplementary frequencies, if assigned, are shown in ordinary type. (WRC-07)

SUP COM4/296/36 (B9/305/38) (R4/335/53)

52.209

MOD COM4/380/46 (B17/404/52)

**52.212** – where the facility is open to ships of all nationalities by virtue of a note against each of the frequencies concerned in the List of Coast Stations and Special Service Stations (List IV). (WRC-07)

MOD COM4/380/47 (B17/404/53)

**52.218** 2) The normal mode of operation of each coast station is indicated in the List of Coast Stations and Special Service Stations (List IV). (WRC-07)

MOD COM4/296/37 (B9/305/39) (R4/335/54)

<sup>6</sup> 52.222.1

MOD COM4/380/49 (B17/404/55)

**52.223** § 98 The hours of service of coast stations open to public correspondence and the frequency or frequencies on which watch is maintained shall be indicated in the List of Coast Stations and Special Service Stations (List IV). (WRC-07)

MOD COM4/296/38 (B9/305/40) (R4/335/55)

**52.231** § 101 1) The frequency 156.8 MHz is the international frequency for distress traffic and for calling by radiotelephony when using frequencies in the authorized bands between 156 MHz and 174 MHz. The class of emission to be used for radiotelephony on the frequency 156.8 MHz shall be G3E (as specified in Recommendation ITU-R M.489-2). (WRC-07)

<sup>&</sup>lt;sup>4</sup> **52.221.2** The carrier frequencies 4125 kHz and 6215 kHz are also authorized for common use by coast and ship stations for single-sideband radiotelephony on a simplex basis for call and reply purposes, provided that the peak envelope power of such stations does not exceed 1 kW. The use of these frequencies for working purposes is not permitted (see also No. **52.221.1**). (WRC-07)

SUP COM4/380/48 (B17/404/54)

SUP COM4/380/50 (B17/404/56)

52.235

MOD COM4/380/51 (B17/404/57)

**52.236** 3) Any one of the channels designated in Appendix **18** for public correspondence may be used as a calling channel if an administration so desires. Such use shall be indicated in the List of Coast Stations and Special Service Stations (List IV). (WRC-07)

ADD COM4/296/39 (B9/305/41) (R4/335/56)

**52.241A** 10) The frequency 156.525 MHz is the international distress, safety and calling frequency for the maritime mobile VHF radiotelephone service using digital selective calling (DSC) when using frequencies in the authorized bands between 156 MHz and 174 MHz. (WRC-07)

ADD COM4/296/40 (B9/305/42) (R4/335/57)

**52.241B** 11) All emissions in the band 156.4875-156.5625 MHz capable of causing harmful interference to the authorized transmissions of stations of the maritime mobile service on 156.525 MHz are forbidden. (WRC-07)

ADD COM4/296/41 (B9/305/43) (R4/335/58)

**52.241C** 12) To facilitate the reception of distress calls and distress traffic, all transmissions on 156.525 MHz shall be kept to a minimum. (WRC-07)

MOD COM4/296/42 (B9/305/44) (R4/335/59)

**52.242** § 102 1) A coast station open to the international public correspondence service should, during its hours of service, maintain watch on its receiving frequency or frequencies indicated in the List of Coast Stations and Special Service Stations. (WRC-07)

MOD COM4/380/52 (B17/404/58)

**52.247** § 103 A coast station in the port operations service in an area where 156.8 MHz is being used for distress, urgency or safety shall, during its working hours, keep an additional watch on 156.6 MHz or another port operations frequency indicated in heavy type in the List of Coast Stations and Special Service Stations (List IV). (WRC-07)

MOD COM4/380/53 (B17/404/59)

**52.248** § 104 A coast station in the ship movement service in an area where 156.8 MHz is being used for distress, urgency and safety shall, during its working hours, keep an additional watch on the ship movement frequencies indicated in heavy type in the List of Coast Stations and Special Service Stations (List IV). (WRC-07)

## Selective calling

MOD COM4/332/174 (B13/347/168) (R7/411/207)

**54.2** 2) Selective calling is carried out using a digital selective calling system which shall be in accordance with Recommendation ITU-R M.541-9, and may be in accordance with the most recent version of Recommendation ITU-R M.493. (WRC-07)

# Morse radiotelegraphy

MOD COM4/332/175 (B13/347/169) (R7/411/208)

**55.1** The recommended procedure for conducting Morse radiotelegraph communications is detailed in the most recent version of Recommendation ITU-R M.1170. (WRC-07)

### Narrow-band direct-printing telegraphy

MOD COM4/380/54 (B17/404/60)

**56.2** § 2 The procedures specified in Recommendation ITU-R M.492-6 shall be employed except in cases of distress, urgency, or safety, in which case alternate or non-standard procedures may be used. (WRC-07)

MOD COM4/332/176 (B13/347/170) (R7/411/209)

**56.6** § 5 The services provided by each station open to public correspondence shall be indicated in the List of Coast Stations and Special Service Stations (List IV) and in the List of Ship Stations and Maritime Mobile Service Identity Assignments (List V), together with information on charging. (WRC-07)

### Radiotelephony

MOD COM4/296/43 (B9/305/45) (R4/335/60)

**57.1** § 1 The procedure detailed in Recommendation ITU-R M.1171 shall be applicable to radiotelephone stations, except in cases of distress, urgency or safety. (WRC-07)

MOD COM4/296/44 (B9/305/46) (R4/335/61)

**57.8** § 4 Calling, and signals preparatory to traffic, shall not exceed one minute when made on the carrier frequency 2182 kHz or on 156.8 MHz, except in cases of distress, urgency or safety. (WRC-07)

### Entry into force and provisional application of the Radio Regulations (WRC-2000)

**59.1** These Regulations, which complement the provisions of the Constitution and Convention of the International Telecommunication Union, and as revised and contained in the Final Acts of WRC-95, WRC-97, WRC-2000, WRC-03, and WRC-07, shall be applied, pursuant to Article 54 of the Constitution, on the following basis. (WRC-07)

**59.2** The provisions of these Regulations, as revised by WRC-95, concerning new or modified frequency allocations (including any new or modified conditions applying to existing allocations) and the related provisions of Articles **S21**<sup>\*</sup> and **S22**<sup>\*</sup>, and Appendix **S4**<sup>\*</sup>, apply provisionally as of 1 January 1997.

**59.3** The other provisions of these Regulations, as revised by WRC-95 and WRC-97, apply provisionally as of 1 January 1999, with the following exceptions: (WRC-2000)

**59.4** – the revised provisions for which other effective dates of application are stipulated in Resolutions:

49 (WRC-97), 51 (WRC-97), 52 (WRC-97)\*\*, 54 (WRC-97)\*\*, 130 (WRC-97)\*\*, 533 (WRC-97), 534 (WRC-97)\*\* and 538 (WRC-97)\*\*.

**59.5** The other provisions of these Regulations, as revised by WRC-2000, shall enter into force on 1 January 2002, with the following exceptions: (WRC-2000)

**59.6** – the revised provisions for which other effective dates of application are stipulated in Resolutions:

49 (Rev.WRC-2000), 51 (Rev.WRC-2000), 53 (Rev.WRC-2000)\*\*\*, 55 (WRC-2000), 56 (WRC-2000), 58 (WRC-2000), 59 (WRC-2000)\*\*\*, 77 (WRC-2000)\*\*\*, 84 (WRC-2000)\*\*\*, 122 (Rev.WRC-2000), 128 (Rev.WRC-2000)\*\*\*, 533 (Rev.WRC-2000), 539 (WRC-2000), 540 (WRC-2000)\*\*\*, 541 (WRC-2000)\*\*\*, 542 (WRC-2000)\*\*\*, 604 (WRC-2000)\*\*\* and 605 (WRC-2000)\*\*\*. (WRC-2000)

**59.7** The other provisions of these Regulations, as revised by WRC-03, shall enter into force on 1 January 2005, with the following exceptions: (WRC-03)

<sup>\*</sup> *Note by the Secretariat:* In view of the changes in the numbering scheme, these references correspond now to Articles **21** and **22**, and to Appendix **4**, as appropriate.

<sup>\*\*</sup> Note by the Secretariat: This Resolution was abrogated by WRC-2000.

<sup>\*\*\*</sup> Note by the Secretariat: This Resolution was abrogated by WRC-03.

**59.8** – the revised provisions for which other effective dates of application are stipulated in Resolutions:

56 (Rev.WRC-03)\*\*\*\*, 85 (WRC-03), 87 (WRC-03)\*\*\*\*, 96 (WRC-03)\*\*\*\*, 122 (Rev.WRC-03), 142 (WRC-03), 145 (WRC-03), 146 (WRC-03)\*\*\*\*, 221 (Rev.WRC-03), 413 (WRC-03), 539 (Rev.WRC-03), 546 (WRC-03), 743 (WRC-03) and 902 (WRC-03). (WRC-07)

### ADD

**59.9** The other provisions of these Regulations, as revised by WRC-07, shall enter into force on 1 January 2009, with the following exceptions: (WRC-07)

### ADD

**59.10** – the revised provisions for which other effective dates of application are stipulated in Resolutions:

55 (Rev.WRC-07), 97 (WRC-07), 149 (WRC-07), 355 (WRC-07) and 905 (WRC-07). (WRC-07)

<sup>\*\*\*\*</sup> Note by the Secretariat: This Resolution was abrogated by WRC-07.

# APPENDICES

# PAGE LAISSEE EN BLANC INTENTIONNELLEMENT

# PAGE INTENTIONALLY LEFT BLANK

### APPENDIX 1 (Rev.WRC-07)

### Classification of emissions and necessary bandwidths

(See Article 2)

§1 1) ...

2) Formulae and examples of emissions designated in accordance with this Appendix are given in Recommendation ITU-R SM.1138-1. Further examples may be provided in other ITU-R Recommendations. These examples may also be published in the Preface to the International Frequency List. (WRC-07)

#### Section I - Necessary bandwidth

- § 2 1) ... 2) ... 3) ...
- 3.1) use of the formulae and examples of necessary bandwidths and designation of corresponding emissions given in Recommendation ITU-R SM.1138-1; (WRC-07)

# PAGE LAISSEE EN BLANC INTENTIONNELLEMENT

# PAGE INTENTIONALLY LEFT BLANK

### APPENDIX 4 (Rev.WRC-07)

# Consolidated list and tables of characteristics for use in the application of the procedures of Chapter III

1 The substance of this Appendix is separated into two parts: one concerning data and their use for terrestrial radiocommunication services and another concerning data and their use for space radiocommunication services.

2 Both parts contain a list of characteristics and a table indicating the use of each of the characteristics in specific circumstances.

Annex 1: Characteristics of stations in the terrestrial services

Annex 2: Characteristics of satellite networks, earth stations or radio astronomy stations.

SUP COM6/398/2 (B21/415/2)

### ANNEX 1A

# List of characteristics of stations in the terrestrial services<sup>1</sup>

SUP COM6/398/3 (B21/415/3)

### ANNEX 1B

## Table of characteristics to be submitted for stations in the terrestrial services (WRC-2000)

122

### ANNEX 1

### Characteristics of stations in the terrestrial services<sup>1</sup>

In application of Appendix **4** there are many cases when the data requirements involve the use of standard symbols in submissions to the Radiocommunication Bureau. These standard symbols may be found in the Preface to the BR International Frequency Information Circular (BR IFIC) (Terrestrial Services). In the Tables, this is referred to simply as "the Preface". Also additional information may be found in the guidelines published on the Bureau's website.

#### Key to the symbols used in Annex 1

| Х | Mandatory information                                                                   |
|---|-----------------------------------------------------------------------------------------|
| + | Mandatory under the conditions specified in column 3 of Table 1 and column 2 of Table 2 |
| 0 | Optional information                                                                    |
| С | Mandatory if used as a basis to effect coordination with another administration         |
|   | The data item is not applicable to the corresponding notice                             |

#### **Reading Appendix 4 Tables 1 and 2**

The rules used to link the sign with the text are based on the Table column headings covering specific procedures, services and frequency bands.

1 If any data item has the indication "+", it shows that the data item is subject to a mandatory requirement under specific conditions. If these conditions are not met, the corresponding item is not applicable unless otherwise specified. These conditions are listed after the data item name and are normally presented as shown below.

<sup>&</sup>lt;sup>1</sup> The Radiocommunication Bureau shall develop and keep up-to-date forms of notice to meet fully the statutory provisions of this Appendix and related decisions of future conferences. Additional information on the items listed in this Annex together with an explanation of the symbols is to be found in the Preface to the BR IFIC (Terrestrial Services).

| 1.5.2 1B | the reference frequency, as defined in Article 1  |  | + | + | <br>1B |  |
|----------|---------------------------------------------------|--|---|---|--------|--|
|          | Required if the modulation envelope is asymmetric |  |   |   |        |  |

"In the case of", followed by a reference to the column heading is used, as shown below, when the associated conditions are different for individual columns, or if the indication is not the same across all applicable columns.

| 7.1 | 7A | the class of emission                                                                                                     | + | Х | 7A |
|-----|----|---------------------------------------------------------------------------------------------------------------------------|---|---|----|
|     |    | In the case of a VHF/UHF broadcasting station, required for assignments subject to § 5.1.3 of the GE06 Regional Agreement |   |   |    |

3 A subheading limits the range of procedures, services or frequency bands applicable under a Table column heading. Unless further specific conditions apply, the data items grouped under that subheading have an "X" as the conditional nature is shown in the subheading title.

| 1.4.3   |     | For assignments in the bands and services governed by the Geneva 06<br>Regional Agreement only |          |     |
|---------|-----|------------------------------------------------------------------------------------------------|----------|-----|
| 000     |     |                                                                                                | <u> </u> |     |
| 1.4.3.4 | DAC | the digital broadcasting assignment code                                                       | X        | DAC |

### Footnotes to Tables 1 and 2

1 The most recent version of Recommendation ITU-R SF.675 should be used to the extent applicable in calculating the maximum power density per Hz.

123

## Table 1

### Characteristics for terrestrial services

| Column No. | ttem identifier | Notice related to<br>Description of data items and requirements                                                                                                                                                                                                                                                                                                                                                                                                                                                                   |
|------------|-----------------|-----------------------------------------------------------------------------------------------------------------------------------------------------------------------------------------------------------------------------------------------------------------------------------------------------------------------------------------------------------------------------------------------------------------------------------------------------------------------------------------------------------------------------------|
| 1          | _               | GENERAL INFORMATION AND FREQUENCY CHARACTERISTICS                                                                                                                                                                                                                                                                                                                                                                                                                                                                                 |
| 1.1        | В               | the symbol of the notifying administration (see the Preface)                                                                                                                                                                                                                                                                                                                                                                                                                                                                      |
| 1.2        | D               | the provision code of the Radio Regulations under which the notice has been submitted                                                                                                                                                                                                                                                                                                                                                                                                                                             |
| 1.3        | E               | the resubmission indicator<br>In the case of a VHF/UHF broadcasting station, or a typical transmitting station, required<br>for an assignment subject to the GE06 Regional Agreement if the notice is resubmitted in<br>the application of Article <b>11</b><br>In the case of a transmitting station, or a receiving land station, required for an<br>assignment subject to the GE06 Regional Agreement or Nos. <b>9.16</b> , <b>9.18</b> or <b>9.19</b> if the<br>notice is resubmitted in the application of Article <b>11</b> |
| 1.4        |                 | Assignment and allotment identification information                                                                                                                                                                                                                                                                                                                                                                                                                                                                               |
| 1.4.1      | SYNC            | the identification symbols for the synchronized, or single-frequency, network<br>In the case of a VHF/UHF broadcasting station, required for a digital broadcasting<br>assignment in a synchronized or single frequency network subject to the GE06 Regional<br>Agreement<br>In the case of an LF/MF broadcasting station, required for an assignment in a<br>synchronized or single frequency network                                                                                                                            |
| 1.4.2      | ID1             | the unique identification code given by the administration to the assignment or allotment<br>Required for assignments subject to the GE06 Regional Agreement, and optional for<br>assignments not subject to this Agreement                                                                                                                                                                                                                                                                                                       |
| 1.4.3      |                 | For assignments in the bands and services governed by the GE06 Regional                                                                                                                                                                                                                                                                                                                                                                                                                                                           |
| 1.4.3.1    | ID2             | Agreement only:<br>the unique identification code given by the administration for the associated allotment<br>Required for a digital broadcasting assignment linked to an allotment, or converted<br>from an allotment, within the GE06 Plan                                                                                                                                                                                                                                                                                      |
| 1.4.3.2    | ID3             | the unique identification code given by the administration to the digital broadcasting Plan<br>entry for which § 5.1.3 of the GE06 Agreement is to be applied<br>Required if the notified assignment is to be operated under the mask of a digital<br>broadcasting Plan entry in accordance with § 5.1.3 of the GE06 Regional Agreement                                                                                                                                                                                           |
| 1.4.3.3    | DEC             | the digital broadcasting plan entry code that identifies the category of Plan entry to which<br>the assignment belongs                                                                                                                                                                                                                                                                                                                                                                                                            |
| 1.4.3.4    | DAC             | the digital broadcasting assignment code                                                                                                                                                                                                                                                                                                                                                                                                                                                                                          |

| Broadcasting (sound and television) stations in<br>the VHF/UHF bands up to 960 MHz, for the<br>application of No. 11.2 and No. 9.21 | Broadcasting (sound) stations in the LF/MF bands, for the application of No. 11.2 | Transmitting stations (except broadcasting<br>stations in the planned LF/MF bands, in the HF<br>bands governed by Article 12, and in the<br>VHF/UHF bands up to 960 MHZ), for the<br>application of No. 11.2 and No. 9.21 | Receiving land stations, for the application of No. 11.9 and No. 9.21 | Typical transmitting stations, for the application<br>of No. 11.17 | Marttime mobile frequency allotment, for the application of plan modification under Appendix 25 (Nos. 25/1.1.1, 25/1.1.2, 25/1.25) | Broadcasting stations in the HF bands, for the application of No. 12.16 | Item identifier |
|-------------------------------------------------------------------------------------------------------------------------------------|-----------------------------------------------------------------------------------|---------------------------------------------------------------------------------------------------------------------------------------------------------------------------------------------------------------------------|-----------------------------------------------------------------------|--------------------------------------------------------------------|------------------------------------------------------------------------------------------------------------------------------------|-------------------------------------------------------------------------|-----------------|
| X                                                                                                                                   | X                                                                                 | X                                                                                                                                                                                                                         | X                                                                     | X                                                                  | X                                                                                                                                  | X                                                                       | в               |
| X<br>X                                                                                                                              | X<br>X                                                                            | X<br>X                                                                                                                                                                                                                    | X<br>X                                                                | X<br>X                                                             | X<br>X                                                                                                                             | X<br>X                                                                  | D               |
| +                                                                                                                                   |                                                                                   | +                                                                                                                                                                                                                         | +                                                                     | +                                                                  |                                                                                                                                    |                                                                         | E               |
| +                                                                                                                                   | +                                                                                 |                                                                                                                                                                                                                           |                                                                       |                                                                    |                                                                                                                                    |                                                                         | SYNC            |
| +                                                                                                                                   | 0                                                                                 | +                                                                                                                                                                                                                         | +                                                                     | +                                                                  | 0                                                                                                                                  |                                                                         | ID1             |
| +                                                                                                                                   |                                                                                   |                                                                                                                                                                                                                           |                                                                       |                                                                    |                                                                                                                                    |                                                                         | ID2             |
| +                                                                                                                                   |                                                                                   | +                                                                                                                                                                                                                         | +                                                                     |                                                                    |                                                                                                                                    |                                                                         | ID3             |
| х                                                                                                                                   |                                                                                   |                                                                                                                                                                                                                           |                                                                       |                                                                    |                                                                                                                                    |                                                                         | DEC             |
| x                                                                                                                                   |                                                                                   |                                                                                                                                                                                                                           |                                                                       |                                                                    |                                                                                                                                    |                                                                         | DAC             |

| Column No. | Item identifier | Notice related to<br>Description of data items and requirements                                                                                                                                                                                                                                                                                                                                                                        |
|------------|-----------------|----------------------------------------------------------------------------------------------------------------------------------------------------------------------------------------------------------------------------------------------------------------------------------------------------------------------------------------------------------------------------------------------------------------------------------------|
|            |                 |                                                                                                                                                                                                                                                                                                                                                                                                                                        |
| 1.5        |                 | Frequency information                                                                                                                                                                                                                                                                                                                                                                                                                  |
| 1.5.1      | 1A              | the assigned frequency, as defined in Article 1<br>In the case of a transmitting station, required for all services, except adaptive systems in<br>the fixed or mobile service operating in the bands between 300 kHz and 28 MHz (see<br>also Resolution <b>729 (Rev.WRC-07))</b><br>In the case of an HF broadcasting station under Article <b>12</b> , required if neither the<br>preferred band nor reference frequency is provided |
| 1.5.2      | 1B              | the reference frequency, as defined in Article 1<br>Required if the modulation envelope is asymmetric                                                                                                                                                                                                                                                                                                                                  |
| 1.5.3      | 1G              | the alternative frequency                                                                                                                                                                                                                                                                                                                                                                                                              |
| 1.5.4      | 1X              | the channel number of the proposed or allotted channel<br>Required for submissions in accordance with Nos. 25/1.1.1, 25/1.1.2 or 25/1.25 of<br>Appendix 25 if the assistance of the Bureau is not requested under No. 25/1.3.1 of<br>Appendix 25                                                                                                                                                                                       |
| 1.5.5      | 1Y              | the channel number of the alternative proposed channel                                                                                                                                                                                                                                                                                                                                                                                 |
| 1.5.6      | 1Z              | the channel number of the channel to be replaced<br>Required if the administration needs to replace its existing allotted channel                                                                                                                                                                                                                                                                                                      |
| 1.5.7      | 1AA             | the lower limit of the usable frequency range within which the carrier and the bandwidth of the emission will be located<br>Required for adaptive systems in the fixed or mobile service operating in the bands<br>between 300 kHz and 28 MHz (see also Resolution <b>729 (Rev.WRC-07</b> ))                                                                                                                                           |
| 1.5.8      | 1AB             | the upper limit of the usable frequency range within which the carrier and the bandwidth of the emission will be located Required for adaptive systems in the fixed or mobile service operating in the bands between 300 kHz and 28 MHz (see also Resolution <b>729 (Rev.WRC-07)</b> )                                                                                                                                                 |
| 1.5.9      | 1C              | the preferred band, in MHz<br>In the case of maritime mobile frequency allotment, required if the assistance of the<br>Bureau is requested under No. 25/1.3.1 of Appendix 25<br>In the case of an HF broadcasting station under Article 12, required for notices if<br>assistance is requested in accordance with No. 7.6                                                                                                              |
| 1.5.10     |                 | For digital broadcasting (except assignments subject to § 5.1.3 of the GE06 Regional<br>Agreement):                                                                                                                                                                                                                                                                                                                                    |
| 1.5.10.1   | 1EO             | the frequency offset, in kHz<br>Required for an assignment subject to the GE06 Regional Agreement if the centre<br>frequency of the emission is offset from the assigned frequency, and optional for<br>assignments not subject to this Agreement                                                                                                                                                                                      |

| Broadcasting (sound and television) stations in<br>the VHF/UHF bands up to 960 MHz, for the<br>application of No. 11.2 and No. 9.21 | Broadcasting (sound) stations in the LF/MF bands, for the application of No. 11.2 | Transmitting stations (except broadcasting<br>stations in the planned LFMF bands, in the HF<br>bands governed by Article 12, and in the<br>VHF/UHF bands up to 960 MH2), for the<br>application of No. 11.2 and No. 9.21 | Receiving land stations, for the application of No. 9.21 | Typical transmitting stations, for the application of No. 11.17 | Martitime mobile frequency allotment, for the application of plan modification under Appendix 25 (Nos. 25/1.1.1, 25/1.1.2) | Broadcasting stations in the HF bands, for the application of No. 12.16 | Item identifier |
|-------------------------------------------------------------------------------------------------------------------------------------|-----------------------------------------------------------------------------------|--------------------------------------------------------------------------------------------------------------------------------------------------------------------------------------------------------------------------|----------------------------------------------------------|-----------------------------------------------------------------|----------------------------------------------------------------------------------------------------------------------------|-------------------------------------------------------------------------|-----------------|
|                                                                                                                                     |                                                                                   |                                                                                                                                                                                                                          |                                                          |                                                                 |                                                                                                                            |                                                                         | 1A              |
| x                                                                                                                                   | x                                                                                 | +                                                                                                                                                                                                                        | x                                                        | x                                                               |                                                                                                                            | +                                                                       | 14              |
|                                                                                                                                     |                                                                                   | +                                                                                                                                                                                                                        | +                                                        | +                                                               |                                                                                                                            | +                                                                       | 1B              |
|                                                                                                                                     |                                                                                   |                                                                                                                                                                                                                          |                                                          |                                                                 |                                                                                                                            | 0                                                                       | 1G              |
|                                                                                                                                     |                                                                                   |                                                                                                                                                                                                                          |                                                          |                                                                 |                                                                                                                            |                                                                         | 1X              |
|                                                                                                                                     |                                                                                   |                                                                                                                                                                                                                          |                                                          |                                                                 | +                                                                                                                          |                                                                         |                 |
|                                                                                                                                     |                                                                                   |                                                                                                                                                                                                                          |                                                          |                                                                 | 0                                                                                                                          |                                                                         | 1Y              |
|                                                                                                                                     |                                                                                   |                                                                                                                                                                                                                          |                                                          |                                                                 | +                                                                                                                          |                                                                         | 1Z              |
|                                                                                                                                     |                                                                                   | +                                                                                                                                                                                                                        |                                                          |                                                                 |                                                                                                                            |                                                                         | 1AA             |
|                                                                                                                                     |                                                                                   | +                                                                                                                                                                                                                        |                                                          |                                                                 |                                                                                                                            |                                                                         | 1AB             |
|                                                                                                                                     |                                                                                   |                                                                                                                                                                                                                          |                                                          |                                                                 | +                                                                                                                          | +                                                                       | 1C              |
|                                                                                                                                     |                                                                                   |                                                                                                                                                                                                                          |                                                          |                                                                 |                                                                                                                            |                                                                         |                 |
| +                                                                                                                                   |                                                                                   |                                                                                                                                                                                                                          |                                                          |                                                                 |                                                                                                                            |                                                                         | 1EO             |

| Column No. | Item identifier | Notice related to<br>Description of data items and requirements                                                                                                                                                                                                                                                                                                                                                                                                                                                                                                                                |
|------------|-----------------|------------------------------------------------------------------------------------------------------------------------------------------------------------------------------------------------------------------------------------------------------------------------------------------------------------------------------------------------------------------------------------------------------------------------------------------------------------------------------------------------------------------------------------------------------------------------------------------------|
|            |                 |                                                                                                                                                                                                                                                                                                                                                                                                                                                                                                                                                                                                |
| 1.5.11     |                 | For analogue television broadcasting:                                                                                                                                                                                                                                                                                                                                                                                                                                                                                                                                                          |
| 1.5.11.1   | 1E              | the vision carrier frequency offset, in multiples of 1/12 of the line frequency of the television system concerned, expressed by a number (positive or negative)<br>Required if the vision carrier frequency offset, in kHz, (1E1) is not provided for assignments subject to the ST61, GE89 or GE06 Regional Agreements                                                                                                                                                                                                                                                                       |
| 1.5.11.2   | 1E1             | the vision carrier frequency offset, in kHz, expressed by a number (positive or negative)<br>Required if the vision carrier frequency offset, in multiples of 1/12 of the line<br>frequency (1E) is not provided for assignments subject to the ST61, GE89 or GE06<br>Regional Agreements                                                                                                                                                                                                                                                                                                      |
| 1.5.11.3   |                 | For the case where the sound carrier frequency offset is different from the vision<br>carrier frequency offset:                                                                                                                                                                                                                                                                                                                                                                                                                                                                                |
| 1.5.11.3.1 | 1EA             | the sound carrier frequency offset, in multiples of 1/12 of the line frequency of the television system concerned, expressed by a number (positive or negative)<br>Required if the sound carrier frequency offset, in kHz, (1E1A) is not provided for assignments subject to the ST61, GE89 or GE06 Regional Agreements                                                                                                                                                                                                                                                                        |
| 1.5.11.3.2 | 1E1A            | the sound carrier frequency offset, in kHz, expressed by a number (positive or<br>negative)<br>Required if the sound carrier frequency offset, in multiples of 1/12 of the line<br>frequency (1EA) is not provided for assignments subject to the ST61, GE89 or GE06<br>Regional Agreements                                                                                                                                                                                                                                                                                                    |
| 2          |                 | DATE OF OPERATION                                                                                                                                                                                                                                                                                                                                                                                                                                                                                                                                                                              |
| 2.1        | 2C              | the date (actual or foreseen, as appropriate) of bringing the frequency assignment (new or modified) into use                                                                                                                                                                                                                                                                                                                                                                                                                                                                                  |
| 2.2        | 2E              | the date for the end of operation of a frequency assignment<br>In the case of a VHF/UHF broadcasting station, required, in the application of Article <b>11</b> ,<br>when the operation of an assignment is limited to a specific period of time under<br>§ 4.1.5.4 of the GE06 Regional Agreement<br>In the case of a transmitting station, a receiving land station, or a typical transmitting<br>station, required, in the application of Article <b>11</b> , when the operation of an assignment is<br>limited to a specific period of time under § 4.2.5.5 of the GE06 Regional Agreement |
| -          | 2F              | the season of operation code                                                                                                                                                                                                                                                                                                                                                                                                                                                                                                                                                                   |
| 2.4        | 10CA            | the start date for the transmission                                                                                                                                                                                                                                                                                                                                                                                                                                                                                                                                                            |
| 2.5        | 10CB            | the stop date for the transmission                                                                                                                                                                                                                                                                                                                                                                                                                                                                                                                                                             |
| 2.6        | 10CC            | the days of operation for the transmission during the HFBC schedule                                                                                                                                                                                                                                                                                                                                                                                                                                                                                                                            |
| 3          |                 | CALL SIGN AND STATION IDENTIFICATION                                                                                                                                                                                                                                                                                                                                                                                                                                                                                                                                                           |
| 3.1        | 3A1             | the call sign used in accordance with Article <b>19</b><br>In the case of a transmitting station, for the fixed service below 28 MHz, mobile service,<br>meteorological aids service, or standard frequency and time signal service, in the<br>application of Article <b>11</b> , required if the station identification (3A2) is not provided                                                                                                                                                                                                                                                 |

| Broadcasting (sound and television) stations in<br>the VHF/UHF bands up to 960 MHz, for the<br>application of No. 11.2 and No. 9.21 | Broadcasting (sound) stations in the LF/MF<br>bands, for the application of No. 11.2 | Transmitting stations (except broadcasting<br>stations in the planned LF/MF bands, in the HF<br>bands governed by Article 12, and in the<br>VHF/UHF bands up to 960 MH2), for the<br>application of No. 11.2 and No. 9.21 | Receiving land stations, for the application of No. 11.9 and No. 9.21 | Typical transmitting stations, for the application of No. 11.17 | Maritime mobile frequency allotment, for the application of plan modification under Appendix 25 (Nos. 25/1.1.1, 25/1.1.2, 25/1.25) | Broadcasting stations in the HF bands, for the application of No. 12.16 | Item identifier |
|-------------------------------------------------------------------------------------------------------------------------------------|--------------------------------------------------------------------------------------|---------------------------------------------------------------------------------------------------------------------------------------------------------------------------------------------------------------------------|-----------------------------------------------------------------------|-----------------------------------------------------------------|------------------------------------------------------------------------------------------------------------------------------------|-------------------------------------------------------------------------|-----------------|
| +                                                                                                                                   |                                                                                      |                                                                                                                                                                                                                           |                                                                       |                                                                 |                                                                                                                                    |                                                                         | 1E              |
| +                                                                                                                                   |                                                                                      |                                                                                                                                                                                                                           |                                                                       |                                                                 |                                                                                                                                    |                                                                         | 1E1             |
|                                                                                                                                     |                                                                                      |                                                                                                                                                                                                                           |                                                                       |                                                                 |                                                                                                                                    |                                                                         |                 |
| +                                                                                                                                   |                                                                                      |                                                                                                                                                                                                                           |                                                                       |                                                                 |                                                                                                                                    |                                                                         | 1EA             |
| +                                                                                                                                   |                                                                                      |                                                                                                                                                                                                                           |                                                                       |                                                                 |                                                                                                                                    |                                                                         | 1E1A            |
|                                                                                                                                     |                                                                                      |                                                                                                                                                                                                                           | r                                                                     |                                                                 |                                                                                                                                    | 1                                                                       |                 |
| X                                                                                                                                   | X                                                                                    | X                                                                                                                                                                                                                         | Х                                                                     | X                                                               | X                                                                                                                                  |                                                                         | 2C              |
| +                                                                                                                                   |                                                                                      | +                                                                                                                                                                                                                         | +                                                                     | +                                                               |                                                                                                                                    |                                                                         | 2E              |
|                                                                                                                                     |                                                                                      |                                                                                                                                                                                                                           |                                                                       |                                                                 |                                                                                                                                    | X                                                                       | 2F              |
|                                                                                                                                     |                                                                                      |                                                                                                                                                                                                                           |                                                                       |                                                                 |                                                                                                                                    | X<br>X<br>X<br>X                                                        | 10CA<br>10CB    |
|                                                                                                                                     |                                                                                      |                                                                                                                                                                                                                           |                                                                       |                                                                 |                                                                                                                                    | x                                                                       | 10CC            |
|                                                                                                                                     |                                                                                      |                                                                                                                                                                                                                           |                                                                       | l                                                               |                                                                                                                                    |                                                                         |                 |
| ο                                                                                                                                   | ο                                                                                    | +                                                                                                                                                                                                                         |                                                                       |                                                                 |                                                                                                                                    | 0                                                                       | 3A1             |

|            | 5              |                                                                                                                                   |
|------------|----------------|-----------------------------------------------------------------------------------------------------------------------------------|
| Column No. | tem identifier | Notice related to                                                                                                                 |
| Ē          | len l          |                                                                                                                                   |
| l l        | 2              |                                                                                                                                   |
| ŭ          | Iter           |                                                                                                                                   |
|            |                | Description of data items and requirements                                                                                        |
|            |                |                                                                                                                                   |
|            |                |                                                                                                                                   |
|            |                |                                                                                                                                   |
|            |                |                                                                                                                                   |
| 3.2        | 3A2            | the station identification used in accordance with Article 19                                                                     |
|            |                | In the case of a transmitting station, for the fixed service below 28 MHz, mobile service,                                        |
|            |                | meteorological aids service, or standard frequency and time signal service, in the                                                |
| 4          |                | application of Article 11, required if the call sign (3A1) is not provided LOCATION OF THE TRANSMITTING ANTENNA(S)                |
| -<br>4.1   | 4A             | · · · · · · · · · · · · · · · · · · ·                                                                                             |
| 4.1<br>4.2 | 4A             | the name of the locality by which the transmitting station is known or in which it is situated                                    |
| 4.2        | 444            | the name of the location of the intended coast station<br>Required for submissions in accordance with No. 25/1.1.1 of Appendix 25 |
| 4.3        | 4B             | the code of the geographical area in which the transmitting station is located (see the                                           |
|            | 1.2            | Preface)                                                                                                                          |
| 4.4        | 4C             | the geographical coordinates of the transmitter site                                                                              |
|            |                | Latitude and longitude are provided in degrees, minutes and seconds                                                               |
| 4.5        | 4CA            | the geographical coordinates of the intended coast station                                                                        |
|            |                | Latitude and longitude are provided in degrees, minutes and seconds                                                               |
|            | _              | Required for submissions in accordance with No. 25/1.1.1 of Appendix 25                                                           |
| 4.6        | 4H             | HFBC site code                                                                                                                    |
|            |                | Note – The code is assigned by the Bureau prior to commencement of the Article 12                                                 |
|            |                | procedure and represents the location of the station, its geographical area and                                                   |
| 4.7        |                | geographical coordinates For an area in which transmitting stations operate:                                                      |
|            |                |                                                                                                                                   |
| 4.7.1      | 4CC            | the geographical coordinates of the centre of the circular zone, in which mobile transmitting                                     |
|            |                | stations associated with a receiving land station, or a typical transmitting station are                                          |
|            |                | operating<br>Latitude and longitude are provided in degrees, minutes and seconds                                                  |
|            |                | In the case of a receiving land station, required:                                                                                |
|            |                | - for the maritime radionavigation service; and                                                                                   |
|            |                | - for other services if the code of a geographical area or standard defined area (4E) is                                          |
|            |                | not provided                                                                                                                      |
|            |                | In the case of a typical transmitting station, required if a geographical area or standard                                        |
|            |                | defined area (4E) is not provided                                                                                                 |
| 4.7.2      | 4D             | the nominal radius, in km, of the circular zone, in which mobile transmitting stations                                            |
| I I        |                | associated with a receiving land station, or a typical transmitting station are operating                                         |
|            |                | In the case of a receiving land station, required:                                                                                |
| L          | 1              | - for the maritime radionavigation service; and                                                                                   |
|            |                | - for other services if the code of a geographical area or standard defined area (4E) is                                          |
| I I        |                | not provided                                                                                                                      |
|            |                | In the case of a typical transmitting station, required if a geographical area or standard defined area (4E) is not provided      |
|            |                |                                                                                                                                   |

| Broadcasting (sound and television) stations in<br>the VHF/UHF bands up to 960 MHz, for the<br>application of No. 11.2 and No. 9.21 | Broadcasting (sound) stations in the LF/MF bands, for the application of No. 11.2 | Transmitting stations (except broadcasting<br>stations in the planned LF/MF bands, in the HF<br>bands governed by Article 12, and in the<br>VHF/UHF bands up to 960 MHz), for the<br>application of No. 11.2 and No. 9.21 | Receiving land stations, for the application of No. 9.21 No. 11.9 and No. 9.21 | Typical transmitting stations, for the application of No. 11.17 | Maritime mobile frequency allotment, for the application of plan modification under Appendix 25 (Nos. 25/1.1.1, 25/1.1.2, 25/1.25) | Broadcasting stations in the HF bands, for the application of No. 12.16 | ltem identifier |
|-------------------------------------------------------------------------------------------------------------------------------------|-----------------------------------------------------------------------------------|---------------------------------------------------------------------------------------------------------------------------------------------------------------------------------------------------------------------------|--------------------------------------------------------------------------------|-----------------------------------------------------------------|------------------------------------------------------------------------------------------------------------------------------------|-------------------------------------------------------------------------|-----------------|
| о                                                                                                                                   | о                                                                                 | +                                                                                                                                                                                                                         |                                                                                |                                                                 |                                                                                                                                    | ο                                                                       | 3A2             |
|                                                                                                                                     |                                                                                   |                                                                                                                                                                                                                           |                                                                                |                                                                 |                                                                                                                                    | •                                                                       |                 |
| Х                                                                                                                                   | X                                                                                 | Х                                                                                                                                                                                                                         |                                                                                |                                                                 |                                                                                                                                    |                                                                         | 4A<br>4AA       |
|                                                                                                                                     |                                                                                   |                                                                                                                                                                                                                           |                                                                                |                                                                 | +                                                                                                                                  |                                                                         |                 |
| x                                                                                                                                   | х                                                                                 | x                                                                                                                                                                                                                         |                                                                                |                                                                 |                                                                                                                                    |                                                                         | 4B              |
| x                                                                                                                                   | х                                                                                 | х                                                                                                                                                                                                                         |                                                                                |                                                                 |                                                                                                                                    |                                                                         | 4C              |
|                                                                                                                                     |                                                                                   |                                                                                                                                                                                                                           |                                                                                |                                                                 | +                                                                                                                                  |                                                                         | 4CA             |
|                                                                                                                                     |                                                                                   |                                                                                                                                                                                                                           |                                                                                |                                                                 |                                                                                                                                    | x                                                                       | 4H              |
|                                                                                                                                     |                                                                                   |                                                                                                                                                                                                                           |                                                                                |                                                                 |                                                                                                                                    |                                                                         |                 |
|                                                                                                                                     |                                                                                   |                                                                                                                                                                                                                           | +                                                                              | +                                                               |                                                                                                                                    |                                                                         | 4CC             |
|                                                                                                                                     |                                                                                   |                                                                                                                                                                                                                           | +                                                                              | +                                                               |                                                                                                                                    |                                                                         | 4D              |

| r          | 1              |                                                                                                                                                                                     |
|------------|----------------|-------------------------------------------------------------------------------------------------------------------------------------------------------------------------------------|
|            |                |                                                                                                                                                                                     |
|            |                |                                                                                                                                                                                     |
|            |                |                                                                                                                                                                                     |
| Ś          | lifier         | Notice related to                                                                                                                                                                   |
| Column No. | ideni          |                                                                                                                                                                                     |
| Colu       | tem identifier |                                                                                                                                                                                     |
|            | -              | Description of data items and requirements                                                                                                                                          |
|            |                |                                                                                                                                                                                     |
|            |                |                                                                                                                                                                                     |
| 4.7.3      | 4E             | the ends of the geographical area or standard defined area (see the Bratasa)                                                                                                        |
| 4.7.3      | * <b>C</b>     | the code of the geographical area or standard defined area (see the Preface)<br><i>Note</i> – The standard defined area for a receiving land station in the maritime mobile         |
|            |                | service may be a maritime zone. The standard defined area for a maritime mobile                                                                                                     |
|            |                | frequency allotment is the allotment area<br>In the case of a receiving land station, for all services, except the maritime                                                         |
|            |                | radionavigation service, required if a circular zone (4CC and 4D) is not provided                                                                                                   |
|            |                | In the case of a typical transmitting station, required if a circular zone (4CC and 4D) is<br>not provided                                                                          |
| 4.8        | 4G             | the ground conductivity                                                                                                                                                             |
| 5          |                | Required for an assignment subject to the GE75 Regional Agreement LOCATION OF THE RECEIVING ANTENNA(S)                                                                              |
| 5<br>5.1   | 5A             | the name of the locality by which the receiving station is known or in which it is situated                                                                                         |
|            |                | In the case of a transmitting station, required for an associated receiving station in the                                                                                          |
|            |                | fixed service if the geographical coordinates of a given reception zone (5CA) are not<br>provided                                                                                   |
| 5.2        | 5B             | the code of the geographical area in which the receiving station(s) is located (see the                                                                                             |
|            |                | Preface)                                                                                                                                                                            |
|            |                | In the case of a transmitting station, required for an associated receiving station in the<br>fixed service if the geographical coordinates of a given reception zone (5CA) are not |
|            |                | provided                                                                                                                                                                            |
| 5.3        | 5C             | the geographical coordinates of the site of the receiving station<br>Latitude and longitude are provided in degrees, minutes and seconds                                            |
|            |                | In the case of a transmitting station, required for an associated receiving station in the                                                                                          |
|            |                | fixed service if the geographical coordinates of a given reception zone (5CA) are not                                                                                               |
| 5.4        |                | provided For an area in which receiving stations operate:                                                                                                                           |
| 5.4.1      | 5CA            | the geographical coordinates of a given reception zone                                                                                                                              |
|            |                | A minimum of 3 geographical coordinates are to be provided. All geographical                                                                                                        |
|            |                | coordinates (latitude and longitude) are provided in degrees, minutes and seconds<br>For an associated receiving station in the fixed service, required if the name of the          |
|            |                | locality (5A), geographical area (5B) and geographical coordinates (5C) are not provided                                                                                            |
|            |                | For all other services, except where the assignment is subject to the GE06 Agreement,                                                                                               |
|            |                | required if neither a circular area (5E and 5F) nor a geographical area or standard<br>defined area of reception (5D) is provided                                                   |
|            | L              | עבווויבע מובמ טו ובטבאווטוו (שט) וא אוטאועבע                                                                                                                                        |

| The identifier |
|----------------|
| 4E             |
|                |
| 4G             |
| 1              |
| 5A             |
| 5B             |
| 5C             |
| 5CA            |
|                |

|            | 1             |                                                                                                                                                                      |
|------------|---------------|----------------------------------------------------------------------------------------------------------------------------------------------------------------------|
|            |               |                                                                                                                                                                      |
|            |               |                                                                                                                                                                      |
|            |               |                                                                                                                                                                      |
|            |               |                                                                                                                                                                      |
| ÷          | ē             | Nation related to                                                                                                                                                    |
| Column No. | tem identifie | Notice related to                                                                                                                                                    |
| Ē          | der           |                                                                                                                                                                      |
|            | Ē             |                                                                                                                                                                      |
| 0          | ¥             |                                                                                                                                                                      |
|            |               | Description of data items and requirements                                                                                                                           |
|            |               |                                                                                                                                                                      |
|            |               |                                                                                                                                                                      |
|            |               |                                                                                                                                                                      |
| 5.4.2      | 5D            | the code of the geographical area or standard defined area of reception (see the Preface)                                                                            |
|            |               | Note – The standard defined area of a transmitting station may be represented by a                                                                                   |
|            |               | maritime zone or aeronautical zone. The standard defined area of a maritime mobile                                                                                   |
|            |               | frequency allotment is a maritime zone. The standard defined area of an HF                                                                                           |
|            |               | broadcasting station subject to Article 12 is represented by a CIRAF zone                                                                                            |
|            |               | In the case of a transmitting station, except transmitting stations in the fixed service,                                                                            |
|            |               | maritime radionavigation service, aeronautical radionavigation service subject to the                                                                                |
|            |               | GE85-MM-R1 Regional Agreement or the maritime mobile service subject to the                                                                                          |
|            |               | GE85–MM-R1 Regional Agreement, required if neither a circular receiving area (5E<br>and 5F) nor geographical coordinates of a given reception zone (5CA) is provided |
| 5.4.3      | 5E            | the geographical coordinates of the centre of the circular receiving area                                                                                            |
| 5.4.5      |               | Latitude and longitude are provided in degrees, minutes and seconds                                                                                                  |
|            |               | Required:                                                                                                                                                            |
|            |               | - for the maritime radionavigation service, aeronautical radionavigation service subject                                                                             |
|            |               | to the GE85-MM-R1 Regional Agreement or the maritime mobile service subject to the                                                                                   |
|            |               | GE85-MM-R1 Regional Agreement; and                                                                                                                                   |
|            |               | - for all other services, except the fixed service, if neither a geographical area or                                                                                |
|            |               | standard defined area of reception (5D) nor the geographical coordinates of a given                                                                                  |
| 5.4.4      | 5F            | reception zone (5CA) is provided<br>the radius, in km, of the circular receiving area                                                                                |
|            | <b>[</b>      | Required:                                                                                                                                                            |
|            |               | - for the maritime radionavigation service, aeronautical radionavigation service subject to                                                                          |
|            |               | the GE85-MM-R1 Regional Agreement or the maritime mobile service subject to the                                                                                      |
|            |               | GE85-MM-R1 Regional Agreement; and                                                                                                                                   |
|            |               | - for all other services, except the fixed service, if neither the geographical area or                                                                              |
|            |               | standard defined area of reception (5D) nor the geographical coordinates of a given                                                                                  |
| 5.5        | 5G            | reception zone (5CA) is provided<br>the maximum length of the circuit, in km, for non-circular receiving areas                                                       |
| 5.5        | 100           | Stations in the HF bands only                                                                                                                                        |
| 6          |               | CLASS OF STATION AND NATURE OF SERVICE                                                                                                                               |
| 6.1        | 6A            | the class of station, using the symbols from the Preface                                                                                                             |
| 6.2        | 6B            | the nature of service, using the symbols from the Preface                                                                                                            |
|            | ľ             | In the case of a transmitting station, required for all services, except the broadcasting                                                                            |
|            |               | service                                                                                                                                                              |
| 7          |               | CLASS OF EMISSION AND NECESSARY BANDWIDTH                                                                                                                            |
|            |               | (in accordance with Article 2 and Appendix 1)                                                                                                                        |
| 7.1        | 7A            | the class of emission                                                                                                                                                |
|            |               | In the case of a VHF/UHF broadcasting station, required for assignments subject to                                                                                   |
| 7.2        | 7AB           | § 5.1.3 of the GE06 Regional Agreement<br>the necessary bandwidth                                                                                                    |
| 1.2        | (***          | In the case of a VHF/UHF broadcasting station, required for analogue sound                                                                                           |
|            |               | broadcasting assignments and for assignments subject to § 5.1.3 of the GE06 Regional                                                                                 |
|            |               | Agreement                                                                                                                                                            |
|            |               | 5                                                                                                                                                                    |

| Broadcasting (sound and television) stations in<br>the VHF/UHF bands up to 960 MHz, for the<br>application of No. 11.2 and No. 9.21 | Broadcasting (sound) stations in the LF/MF<br>bands, for the application of No. 11.2 | Transmitting stations (except broadcasting<br>stations in the planned LFMF bands, in the HF<br>bands governed by Article 12, and in the<br>VHF/UHF bands up to 960 MH2, for the<br>application of No. 11.2 and No. 9.21 | Receiving land stations, for the application of No. 11.9 and No. 9.21 | Typical transmitting stations, for the application of No. 11.17 | Maritime mobile frequency allotment, for the application of plan modification under Appendix 25 (Nos. 25/1.1.1, 25/1.1.2, 25/1.25) | Broadcasting stations in the HF bands, for the application of No. 12.16 | ltem identifier |
|-------------------------------------------------------------------------------------------------------------------------------------|--------------------------------------------------------------------------------------|-------------------------------------------------------------------------------------------------------------------------------------------------------------------------------------------------------------------------|-----------------------------------------------------------------------|-----------------------------------------------------------------|------------------------------------------------------------------------------------------------------------------------------------|-------------------------------------------------------------------------|-----------------|
|                                                                                                                                     |                                                                                      | ÷                                                                                                                                                                                                                       |                                                                       |                                                                 | x                                                                                                                                  | x                                                                       | 5D              |
|                                                                                                                                     |                                                                                      | +                                                                                                                                                                                                                       |                                                                       |                                                                 |                                                                                                                                    |                                                                         | 5E              |
|                                                                                                                                     |                                                                                      | ÷                                                                                                                                                                                                                       |                                                                       |                                                                 |                                                                                                                                    |                                                                         | 5F              |
|                                                                                                                                     |                                                                                      | 0                                                                                                                                                                                                                       |                                                                       |                                                                 | 0                                                                                                                                  |                                                                         | 5G              |
| X                                                                                                                                   | X                                                                                    | X                                                                                                                                                                                                                       | X                                                                     | X                                                               | X                                                                                                                                  | Х                                                                       | 6A              |
|                                                                                                                                     |                                                                                      | +                                                                                                                                                                                                                       | x                                                                     | X                                                               | x                                                                                                                                  |                                                                         | 6A<br>6B        |
|                                                                                                                                     |                                                                                      |                                                                                                                                                                                                                         |                                                                       |                                                                 |                                                                                                                                    |                                                                         |                 |
| +                                                                                                                                   | x                                                                                    | x                                                                                                                                                                                                                       | x                                                                     | x                                                               | x                                                                                                                                  |                                                                         | 7A              |
| +                                                                                                                                   | x                                                                                    | х                                                                                                                                                                                                                       | x                                                                     | x                                                               | x                                                                                                                                  | x                                                                       | 7AB             |

| Column No. | tem identifier | Notice related to                                                                                                                                                                                                                                                                                                                                                                                                                                                                                                                                     |
|------------|----------------|-------------------------------------------------------------------------------------------------------------------------------------------------------------------------------------------------------------------------------------------------------------------------------------------------------------------------------------------------------------------------------------------------------------------------------------------------------------------------------------------------------------------------------------------------------|
| ŭ          | Iter           | Description of data items and requirements                                                                                                                                                                                                                                                                                                                                                                                                                                                                                                            |
|            |                |                                                                                                                                                                                                                                                                                                                                                                                                                                                                                                                                                       |
| 7.3        |                | System characteristics:                                                                                                                                                                                                                                                                                                                                                                                                                                                                                                                               |
| 7.3.1      | 7A1            | the code describing the frequency stability (RELAXED, NORMAL or PRECISION)<br>Required for analogue television broadcasting                                                                                                                                                                                                                                                                                                                                                                                                                           |
| 7.3.2      | 7AA            | the code for the type of modulation<br>The type of modulation denotes the use of DSB, SSB or any new modulation techniques<br>recommended by ITU-R                                                                                                                                                                                                                                                                                                                                                                                                    |
| 7.3.3      | 7B1            | the adjacent channel protection ratio, in dB<br>Required for the GE75 Regional Agreement                                                                                                                                                                                                                                                                                                                                                                                                                                                              |
| 7.3.4      | 7B2            | the "RJ 81 class" (A, B or C)<br>Required for the RJ81 Regional Agreement                                                                                                                                                                                                                                                                                                                                                                                                                                                                             |
| 7.3.5      | 7G             | the system code<br>Note – The code identifies the category of system to which the station belongs and<br>hence its protection requirements<br>In the VHF band two codes are required for protection from T-DAB and DVB-T<br>In the UHF band only one code is required for protection from DVB-T<br>Required for an assignment subject to the GE06 Regional Agreement                                                                                                                                                                                  |
| 7.3.6      | 7C1            | the code identifying the television system (see the Preface)<br>Required for television broadcasting assignments, except assignments subject to § 5.1.3<br>of the GE06 Regional Agreement                                                                                                                                                                                                                                                                                                                                                             |
| 7.3.7      | 7C2            | the code corresponding to the colour system (see the Preface)<br>Required for analogue television broadcasting                                                                                                                                                                                                                                                                                                                                                                                                                                        |
| 7.3.8      | 7D             | the code corresponding to the sound broadcasting transmission system (see the Preface)<br>Note – For LF/MF systems, the signal may consist of analogue or digital modulation or<br>data or some combination of them: the latter case is referred to as hybrid modulation<br>In the case of a VHF/UHF broadcasting station, required for sound broadcasting<br>assignments, except assignments subject to the GE06 Regional Agreement<br>In the case of an LF/MF broadcasting station, required for an assignment with digital or<br>hybrid modulation |
| 7.3.9      |                | For the GE06 Regional Agreement (except notices subject to § 5.1.3 of the GE06<br>Regional Agreement):                                                                                                                                                                                                                                                                                                                                                                                                                                                |
| 7.3.9.1    | 7H             | the reference planning configuration (see the Preface)<br>Required for digital sound broadcasting                                                                                                                                                                                                                                                                                                                                                                                                                                                     |
| 7.3.9.2    | 7J             | the type of spectrum mask                                                                                                                                                                                                                                                                                                                                                                                                                                                                                                                             |
| 7.3.9.3    | 7K             | the reception mode (see the Preface)<br>Required for digital television broadcasting                                                                                                                                                                                                                                                                                                                                                                                                                                                                  |
| 7.3.10     |                | For the fixed service in the bands shared with space services and any type of modulation as applicable:                                                                                                                                                                                                                                                                                                                                                                                                                                               |
| 7.3.10.1   | 7E             | the peak to peak frequency deviation, in MHz                                                                                                                                                                                                                                                                                                                                                                                                                                                                                                          |
| 7.3.10.2   | 7F             | the sweep frequency, in kHz, of the energy dispersal waveform                                                                                                                                                                                                                                                                                                                                                                                                                                                                                         |
| 1.0.10.2   | l''            | and sweep nequency, in Kinz, or the energy dispersal waveronni                                                                                                                                                                                                                                                                                                                                                                                                                                                                                        |

| L c                                                                                                                                 |                                                                                      |                                                                                                                                                                                                                          |                                                                                | E E                                                             | × I                                                                                                                                |                                                                         |                 |
|-------------------------------------------------------------------------------------------------------------------------------------|--------------------------------------------------------------------------------------|--------------------------------------------------------------------------------------------------------------------------------------------------------------------------------------------------------------------------|--------------------------------------------------------------------------------|-----------------------------------------------------------------|------------------------------------------------------------------------------------------------------------------------------------|-------------------------------------------------------------------------|-----------------|
| Broadcasting (sound and television) stations in<br>the VHF/UHE bands up to 960 MHz, for the<br>application of No. 11.2 and No. 9.21 | Broadcasting (sound) stations in the LF/MF<br>bands, for the application of No. 11.2 | Transmitting stations (except broadcasting<br>stations in the planned LFMF bands, in the HF<br>bands governed by Article 12, and in the<br>VHF/UHF bands up to 960 MH2), for the<br>application of No. 11.2 and No. 9.21 | Receiving land stations, for the application of No. 9.21 No. 11.9 and No. 9.21 | Typical transmitting stations, for the application of No. 11.17 | Maritime mobile frequency allotment, for the application of plan modification under Appendix 25 (Nos. 25/1.1.1, 25/1.1.2, 25/1.25) | Broadcasting stations in the HF bands, for the application of No. 12.16 | ttem identifier |
|                                                                                                                                     |                                                                                      |                                                                                                                                                                                                                          |                                                                                |                                                                 |                                                                                                                                    |                                                                         | 7A1             |
| +                                                                                                                                   |                                                                                      |                                                                                                                                                                                                                          |                                                                                |                                                                 |                                                                                                                                    |                                                                         |                 |
|                                                                                                                                     |                                                                                      |                                                                                                                                                                                                                          |                                                                                |                                                                 |                                                                                                                                    | х                                                                       | 7AA             |
|                                                                                                                                     | +                                                                                    |                                                                                                                                                                                                                          |                                                                                |                                                                 |                                                                                                                                    |                                                                         | 7B1             |
|                                                                                                                                     | +                                                                                    |                                                                                                                                                                                                                          |                                                                                |                                                                 |                                                                                                                                    |                                                                         | 7B2             |
|                                                                                                                                     |                                                                                      |                                                                                                                                                                                                                          |                                                                                |                                                                 |                                                                                                                                    |                                                                         | 7G              |
|                                                                                                                                     |                                                                                      | +                                                                                                                                                                                                                        | +                                                                              | +                                                               |                                                                                                                                    |                                                                         |                 |
| +                                                                                                                                   |                                                                                      |                                                                                                                                                                                                                          |                                                                                |                                                                 |                                                                                                                                    |                                                                         | 7C1             |
| +                                                                                                                                   |                                                                                      |                                                                                                                                                                                                                          |                                                                                |                                                                 |                                                                                                                                    |                                                                         | 7C2             |
| +                                                                                                                                   | +                                                                                    |                                                                                                                                                                                                                          |                                                                                |                                                                 |                                                                                                                                    |                                                                         | 7D              |
|                                                                                                                                     |                                                                                      |                                                                                                                                                                                                                          |                                                                                |                                                                 |                                                                                                                                    |                                                                         |                 |
| +                                                                                                                                   |                                                                                      |                                                                                                                                                                                                                          |                                                                                |                                                                 |                                                                                                                                    |                                                                         | 7H              |
| X<br>+                                                                                                                              |                                                                                      |                                                                                                                                                                                                                          |                                                                                |                                                                 |                                                                                                                                    |                                                                         | 7J<br>7K        |
| +                                                                                                                                   |                                                                                      |                                                                                                                                                                                                                          |                                                                                |                                                                 |                                                                                                                                    |                                                                         |                 |
|                                                                                                                                     |                                                                                      |                                                                                                                                                                                                                          |                                                                                |                                                                 |                                                                                                                                    |                                                                         |                 |
|                                                                                                                                     |                                                                                      | С<br>С                                                                                                                                                                                                                   |                                                                                |                                                                 |                                                                                                                                    |                                                                         | 7E<br>7F        |
| II                                                                                                                                  |                                                                                      | U U                                                                                                                                                                                                                      |                                                                                |                                                                 |                                                                                                                                    |                                                                         | l               |

|            | 1              |                                                                                                                                                                                                                                                                                                                                                                                                                                                                                                                                                                                                                                                                                                                                                                                                                                                                                                                                                                                                                                                                                                                                                                                                                                                                                                                                                                                                                                                                                                                                                                                                                                                                                                                                                                                                                                                                                    |
|------------|----------------|------------------------------------------------------------------------------------------------------------------------------------------------------------------------------------------------------------------------------------------------------------------------------------------------------------------------------------------------------------------------------------------------------------------------------------------------------------------------------------------------------------------------------------------------------------------------------------------------------------------------------------------------------------------------------------------------------------------------------------------------------------------------------------------------------------------------------------------------------------------------------------------------------------------------------------------------------------------------------------------------------------------------------------------------------------------------------------------------------------------------------------------------------------------------------------------------------------------------------------------------------------------------------------------------------------------------------------------------------------------------------------------------------------------------------------------------------------------------------------------------------------------------------------------------------------------------------------------------------------------------------------------------------------------------------------------------------------------------------------------------------------------------------------------------------------------------------------------------------------------------------------|
|            |                |                                                                                                                                                                                                                                                                                                                                                                                                                                                                                                                                                                                                                                                                                                                                                                                                                                                                                                                                                                                                                                                                                                                                                                                                                                                                                                                                                                                                                                                                                                                                                                                                                                                                                                                                                                                                                                                                                    |
|            |                |                                                                                                                                                                                                                                                                                                                                                                                                                                                                                                                                                                                                                                                                                                                                                                                                                                                                                                                                                                                                                                                                                                                                                                                                                                                                                                                                                                                                                                                                                                                                                                                                                                                                                                                                                                                                                                                                                    |
|            |                |                                                                                                                                                                                                                                                                                                                                                                                                                                                                                                                                                                                                                                                                                                                                                                                                                                                                                                                                                                                                                                                                                                                                                                                                                                                                                                                                                                                                                                                                                                                                                                                                                                                                                                                                                                                                                                                                                    |
|            |                |                                                                                                                                                                                                                                                                                                                                                                                                                                                                                                                                                                                                                                                                                                                                                                                                                                                                                                                                                                                                                                                                                                                                                                                                                                                                                                                                                                                                                                                                                                                                                                                                                                                                                                                                                                                                                                                                                    |
| <u>o</u>   | fier           | Notice related to                                                                                                                                                                                                                                                                                                                                                                                                                                                                                                                                                                                                                                                                                                                                                                                                                                                                                                                                                                                                                                                                                                                                                                                                                                                                                                                                                                                                                                                                                                                                                                                                                                                                                                                                                                                                                                                                  |
| z<br>c     | anti           |                                                                                                                                                                                                                                                                                                                                                                                                                                                                                                                                                                                                                                                                                                                                                                                                                                                                                                                                                                                                                                                                                                                                                                                                                                                                                                                                                                                                                                                                                                                                                                                                                                                                                                                                                                                                                                                                                    |
| Column No. | tem identifier |                                                                                                                                                                                                                                                                                                                                                                                                                                                                                                                                                                                                                                                                                                                                                                                                                                                                                                                                                                                                                                                                                                                                                                                                                                                                                                                                                                                                                                                                                                                                                                                                                                                                                                                                                                                                                                                                                    |
| S          | tem            |                                                                                                                                                                                                                                                                                                                                                                                                                                                                                                                                                                                                                                                                                                                                                                                                                                                                                                                                                                                                                                                                                                                                                                                                                                                                                                                                                                                                                                                                                                                                                                                                                                                                                                                                                                                                                                                                                    |
|            | -              | Description of data items and remainsments                                                                                                                                                                                                                                                                                                                                                                                                                                                                                                                                                                                                                                                                                                                                                                                                                                                                                                                                                                                                                                                                                                                                                                                                                                                                                                                                                                                                                                                                                                                                                                                                                                                                                                                                                                                                                                         |
|            |                | Description of data items and requirements                                                                                                                                                                                                                                                                                                                                                                                                                                                                                                                                                                                                                                                                                                                                                                                                                                                                                                                                                                                                                                                                                                                                                                                                                                                                                                                                                                                                                                                                                                                                                                                                                                                                                                                                                                                                                                         |
|            |                |                                                                                                                                                                                                                                                                                                                                                                                                                                                                                                                                                                                                                                                                                                                                                                                                                                                                                                                                                                                                                                                                                                                                                                                                                                                                                                                                                                                                                                                                                                                                                                                                                                                                                                                                                                                                                                                                                    |
|            |                |                                                                                                                                                                                                                                                                                                                                                                                                                                                                                                                                                                                                                                                                                                                                                                                                                                                                                                                                                                                                                                                                                                                                                                                                                                                                                                                                                                                                                                                                                                                                                                                                                                                                                                                                                                                                                                                                                    |
| -          |                |                                                                                                                                                                                                                                                                                                                                                                                                                                                                                                                                                                                                                                                                                                                                                                                                                                                                                                                                                                                                                                                                                                                                                                                                                                                                                                                                                                                                                                                                                                                                                                                                                                                                                                                                                                                                                                                                                    |
| 8          |                | POWER CHARACTERISTICS                                                                                                                                                                                                                                                                                                                                                                                                                                                                                                                                                                                                                                                                                                                                                                                                                                                                                                                                                                                                                                                                                                                                                                                                                                                                                                                                                                                                                                                                                                                                                                                                                                                                                                                                                                                                                                                              |
| 8.1        | 8              | the symbol (X, Y or Z, as appropriate) describing the type of power (see Article 1)                                                                                                                                                                                                                                                                                                                                                                                                                                                                                                                                                                                                                                                                                                                                                                                                                                                                                                                                                                                                                                                                                                                                                                                                                                                                                                                                                                                                                                                                                                                                                                                                                                                                                                                                                                                                |
| 8.2        | 8A             | corresponding to the class of emission                                                                                                                                                                                                                                                                                                                                                                                                                                                                                                                                                                                                                                                                                                                                                                                                                                                                                                                                                                                                                                                                                                                                                                                                                                                                                                                                                                                                                                                                                                                                                                                                                                                                                                                                                                                                                                             |
| 8.3        | 844            | the power delivered to the antenna transmission line, in kW                                                                                                                                                                                                                                                                                                                                                                                                                                                                                                                                                                                                                                                                                                                                                                                                                                                                                                                                                                                                                                                                                                                                                                                                                                                                                                                                                                                                                                                                                                                                                                                                                                                                                                                                                                                                                        |
| 0.3        | 6AA            | the power delivered to the antenna, in dBW<br>In the case of a transmitting station, required for an assignment:                                                                                                                                                                                                                                                                                                                                                                                                                                                                                                                                                                                                                                                                                                                                                                                                                                                                                                                                                                                                                                                                                                                                                                                                                                                                                                                                                                                                                                                                                                                                                                                                                                                                                                                                                                   |
|            |                | - in the bands below 28 MHz, in all services except the radionavigation service; or                                                                                                                                                                                                                                                                                                                                                                                                                                                                                                                                                                                                                                                                                                                                                                                                                                                                                                                                                                                                                                                                                                                                                                                                                                                                                                                                                                                                                                                                                                                                                                                                                                                                                                                                                                                                |
|            |                | <ul> <li>in the bands above 28 MHz shared with space services; or</li> </ul>                                                                                                                                                                                                                                                                                                                                                                                                                                                                                                                                                                                                                                                                                                                                                                                                                                                                                                                                                                                                                                                                                                                                                                                                                                                                                                                                                                                                                                                                                                                                                                                                                                                                                                                                                                                                       |
|            |                | <ul> <li>in the bands above 28 MHz not shared with space services:</li> </ul>                                                                                                                                                                                                                                                                                                                                                                                                                                                                                                                                                                                                                                                                                                                                                                                                                                                                                                                                                                                                                                                                                                                                                                                                                                                                                                                                                                                                                                                                                                                                                                                                                                                                                                                                                                                                      |
|            |                | <ul> <li>in the aeronautical mobile service, meteorological aids service; or</li> </ul>                                                                                                                                                                                                                                                                                                                                                                                                                                                                                                                                                                                                                                                                                                                                                                                                                                                                                                                                                                                                                                                                                                                                                                                                                                                                                                                                                                                                                                                                                                                                                                                                                                                                                                                                                                                            |
|            |                | <ul> <li>in all other services, if the radiated power is not supplied</li> </ul>                                                                                                                                                                                                                                                                                                                                                                                                                                                                                                                                                                                                                                                                                                                                                                                                                                                                                                                                                                                                                                                                                                                                                                                                                                                                                                                                                                                                                                                                                                                                                                                                                                                                                                                                                                                                   |
|            |                | In the case of a receiving land station, required if the associated transmitting station's                                                                                                                                                                                                                                                                                                                                                                                                                                                                                                                                                                                                                                                                                                                                                                                                                                                                                                                                                                                                                                                                                                                                                                                                                                                                                                                                                                                                                                                                                                                                                                                                                                                                                                                                                                                         |
|            |                | radiated power is not supplied<br>In the case of a typical transmitting station, required if the radiated power is not supplied                                                                                                                                                                                                                                                                                                                                                                                                                                                                                                                                                                                                                                                                                                                                                                                                                                                                                                                                                                                                                                                                                                                                                                                                                                                                                                                                                                                                                                                                                                                                                                                                                                                                                                                                                    |
| 8.4        | 8AB            | the maximum power density <sup>1</sup> (dB(W/Hz)) for each carrier type averaged over the worst                                                                                                                                                                                                                                                                                                                                                                                                                                                                                                                                                                                                                                                                                                                                                                                                                                                                                                                                                                                                                                                                                                                                                                                                                                                                                                                                                                                                                                                                                                                                                                                                                                                                                                                                                                                    |
|            | 0.12           | 4 kHz band for carriers below 15 GHz, or averaged over the worst 1 MHz band for carriers                                                                                                                                                                                                                                                                                                                                                                                                                                                                                                                                                                                                                                                                                                                                                                                                                                                                                                                                                                                                                                                                                                                                                                                                                                                                                                                                                                                                                                                                                                                                                                                                                                                                                                                                                                                           |
|            |                | above 15 GHz, supplied to the antenna transmission line                                                                                                                                                                                                                                                                                                                                                                                                                                                                                                                                                                                                                                                                                                                                                                                                                                                                                                                                                                                                                                                                                                                                                                                                                                                                                                                                                                                                                                                                                                                                                                                                                                                                                                                                                                                                                            |
|            |                | For the fixed service in the bands shared with space services                                                                                                                                                                                                                                                                                                                                                                                                                                                                                                                                                                                                                                                                                                                                                                                                                                                                                                                                                                                                                                                                                                                                                                                                                                                                                                                                                                                                                                                                                                                                                                                                                                                                                                                                                                                                                      |
| 8.5        | 8AC            | the maximum power density (dB(W/Hz)) averaged over the worst 4 kHz band, calculated                                                                                                                                                                                                                                                                                                                                                                                                                                                                                                                                                                                                                                                                                                                                                                                                                                                                                                                                                                                                                                                                                                                                                                                                                                                                                                                                                                                                                                                                                                                                                                                                                                                                                                                                                                                                |
|            |                | for the maximum effective radiated power                                                                                                                                                                                                                                                                                                                                                                                                                                                                                                                                                                                                                                                                                                                                                                                                                                                                                                                                                                                                                                                                                                                                                                                                                                                                                                                                                                                                                                                                                                                                                                                                                                                                                                                                                                                                                                           |
|            |                | Note – For a receiving land station, the maximum power density refers to the                                                                                                                                                                                                                                                                                                                                                                                                                                                                                                                                                                                                                                                                                                                                                                                                                                                                                                                                                                                                                                                                                                                                                                                                                                                                                                                                                                                                                                                                                                                                                                                                                                                                                                                                                                                                       |
|            |                | associated transmitting station<br>In the case of a VHF/UHF broadcasting station, required for assignments subject to                                                                                                                                                                                                                                                                                                                                                                                                                                                                                                                                                                                                                                                                                                                                                                                                                                                                                                                                                                                                                                                                                                                                                                                                                                                                                                                                                                                                                                                                                                                                                                                                                                                                                                                                                              |
|            |                | § 5.1.3 of the GE06 Regional Agreement                                                                                                                                                                                                                                                                                                                                                                                                                                                                                                                                                                                                                                                                                                                                                                                                                                                                                                                                                                                                                                                                                                                                                                                                                                                                                                                                                                                                                                                                                                                                                                                                                                                                                                                                                                                                                                             |
|            |                | In the case of a transmitting station, a receiving land station, or a typical transmitting                                                                                                                                                                                                                                                                                                                                                                                                                                                                                                                                                                                                                                                                                                                                                                                                                                                                                                                                                                                                                                                                                                                                                                                                                                                                                                                                                                                                                                                                                                                                                                                                                                                                                                                                                                                         |
|            |                | station, required for assignments subject to the GE06 Regional Agreement                                                                                                                                                                                                                                                                                                                                                                                                                                                                                                                                                                                                                                                                                                                                                                                                                                                                                                                                                                                                                                                                                                                                                                                                                                                                                                                                                                                                                                                                                                                                                                                                                                                                                                                                                                                                           |
| 8.6        | 8B             | the radiated power, in dBW, in one of the forms described in Nos. 1.161 to 1.163                                                                                                                                                                                                                                                                                                                                                                                                                                                                                                                                                                                                                                                                                                                                                                                                                                                                                                                                                                                                                                                                                                                                                                                                                                                                                                                                                                                                                                                                                                                                                                                                                                                                                                                                                                                                   |
|            |                | Note – Where adaptive systems in the fixed or mobile service operating in the bands                                                                                                                                                                                                                                                                                                                                                                                                                                                                                                                                                                                                                                                                                                                                                                                                                                                                                                                                                                                                                                                                                                                                                                                                                                                                                                                                                                                                                                                                                                                                                                                                                                                                                                                                                                                                |
|            |                | between 300 kHz and 28 MHz (see also Resolution <b>729 (Rev.WRC-07)</b> ) use automatic                                                                                                                                                                                                                                                                                                                                                                                                                                                                                                                                                                                                                                                                                                                                                                                                                                                                                                                                                                                                                                                                                                                                                                                                                                                                                                                                                                                                                                                                                                                                                                                                                                                                                                                                                                                            |
|            |                | power control, the radiated power includes the level of power control listed<br>under 8BA                                                                                                                                                                                                                                                                                                                                                                                                                                                                                                                                                                                                                                                                                                                                                                                                                                                                                                                                                                                                                                                                                                                                                                                                                                                                                                                                                                                                                                                                                                                                                                                                                                                                                                                                                                                          |
|            |                | For assignments in all services and frequency bands, except assignments subject to the                                                                                                                                                                                                                                                                                                                                                                                                                                                                                                                                                                                                                                                                                                                                                                                                                                                                                                                                                                                                                                                                                                                                                                                                                                                                                                                                                                                                                                                                                                                                                                                                                                                                                                                                                                                             |
|            |                | GE06 Regional Agreement, required if the power delivered to the antenna (8AA), or the                                                                                                                                                                                                                                                                                                                                                                                                                                                                                                                                                                                                                                                                                                                                                                                                                                                                                                                                                                                                                                                                                                                                                                                                                                                                                                                                                                                                                                                                                                                                                                                                                                                                                                                                                                                              |
|            |                | maximum antenna gain (9G), is not provided                                                                                                                                                                                                                                                                                                                                                                                                                                                                                                                                                                                                                                                                                                                                                                                                                                                                                                                                                                                                                                                                                                                                                                                                                                                                                                                                                                                                                                                                                                                                                                                                                                                                                                                                                                                                                                         |
|            |                | For an assignment subject to the GE06 Regional Agreement, required if the power                                                                                                                                                                                                                                                                                                                                                                                                                                                                                                                                                                                                                                                                                                                                                                                                                                                                                                                                                                                                                                                                                                                                                                                                                                                                                                                                                                                                                                                                                                                                                                                                                                                                                                                                                                                                    |
|            |                | delivered to the antenna (8AA) is not provided                                                                                                                                                                                                                                                                                                                                                                                                                                                                                                                                                                                                                                                                                                                                                                                                                                                                                                                                                                                                                                                                                                                                                                                                                                                                                                                                                                                                                                                                                                                                                                                                                                                                                                                                                                                                                                     |
| 8.7        | 8BA            | the range of power control, in dB<br>Beguired for adaptive systems in the fixed or mahile convice exercting in the hands                                                                                                                                                                                                                                                                                                                                                                                                                                                                                                                                                                                                                                                                                                                                                                                                                                                                                                                                                                                                                                                                                                                                                                                                                                                                                                                                                                                                                                                                                                                                                                                                                                                                                                                                                           |
|            |                | Required for adaptive systems in the fixed or mobile service operating in the bands<br>between 300 kHz and 28 MHz (see also Resolution <b>729 (Rev.WRC-07)</b> ), if automatic                                                                                                                                                                                                                                                                                                                                                                                                                                                                                                                                                                                                                                                                                                                                                                                                                                                                                                                                                                                                                                                                                                                                                                                                                                                                                                                                                                                                                                                                                                                                                                                                                                                                                                     |
|            |                | power control is used                                                                                                                                                                                                                                                                                                                                                                                                                                                                                                                                                                                                                                                                                                                                                                                                                                                                                                                                                                                                                                                                                                                                                                                                                                                                                                                                                                                                                                                                                                                                                                                                                                                                                                                                                                                                                                                              |
| 8.8        | 8BH            | the maximum effective radiated power, in dBW, of the horizontally polarized component                                                                                                                                                                                                                                                                                                                                                                                                                                                                                                                                                                                                                                                                                                                                                                                                                                                                                                                                                                                                                                                                                                                                                                                                                                                                                                                                                                                                                                                                                                                                                                                                                                                                                                                                                                                              |
|            |                | Required for horizontal or mixed polarization                                                                                                                                                                                                                                                                                                                                                                                                                                                                                                                                                                                                                                                                                                                                                                                                                                                                                                                                                                                                                                                                                                                                                                                                                                                                                                                                                                                                                                                                                                                                                                                                                                                                                                                                                                                                                                      |
| •          |                | n i statut internet |

| <ul> <li>Broadcasting (sound and television) stations in the VHF/UHF bands up to 960 MHz, for the application of No. 11.2 and No. 9.21</li> </ul> | K Broadcasting (sound) stations in the LF/MF bands, for the application of No. 11.2 | Transmitting stations (except broadcasting<br>stations in the planned LFMF bands, in the HF<br>bands governed by Article 12, and in the<br>VHF/UHF bands up to 960 MHz), for the<br>application of No. 11.2 and No. 9.21 | Receiving land stations, for the application of No. 9.21 | Typical transmitting stations, for the application of No. 11.17 | Maritime mobile frequency allotment, for the application of plan modification under Appendix 25 (Nos. 25/1.1.1, 25/1.1.2) | Roadcasting stations in the HF bands, for the application of No. 12.16 | 8 Item identifier |
|---------------------------------------------------------------------------------------------------------------------------------------------------|-------------------------------------------------------------------------------------|--------------------------------------------------------------------------------------------------------------------------------------------------------------------------------------------------------------------------|----------------------------------------------------------|-----------------------------------------------------------------|---------------------------------------------------------------------------------------------------------------------------|------------------------------------------------------------------------|-------------------|
|                                                                                                                                                   | X                                                                                   | X                                                                                                                                                                                                                        |                                                          |                                                                 |                                                                                                                           | X                                                                      | 8A                |
|                                                                                                                                                   | ~                                                                                   | +                                                                                                                                                                                                                        | +                                                        | +                                                               | x                                                                                                                         | ~                                                                      | 844               |
|                                                                                                                                                   |                                                                                     | с                                                                                                                                                                                                                        |                                                          |                                                                 |                                                                                                                           |                                                                        | 8AB               |
| +                                                                                                                                                 |                                                                                     | +                                                                                                                                                                                                                        | +                                                        | +                                                               |                                                                                                                           |                                                                        | 8AC               |
|                                                                                                                                                   |                                                                                     | +                                                                                                                                                                                                                        | +                                                        | +                                                               |                                                                                                                           |                                                                        | 8B                |
|                                                                                                                                                   |                                                                                     | +                                                                                                                                                                                                                        |                                                          |                                                                 |                                                                                                                           |                                                                        | 8BA               |
| +                                                                                                                                                 |                                                                                     |                                                                                                                                                                                                                          |                                                          |                                                                 |                                                                                                                           |                                                                        | 8BH               |

| ent      |
|----------|
| in       |
| It angle |
| onal     |
|          |
|          |
|          |
|          |
|          |
|          |
|          |
| he       |
| (199     |
| ĸm       |
|          |
| "E" to   |
| en to    |
|          |
|          |
|          |
|          |
| GE06     |
|          |
|          |
|          |
|          |
| 0500     |
| GE06     |
|          |
| 89 or    |
| 05 01    |
|          |
|          |
|          |
|          |
|          |
| GE06     |
| ))(      |

| + 0 + Broadcasting (sound and television) stations in the VHF/UHF bands up to 960 MHz, for the application of No. 11.2 and No. 9.21 | + X + Broadcasting (sound) stations in the LF/MF bands, for the application of No. 11.2 | Transmitting stations (except broadcasting<br>stations in the planned LFMF bands, in the HF<br>bands governed by Article 12, and in the<br>VHF/UHF bands up to 960 MH2), for the<br>application of No. 11.2 and No. 9.21 | Receiving land stations, for the application of No. 11.9 and No. 9.21 | Typical transmitting stations, for the application of No. 11.17 | Maritime mobile frequency allotment, for the<br>application of plan modification under Appendix<br>25 (Nos. 251.1.1, 251.1.2, 231.25) | Broadcasting stations in the HF bands, for the<br>application of No. 12.16 | tem identifier<br>BBV<br>BBT<br>BBT<br>BB<br>BBT<br>BB<br>BBT<br>BB<br>BBT<br>BB<br>BBT<br>BB<br>BB |
|-------------------------------------------------------------------------------------------------------------------------------------|-----------------------------------------------------------------------------------------|--------------------------------------------------------------------------------------------------------------------------------------------------------------------------------------------------------------------------|-----------------------------------------------------------------------|-----------------------------------------------------------------|---------------------------------------------------------------------------------------------------------------------------------------|----------------------------------------------------------------------------|-----------------------------------------------------------------------------------------------------|
|                                                                                                                                     | 0                                                                                       |                                                                                                                                                                                                                          |                                                                       |                                                                 |                                                                                                                                       |                                                                            |                                                                                                     |
|                                                                                                                                     |                                                                                         |                                                                                                                                                                                                                          | 1                                                                     | l                                                               | [                                                                                                                                     |                                                                            | 1                                                                                                   |
| x                                                                                                                                   |                                                                                         | x                                                                                                                                                                                                                        | +                                                                     |                                                                 | x                                                                                                                                     | x                                                                          | 9                                                                                                   |
| x                                                                                                                                   |                                                                                         | +                                                                                                                                                                                                                        | +                                                                     |                                                                 |                                                                                                                                       |                                                                            | 9D                                                                                                  |
| +                                                                                                                                   |                                                                                         | +                                                                                                                                                                                                                        | +                                                                     |                                                                 |                                                                                                                                       |                                                                            | 9E                                                                                                  |

| Column No. | tem identifier | Notice related to                                                                                                                                                                                                                                                                                                                                                                                                                                                                                                                                                 |
|------------|----------------|-------------------------------------------------------------------------------------------------------------------------------------------------------------------------------------------------------------------------------------------------------------------------------------------------------------------------------------------------------------------------------------------------------------------------------------------------------------------------------------------------------------------------------------------------------------------|
| ŝ          | Item           | Description of data items and requirements                                                                                                                                                                                                                                                                                                                                                                                                                                                                                                                        |
|            |                |                                                                                                                                                                                                                                                                                                                                                                                                                                                                                                                                                                   |
| 9.2        | ļ              | For a directional transmitting or receiving antenna:                                                                                                                                                                                                                                                                                                                                                                                                                                                                                                              |
| 9.2.1      | 90             | the total angular width of the radiation main lobe (beamwidth) measured horizontally in a<br>plane containing the direction of maximum radiation, in degrees, within which the power<br>radiated in any direction does not fall more than 3 dB below the power radiated in the<br>direction of maximum radiation<br>In the case of a transmitting station, required for all assignments, except assignments<br>subject to GE06 Regional Agreement where it is optional<br>In the case of a receiving land station, for an assignment subject to the GE06 Regional |
|            |                | Agreement only                                                                                                                                                                                                                                                                                                                                                                                                                                                                                                                                                    |
| 9.2.2      | 9GL            | the antenna gain towards the local horizon                                                                                                                                                                                                                                                                                                                                                                                                                                                                                                                        |
| 9.2.3      | эк             | For an assignment subject to the GE06 Regional Agreement only<br>the lowest total receiving system noise temperature, in kelvins                                                                                                                                                                                                                                                                                                                                                                                                                                  |
|            |                | For an associated receiving antenna in the fixed service operating in the bands shared<br>with space services only                                                                                                                                                                                                                                                                                                                                                                                                                                                |
| 9.3        |                | For a transmitting antenna:                                                                                                                                                                                                                                                                                                                                                                                                                                                                                                                                       |
| 9.3.1      | 9EA            | the altitude of the site above mean sea level, in metres<br>In the case of a VHF/UHF broadcasting station, required for assignments subject to the<br>ST61, GE84, GE89, or GE06 Regional Agreements, and optional for assignments not<br>subject to these Agreements<br>In the case of a transmitting station, required for an assignment:<br>– in the fixed or mobile service in the bands shared with space services; or<br>– subject to the GE06 Regional Agreement                                                                                            |
| 9.3.2      | 9EB            | the maximum effective height of the antenna, in metres, above the mean level of the ground between 3 and 15 km from the transmitting antenna<br>In the case of a transmitting station, required for an assignment subject to the GE06<br>Regional Agreement                                                                                                                                                                                                                                                                                                       |
| 9.3.3      | 9EC            | the effective height of the antenna, in metres, above the mean level of the ground between<br>3 and 15 km from the transmitting antenna, at 36 different azimuths in 10° intervals<br>(i.e. 0°, 10°,, 350°), measured in the horizontal plane from True North in a clockwise<br>direction<br>In the case of a VHF/UHF broadcasting station, required for an assignment subject to the<br>ST61, GE84, GE89 or GE06 Regional Agreements<br>In the case of a transmitting station, required for an assignment subject to the GE06<br>Regional Agreement              |

| Broadcasting (sound and television) stations in<br>the VHF/UHF bands up to 960 MHz, for the<br>application of No. 11.2 and No. 9.21 | Broadcasting (sound) stations in the LF/MF bands, for the application of No. 11.2 | Transmitting stations (except broadcasting<br>stations in the planned LFMF bands, in the HF<br>bands governed by Article 12, and in the<br>VHF/UHF bands up to 960 MH2) for the<br>application of No. 11.2 and No. 9.21 | Receiving land stations, for the application of No. 11.9 and No. 9.21 | Typical transmitting stations, for the application of No. 11.17 | Maritime mobile frequency allotment, for the application of plan modification under Appendix 25 (Nos. 25/1.1.1, 25/1.1.2, 25/1.25) | Broadcasting stations in the HF bands, for the application of No. 12.16 | Item identifier |
|-------------------------------------------------------------------------------------------------------------------------------------|-----------------------------------------------------------------------------------|-------------------------------------------------------------------------------------------------------------------------------------------------------------------------------------------------------------------------|-----------------------------------------------------------------------|-----------------------------------------------------------------|------------------------------------------------------------------------------------------------------------------------------------|-------------------------------------------------------------------------|-----------------|
|                                                                                                                                     |                                                                                   | +                                                                                                                                                                                                                       | 0                                                                     |                                                                 | x                                                                                                                                  |                                                                         | 90              |
|                                                                                                                                     |                                                                                   | 0                                                                                                                                                                                                                       | ο                                                                     |                                                                 |                                                                                                                                    |                                                                         | 9GL             |
|                                                                                                                                     |                                                                                   | С                                                                                                                                                                                                                       |                                                                       |                                                                 |                                                                                                                                    |                                                                         | 9K              |
|                                                                                                                                     |                                                                                   |                                                                                                                                                                                                                         |                                                                       |                                                                 |                                                                                                                                    |                                                                         | 9EA             |
| +                                                                                                                                   |                                                                                   | +                                                                                                                                                                                                                       |                                                                       |                                                                 |                                                                                                                                    |                                                                         |                 |
| x                                                                                                                                   |                                                                                   | +                                                                                                                                                                                                                       |                                                                       |                                                                 |                                                                                                                                    |                                                                         | 9EB             |
| +                                                                                                                                   |                                                                                   | +                                                                                                                                                                                                                       |                                                                       |                                                                 |                                                                                                                                    |                                                                         | 9EC             |

| Notice related                                                                                | to                |  |  |  |  |
|-----------------------------------------------------------------------------------------------|-------------------|--|--|--|--|
| Notice related                                                                                |                   |  |  |  |  |
|                                                                                               |                   |  |  |  |  |
| C C                                                                                           |                   |  |  |  |  |
|                                                                                               |                   |  |  |  |  |
| Description of data items and requirements                                                    |                   |  |  |  |  |
|                                                                                               |                   |  |  |  |  |
|                                                                                               |                   |  |  |  |  |
|                                                                                               |                   |  |  |  |  |
| 9.3.4 9G the maximum antenna gain (isotropic, relative to a short vertical antenna o          | r relative to a   |  |  |  |  |
| half-wave dipole, as appropriate) of the transmitting antenna (see No. 1.16                   |                   |  |  |  |  |
| For a directional antenna, the gain is in the direction of maximum radiation                  | · ·               |  |  |  |  |
| In the case of a transmitting station, or a typical transmitting station:                     |                   |  |  |  |  |
| <ul> <li>– for all frequency bands and services, except assignments subject to the</li> </ul> | ie GE06           |  |  |  |  |
| Regional Agreement, required if the antenna is:                                               |                   |  |  |  |  |
| - directional, including where the antenna beam is rotating or swept; or                      |                   |  |  |  |  |
| <ul> <li>non-directional, and the power to the antenna (8A[a]) or the radiated p</li> </ul>   | ower (8B) is not  |  |  |  |  |
| provided                                                                                      |                   |  |  |  |  |
| <ul> <li>– for an assignment subject to the GE06 Regional Agreement required if</li> </ul>    | f the radiated    |  |  |  |  |
| power (8B) is not provided                                                                    |                   |  |  |  |  |
| In the case of a maritime mobile frequency allotment, required if the ante                    | enna is           |  |  |  |  |
| directional, including where the antenna beam is rotating or swept                            |                   |  |  |  |  |
| 9.3.5 9M the transmitting antenna design frequency                                            |                   |  |  |  |  |
| 9.3.6 9S the beam tilt angle, in degrees                                                      |                   |  |  |  |  |
| The beam tilt angle is measured from the horizontal plane towards grour                       | nd and the sign   |  |  |  |  |
| of the angle is negative                                                                      |                   |  |  |  |  |
| Note – In some broadcasting definitions, the angle may have the opposition                    |                   |  |  |  |  |
| For a digital broadcasting assignment in the UHF band subject to the GE                       | 206 Regional      |  |  |  |  |
| Agreement only                                                                                |                   |  |  |  |  |
| <b>9.3.7 9J</b> the measured radiation pattern of the antenna, the reference radiation patt   | ern or the        |  |  |  |  |
| symbols in standard references to be used for coordination                                    |                   |  |  |  |  |
| 9.4 For a directional transmitting antenna where the antenna beam is rotati                   | ing               |  |  |  |  |
| 9.4.1 9AB1 the start azimuth for the range of operational angles for the antenna's main       | n beam avia       |  |  |  |  |
| measured in the horizontal plane from True North in a clockwise direction                     | i beatti axis,    |  |  |  |  |
| 9.4.2 9AB2 the end azimuth for the range of operational angles for the antenna's main         | beam axis         |  |  |  |  |
| measured in the horizontal plane from True North in a clockwise direction                     | bouin anis,       |  |  |  |  |
| 9.5 For a directional transmitting antenna where the antenna beam is not re                   | otating or        |  |  |  |  |
| swept:                                                                                        |                   |  |  |  |  |
| 9.5.1 9A the azimuth of maximum radiation of the transmitting antenna, measured in            | n the horizontal  |  |  |  |  |
| plane from True North in a clockwise direction                                                |                   |  |  |  |  |
| 9.5.2 9B the elevation angle of maximum directivity, in degrees                               |                   |  |  |  |  |
| Required for an assignment in the bands shared with space services                            |                   |  |  |  |  |
| 9.5.3 9R the slew angle measured between the azimuth of maximum radiation and                 | the direction of  |  |  |  |  |
| unslewed radiation                                                                            |                   |  |  |  |  |
| 9.5.4 9NH the value of attenuation of the horizontally polarized component, at 36 diffe       | erent azimuths in |  |  |  |  |
| 10° intervals (i.e. 0°, 10°,, 350°), measured in the horizontal plane from                    |                   |  |  |  |  |
| clockwise direction, with respect to the maximum effective radiated power                     | of this           |  |  |  |  |
| component, in dB                                                                              |                   |  |  |  |  |
| For all assignments, except digital broadcasting assignments subject to                       | the GE06          |  |  |  |  |
| Regional Agreement and broadcasting assignments subject to § 5.1.3 of                         | f the GE06        |  |  |  |  |
| Regional Agreement, required if the polarization is horizontal or mixed                       | · · · · ·         |  |  |  |  |

| Broadcasting (sound and television) stations in<br>the VHF/UHF bands up to 960 MHz, for the<br>application of No. 11.2 and No. 9.21 | Broadcasting (sound) stations in the LF/MF bands, for the application of No. 11.2 | Transmitting stations (except broadcasting<br>stations in the planned LFMF bands, in the HF<br>bands governed by Article 12, and in the<br>VHF/UHF bands up to 960 MH2), for the<br>application of No. 11.2 and No. 9.21 | Receiving land stations, for the application of No. 11.9 and No. 9.21 | Typical transmitting stations, for the application of No. 11.17 | Martime mobile frequency allotment, for the<br>application of plan modification under Appendix<br>25 (Nos. 25/1.1.1, 25/1.1.2, 25/1.25) | Broadcasting stations in the HF bands, for the application of No. 12.16 | 96<br>Item identifier |
|-------------------------------------------------------------------------------------------------------------------------------------|-----------------------------------------------------------------------------------|--------------------------------------------------------------------------------------------------------------------------------------------------------------------------------------------------------------------------|-----------------------------------------------------------------------|-----------------------------------------------------------------|-----------------------------------------------------------------------------------------------------------------------------------------|-------------------------------------------------------------------------|-----------------------|
|                                                                                                                                     |                                                                                   | +                                                                                                                                                                                                                        |                                                                       | ÷                                                               | +                                                                                                                                       |                                                                         |                       |
|                                                                                                                                     |                                                                                   |                                                                                                                                                                                                                          |                                                                       |                                                                 |                                                                                                                                         | Х                                                                       | 9M<br>9S              |
| o                                                                                                                                   |                                                                                   |                                                                                                                                                                                                                          |                                                                       |                                                                 |                                                                                                                                         |                                                                         | 55                    |
|                                                                                                                                     |                                                                                   | 0                                                                                                                                                                                                                        |                                                                       |                                                                 |                                                                                                                                         | Х                                                                       | 9J                    |
|                                                                                                                                     |                                                                                   |                                                                                                                                                                                                                          |                                                                       |                                                                 |                                                                                                                                         |                                                                         | 9AB1                  |
|                                                                                                                                     |                                                                                   | Х                                                                                                                                                                                                                        |                                                                       |                                                                 | X                                                                                                                                       |                                                                         |                       |
|                                                                                                                                     |                                                                                   | X                                                                                                                                                                                                                        |                                                                       |                                                                 | X                                                                                                                                       |                                                                         | 9AB2                  |
|                                                                                                                                     |                                                                                   | x                                                                                                                                                                                                                        |                                                                       |                                                                 | x                                                                                                                                       | х                                                                       | 9A                    |
|                                                                                                                                     |                                                                                   | +                                                                                                                                                                                                                        |                                                                       |                                                                 |                                                                                                                                         |                                                                         | 9B                    |
|                                                                                                                                     |                                                                                   |                                                                                                                                                                                                                          |                                                                       |                                                                 |                                                                                                                                         | х                                                                       | 9R                    |
| +                                                                                                                                   |                                                                                   |                                                                                                                                                                                                                          |                                                                       |                                                                 |                                                                                                                                         |                                                                         | 9NH                   |

| -          |                | IN                                                                                                                                                              |
|------------|----------------|-----------------------------------------------------------------------------------------------------------------------------------------------------------------|
|            |                |                                                                                                                                                                 |
|            |                |                                                                                                                                                                 |
|            |                |                                                                                                                                                                 |
|            |                |                                                                                                                                                                 |
| ċ          | ie             | Notice related to                                                                                                                                               |
| ž          | utit           | Notice related to                                                                                                                                               |
| Ē          | ide            |                                                                                                                                                                 |
| Column No. | tem identifier |                                                                                                                                                                 |
| Ŭ          | ¥              |                                                                                                                                                                 |
|            |                | Description of data items and requirements                                                                                                                      |
|            |                |                                                                                                                                                                 |
|            |                |                                                                                                                                                                 |
|            |                |                                                                                                                                                                 |
| 9.5.5      | 9NV            | the value of attenuation of the vertically polarized component, at 36 different azimuths in                                                                     |
|            |                | 10° intervals (i.e. 0°, 10°,, 350°), measured in the horizontal plane from True North in a                                                                      |
|            |                | clockwise direction, with respect to the maximum effective radiated power of this                                                                               |
|            |                | component, in dB                                                                                                                                                |
|            |                | For all assignments, except digital broadcasting assignments subject to the GE06                                                                                |
|            |                | Regional Agreement and broadcasting assignments subject to § 5.1.3 of the GE06                                                                                  |
|            |                | Regional Agreement, required if the polarization is vertical or mixed                                                                                           |
| 9.5.6      | 9UH            | the value of attenuation of the horizontally polarized component in the horizontal plane,                                                                       |
|            |                | normalized to 0 dB, at 36 different azimuths in 10° intervals (i.e. 0°, 10°,, 350°),                                                                            |
|            |                | measured in the horizontal plane from True North in a clockwise direction, with respect to                                                                      |
|            |                | the maximum radiated power of this component, in dB                                                                                                             |
|            |                | In the case of a VHF/UHF broadcasting station, for a digital broadcasting assignment                                                                            |
|            |                | subject to the GE06 Regional Agreement and an assignment subject to § 5.1.3 of the GE06 Regional Agreement, required if the polarization is horizontal or mixed |
|            |                | In the case of a transmitting station, for an assignment subject to § 5.1.3 of the GE06                                                                         |
|            |                | Regional Agreement, required if the polarization is horizontal or mixed                                                                                         |
| 9.5.7      | 900            | the value of attenuation of the vertically polarized component in the horizontal plane,                                                                         |
|            |                | normalized to 0 dB, at 36 different azimuths in 10° intervals (i.e. 0°, 10°,, 350°),                                                                            |
|            |                | measured in the horizontal plane from True North in a clockwise direction, with respect to                                                                      |
|            |                | the maximum radiated power of this component, in dB                                                                                                             |
|            |                | In the case of a VHF/UHF broadcasting station, for a digital broadcasting assignment                                                                            |
|            |                | subject to the GE06 Regional Agreement and an assignment subject to § 5.1.3 of the                                                                              |
|            |                | GE06 Regional Agreement, required if the polarization is vertical or mixed                                                                                      |
|            |                | In the case of a transmitting station, for an assignment subject to § 5.1.3 of the GE06                                                                         |
| 9.6        | 90             | Regional Agreement, required if the polarization is vertical or mixed<br>the symbol identifying the type of antenna                                             |
|            | <u> </u>       | Type A – a simple vertical antenna                                                                                                                              |
|            |                | Type B – a directional or omnidirectional antenna of complex construction                                                                                       |
| 9.7        |                | For a type A antenna (simple vertical antenna):                                                                                                                 |
| 9.7.1      | 9EP            | the transmitting antenna's physical length in metres                                                                                                            |
|            |                | Required for the GE75 Regional Agreement                                                                                                                        |
| 9.7.2      | 9F             | the electrical height of the antenna, in degrees                                                                                                                |
|            |                | Required for the RJ81 or RJ88 Regional Agreements                                                                                                               |
| 9.8        |                | For a station subject to the GE75 Regional Agreement with a type B antenna (a                                                                                   |
|            |                | directional antenna, or omnidirectional antenna of complex construction):                                                                                       |
| 9.8.1      | 9GH            | the antenna gain, in dB, in the horizontal plane, at 36 different azimuths in 10° intervals                                                                     |
|            |                | (i.e. 0°, 10°,, 350°), measured in the horizontal plane from True North in a clockwise                                                                          |
|            | L              | direction                                                                                                                                                       |

|     |    |     |    | +   | +   | +   | Broadcasting (sound and television) stations in<br>the VHF/UHF bands up to 960 MHz, for the<br>application of No. 11.2 and No. 9.21                                                                                     |
|-----|----|-----|----|-----|-----|-----|-------------------------------------------------------------------------------------------------------------------------------------------------------------------------------------------------------------------------|
| x   | +  | +   | x  |     |     |     | Broadcasting (sound) stations in the LF/MF bands, for the application of No. 11.2                                                                                                                                       |
|     |    |     |    | +   | +   |     | Transmitting stations (except broadcasting<br>stations in the planned LFMF bands, in the HF<br>bands governed by Article 12, and in the<br>VHF/UHF bands up to 960 MH2, for the<br>application of No. 11.2 and No. 9.21 |
|     |    |     |    |     |     |     | Receiving land stations, for the application of No. 11.9 and No. 9.21                                                                                                                                                   |
|     |    |     |    |     |     |     | Typical transmitting stations, for the application of No. 11.17                                                                                                                                                         |
|     |    |     |    |     |     |     | Maritime mobile frequency allotment, for the application of plan modification under Appendix 25 (Nos. 25/1.1.1, 25/1.1.2, 25/1.25)                                                                                      |
|     |    |     |    |     |     |     | Broadcasting stations in the HF bands, for the application of No. 12.16                                                                                                                                                 |
| 9GH | 9F | 9EP | 9Q | 9UV | 9UH | 9NV | ttem identifier                                                                                                                                                                                                         |

| ö          | fier           | Notice related to                                                                                                                                    |
|------------|----------------|------------------------------------------------------------------------------------------------------------------------------------------------------|
| Z<br>c     | anti           |                                                                                                                                                      |
| Column No. | tem identifier |                                                                                                                                                      |
| ပိ         | ter            |                                                                                                                                                      |
|            | -              | Description of data items and requirements                                                                                                           |
|            |                | Description of data items and requirements                                                                                                           |
|            |                |                                                                                                                                                      |
|            |                |                                                                                                                                                      |
| 9.8.2      | 9GV            | the antenna gain, in dB, in the vertical plane, at 36 different azimuths in 10° intervals                                                            |
| 3.0.Z      | 301            | (i.e. 0°, 10°,, 350°) measured in the horizontal plane from True North in a clockwise                                                                |
|            |                | direction, and at ten different elevations in 10° intervals (i.e. 0°, 10°,, 90°) measured in                                                         |
|            |                | the vertical plane                                                                                                                                   |
|            |                | Note - If administrations have difficulty in providing this information, they can provide a                                                          |
|            |                | reference to any other information that may be of assistance (e.g. ITU-R                                                                             |
|            |                | Recommendation, antenna pattern)<br>Required for an assignment to be used for night-time operation                                                   |
| 9.9        |                | For a station subject to the RJ81 or RJ88 Regional Agreements with a type B antenna                                                                  |
|            |                | (a directional antenna, or omnidirectional antenna of complex construction):                                                                         |
| 9.9.1      | 90             | the symbol identifying the type of antenna radiation pattern (T, M, or E)                                                                            |
| 9.9.2      |                | For antenna radiation pattern type M:                                                                                                                |
| 9.9.2.1    | 9NA            | the serial number of the augmentation as described by items 9IA, 9AA and 9CA                                                                         |
| 9.9.2.2    | 9AA            | the central azimuth of the augmentation (centre of the span) in degrees                                                                              |
| 9.9.2.3    | 9CA            | the total span of the augmentation, in degrees                                                                                                       |
| 9.9.3      |                | For each tower of a type B antenna in the RJ81 or RJ88 Regional Agreements:                                                                          |
| 9.9.3.1    | 9T1            | the serial number of each of the towers whose characteristics are described in items 9T2 to 9T8                                                      |
| 9.9.3.2    | 9T8            | the symbol corresponding to the tower structure                                                                                                      |
| 9.9.3.3    | 9T7            | the electrical height, in degrees, of the tower under consideration                                                                                  |
|            | 070            | Required if the tower is not top-loaded nor sectionalized (see 9.9.4)                                                                                |
| 9.9.3.4    | 9T2            | the ratio of the tower field to the field of the reference tower<br>Required if the antenna consists of two or more towers                           |
| 9.9.3.5    | 9T3            | the positive or negative phase difference in the tower field with respect to the field of the                                                        |
|            |                | reference tower, in degrees                                                                                                                          |
|            |                | Required if the antenna consists of two or more towers                                                                                               |
| 9.9.3.6    | 9T4            | the electrical spacing of the tower from the reference point, in degrees                                                                             |
| 9.9.3.7    | 9T5            | Required if the antenna consists of two or more towers<br>the angular orientation of the tower from the reference point, in degrees (clockwise) from |
| 9.9.3.1    | 910            | True North                                                                                                                                           |
| I          |                | Required if the antenna consists of two or more towers                                                                                               |
| 9.9.4      |                | For each tower of a type B antenna that is top-loaded or sectionalized in accordance                                                                 |
|            |                | with the Regional Administrative MF Broadcasting Conference (Region 2) Rio de                                                                        |
| 0.0.4.4    | OTC A          | Janeiro, 1981 or 1988 Agreements:                                                                                                                    |
| 9.9.4.1    | 9T9A           | the description of a top-loaded or sectionalized tower                                                                                               |
| 9.9.4.2    | 9T9B           | the description of a top-loaded or sectionalized tower<br>Required if tower structure symbol (9T8) is 1, 2, 5, 6, 7, 8 or 9                          |
|            |                |                                                                                                                                                      |

|            | 5              |                                                                                                                                                                                  |
|------------|----------------|----------------------------------------------------------------------------------------------------------------------------------------------------------------------------------|
| Column No. | tem identifier | Notice related to                                                                                                                                                                |
| Ē          | den            |                                                                                                                                                                                  |
| - Po       | <u> </u>       |                                                                                                                                                                                  |
| U          | lte            |                                                                                                                                                                                  |
|            |                | Description of data items and requirements                                                                                                                                       |
|            |                |                                                                                                                                                                                  |
|            |                |                                                                                                                                                                                  |
|            |                |                                                                                                                                                                                  |
| 9.9.4.3    | 9Т9С           | the description of a top-loaded or sectionalized tower                                                                                                                           |
|            |                | Required if the tower structure symbol (9T8) is 2, 5, 7 or 8                                                                                                                     |
| 9.9.4.4    | 9T9D           | the description of a top-loaded or sectionalized tower                                                                                                                           |
|            |                | Required if tower structures symbol (9T8) is 2, 5 or 8                                                                                                                           |
| 10         |                | HOURS OF OPERATION                                                                                                                                                               |
| 10.1       | 10B            | the regular hours of operation (in hours and minutes from to) of the frequency                                                                                                   |
| 10.2       | 400.4          | assignment, in UTC                                                                                                                                                               |
|            | 10BA           | the local operation period code (see the Preface)                                                                                                                                |
| 10.3       | 10D            | the estimated peak hours of traffic                                                                                                                                              |
| 10.4       | 10E            | the estimated daily volume of traffic                                                                                                                                            |
| 11         |                | COORDINATION AND AGREEMENT                                                                                                                                                       |
| 11.1       | 11             | the symbol of each administration with which coordination has been successfully effected                                                                                         |
|            |                | Required if coordination is necessary and has been obtained pursuant to the relevant                                                                                             |
|            |                | provisions of the Radio Regulations                                                                                                                                              |
| 11.2       | 11D            | a declaration by the notifying administration that all conditions associated with the remark                                                                                     |
|            |                | are fully met for recording the submitted assignment in the Master International Frequency<br>Register                                                                           |
|            |                | Required for a digital broadcasting assignment subject to § 5.1.2 of the GE06 Regional                                                                                           |
|            |                | Agreement                                                                                                                                                                        |
| 11.3       | 11C            | a signed commitment from the notifying administration that the submitted assignment for                                                                                          |
|            |                | recording in the Master International Frequency Register shall not cause unacceptable                                                                                            |
|            |                | interference and shall not claim protection                                                                                                                                      |
| 11.4       | 11E            | Required for an assignment subject to § 5.1.8 of the GE06 Regional Agreement                                                                                                     |
| 11.4       | I''E           | a signed commitment from the notifying administration that the submitted assignment for<br>recording in the Master International Frequency Register shall not cause unacceptable |
|            |                | interference and shall not claim protection                                                                                                                                      |
|            |                | Required for an assignment subject to § 5.2.6 of the GE06 Regional Agreement                                                                                                     |
| 12         |                | OPERATING ADMINISTRATION OR AGENCY                                                                                                                                               |
| 12.1       | 12A            | the symbol for the operating agency                                                                                                                                              |
| 12.2       | 12B            | the symbol for the address of the administration responsible for the station and to which                                                                                        |
|            | 1              | communication should be sent on urgent matters regarding interference, quality of                                                                                                |
|            |                | emissions and questions referring to the technical operation of the circuit (see Article 15,                                                                                     |
|            |                | also the Preface)                                                                                                                                                                |
|            |                | In the case of a VHF/UHF broadcasting station, transmitting station, or a receiving land                                                                                         |
| 13         |                | station, required for application of Article 11 REMARKS                                                                                                                          |
| 13<br>13.1 | 13C            |                                                                                                                                                                                  |
| 13.1       | 130            | Remarks for assisting the Bureau in processing the notice                                                                                                                        |

| Broadcasting (sound and television) stations in<br>the VHF/UHF bands up to 960 MHz, for the<br>application of No. 11.2 and No. 9.21 | Broadcasting (sound) stations in the LF/MF bands, for the application of No. 11.2 | Transmitting stations (except broadcasting<br>stations in the planned LFMF bands, in the HF<br>bands governed by Article 12, and in the<br>VHF/UHF bands up to 960 MH3), for the<br>application of No. 11.2 and No. 9.21 | Receiving land stations, for the application of No. 11.9 and No. 9.21 | Typical transmitting stations, for the application of No. 11.17 | Martitime mobile frequency allotment, for the application of plan modification under Appendix 25/1.1.1, 25/1.1.2, 23/1.25) | Broadcasting stations in the HF bands, for the application of No. 12.16 | ttem identifier |
|-------------------------------------------------------------------------------------------------------------------------------------|-----------------------------------------------------------------------------------|--------------------------------------------------------------------------------------------------------------------------------------------------------------------------------------------------------------------------|-----------------------------------------------------------------------|-----------------------------------------------------------------|----------------------------------------------------------------------------------------------------------------------------|-------------------------------------------------------------------------|-----------------|
|                                                                                                                                     | +                                                                                 |                                                                                                                                                                                                                          |                                                                       |                                                                 |                                                                                                                            |                                                                         | 9T9D            |
|                                                                                                                                     | +                                                                                 |                                                                                                                                                                                                                          |                                                                       |                                                                 |                                                                                                                            |                                                                         |                 |
| x                                                                                                                                   | 0                                                                                 | x                                                                                                                                                                                                                        | x                                                                     | x                                                               | x                                                                                                                          | х                                                                       | 10B             |
| <b>^</b>                                                                                                                            | x                                                                                 | ^                                                                                                                                                                                                                        | ^                                                                     | ^                                                               | <b>^</b>                                                                                                                   | ^                                                                       | 10BA            |
|                                                                                                                                     | ^                                                                                 |                                                                                                                                                                                                                          |                                                                       |                                                                 | x                                                                                                                          |                                                                         | 10D             |
|                                                                                                                                     |                                                                                   |                                                                                                                                                                                                                          |                                                                       |                                                                 | X<br>X                                                                                                                     |                                                                         | 10E             |
|                                                                                                                                     |                                                                                   |                                                                                                                                                                                                                          |                                                                       |                                                                 |                                                                                                                            |                                                                         | <u>n</u>        |
| +                                                                                                                                   | ο                                                                                 | +                                                                                                                                                                                                                        | +                                                                     | ο                                                               | +                                                                                                                          |                                                                         | 11              |
| +                                                                                                                                   |                                                                                   |                                                                                                                                                                                                                          |                                                                       |                                                                 |                                                                                                                            |                                                                         | 11D             |
| +                                                                                                                                   |                                                                                   |                                                                                                                                                                                                                          |                                                                       |                                                                 |                                                                                                                            |                                                                         | 11C             |
|                                                                                                                                     |                                                                                   |                                                                                                                                                                                                                          |                                                                       |                                                                 |                                                                                                                            |                                                                         |                 |
|                                                                                                                                     |                                                                                   | +                                                                                                                                                                                                                        | +                                                                     | +                                                               |                                                                                                                            |                                                                         | 11E             |
|                                                                                                                                     |                                                                                   |                                                                                                                                                                                                                          |                                                                       | -                                                               |                                                                                                                            |                                                                         |                 |
| 0                                                                                                                                   | 0                                                                                 | 0                                                                                                                                                                                                                        | 0                                                                     | 0                                                               |                                                                                                                            | 0                                                                       | 12A             |
| +                                                                                                                                   | x                                                                                 | +                                                                                                                                                                                                                        | +                                                                     | х                                                               |                                                                                                                            | x                                                                       | 12B             |
|                                                                                                                                     |                                                                                   |                                                                                                                                                                                                                          |                                                                       |                                                                 |                                                                                                                            |                                                                         | 400             |
| 0                                                                                                                                   | 0                                                                                 | 0                                                                                                                                                                                                                        | 0                                                                     | 0                                                               | 0                                                                                                                          | 0                                                                       | 13C             |

## PAGE LAISSEE EN BLANC INTENTIONNELLEMENT

## PAGE INTENTIONALLY LEFT BLANK

#### TABLE 2

# Characteristics for high altitude platform stations (HAPS) frequency assignments in the terrestrial services

| ttem identifier | 1 - GENERAL CHARACTERISTICS OF THE HAPS                                                                                                                                                                                                                                                                                                                                       | Transmitting station in the bands listed in No. 5.388A for the application of No. 11.2 | Receiving station in the bands<br>listed in No. 5.388A for the<br>application of No. 11.9 | Transmitting station in the<br>bands listed in Nos. 5.537A<br>and 5.552A for the application<br>of No. 11.2 | Receiving station in the bands<br>listed in Nos. 5.543A and<br>5.552A for the application of<br>No. 11.9 | Item identifier |
|-----------------|-------------------------------------------------------------------------------------------------------------------------------------------------------------------------------------------------------------------------------------------------------------------------------------------------------------------------------------------------------------------------------|----------------------------------------------------------------------------------------|-------------------------------------------------------------------------------------------|-------------------------------------------------------------------------------------------------------------|----------------------------------------------------------------------------------------------------------|-----------------|
|                 | GENERAL INFORMATION                                                                                                                                                                                                                                                                                                                                                           |                                                                                        |                                                                                           |                                                                                                             |                                                                                                          |                 |
| 1.B             | the symbol of the notifying administration (see the Preface)                                                                                                                                                                                                                                                                                                                  | X                                                                                      | X                                                                                         | X                                                                                                           | X                                                                                                        | 1.B             |
| 1.D             | the provision code of the Radio Regulations under which the notice has<br>been submitted                                                                                                                                                                                                                                                                                      | x                                                                                      | x                                                                                         | X                                                                                                           | x                                                                                                        | 1. D            |
| 1.ID1           | the unique identifier given by the administration to the station                                                                                                                                                                                                                                                                                                              | x                                                                                      | x                                                                                         | X                                                                                                           | х                                                                                                        | 1.ID1           |
|                 | LOCATION OF THE STATION                                                                                                                                                                                                                                                                                                                                                       |                                                                                        |                                                                                           |                                                                                                             |                                                                                                          |                 |
| 1.4.a           | the name by which the station is known                                                                                                                                                                                                                                                                                                                                        | x                                                                                      | X                                                                                         | X                                                                                                           | X                                                                                                        | 1.4.a           |
| 1.4.b           | the code of the geographical area, above which the station is located (see the Preface)                                                                                                                                                                                                                                                                                       | x                                                                                      | x                                                                                         | x                                                                                                           | x                                                                                                        | 1.4.b           |
| 1.4.c           | the nominal geographical coordinates of the station<br>Latitude and longitude are provided in degrees, minutes<br>and seconds                                                                                                                                                                                                                                                 | x                                                                                      | x                                                                                         | x                                                                                                           | x                                                                                                        | 1.4.c           |
| 1.4.h           | the nominal altitude of the station above mean sea level, in metres                                                                                                                                                                                                                                                                                                           | X                                                                                      | X                                                                                         | X                                                                                                           | X                                                                                                        | 1.4.h           |
| 1.4.t           | Station location tolerances:                                                                                                                                                                                                                                                                                                                                                  |                                                                                        |                                                                                           |                                                                                                             |                                                                                                          | 1.4.t           |
| 1.4.t.1.a       | the planned latitudinal tolerance northerly limit, using d.m.s units                                                                                                                                                                                                                                                                                                          | Х                                                                                      | X                                                                                         | X                                                                                                           | X                                                                                                        | 1.4.t.1.a       |
| 1.4.t.1.b       | the planned latitudinal tolerance southerly limit, using d.m.s units                                                                                                                                                                                                                                                                                                          | X                                                                                      | X                                                                                         | X                                                                                                           | X                                                                                                        | 1.4.t.1.b       |
| 1.4.t.2.a       | the planned longitudinal tolerance easterly limit, using d.m.s units                                                                                                                                                                                                                                                                                                          | X                                                                                      | X                                                                                         | X                                                                                                           | X                                                                                                        | 1.4.t.2.a       |
| 1.4.t.2.b       | the planned longitudinal tolerance westerly limit, using d.m.s units                                                                                                                                                                                                                                                                                                          | X                                                                                      | X                                                                                         | Х                                                                                                           | X                                                                                                        | 1.4.t.2.b       |
| 1.4.t.3         | the planned altitudinal tolerance, in metres                                                                                                                                                                                                                                                                                                                                  | X                                                                                      | X                                                                                         | X                                                                                                           | X                                                                                                        | 1.4.t.3         |
|                 | COMPLIANCE WITH TECHNICAL OR OPERATIONAL LIMITS                                                                                                                                                                                                                                                                                                                               |                                                                                        |                                                                                           |                                                                                                             |                                                                                                          |                 |
| 1.14.b          | a commitment that the HAPS does not exceed an out-of-band pfd of                                                                                                                                                                                                                                                                                                              |                                                                                        |                                                                                           |                                                                                                             |                                                                                                          | 1.14.b          |
|                 | -165 dB(W/(m <sup>2</sup> · 4 kHz)) at the Earth's surface in the bands 2 160-<br>2 200 MHz in Region 2 and 2 170-2 200 MHz in Regions 1 and 3 (see                                                                                                                                                                                                                           | x                                                                                      |                                                                                           |                                                                                                             |                                                                                                          |                 |
| 1.14.c          | Resolution 221 (Rev.WRC-07))<br>a commitment that the HAPS does not exceed the out-of-band pfd                                                                                                                                                                                                                                                                                |                                                                                        |                                                                                           |                                                                                                             |                                                                                                          | 1.14.c          |
| 1.14.0          | limits of $-165 \text{ dB}(W)(\text{m}^2 \cdot \text{MHz}))$ for angles of arrival (θ) less than 5° above the horizontal plane, $-165 + 1.75 (\theta - 5) \text{ dB}(W)(\text{m}^2 \cdot \text{MHz}))$ for angles of arrival between 5° and 25° and $-130 \text{ dB}(W/(\text{m}^2 \cdot \text{MHz}))$ for                                                                    | x                                                                                      |                                                                                           |                                                                                                             |                                                                                                          | 1.14.0          |
|                 | angles of arrival between 25° and 90° (see Resolution 221<br>(Rev.WRC-07))                                                                                                                                                                                                                                                                                                    |                                                                                        |                                                                                           |                                                                                                             |                                                                                                          |                 |
| 1.14.d          | a commitment that the unwanted power density into the HAPS ground<br>station antenna in the band 31.3-31.8 GHz shall not exceed<br>– 106 dB(W/MHz) under clear-sky conditions and –100 dB(W/MHz)<br>under rainy conditions (see Resolution 145 (Rev.WRC-07))                                                                                                                  |                                                                                        |                                                                                           |                                                                                                             | +                                                                                                        | 1.14.d          |
|                 | Required in the band 31-31.3 GHz                                                                                                                                                                                                                                                                                                                                              |                                                                                        |                                                                                           |                                                                                                             |                                                                                                          |                 |
| 1.14.e          | a commitment that the maximum power density into an ubiquitous<br>HAPS ground station antenna in the Urban Area Coverage (UAC) shall<br>not exceed 6.4 dB(W/MHz) for elevation angles of ground station<br>antenna greater than 30° and less than or equal to 90° (see Resolution<br>122 (Rev.WRC-07))<br>Required in the bands 47.2-47.5 GHz and 47.9-48.2 GHz               |                                                                                        |                                                                                           |                                                                                                             | +                                                                                                        | 1.14.e          |
| 1.14.f          | a commitment that the maximum power density into an ubiquitous<br>HAPS ground station antenna in the Suburban Area Coverage (SAC)<br>shall not exceed 22.57 dB(W/MHz) for elevation angles of ground<br>station antenna greater than 15° and less than or equal to 30° (see<br>Resolution <b>122 (Rev.VIRC-07)</b> )<br>Required in the bands 47.2-47.5 GHz and 47.9-48.2 GHz |                                                                                        |                                                                                           |                                                                                                             | +                                                                                                        | 1.14.f          |

| Item identifier | 1 - GENERAL CHARACTERISTICS OF THE HAPS                                                                                                                                                                                                                                                                                                                       | Transmitting station in the bands listed in No. 5.38A for the application of No. 11.2 | Receiving station in the bands<br>listed in No. 5.388A for the<br>application of No. 11.9 | Transmitting station in the<br>bands listed in Nos. 5.537A<br>and 5.552A for the application<br>of No. 11.2 | Receiving station in the bands<br>listed in Nos. 5.543A and<br>5.552A for the application of<br>No. 11.9 | Item identifier |
|-----------------|---------------------------------------------------------------------------------------------------------------------------------------------------------------------------------------------------------------------------------------------------------------------------------------------------------------------------------------------------------------|---------------------------------------------------------------------------------------|-------------------------------------------------------------------------------------------|-------------------------------------------------------------------------------------------------------------|----------------------------------------------------------------------------------------------------------|-----------------|
| 1.14.g          | a commitment that the maximum power density into an ubiquitous<br>HAPS ground station antenna in the Rural Area Coverage (RAC) shall<br>not exceed 28 dB(W/MHz) for elevation angles of ground station<br>antenna greater than 5° and less than or equal to 15° (see Resolution<br>122 (Rev.WRC-07))<br>Required in the bands 47.2-47.5 GHz and 47.9-48.2 GHz |                                                                                       |                                                                                           |                                                                                                             | +                                                                                                        | 1.14.g          |
| 1.14.h          | a commitment that the separation distance between the nadir of the<br>HAPS and a radio astronomy station operating in the band 48.94-<br>49.04 GHz within the territory of another administration shall exceed<br>50 km (see Resolution <b>122 (Rev.WRC-07)</b> )<br>Required in the bands 47.2-47.5 GHz and 47.9-48.2 GHz                                    |                                                                                       |                                                                                           | +                                                                                                           |                                                                                                          | 1.14.h          |
|                 | COORDINATION AND AGREEMENT                                                                                                                                                                                                                                                                                                                                    |                                                                                       |                                                                                           | 1                                                                                                           |                                                                                                          |                 |
| 1.11.a          | the symbol of each administration with which coordination has been<br>successfully effected, including where the agreement is to exceed the<br>limits prescribed in the Radio Regulations<br>Required if coordination is necessary and has been obtained<br>pursuant to the relevant provisions of the Radio Regulations                                      | +                                                                                     | +                                                                                         | +                                                                                                           | +                                                                                                        | 1.11.a          |
|                 | OPERATING ADMINISTRATION OR AGENCY                                                                                                                                                                                                                                                                                                                            |                                                                                       |                                                                                           |                                                                                                             |                                                                                                          |                 |
| 1.12.a          | the symbol for the operating agency                                                                                                                                                                                                                                                                                                                           | 0                                                                                     | 0                                                                                         | 0                                                                                                           | 0                                                                                                        | 1.12.a          |
| 1.12.b          | the symbol for the address of the administration responsible for the<br>station and to which communication should be sent on urgent matters<br>regarding interference, quality of emissions and questions referring to<br>the technical operation of the circuit (see Article <b>15</b> )                                                                     | x                                                                                     | x                                                                                         | x                                                                                                           | x                                                                                                        | 1.12.b          |
|                 | REMARKS                                                                                                                                                                                                                                                                                                                                                       |                                                                                       |                                                                                           | 1                                                                                                           |                                                                                                          |                 |
| 1.13.c          | Remarks for assisting the Bureau in processing the notice                                                                                                                                                                                                                                                                                                     | 0                                                                                     | 0                                                                                         | 0                                                                                                           | 0                                                                                                        | 1.13.c          |

| Item identifier | 2 - CHARACTERISTICS TO BE PROVIDED FOR EACH INDIVIDUAL<br>OR COMPOSITE HAPS ANTENNA BEAM                                                                                                                                                                                                                                                                                                                                                                                                                                                                                                                                                                                                                                                                                                | Transmitting station in the bands<br>listed in No. 5.388A for the<br>application of No. 11.2 | Receiving station in the bands<br>listed in No. 5.388A for the<br>application of No. 11.9 | Transmitting station in the bands<br>listed in Nos. 5.537A and 5.552A for<br>the application of No. 11.2 | Receiving station in the bands<br>listed in Nos. 5.543A and 5.552A for<br>the application of No. 11.9 | Item identifier |
|-----------------|-----------------------------------------------------------------------------------------------------------------------------------------------------------------------------------------------------------------------------------------------------------------------------------------------------------------------------------------------------------------------------------------------------------------------------------------------------------------------------------------------------------------------------------------------------------------------------------------------------------------------------------------------------------------------------------------------------------------------------------------------------------------------------------------|----------------------------------------------------------------------------------------------|-------------------------------------------------------------------------------------------|----------------------------------------------------------------------------------------------------------|-------------------------------------------------------------------------------------------------------|-----------------|
|                 | IDENTIFICATION AND DIRECTION OF THE HAPS ANTENNA BEAM                                                                                                                                                                                                                                                                                                                                                                                                                                                                                                                                                                                                                                                                                                                                   |                                                                                              |                                                                                           |                                                                                                          |                                                                                                       |                 |
| 2.1.a           | the designation of the HAPS antenna beam                                                                                                                                                                                                                                                                                                                                                                                                                                                                                                                                                                                                                                                                                                                                                | X                                                                                            | X                                                                                         | X                                                                                                        | X                                                                                                     | 2.1.a           |
| 2.1.b           | an indicator showing whether the antenna beam, under 2.1.a, is fixed or<br>whether it is steerable and/or reconfigurable                                                                                                                                                                                                                                                                                                                                                                                                                                                                                                                                                                                                                                                                | x                                                                                            | х                                                                                         | х                                                                                                        | х                                                                                                     | 2.1.b           |
| 2.1.c           | an indicator showing whether the HAPS antenna tracks the service<br>area                                                                                                                                                                                                                                                                                                                                                                                                                                                                                                                                                                                                                                                                                                                | X                                                                                            |                                                                                           | х                                                                                                        |                                                                                                       | 2.1.c           |
| 2.1.d           | an indicator showing whether the antenna beam is individual or<br>composite beam                                                                                                                                                                                                                                                                                                                                                                                                                                                                                                                                                                                                                                                                                                        | x                                                                                            | х                                                                                         | х                                                                                                        | x                                                                                                     | 2.1.d           |
|                 | ANTENNA CHARACTERISTICS                                                                                                                                                                                                                                                                                                                                                                                                                                                                                                                                                                                                                                                                                                                                                                 |                                                                                              |                                                                                           |                                                                                                          |                                                                                                       |                 |
| 2.9.g           | the maximum co-polar isotropic gain                                                                                                                                                                                                                                                                                                                                                                                                                                                                                                                                                                                                                                                                                                                                                     | X                                                                                            | X                                                                                         | X                                                                                                        | X                                                                                                     | 2.9.g           |
| 2.9.j           | the measured radiation pattern of the antenna, the reference radiation<br>pattern or the symbols in standard references to be used for<br>coordination                                                                                                                                                                                                                                                                                                                                                                                                                                                                                                                                                                                                                                  | x                                                                                            | x                                                                                         |                                                                                                          |                                                                                                       | 2.9.j           |
| 2.9.gp          | the co-polar antenna gain contours plotted on a map of the Earth's<br>surface, preferably in a radial projection from the HAPS onto a plane<br>perpendicular to the axis from the centre of the Earth to the HAPS<br>The HAPS antenna gain contours shall be drawn as isolines of the<br>isotropic gain, relative to the maximum antenna gain, when any of<br>these contours is located either totally or partially outside the territory<br>of the notifying administration<br>The antenna gain contours shall include the effects of the planned<br>longitudinal and latitudinal tolerance, planned altitudinal tolerance<br>and the pointing accuracy of the antenna, taking into consideration<br>the movement of the HAPS antenna boresight around the effective<br>boresight area | x                                                                                            | x                                                                                         | x                                                                                                        | x                                                                                                     | 2.9.gp          |

| Item identifier | 3 - CHARACTERISTICS TO BE PROVIDED FOR EACH FREQUENCY<br>ASSIGNMENT FOR EACH INDIVIDUAL OR COMPOSITE HAPS<br>ANTENNA BEAM     | Transmitting station in the bands listed<br>in No. 5.388A for the application of<br>No. 11.2 | Receiving station in the bands listed in<br>No. 5.388A for the application of<br>No. 11.9 | Transmitting station in the bands listed<br>in Nos. 5.537A and 5.552Afor the<br>application of No. 11.2 | Receiving station in the bands listed in<br>Nos. 5.543A and 5.552A for the<br>application of No. 11.9 | Item identifier |
|-----------------|-------------------------------------------------------------------------------------------------------------------------------|----------------------------------------------------------------------------------------------|-------------------------------------------------------------------------------------------|---------------------------------------------------------------------------------------------------------|-------------------------------------------------------------------------------------------------------|-----------------|
|                 | ASSIGNED FREQUENCY                                                                                                            |                                                                                              |                                                                                           |                                                                                                         |                                                                                                       |                 |
| 3.1.a           | the assigned frequency, as defined in No. 1.148                                                                               | X                                                                                            | X                                                                                         | Х                                                                                                       | X                                                                                                     | 3.1.a           |
| 3.1.b           | the reference frequency, as defined in Article 1                                                                              |                                                                                              | +                                                                                         |                                                                                                         | +                                                                                                     | 3.1.b           |
|                 | Required if the modulation envelope is asymmetric                                                                             | +                                                                                            | Ŧ                                                                                         | +                                                                                                       | T                                                                                                     |                 |
|                 | DATE OF OPERATION                                                                                                             |                                                                                              |                                                                                           |                                                                                                         |                                                                                                       |                 |
| 3.2.c           | the date (actual or foreseen, as appropriate) of bringing the frequency                                                       | x                                                                                            | x                                                                                         | х                                                                                                       | x                                                                                                     | 3.2.c           |
|                 | assignment (new or modified) into use                                                                                         |                                                                                              | <u>^</u>                                                                                  |                                                                                                         |                                                                                                       |                 |
|                 | LOCATION OF THE ASSOCIATED ANTENNA(S)                                                                                         |                                                                                              |                                                                                           |                                                                                                         |                                                                                                       |                 |
|                 | For an area in which associated transmitting/receiving ground                                                                 |                                                                                              |                                                                                           |                                                                                                         |                                                                                                       |                 |
| 3.5.c.a         | station(s) operate:<br>the geographical coordinates of a given zone                                                           |                                                                                              |                                                                                           |                                                                                                         |                                                                                                       | 3.5.c.a         |
| 3.5.C.a         | A minimum of six geographical coordinates of a given zone                                                                     |                                                                                              |                                                                                           |                                                                                                         |                                                                                                       | 5.5.C.a         |
|                 | minutes and seconds                                                                                                           |                                                                                              |                                                                                           |                                                                                                         |                                                                                                       |                 |
|                 | NOTE – For the fixed service in the bands 47.2-47.5 GHz and                                                                   |                                                                                              |                                                                                           |                                                                                                         |                                                                                                       |                 |
|                 | 47.9-48.2 GHz the geographical coordinates are provided for each of                                                           | +                                                                                            | +                                                                                         | +                                                                                                       | +                                                                                                     |                 |
|                 | the UAC, SAC and if applicable RAC (see the most recent version of                                                            |                                                                                              |                                                                                           | •                                                                                                       |                                                                                                       |                 |
|                 | Recommendation ITU-R F.1500)                                                                                                  |                                                                                              |                                                                                           |                                                                                                         |                                                                                                       |                 |
|                 | Required if neither a circular area (3.5.e and 3.5.f) nor a                                                                   |                                                                                              |                                                                                           |                                                                                                         |                                                                                                       |                 |
|                 | geographical area (3.5.d) are provided                                                                                        |                                                                                              |                                                                                           |                                                                                                         |                                                                                                       |                 |
| 3.5.d           | the code of the geographical area (see the Preface)                                                                           |                                                                                              |                                                                                           |                                                                                                         |                                                                                                       | 3.5.d           |
|                 | NOTE – For the fixed service in the bands 47.2-47.5 GHz and                                                                   |                                                                                              |                                                                                           |                                                                                                         |                                                                                                       |                 |
|                 | 47.9-48.2 GHz separate geographical areas are provided for each of                                                            |                                                                                              |                                                                                           |                                                                                                         |                                                                                                       |                 |
|                 | the UAC, SAC and if applicable RAC (see the most recent version of                                                            | +                                                                                            | +                                                                                         | +                                                                                                       | +                                                                                                     |                 |
|                 | Recommendation ITU-R F.1500)<br>Required if neither a circular area (3.5.e and 3.5.f) nor the                                 |                                                                                              |                                                                                           |                                                                                                         |                                                                                                       |                 |
|                 | geographical coordinates of a given zone (3.5.c.a) are provided                                                               |                                                                                              |                                                                                           |                                                                                                         |                                                                                                       |                 |
| 3.5.e           | the geographical coordinates of the centre of the circular area in which                                                      |                                                                                              |                                                                                           |                                                                                                         |                                                                                                       | 3.5.e           |
| 0.0.0           | the associated ground station(s) are operating                                                                                |                                                                                              |                                                                                           |                                                                                                         |                                                                                                       | 0.0.0           |
|                 | The latitude and longitude are provided in degrees, minutes and                                                               |                                                                                              |                                                                                           |                                                                                                         |                                                                                                       |                 |
|                 | seconds                                                                                                                       |                                                                                              |                                                                                           |                                                                                                         |                                                                                                       |                 |
|                 | NOTE – For the fixed service in the bands 47.2-47.5 GHz and                                                                   |                                                                                              |                                                                                           |                                                                                                         |                                                                                                       |                 |
|                 | 47.9-48.2 GHz different centres of the circular area may be provided                                                          | +                                                                                            | +                                                                                         | +                                                                                                       | +                                                                                                     |                 |
|                 | for the UAC, SAC and if applicable RAC (see the most recent version                                                           |                                                                                              |                                                                                           |                                                                                                         |                                                                                                       |                 |
|                 | of Recommendation ITU-R F.1500)                                                                                               |                                                                                              |                                                                                           |                                                                                                         |                                                                                                       |                 |
|                 | Required if neither a geographical area (3.5.d) or geographical                                                               |                                                                                              |                                                                                           |                                                                                                         |                                                                                                       |                 |
| 254             | coordinates of a given zone (3.5.c.a) are provided                                                                            |                                                                                              |                                                                                           |                                                                                                         |                                                                                                       | 2.5.4           |
| 3.5.f           | the radius, in km, of the circular area                                                                                       |                                                                                              |                                                                                           |                                                                                                         |                                                                                                       | 3.5.f           |
|                 | NOTE – For the fixed service in the bands 47.2-47.5 GHz and 47.9-48.2 GHz, a separate radius is provided for each of the UAC, |                                                                                              |                                                                                           |                                                                                                         |                                                                                                       |                 |
|                 | SAC and if applicable RAC (see the most recent version of                                                                     | L _                                                                                          | L 1                                                                                       |                                                                                                         | L 1                                                                                                   |                 |
|                 | Recommendation ITU-R F.1500)                                                                                                  | T                                                                                            | -                                                                                         | т                                                                                                       | - T                                                                                                   |                 |
|                 | Required if neither a geographical area (3.5.d) nor geographical                                                              |                                                                                              |                                                                                           |                                                                                                         |                                                                                                       |                 |
|                 | coordinates of a given zone (3.5.c.a) are provided                                                                            |                                                                                              |                                                                                           |                                                                                                         |                                                                                                       |                 |

| Item identifier | 3 - CHARACTERISTICS TO BE PROVIDED FOR EACH FREQUENCY<br>ASSIGNMENT FOR EACH INDIVIDUAL OR COMPOSITE HAPS<br>ANTENNA BEAM                                                                                                                              | Transmitting station in the bands listed<br>in No. 5.388A for the application of<br>No. 11.2 | Receiving station in the bands listed in<br>No. 5.388A for the application of<br>No. 11.9 | Transmitting station in the bands listed<br>in Nos. 5.537A and 5.552Afor the<br>application of No. 11.2 | Receiving station in the bands listed in<br>Nos. 5.543A and 5.552A for the<br>application of No. 11.9 | Item identifier |
|-----------------|--------------------------------------------------------------------------------------------------------------------------------------------------------------------------------------------------------------------------------------------------------|----------------------------------------------------------------------------------------------|-------------------------------------------------------------------------------------------|---------------------------------------------------------------------------------------------------------|-------------------------------------------------------------------------------------------------------|-----------------|
|                 | CLASS OF STATION AND NATURE OF SERVICE                                                                                                                                                                                                                 |                                                                                              |                                                                                           | r                                                                                                       | ·                                                                                                     | П               |
| 3.6.a           | the class of station, using the symbols from the Preface                                                                                                                                                                                               | X                                                                                            | X                                                                                         | X                                                                                                       | X                                                                                                     | 3.6.a           |
| 3.6.b           | the nature of service, using the symbols from the Preface                                                                                                                                                                                              | X                                                                                            | X                                                                                         | X                                                                                                       | X                                                                                                     | 3.6.b           |
|                 | CLASS OF EMISSION AND NECESSARY BANDWIDTH<br>(in accordance with Article 2 and Appendix 1)                                                                                                                                                             |                                                                                              |                                                                                           |                                                                                                         |                                                                                                       |                 |
| 3.7.a           | the class of emission                                                                                                                                                                                                                                  | X                                                                                            | X                                                                                         | Х                                                                                                       | X                                                                                                     | 3.7.a           |
| 3.7.b           | the necessary bandwidth                                                                                                                                                                                                                                | Х                                                                                            | X                                                                                         | Х                                                                                                       | X                                                                                                     | 3.7.b           |
|                 | POWER CHARACTERISTICS OF THE TRANSMISSION                                                                                                                                                                                                              |                                                                                              |                                                                                           |                                                                                                         |                                                                                                       |                 |
| 3.8.            | the symbol (X, Y or Z, as appropriate) describing the type of power<br>(see Article 1) corresponding to the class of emission                                                                                                                          | х                                                                                            | x                                                                                         | х                                                                                                       | x                                                                                                     | 3.8.            |
| 3.8.aa          | the power delivered to the antenna, in dBW, including the level of<br>power control in 3.8.BA<br>NOTE – For a receiving HAPS, the power delivered to the antenna<br>refers to the associated transmitting ground station(s)                            | x                                                                                            |                                                                                           | x                                                                                                       | x                                                                                                     | 3.8.aa          |
| 3.8AB           | the maximum power density <sup>1</sup> averaged over the worst 1 MHz band delivered to the antenna                                                                                                                                                     | х                                                                                            |                                                                                           | х                                                                                                       |                                                                                                       | 3.8AB           |
| 3.8.BA          | the range of power control, in dB<br>NOTE – For a receiving HAPS, the power control refers to its use by<br>the associated transmitting ground station(s)<br>In the case of a receiving HAPS, required in the bands<br>47.2-47.5 GHz and 47.9-48.2 GHz | x                                                                                            |                                                                                           |                                                                                                         | +                                                                                                     | 3.8.BA          |
|                 | POLARIZATION AND RECEIVING SYSTEM NOISE TEMPERATURE                                                                                                                                                                                                    |                                                                                              |                                                                                           |                                                                                                         |                                                                                                       |                 |
| 3.9.d           | the code indicating the type of polarization (see the Preface)                                                                                                                                                                                         | Х                                                                                            | X                                                                                         | X                                                                                                       | X                                                                                                     | 3.9.d           |
| 3.9.j           | the reference radiation pattern of the associated ground station(s)<br>Required in the bands 47.2-47.5 GHz and 47.9-48.2 GHz                                                                                                                           |                                                                                              |                                                                                           | +                                                                                                       | +                                                                                                     | 3.9.j           |
| 3.9.k           | the lowest total receiving system noise temperature, in kelvins, referred<br>to the output of the receiving antenna                                                                                                                                    |                                                                                              | х                                                                                         |                                                                                                         | x                                                                                                     | 3.9.k           |
|                 | HOURS OF OPERATION                                                                                                                                                                                                                                     |                                                                                              |                                                                                           |                                                                                                         | -                                                                                                     |                 |
| 3.10.b          | the regular hours of operation (in hours and minutes from to) of<br>the frequency assignment, in UTC                                                                                                                                                   | x                                                                                            | x                                                                                         | x                                                                                                       | x                                                                                                     | 3.10.b          |

MOD COM6/398/6 (B21/415/6)

### ANNEX 2

### Characteristics of satellite networks, earth stations or radio astronomy stations<sup>2</sup> (Rev.WRC-07)

#### Information relating to the data listed in the following Tables

In many cases the data requirements involve the use of standard symbols in submissions to the Radiocommunication Bureau. These standard symbols may be found in the "Preface to the BR International Frequency Information Circular", (BR IFIC) (Space Services), the ITU-R webpage and the Space Radiocommunication Stations on DVD-ROM. (In the Table, this is referred to simply as "the Preface".) Information relating to the provision of data may also be found in ITU-R Recommendations, for example, information on the mask data can be found in the most recent version of Recommendation ITU-R S.1503, and the most recent version of Recommendation ITU-R SM.1413 provides general information related to submission of data.

#### Key to the symbols used in Tables A, B, C and D

| Х | Mandatory information                                                           |
|---|---------------------------------------------------------------------------------|
| + | Mandatory under the conditions specified in column 2                            |
| 0 | Optional information                                                            |
| С | Mandatory if used as a basis to effect coordination with another administration |
|   | The data item is not applicable to the corresponding notice                     |

#### **Reading the Appendix 4 Tables**

The rules used to link the sign with the text are based on the Table column headings covering specific procedures and specific services.

If any data item has a condition attached to it, then it has a "+".

| A.6.c | if agreement has been reached, the related provision code (see the Preface) |        | + | $\bigcap$ | A.6.c § |  |
|-------|-----------------------------------------------------------------------------|--------|---|-----------|---------|--|
|       |                                                                             | $\sim$ |   | ~~        |         |  |

| C.8.f.1 the space station's nominal equivalent isotropically radiated power(s)<br>(e.i.r.p.) on the beam axis<br>Required only for a space-to-space link |  | + |  | C.8.f.1 |
|----------------------------------------------------------------------------------------------------------------------------------------------------------|--|---|--|---------|
|----------------------------------------------------------------------------------------------------------------------------------------------------------|--|---|--|---------|

<sup>2</sup> See footnote 1.

1

2 Data items grouped under a common subheading that limits the range of procedures, services or frequency bands have a "X" as the conditional nature is shown in the subheading title.

| A.4.b.5   | For space stations operating in a frequency band subject to the<br>provisions of Nos. 9.11A, 9.12 or 9.12A, the data elements to<br>characterize properly the orbital statistics of the non-geostationary-<br>satellite system:                                                                                                       |   | A.4.b.5   |
|-----------|---------------------------------------------------------------------------------------------------------------------------------------------------------------------------------------------------------------------------------------------------------------------------------------------------------------------------------------|---|-----------|
| A.4.b.5.a | the right ascension of the ascending node $(\Omega_j)$ for the <i>j</i> -th orbital plane,<br>measured counter-clockwise in the equatorial plane from the direction of<br>the vernal equinox to the point where the satellite makes its South-to-<br>North crossing of the equatorial plane $(0^{\circ} \leq \Omega_j < 360^{\circ})$ | X | A.4.b.5.a |

3 "In the case of", followed by a reference to the column heading, is used as shown below when the associated conditions are different for individual columns, or if the indication is not the same across all applicable columns.

| A.3.a the symbol for the operating administration or agency (see the Preface) that is in operational control of the space station, earth station or radio astronomy station<br>In the case of Appendix <b>30B</b> , required only for notification under Article 8 |  | X | + | A.3.a |  |
|--------------------------------------------------------------------------------------------------------------------------------------------------------------------------------------------------------------------------------------------------------------------|--|---|---|-------|--|
|--------------------------------------------------------------------------------------------------------------------------------------------------------------------------------------------------------------------------------------------------------------------|--|---|---|-------|--|

#### Footnotes to Tables A, B, C and D

- 1 Not required for coordination under No. 9.7A.
- 2 The most recent version of Recommendation ITU-R SF.675 should be used to the extent applicable in calculating the maximum power density per Hz. For carriers below 15 GHz, the power density is averaged over the worst 4 kHz band. For carriers at or above 15 GHz, the power density is averaged over the worst 1 MHz band. In the case of assignments with a bandwidth less than the stated averaging bandwidth, the maximum density is calculated as if the assignment occupied the averaging bandwidth.

| Items in Appendix | A - GENERAL CHARACTERISTICS OF THE SATELLITE NETWORK,<br>EARTH STATION OR RADIO ASTRONOMY STATION                                                                                                                                                         |
|-------------------|-----------------------------------------------------------------------------------------------------------------------------------------------------------------------------------------------------------------------------------------------------------|
| A.1               | IDENTITY OF THE SATELLITE NETWORK, EARTH STATION OR RADIOASTRONOMY<br>STATION                                                                                                                                                                             |
| A.1.a             | the identity of the satellite network                                                                                                                                                                                                                     |
| A.1.b             | the beam identification<br>In the case of Appendix <b>30</b> or <b>30A</b> , required for modification, suppression or notification of Plan<br>assignments<br>In the case of Appendix <b>30B</b> , required for a network derived from the Allotment Plan |
| A.1.e             | Identity of the earth station or radio astronomy station:                                                                                                                                                                                                 |
| A.1.e.1           | the type of earth station (specific or typical)                                                                                                                                                                                                           |
| A.1.e.2           | the name of the station                                                                                                                                                                                                                                   |
| A.1.e.3           | For a specific earth station or radio astronomy station:                                                                                                                                                                                                  |
| A.1.e.3.a         | the country or geographical area in which the station is located, using the symbols from the<br>Preface                                                                                                                                                   |
| A.1.e.3.b         | the geographical coordinates of each transmitting or receiving antenna site constituting the station<br>latitude and longitude in degrees and minutes)                                                                                                    |
|                   | For a specific earth station, seconds are to be provided if the coordination area of the earth<br>station overlaps the territory of another administration                                                                                                |
| A.1.f             | Administration and intergovernmental organization symbol:                                                                                                                                                                                                 |
| A.1.f.1           | the symbol of the notifying administration (see the Preface)                                                                                                                                                                                              |
| A.1.f.2           | if the notice is submitted on behalf of a group of administrations, the symbols of each of the<br>administrations in the group, submitting the information on the satellite network (see the Preface)                                                     |
| A.1.f.3           | if the notice is submitted on behalf of an intergovernmental satellite organization, the symbol of that<br>organization (see the Preface)                                                                                                                 |
| A.1.g             | Not used                                                                                                                                                                                                                                                  |
| A.1.g.1           | Not used                                                                                                                                                                                                                                                  |
| A.1.g.2           | Not used                                                                                                                                                                                                                                                  |

# Table of characteristics to be submitted for space and radio astronomy services $_{(\text{WRC-07})}$

| Advance publication of a<br>geostationary-satellite network | Advance publication of a non-<br>geostationary-satellite network<br>subject to coordination under<br>Section II of Article 9 | Advance publication of a non-<br>geostationary-satellite network not<br>subject to coordination under<br>Section II of Article 9 | Notification or coordination of a<br>geostationary-satellite network<br>(including space operation functions<br>under Article 2A of<br>Appendices 30 or 30A) | Notification or coordination of a non-<br>geostationary-satellite network | Notification or coordination of an<br>earth station (including notification<br>under Appendices 30A or 30B) | Notice for a satellite network in the<br>broadcasting-satellite service under<br>Appendix 30<br>(Articles 4 and 5) | Notice for a satellite network (feeder-<br>link) under Appendix 30A<br>(Articles 4 and 5) | Notice for a satellite network in the<br>fixed-satellite service under<br>Appendix 30B (Articles 6 and 8) | Items in Appendix | Radio astronomy |
|-------------------------------------------------------------|------------------------------------------------------------------------------------------------------------------------------|----------------------------------------------------------------------------------------------------------------------------------|--------------------------------------------------------------------------------------------------------------------------------------------------------------|---------------------------------------------------------------------------|-------------------------------------------------------------------------------------------------------------|--------------------------------------------------------------------------------------------------------------------|-------------------------------------------------------------------------------------------|-----------------------------------------------------------------------------------------------------------|-------------------|-----------------|
|                                                             |                                                                                                                              |                                                                                                                                  |                                                                                                                                                              |                                                                           |                                                                                                             |                                                                                                                    |                                                                                           |                                                                                                           | A.1               |                 |
| x                                                           | X                                                                                                                            | Х                                                                                                                                | X                                                                                                                                                            | Х                                                                         |                                                                                                             | X                                                                                                                  | Х                                                                                         | X                                                                                                         | A.1.a             |                 |
|                                                             |                                                                                                                              |                                                                                                                                  |                                                                                                                                                              |                                                                           |                                                                                                             | +                                                                                                                  | +                                                                                         | +                                                                                                         | A.1.b             |                 |
|                                                             |                                                                                                                              |                                                                                                                                  |                                                                                                                                                              |                                                                           |                                                                                                             |                                                                                                                    |                                                                                           |                                                                                                           | A.1.e             |                 |
|                                                             |                                                                                                                              |                                                                                                                                  |                                                                                                                                                              |                                                                           | х                                                                                                           |                                                                                                                    |                                                                                           |                                                                                                           | A.1.e.1           |                 |
|                                                             |                                                                                                                              |                                                                                                                                  |                                                                                                                                                              |                                                                           | X<br>X                                                                                                      |                                                                                                                    |                                                                                           |                                                                                                           | A.1.e.2           | X               |
|                                                             |                                                                                                                              |                                                                                                                                  |                                                                                                                                                              |                                                                           |                                                                                                             |                                                                                                                    |                                                                                           |                                                                                                           | A.1.e.3           |                 |
|                                                             |                                                                                                                              |                                                                                                                                  |                                                                                                                                                              |                                                                           | Х                                                                                                           |                                                                                                                    |                                                                                           |                                                                                                           | A.1.e.3.a         | х               |
|                                                             |                                                                                                                              |                                                                                                                                  |                                                                                                                                                              |                                                                           | x                                                                                                           |                                                                                                                    |                                                                                           |                                                                                                           | A.1.e.3.b         | x               |
|                                                             |                                                                                                                              |                                                                                                                                  |                                                                                                                                                              |                                                                           |                                                                                                             |                                                                                                                    |                                                                                           |                                                                                                           | A.1.f             |                 |
| x                                                           | х                                                                                                                            | Х                                                                                                                                | X                                                                                                                                                            | Х                                                                         | х                                                                                                           | Х                                                                                                                  | Х                                                                                         | x                                                                                                         | A.1.f.1           | Х               |
| +                                                           | +                                                                                                                            | +                                                                                                                                | +                                                                                                                                                            | +                                                                         |                                                                                                             | +                                                                                                                  | +                                                                                         | +                                                                                                         | A.1.f.2           |                 |
| +                                                           | +                                                                                                                            | +                                                                                                                                | +                                                                                                                                                            | +                                                                         |                                                                                                             | +                                                                                                                  | +                                                                                         | +                                                                                                         | A.1.f.3           |                 |
|                                                             |                                                                                                                              |                                                                                                                                  |                                                                                                                                                              |                                                                           |                                                                                                             |                                                                                                                    |                                                                                           |                                                                                                           | A.1.g             |                 |
|                                                             |                                                                                                                              |                                                                                                                                  |                                                                                                                                                              |                                                                           |                                                                                                             |                                                                                                                    |                                                                                           |                                                                                                           | A.1.g.1           |                 |
|                                                             |                                                                                                                              |                                                                                                                                  |                                                                                                                                                              |                                                                           |                                                                                                             |                                                                                                                    |                                                                                           |                                                                                                           | A.1.g.2           |                 |

| Items in Appendix      | A - GENERAL CHARACTERISTICS OF THE SATELLITE NETWORK,<br>EARTH STATION OR RADIO ASTRONOMY STATION                                                                                                                                                                                                                 |
|------------------------|-------------------------------------------------------------------------------------------------------------------------------------------------------------------------------------------------------------------------------------------------------------------------------------------------------------------|
| A.2                    | DATE OF BRINGING INTO USE                                                                                                                                                                                                                                                                                         |
| A.2.a                  | the date (actual or foreseen, as appropriate) of bringing the frequency assignment (new or modified)<br>into use<br>The date of bringing into use denotes the date at which the frequency assignment is brought into<br>regular operation* to provide the published radiocommunication service with the technical |
|                        | parameters within the technical characteristics notified to the Bureau<br>Whenever the assignment is changed in any of its basic characteristics (except in the case of a<br>change under A.1.a, the date to be given shall be that of the latest change (actual or foreseen, as<br>appropriate)                  |
|                        | <ul> <li>Pending further studies by ITU-R on the applicability of the term "regular operation" to non-geostationary<br/>satellite networks, the condition of regular operation shall be limited to geostationary<br/>satellite networks</li> </ul>                                                                |
| A.2.b                  | for a space station, the period of validity of the frequency assignments (see Resolution 4 (Rev. WRC-03))                                                                                                                                                                                                         |
| A.2.c                  | the date (actual or foreseen, as appropriate) on which reception of the frequency band begins or on which any of the basic characteristics are modified                                                                                                                                                           |
| A.3                    | OPERATING ADMINISTRATION OR AGENCY                                                                                                                                                                                                                                                                                |
| A.3.a                  | the symbol for the operating administration or agency (see the Preface) that is in operational control<br>of the space station, earth station or radio astronomy station                                                                                                                                          |
|                        | In the case of Appendix 30B, required only for notification under Article 8                                                                                                                                                                                                                                       |
| A.3.b                  | the symbol for the address of the administration (see the Preface) to which communication should be<br>sent on urgent matters regarding interference, quality of emissions and questions referring to the<br>technical operation of the network or station (see Article <b>15</b> )                               |
|                        | In the case of Appendix 30B, required only for notification under Article 8                                                                                                                                                                                                                                       |
| <b>A.4</b><br>A.4.a    | ORBITAL INFORMATION                                                                                                                                                                                                                                                                                               |
| A.4.a<br>A.4.a.1       | For a space station onboard a geostationary-satellite:                                                                                                                                                                                                                                                            |
| A.4.a.1<br>A.4.a.2     | the nominal geographical longitude on the geostationary-satellite orbit (GSO) Orbital tolerances                                                                                                                                                                                                                  |
| A.4.a.2<br>A.4.a.2.a   |                                                                                                                                                                                                                                                                                                                   |
| A.4.a.2.a<br>A.4.a.2.b | the planned longitudinal tolerance easterly limit the planned longitudinal tolerance westerly limit                                                                                                                                                                                                               |
| A.4.a.2.0<br>A.4.a.2.c | the planned inclination excursion                                                                                                                                                                                                                                                                                 |
| A.4.a.2.0<br>A.4.a.4   | Not used                                                                                                                                                                                                                                                                                                          |
| A.4.a.4<br>A.4.a.4.a   | Not used                                                                                                                                                                                                                                                                                                          |
| A.4.a.4.b              | Not used                                                                                                                                                                                                                                                                                                          |
| A.4.d.4.D              |                                                                                                                                                                                                                                                                                                                   |

| Advance publication of a geostationary-satellite network | Advance publication of a non-<br>geostationary-satellite network<br>subject to coordination under<br>Section II of Article 9 | Advance publication of a non-<br>geostationary-satellite network not<br>subject to coordination under<br>Section II of Article 9 | Notification or coordination of a<br>geostationary-satellite network<br>(including space operation functions<br>under Article 2A of<br>Appendices 30 or 30A) | Notification or coordination of a non-<br>geostationary-satellite network | Notification or coordination of an<br>earth station (including notification<br>under Appendices 30A or 30B) | Notice for a satellite network in the<br>broadcasting-satellite service under<br>Appendix 30<br>(Articles 4 and 5) | Notice for a satellite network (feeder-<br>link) under Appendix 30A<br>(Articles 4 and 5) | Notice for a satellite network in the<br>fixed-satellite service under<br>Appendix 30B (Articles 6 and 8) | A.2                    | Radio astronomy |
|----------------------------------------------------------|------------------------------------------------------------------------------------------------------------------------------|----------------------------------------------------------------------------------------------------------------------------------|--------------------------------------------------------------------------------------------------------------------------------------------------------------|---------------------------------------------------------------------------|-------------------------------------------------------------------------------------------------------------|--------------------------------------------------------------------------------------------------------------------|-------------------------------------------------------------------------------------------|-----------------------------------------------------------------------------------------------------------|------------------------|-----------------|
|                                                          |                                                                                                                              |                                                                                                                                  |                                                                                                                                                              |                                                                           |                                                                                                             |                                                                                                                    |                                                                                           |                                                                                                           | A.2.a                  |                 |
| x                                                        | x                                                                                                                            | х                                                                                                                                | x                                                                                                                                                            | x                                                                         | х                                                                                                           | x                                                                                                                  | х                                                                                         | x                                                                                                         |                        |                 |
| x                                                        | х                                                                                                                            | х                                                                                                                                | х                                                                                                                                                            | х                                                                         |                                                                                                             |                                                                                                                    |                                                                                           |                                                                                                           | A.2.b                  |                 |
|                                                          |                                                                                                                              |                                                                                                                                  |                                                                                                                                                              |                                                                           |                                                                                                             |                                                                                                                    |                                                                                           |                                                                                                           | A.2.c                  |                 |
|                                                          |                                                                                                                              |                                                                                                                                  |                                                                                                                                                              |                                                                           |                                                                                                             |                                                                                                                    |                                                                                           |                                                                                                           |                        | Х               |
|                                                          |                                                                                                                              |                                                                                                                                  |                                                                                                                                                              |                                                                           |                                                                                                             |                                                                                                                    |                                                                                           |                                                                                                           | A.3                    |                 |
|                                                          |                                                                                                                              | х                                                                                                                                | x                                                                                                                                                            | х                                                                         | х                                                                                                           | x                                                                                                                  | х                                                                                         | +                                                                                                         | A.3.a                  | х               |
|                                                          |                                                                                                                              | х                                                                                                                                | x                                                                                                                                                            | x                                                                         | x                                                                                                           | x                                                                                                                  | х                                                                                         | +                                                                                                         | A.3.b                  | x               |
|                                                          |                                                                                                                              |                                                                                                                                  |                                                                                                                                                              |                                                                           |                                                                                                             |                                                                                                                    |                                                                                           |                                                                                                           | A.4                    |                 |
|                                                          |                                                                                                                              |                                                                                                                                  |                                                                                                                                                              |                                                                           |                                                                                                             |                                                                                                                    |                                                                                           |                                                                                                           | A.4.a                  |                 |
| Х                                                        |                                                                                                                              |                                                                                                                                  | X                                                                                                                                                            |                                                                           |                                                                                                             | Х                                                                                                                  | Х                                                                                         | X                                                                                                         | A.4.a.1                |                 |
|                                                          |                                                                                                                              |                                                                                                                                  | N N                                                                                                                                                          |                                                                           |                                                                                                             | X                                                                                                                  | X                                                                                         |                                                                                                           | A.4.a.2<br>A.4.a.2.a   |                 |
|                                                          |                                                                                                                              |                                                                                                                                  | X                                                                                                                                                            |                                                                           |                                                                                                             | X<br>X                                                                                                             | X<br>X                                                                                    | X<br>X                                                                                                    | A.4.a.2.a<br>A.4.a.2.b |                 |
|                                                          |                                                                                                                              |                                                                                                                                  | X<br>X                                                                                                                                                       |                                                                           |                                                                                                             | <b>^</b>                                                                                                           | •                                                                                         | X                                                                                                         | A.4.a.2.c              |                 |
|                                                          |                                                                                                                              |                                                                                                                                  | ^                                                                                                                                                            |                                                                           |                                                                                                             |                                                                                                                    |                                                                                           |                                                                                                           | A.4.a.4                |                 |
|                                                          |                                                                                                                              |                                                                                                                                  |                                                                                                                                                              |                                                                           |                                                                                                             |                                                                                                                    |                                                                                           |                                                                                                           | A.4.a.4.a              |                 |
|                                                          |                                                                                                                              |                                                                                                                                  |                                                                                                                                                              |                                                                           |                                                                                                             |                                                                                                                    |                                                                                           |                                                                                                           | A.4.a.4.b              |                 |

| ltems in Appendix | A - GENERAL CHARACTERISTICS OF THE SATELLITE NETWORK,<br>EARTH STATION OR RADIO ASTRONOMY STATION                                                                                                                                                                                                                                  |
|-------------------|------------------------------------------------------------------------------------------------------------------------------------------------------------------------------------------------------------------------------------------------------------------------------------------------------------------------------------|
|                   | For space station(s) onboard non-geostationary satellite(s):                                                                                                                                                                                                                                                                       |
| A.4.b.1           | the number of orbital planes                                                                                                                                                                                                                                                                                                       |
| A.4.b.2           | the reference body code                                                                                                                                                                                                                                                                                                            |
| A.4.b.3           | For space stations of a non-geostationary fixed-satellite service system operating in the band 3 400-4 200 MHz:                                                                                                                                                                                                                    |
| A.4.b.3.a         | the maximum number of space stations $(N_N)$ in a non-geostationary-satellite system<br>simultaneously transmitting on a co-frequency basis in the fixed-satellite service in the Northern<br>Hemisphere                                                                                                                           |
| A.4.b.3.b         | the maximum number of space stations ( $N_s$ ) in a non-geostationary-satellite system simultaneously transmitting on a co-frequency basis in the fixed-satellite service in the Southern Hemisphere                                                                                                                               |
| A.4.b.4           | For each orbital plane, where the Earth is the reference body:                                                                                                                                                                                                                                                                     |
| A.4.b.4.a         | the angle of inclination $(i_j)$ of the orbital plane with respect to the Earth's equatorial plane $(0^{\circ} \le i_j < 180^{\circ})$                                                                                                                                                                                             |
| A.4.b.4.b         | the number of satellites in the orbital plane                                                                                                                                                                                                                                                                                      |
| A.4.b.4.c         | the period                                                                                                                                                                                                                                                                                                                         |
| A.4.b.4.d         | the altitude, in kilometres, of the apogee of the space station                                                                                                                                                                                                                                                                    |
| A.4.b.4.e         | the altitude, in kilometres, of the perigee of the space station                                                                                                                                                                                                                                                                   |
| A.4.b.5           | For space stations operating in a frequency band subject to the provisions of Nos. 9.11A, 9.12<br>or 9.12A, the data elements to characterize properly the orbital statistics of the non-<br>geostationary-satellite system:                                                                                                       |
| A.4.b.5.a         | the right ascension of the ascending node $(\Omega_j)$ for the <i>j</i> -th orbital plane, measured counter-<br>clockwise in the equatorial plane from the direction of the vernal equinox to the point where the<br>satellite makes its South-to-North crossing of the equatorial plane $(0^{\circ} \leq \Omega_j < 360^{\circ})$ |
| A.4.b.5.b         | the initial phase angle ( $\omega_i$ ) of the <i>i</i> -th satellite in its orbital plane at reference time $t = 0$ , measured from the point of the ascending node ( $0^\circ \le \omega_i < 360^\circ$ )                                                                                                                         |
| A.4.b.5.c         | the argument of perigee ( $\omega_p$ ), measured in the orbital plane, in the direction of motion, from the ascending node to the perigee ( $0^{\circ} \leq \omega_p < 360^{\circ}$ )                                                                                                                                              |

| Advance publication of a geostationary-satellite network | Advance publication of a non-<br>geostationary-satellite network<br>subject to coordination under<br>Section II of Article 9 | Advance publication of a non-<br>geostationary-satel lite network not<br>subject to coordination under<br>Section II of Article 9 | Notification or coordination of a<br>geostationary-satellite network<br>(including space operation functions<br>under Article 2A of<br>Appendices 30 or 30A) | Notification or coordination of a non-<br>geostationary-satellite network | Notification or coordination of an<br>earth station (including notification<br>under Appendices 30A or 30B) | Notice for a satellite network in the<br>broadcasting-satellite service under<br>Appendix 30<br>(Articles 4 and 5) | Notice for a satellite network (feeder-<br>link) under Appendix 30A<br>(Articles 4 and 5) | Notice for a satellite network in the<br>fixed-satellite service under<br>Appendix 30B (Articles 6 and 8) | ltems in Appendix | Radio astronomy |
|----------------------------------------------------------|------------------------------------------------------------------------------------------------------------------------------|-----------------------------------------------------------------------------------------------------------------------------------|--------------------------------------------------------------------------------------------------------------------------------------------------------------|---------------------------------------------------------------------------|-------------------------------------------------------------------------------------------------------------|--------------------------------------------------------------------------------------------------------------------|-------------------------------------------------------------------------------------------|-----------------------------------------------------------------------------------------------------------|-------------------|-----------------|
|                                                          |                                                                                                                              |                                                                                                                                   |                                                                                                                                                              |                                                                           |                                                                                                             |                                                                                                                    |                                                                                           |                                                                                                           | A.4.b             |                 |
|                                                          |                                                                                                                              | X<br>X                                                                                                                            |                                                                                                                                                              | X<br>X                                                                    |                                                                                                             |                                                                                                                    |                                                                                           |                                                                                                           | A.4.b.1           |                 |
|                                                          | X                                                                                                                            | Х                                                                                                                                 |                                                                                                                                                              | Х                                                                         |                                                                                                             |                                                                                                                    |                                                                                           |                                                                                                           | A.4.b.2           |                 |
|                                                          |                                                                                                                              |                                                                                                                                   |                                                                                                                                                              |                                                                           |                                                                                                             |                                                                                                                    |                                                                                           |                                                                                                           | A.4.b.3           |                 |
|                                                          |                                                                                                                              | х                                                                                                                                 |                                                                                                                                                              | х                                                                         |                                                                                                             |                                                                                                                    |                                                                                           |                                                                                                           | A.4.b.3.a         |                 |
|                                                          |                                                                                                                              | х                                                                                                                                 |                                                                                                                                                              | х                                                                         |                                                                                                             |                                                                                                                    |                                                                                           |                                                                                                           | A.4.b.3.b         |                 |
|                                                          |                                                                                                                              |                                                                                                                                   |                                                                                                                                                              |                                                                           |                                                                                                             |                                                                                                                    |                                                                                           |                                                                                                           | A.4.b.4           |                 |
|                                                          |                                                                                                                              | х                                                                                                                                 |                                                                                                                                                              | Х                                                                         |                                                                                                             |                                                                                                                    |                                                                                           |                                                                                                           | A.4.b.4.a         |                 |
|                                                          |                                                                                                                              | Х                                                                                                                                 |                                                                                                                                                              | х                                                                         |                                                                                                             |                                                                                                                    |                                                                                           |                                                                                                           | A.4.b.4.b         |                 |
|                                                          |                                                                                                                              | Х                                                                                                                                 |                                                                                                                                                              | Х                                                                         |                                                                                                             |                                                                                                                    |                                                                                           |                                                                                                           | A.4.b.4.c         |                 |
|                                                          |                                                                                                                              | X<br>X<br>X<br>X                                                                                                                  |                                                                                                                                                              | X<br>X<br>X<br>X                                                          |                                                                                                             |                                                                                                                    |                                                                                           |                                                                                                           | A.4.b.4.d         |                 |
|                                                          |                                                                                                                              | Х                                                                                                                                 |                                                                                                                                                              | Х                                                                         |                                                                                                             |                                                                                                                    |                                                                                           |                                                                                                           | A.4.b.4.e         |                 |
|                                                          |                                                                                                                              |                                                                                                                                   |                                                                                                                                                              |                                                                           |                                                                                                             |                                                                                                                    |                                                                                           |                                                                                                           | A.4.b.5           |                 |
|                                                          |                                                                                                                              |                                                                                                                                   |                                                                                                                                                              | х                                                                         |                                                                                                             |                                                                                                                    |                                                                                           |                                                                                                           | A.4.b.5.a         |                 |
|                                                          |                                                                                                                              |                                                                                                                                   |                                                                                                                                                              | х                                                                         |                                                                                                             |                                                                                                                    |                                                                                           |                                                                                                           | A.4.b.5.b         |                 |
|                                                          |                                                                                                                              |                                                                                                                                   |                                                                                                                                                              | Х                                                                         |                                                                                                             |                                                                                                                    |                                                                                           |                                                                                                           | A.4.b.5.c         |                 |

| AI 4 |
|------|
|------|

| Items in Appendix | A - GENERAL CHARACTERISTICS OF THE SATELLITE NETWORK,<br>EARTH STATION OR RADIO ASTRONOMY STATION                                                                                                                                                                                                         |
|-------------------|-----------------------------------------------------------------------------------------------------------------------------------------------------------------------------------------------------------------------------------------------------------------------------------------------------------|
| A.4.b.6           | For space stations operating in a frequency band subject to Nos. 22.5C, 22.5D or 22.5F, the                                                                                                                                                                                                               |
|                   | data elements to characterize properly the orbital operation of the non-geostationary-satellite<br>system:                                                                                                                                                                                                |
| A.4.b.6.a         | For each range of latitudes:                                                                                                                                                                                                                                                                              |
| A.4.b.6.a.1       | the maximum number of non-geostationary satellites transmitting with overlapping frequencies<br>to a given location                                                                                                                                                                                       |
| A.4.b.6.a.2       | the associated start of the latitude range                                                                                                                                                                                                                                                                |
| A.4.b.6.a.3       | the associated end of the latitude range                                                                                                                                                                                                                                                                  |
| A.4.b.6.b         | the minimum altitude of the space station above the surface of the Earth at which any satellite<br>transmits                                                                                                                                                                                              |
| A.4.b.6.c         | an indicator showing whether the space station uses station-keeping to maintain a repeating<br>ground track                                                                                                                                                                                               |
| A.4.b.6.d         | if the space station uses station-keeping to maintain a repeating ground track, the time in seconds<br>that it takes for the constellation to return to its starting position, i.e. such that all satellites are in<br>the same location with respect to the Earth and each other                         |
| A.4.b.6.e         | an indicator showing whether the space station should be modelled with a specific precession rate<br>of the ascending node of the orbit instead of the J <sub>2</sub> term                                                                                                                                |
| A.4.b.6.f         | if the space station is to be modelled with a specific precession rate of the ascending node of the orbit instead of the $J_2$ term, the precession rate in degrees/day, measured counter-clockwise in the equatorial plane                                                                               |
| A.4.b.6.g         | the longitude of the ascending node $(\theta_j)$ for the <i>j</i> -th orbital plane, measured counter-clockwise in the equatorial plane from the Greenwich meridian to the point where the satellite orbit makes its South-to-North crossing of the equatorial plane $(0^\circ \le \theta_j < 360^\circ)$ |
|                   | Note – For the evaluation of epfd a reference to a point on the Earth is used and hence the<br>"longitude of the ascending node" is required. All satellites in the constellation must use the<br>same reference time                                                                                     |
| A.4.b.6.h         | the date (day:month:year) at which the satellite is at the location defined by the longitude of the ascending node ( $\theta_j$ ), (see Note under A.4.b.6.g)                                                                                                                                             |
| A.4.b.6.i         | the time (hours:minutes) at which the satellite is at the location defined by the longitude of the ascending node ( $\theta_j$ ), (see Note under A.4.b.6.g)                                                                                                                                              |
| A.4.b.6.j         | the longitudinal tolerance of the longitude of the ascending node                                                                                                                                                                                                                                         |

| Advance publication of a geostationary-satellite network | Advance publication of a non-<br>geostationary-satellite network<br>subject to coordination under<br>Section II of Article 9 | Advance publication of a non-<br>geostationary-satellite network not<br>subject to coordination under<br>Section II of Article 9 | Notification or coordination of a<br>geostationary-satellite network<br>(including pace operation functions<br>under Article 2A of<br>Appendices 30 or 30A) | Notification or coordination of a non-<br>geostationary-satellite network | Notification or coordination of an<br>earth station (including notification<br>under Appendices 30A or 30B) | Notice for a satellite network in the<br>broadcasting-satellite service under<br>Appendix 30<br>(Articles 4 and 5) | Notice for a satellite network (feeder-<br>link) under Appendix 30A<br>(Articles 4 and 5) | Notice for a satellite network in the<br>fixed-satellite service under<br>Appendix 30B (Articles 6 and 8) | tems in Appendix           | Radio astronomy |
|----------------------------------------------------------|------------------------------------------------------------------------------------------------------------------------------|----------------------------------------------------------------------------------------------------------------------------------|-------------------------------------------------------------------------------------------------------------------------------------------------------------|---------------------------------------------------------------------------|-------------------------------------------------------------------------------------------------------------|--------------------------------------------------------------------------------------------------------------------|-------------------------------------------------------------------------------------------|-----------------------------------------------------------------------------------------------------------|----------------------------|-----------------|
|                                                          |                                                                                                                              |                                                                                                                                  |                                                                                                                                                             |                                                                           |                                                                                                             |                                                                                                                    |                                                                                           |                                                                                                           | A.4.b.6                    |                 |
|                                                          |                                                                                                                              |                                                                                                                                  |                                                                                                                                                             |                                                                           |                                                                                                             |                                                                                                                    |                                                                                           |                                                                                                           | A.4.b.6.a                  |                 |
|                                                          |                                                                                                                              |                                                                                                                                  |                                                                                                                                                             | v                                                                         |                                                                                                             |                                                                                                                    |                                                                                           |                                                                                                           | A.4.b.6.a.1                |                 |
|                                                          |                                                                                                                              |                                                                                                                                  |                                                                                                                                                             | X                                                                         |                                                                                                             |                                                                                                                    |                                                                                           |                                                                                                           | A 4 h 0 - 0                |                 |
|                                                          |                                                                                                                              |                                                                                                                                  |                                                                                                                                                             | X<br>X                                                                    |                                                                                                             |                                                                                                                    |                                                                                           |                                                                                                           | A.4.b.6.a.2<br>A.4.b.6.a.3 |                 |
|                                                          |                                                                                                                              |                                                                                                                                  |                                                                                                                                                             |                                                                           |                                                                                                             |                                                                                                                    |                                                                                           |                                                                                                           | A.4.b.6.b                  |                 |
|                                                          |                                                                                                                              |                                                                                                                                  |                                                                                                                                                             | Х                                                                         |                                                                                                             |                                                                                                                    |                                                                                           |                                                                                                           | A.4.b.6.c                  |                 |
|                                                          |                                                                                                                              |                                                                                                                                  |                                                                                                                                                             | Х                                                                         |                                                                                                             |                                                                                                                    |                                                                                           |                                                                                                           | A.4.D.6.C                  |                 |
|                                                          |                                                                                                                              |                                                                                                                                  |                                                                                                                                                             | +                                                                         |                                                                                                             |                                                                                                                    |                                                                                           |                                                                                                           | A.4.b.6.d                  |                 |
|                                                          |                                                                                                                              |                                                                                                                                  |                                                                                                                                                             | х                                                                         |                                                                                                             |                                                                                                                    |                                                                                           |                                                                                                           | A.4.b.6.e                  |                 |
|                                                          |                                                                                                                              |                                                                                                                                  |                                                                                                                                                             | +                                                                         |                                                                                                             |                                                                                                                    |                                                                                           |                                                                                                           | A.4.b.6.f                  |                 |
|                                                          |                                                                                                                              |                                                                                                                                  |                                                                                                                                                             | x                                                                         |                                                                                                             |                                                                                                                    |                                                                                           |                                                                                                           | A.4.b.6.g                  |                 |
|                                                          |                                                                                                                              |                                                                                                                                  |                                                                                                                                                             | х                                                                         |                                                                                                             |                                                                                                                    |                                                                                           |                                                                                                           | A.4.b.6.h                  |                 |
|                                                          |                                                                                                                              |                                                                                                                                  |                                                                                                                                                             | х                                                                         |                                                                                                             |                                                                                                                    |                                                                                           |                                                                                                           | A.4.b.6.i                  |                 |
|                                                          |                                                                                                                              |                                                                                                                                  |                                                                                                                                                             | Х                                                                         |                                                                                                             |                                                                                                                    |                                                                                           |                                                                                                           | A.4.b.6.j                  |                 |

| AP4 |
|-----|
|-----|

| Items in Appendix | A - GENERAL CHARACTERISTICS OF THE SATELLITE NETWORK,<br>EARTH STATION OR RADIO ASTRONOMY STATION                                                                                        |
|-------------------|------------------------------------------------------------------------------------------------------------------------------------------------------------------------------------------|
| A.4.b.7           | For space stations operating in a frequency band subject to Nos. 22.5C, 22.5D or 22.5F, the<br>data elements to characterize properly the performance of the non-geostationary-satellite |
|                   | system:                                                                                                                                                                                  |
| A.4.b.7.a         | the maximum number of non-geostationary satellites receiving simultaneously with overlapping<br>frequencies from the associated earth stations within a given cell                       |
| A.4.b.7.b         | the average number of associated earth stations with overlapping frequencies per square<br>kilometre within a cell                                                                       |
| A.4.b.7.c         | the average distance, in kilometres, between co-frequency cells                                                                                                                          |
| A.4.b.7.d         | For the exclusion zone about the geostationary-satellite orbit:                                                                                                                          |
| A.4.b.7.d.1       | the type of zone (based on topocentric angle, satellite-based angle or other method for<br>establishing the exclusion zone)                                                              |
| A.4.b.7.d.2       | if the zone is based on a topocentric angle or a satellite-based angle, the width of the zone, in<br>degrees                                                                             |
| A.4.b.7.d.3       | if an alternative method is used for establishing the exclusion zone, a detailed description of the<br>avoidance mechanism                                                               |
| A.4.c             | For an earth station:                                                                                                                                                                    |
| A.4.c.1           | the identity of the associated space station(s) with which communication is to be established                                                                                            |
| A.4.c.2           | if communication is to be established with a geostationary space station, its orbital position                                                                                           |
| A.5               | COORDINATIONS                                                                                                                                                                            |
| A.5.a.1           | the symbol of any administration (see the Preface) with which coordination has been successfully<br>effected                                                                             |
|                   | Required only in the case of notification                                                                                                                                                |
| A.5.a.2           | the symbol of any intergovernmental organization (see the Preface) with which coordination has been<br>successfully effected<br>Required only in the case of notification                |
| A.5.b.1           | the symbol of any administration (see the Preface) with which coordination has been sought but not<br>completed                                                                          |
| A.5.b.2           | the symbol of any intergovernmental organization (see the Preface) with which coordination has been<br>sought but not completed                                                          |
| A.5.c             | the related provision code (see the Preface) under which coordination has been sought or completed if either A.5.a.1 (and A.5.a.2) or A.5.b.1 (and A.5.b.2) has been supplied            |

| Advance publication of a geostationary-satellite network | Advance publication of a non-<br>geostationary-satellite network<br>subject to coordination under<br>Section II of Article 9 | Advance publication of a non-<br>geostationary-satellite network not<br>subject to coordination under<br>Section II of Article 9 | Notification or coordination of a<br>geostationary-satellite network<br>(including space operation functions<br>under Article 2A of<br>Appendices 30 or 30A) | Notification or coordination of a non-<br>geostationary-satellite network | Notification or coordination of an<br>earth station (including notification<br>under Appendices 30A or 30B) | Notice for a satellite network in the<br>broadcasting-satellite service under<br>Appendix 30<br>(Articles 4 and 5) | Notice for a satellite network (feeder-<br>link) under Appendix 30A<br>(Articles 4 and 5) | Notice for a satellite network in the<br>fixed-satellite service under<br>Appendix 30B (Articles 6 and 8) | ttems in Appendix | Radio astronomy |
|----------------------------------------------------------|------------------------------------------------------------------------------------------------------------------------------|----------------------------------------------------------------------------------------------------------------------------------|--------------------------------------------------------------------------------------------------------------------------------------------------------------|---------------------------------------------------------------------------|-------------------------------------------------------------------------------------------------------------|--------------------------------------------------------------------------------------------------------------------|-------------------------------------------------------------------------------------------|-----------------------------------------------------------------------------------------------------------|-------------------|-----------------|
|                                                          |                                                                                                                              |                                                                                                                                  |                                                                                                                                                              |                                                                           |                                                                                                             |                                                                                                                    |                                                                                           |                                                                                                           | A.4.b.7           |                 |
|                                                          |                                                                                                                              |                                                                                                                                  |                                                                                                                                                              |                                                                           |                                                                                                             |                                                                                                                    |                                                                                           |                                                                                                           | A.4.b.7.a         |                 |
|                                                          |                                                                                                                              |                                                                                                                                  |                                                                                                                                                              | Х                                                                         |                                                                                                             |                                                                                                                    |                                                                                           |                                                                                                           | / <del>.</del>    |                 |
|                                                          |                                                                                                                              |                                                                                                                                  |                                                                                                                                                              | Х                                                                         |                                                                                                             |                                                                                                                    |                                                                                           |                                                                                                           | A.4.b.7.b         |                 |
|                                                          |                                                                                                                              |                                                                                                                                  |                                                                                                                                                              | х                                                                         |                                                                                                             |                                                                                                                    |                                                                                           |                                                                                                           | A.4.b.7.c         |                 |
|                                                          |                                                                                                                              |                                                                                                                                  |                                                                                                                                                              |                                                                           |                                                                                                             |                                                                                                                    |                                                                                           |                                                                                                           | A.4.b.7.d         |                 |
|                                                          |                                                                                                                              |                                                                                                                                  |                                                                                                                                                              | Х                                                                         |                                                                                                             |                                                                                                                    |                                                                                           |                                                                                                           | A.4.b.7.d.1       |                 |
|                                                          |                                                                                                                              |                                                                                                                                  |                                                                                                                                                              | +                                                                         |                                                                                                             |                                                                                                                    |                                                                                           |                                                                                                           | A.4.b.7.d.2       |                 |
|                                                          |                                                                                                                              |                                                                                                                                  |                                                                                                                                                              | +                                                                         |                                                                                                             |                                                                                                                    |                                                                                           |                                                                                                           | A.4.b.7.d.3       |                 |
|                                                          |                                                                                                                              |                                                                                                                                  |                                                                                                                                                              |                                                                           |                                                                                                             |                                                                                                                    |                                                                                           |                                                                                                           | A.4.c             |                 |
|                                                          |                                                                                                                              |                                                                                                                                  |                                                                                                                                                              |                                                                           | Х                                                                                                           |                                                                                                                    |                                                                                           |                                                                                                           | A.4.c.1           |                 |
|                                                          |                                                                                                                              |                                                                                                                                  |                                                                                                                                                              |                                                                           | +                                                                                                           |                                                                                                                    |                                                                                           |                                                                                                           | A.4.c.2           |                 |
|                                                          |                                                                                                                              |                                                                                                                                  |                                                                                                                                                              |                                                                           |                                                                                                             |                                                                                                                    |                                                                                           |                                                                                                           | A.5               |                 |
|                                                          |                                                                                                                              |                                                                                                                                  | +                                                                                                                                                            | +                                                                         | <b>+</b> <sup>1</sup>                                                                                       |                                                                                                                    |                                                                                           |                                                                                                           | A.5.a.1           |                 |
|                                                          |                                                                                                                              |                                                                                                                                  | +                                                                                                                                                            | +                                                                         | <b>+</b> <sup>1</sup>                                                                                       |                                                                                                                    |                                                                                           |                                                                                                           | A.5.a.2           |                 |
|                                                          |                                                                                                                              |                                                                                                                                  | 0                                                                                                                                                            | ο                                                                         | 0                                                                                                           |                                                                                                                    |                                                                                           |                                                                                                           | A.5.b.1           |                 |
|                                                          |                                                                                                                              |                                                                                                                                  | О                                                                                                                                                            | ο                                                                         |                                                                                                             |                                                                                                                    |                                                                                           |                                                                                                           | A.5.b.2           |                 |
|                                                          |                                                                                                                              |                                                                                                                                  | +                                                                                                                                                            | +                                                                         | <b>+</b> <sup>1</sup>                                                                                       |                                                                                                                    |                                                                                           |                                                                                                           | A.5.c             |                 |

| Items in Appendix | A - GENERAL CHARACTERISTICS OF THE SATELLITE NETWORK,<br>EARTH STATION OR RADIO ASTRONOMY STATION                                                                                                                                                                                                                                                                                                                  |
|-------------------|--------------------------------------------------------------------------------------------------------------------------------------------------------------------------------------------------------------------------------------------------------------------------------------------------------------------------------------------------------------------------------------------------------------------|
| A.6               | AGREEMENTS                                                                                                                                                                                                                                                                                                                                                                                                         |
| A.6.a             | if appropriate, the symbol of any administration or administration representing a group of<br>administrations (see the Preface) with which agreement has been reached, including where the<br>agreement is to exceed the limits prescribed in these Regulations                                                                                                                                                    |
| A.6.b             | if appropriate, the symbol of any intergovernmental organization (see the Preface) with which<br>agreement has been reached, including where the agreement is to exceed the limits prescribed in<br>these Regulations                                                                                                                                                                                              |
| A.6.c             | if agreement has been reached, the related provision code (see the Preface)                                                                                                                                                                                                                                                                                                                                        |
| A.7               | SPECIFIC EARTH STATION OR RADIO ASTRONOMY STATION SITE<br>CHARACTERISTICS                                                                                                                                                                                                                                                                                                                                          |
| A.7.a.1           | the horizon elevation angle, in degrees, for each azimuth around the earth station                                                                                                                                                                                                                                                                                                                                 |
| A.7.a.2           | the distance, in kilometres, from the earth station to the horizon for each azimuth around the earth station                                                                                                                                                                                                                                                                                                       |
| A.7.b.1           | the planned minimum angle of elevation of the antenna's main beam axis, in degrees, from the horizontal plane<br>For determining the minimum elevation angle of an earth station, due regard should be given to possible inclined-orbit operation of the associated geostationary space station<br>In the case of an earth station, required for operation to geostationary satellites                             |
| A.7.b.2           | the planned maximum angle of elevation of the antenna's main beam axis, in degrees, from the horizontal plane                                                                                                                                                                                                                                                                                                      |
| A.7.c.1           | the start azimuth for the planned range of operating azimuthal angles for the antenna's main beam<br>axis, in degrees, clockwise from True North<br>For determining the start azimuth of an earth station, due regard should be given to possible<br>inclined-orbit operation of the associated geostationary space station<br>In the case of an earth station, required for operation to geostationary satellites |
| A.7.c.2           | the end azimuth for the planned range of operating azimuthal angles for the antenna's main beam<br>axis, in degrees, clockwise from True North<br>For determining the end azimuth of an earth station, due regard should be given to possible<br>inclined-orbit operation of the associated geostationary space station<br>In the case of an earth station, required for operation to geostationary satellites     |
| A.7.d             | the altitude, in metres, of the antenna above mean sea level                                                                                                                                                                                                                                                                                                                                                       |
| A.7.e             | the minimum angle of elevation of the antenna's main beam axis, in degrees, from the horizontal<br>plane for each azimuth around the earth station<br>Required for earth stations operating with non-geostationary space stations                                                                                                                                                                                  |
| A.7.f             | the antenna diameter, in metres<br>Required only for fixed-satellite service earth stations operating in the frequency band<br>13.75 - 14 GHz                                                                                                                                                                                                                                                                      |

| Advance publication of a geostationary-satellite network | Advance publication of a non-<br>geostationary-satellite network<br>subject to coordination under<br>Section II of Article 9 | Advance publication of a non-<br>geostationary-satellite network not<br>subject to coordination under<br>Section II of Article 9 | Notification or coordination of a<br>geostationary-satellite network<br>(including pasece operation functions<br>under Article 2A of<br>Appendices 30 or 30A) | Notification or coordination of a non-<br>geostationary-satellite network | Notification or coordination of an<br>earth station (including notification<br>under Appendices 30A or 30B) | Notice for a satellite network in the<br>broadcasting-satellite service under<br>Appendix 30<br>(Articles 4 and 5) | Notice for a satellite network (feeder-<br>link) under Appendix 30A<br>(Articles 4 and 5) | Notice for a satellite network in the<br>fixed-satellite service under<br>Appendix 30B (Articles 6 and 8) | ë<br>berta in Appendix | Radio astronomy |
|----------------------------------------------------------|------------------------------------------------------------------------------------------------------------------------------|----------------------------------------------------------------------------------------------------------------------------------|---------------------------------------------------------------------------------------------------------------------------------------------------------------|---------------------------------------------------------------------------|-------------------------------------------------------------------------------------------------------------|--------------------------------------------------------------------------------------------------------------------|-------------------------------------------------------------------------------------------|-----------------------------------------------------------------------------------------------------------|------------------------|-----------------|
|                                                          |                                                                                                                              |                                                                                                                                  |                                                                                                                                                               |                                                                           |                                                                                                             |                                                                                                                    |                                                                                           |                                                                                                           | A.6.a                  |                 |
|                                                          |                                                                                                                              |                                                                                                                                  | +                                                                                                                                                             | +                                                                         | <b>+</b> <sup>1</sup>                                                                                       | +                                                                                                                  | +                                                                                         | +                                                                                                         |                        |                 |
|                                                          |                                                                                                                              |                                                                                                                                  | +                                                                                                                                                             | +                                                                         | <b>+</b> <sup>1</sup>                                                                                       | +                                                                                                                  | +                                                                                         | +                                                                                                         | A.6.b                  |                 |
|                                                          |                                                                                                                              |                                                                                                                                  | +                                                                                                                                                             | +                                                                         | <b>+</b> <sup>1</sup>                                                                                       | +                                                                                                                  | +                                                                                         | +                                                                                                         | A.6.c                  |                 |
|                                                          | I                                                                                                                            | I                                                                                                                                | <u> </u>                                                                                                                                                      |                                                                           |                                                                                                             |                                                                                                                    |                                                                                           |                                                                                                           | A.7                    |                 |
|                                                          |                                                                                                                              |                                                                                                                                  |                                                                                                                                                               |                                                                           | <b>+</b> <sup>1</sup>                                                                                       |                                                                                                                    |                                                                                           |                                                                                                           | A.7.a.1                |                 |
|                                                          |                                                                                                                              |                                                                                                                                  |                                                                                                                                                               |                                                                           | 0                                                                                                           |                                                                                                                    |                                                                                           |                                                                                                           | A.7.a.2                |                 |
|                                                          |                                                                                                                              |                                                                                                                                  |                                                                                                                                                               |                                                                           | 0                                                                                                           |                                                                                                                    |                                                                                           | -                                                                                                         | A.7.b.1                |                 |
|                                                          |                                                                                                                              |                                                                                                                                  |                                                                                                                                                               |                                                                           | <b>+</b> <sup>1</sup>                                                                                       |                                                                                                                    |                                                                                           |                                                                                                           |                        | x               |
|                                                          |                                                                                                                              |                                                                                                                                  |                                                                                                                                                               |                                                                           |                                                                                                             |                                                                                                                    |                                                                                           |                                                                                                           | A.7.b.2                | х               |
|                                                          |                                                                                                                              |                                                                                                                                  |                                                                                                                                                               |                                                                           | <b>+</b> <sup>1</sup>                                                                                       |                                                                                                                    |                                                                                           |                                                                                                           | A.7.c.1                | x               |
|                                                          |                                                                                                                              |                                                                                                                                  |                                                                                                                                                               |                                                                           | <b>+</b> <sup>1</sup>                                                                                       |                                                                                                                    |                                                                                           |                                                                                                           | A.7.c.2                | x               |
|                                                          |                                                                                                                              |                                                                                                                                  |                                                                                                                                                               |                                                                           | <b>+</b> <sup>1</sup>                                                                                       |                                                                                                                    |                                                                                           |                                                                                                           | A.7.d                  |                 |
|                                                          |                                                                                                                              |                                                                                                                                  |                                                                                                                                                               |                                                                           | +                                                                                                           |                                                                                                                    |                                                                                           |                                                                                                           | A.7.e                  |                 |
|                                                          |                                                                                                                              |                                                                                                                                  |                                                                                                                                                               |                                                                           | <b>+</b> <sup>1</sup>                                                                                       |                                                                                                                    |                                                                                           |                                                                                                           | A.7.f                  |                 |

| AP4 |
|-----|
|-----|

| Items in Appendix | A - GENERAL CHARACTERISTICS OF THE SATELLITE NETWORK,<br>EARTH STATION OR RADIO ASTRONOMY STATION                                                                                                                                                                                                                                                                                                     |
|-------------------|-------------------------------------------------------------------------------------------------------------------------------------------------------------------------------------------------------------------------------------------------------------------------------------------------------------------------------------------------------------------------------------------------------|
| A.8               | Not used                                                                                                                                                                                                                                                                                                                                                                                              |
| A.9               | Not used                                                                                                                                                                                                                                                                                                                                                                                              |
| A.10              | EARTH STATION COORDINATION AREA DIAGRAMS                                                                                                                                                                                                                                                                                                                                                              |
| A.10.a            | the diagrams shall be drawn to an appropriate scale, indicating, for both transmission and reception,<br>the location of the earth station and its associated coordination areas, or the coordination area<br>related to the service area in which it is intended to operate the mobile<br>earth station                                                                                              |
|                   | Required only for notification                                                                                                                                                                                                                                                                                                                                                                        |
| A.11              | REGULAR HOURS OF OPERATION                                                                                                                                                                                                                                                                                                                                                                            |
| A.11.a            | the start time UTC                                                                                                                                                                                                                                                                                                                                                                                    |
| A.11.b            | the stop time UTC                                                                                                                                                                                                                                                                                                                                                                                     |
| A.12              | RANGE OF AUTOMATIC GAIN CONTROL, in dB                                                                                                                                                                                                                                                                                                                                                                |
| A.13              | REFERENCES TO THE PUBLISHED SPECIAL SECTIONS OF THE BUREAU'S<br>INTERNATIONAL FREQUENCY INFORMATION CIRCULAR (see the Preface)                                                                                                                                                                                                                                                                        |
| A.13.a            | the reference and number of the advance publication information in accordance with No. 9.1                                                                                                                                                                                                                                                                                                            |
| A.13.b            | the reference and number of the coordination request in accordance with No. 9.6<br>In the case of notification of an earth station, the reference to the Special Section of the<br>associated satellite network has to be provided<br>In the case of notification of an earth station coordinated under No. 9.7A, the coordination<br>Special Section number of this earth station has to be provided |
| A.13.c            | the reference and number of the information in accordance with Article 4 of Appendix 30                                                                                                                                                                                                                                                                                                               |
| A.13.d            | the reference and number of the information in accordance with Article 4 of Appendix 30A                                                                                                                                                                                                                                                                                                              |
| A.13.e            | the reference and number of the information in accordance with Article 6 of Appendix 30B                                                                                                                                                                                                                                                                                                              |

| Advance publication of a geostationary-satellite network | Advance publication of a non-<br>geostationary-satellite network<br>subject to coordination under<br>Section II of Article 9 | Advance publication of a non-<br>geostationary-satellite network not<br>subject to coordination under<br>Section II of Article 9 | Notification or coordination of a<br>geostationary-satellite network<br>(including space operation functions<br>under Article 2A of<br>Appendices 30 or 30A) | Notification or coordination of a non-<br>geostationary-satellite network | Notification or coordination of an<br>earth station (including notification<br>under Appendices 30A or 30B) | Notice for a satellite network in the<br>broadcasting-satellite service under<br>Appendix 30<br>(Articles 4 and 5) | Notice for a satellite network (feeder-<br>link) under Appendix 30A<br>(Articles 4 and 5) | Notice for a satellite network in the<br>fixed-satellite service under<br>Appendix 30B (Articles 6 and 8) | ttems in Appendix | Radio astronomy |
|----------------------------------------------------------|------------------------------------------------------------------------------------------------------------------------------|----------------------------------------------------------------------------------------------------------------------------------|--------------------------------------------------------------------------------------------------------------------------------------------------------------|---------------------------------------------------------------------------|-------------------------------------------------------------------------------------------------------------|--------------------------------------------------------------------------------------------------------------------|-------------------------------------------------------------------------------------------|-----------------------------------------------------------------------------------------------------------|-------------------|-----------------|
|                                                          |                                                                                                                              |                                                                                                                                  |                                                                                                                                                              |                                                                           |                                                                                                             |                                                                                                                    |                                                                                           |                                                                                                           | A.8               |                 |
|                                                          |                                                                                                                              |                                                                                                                                  |                                                                                                                                                              |                                                                           |                                                                                                             |                                                                                                                    |                                                                                           |                                                                                                           | A.9               |                 |
|                                                          |                                                                                                                              |                                                                                                                                  |                                                                                                                                                              |                                                                           |                                                                                                             |                                                                                                                    |                                                                                           |                                                                                                           | A.10              |                 |
|                                                          |                                                                                                                              |                                                                                                                                  |                                                                                                                                                              |                                                                           | +                                                                                                           |                                                                                                                    |                                                                                           |                                                                                                           | A.10.a            |                 |
|                                                          |                                                                                                                              |                                                                                                                                  |                                                                                                                                                              |                                                                           |                                                                                                             |                                                                                                                    |                                                                                           |                                                                                                           | A.11              |                 |
|                                                          |                                                                                                                              |                                                                                                                                  |                                                                                                                                                              |                                                                           |                                                                                                             | X                                                                                                                  | Х                                                                                         |                                                                                                           | A.11.a            |                 |
|                                                          |                                                                                                                              |                                                                                                                                  |                                                                                                                                                              |                                                                           |                                                                                                             | Х                                                                                                                  | Х                                                                                         |                                                                                                           | A.11.b            |                 |
|                                                          |                                                                                                                              |                                                                                                                                  |                                                                                                                                                              |                                                                           |                                                                                                             |                                                                                                                    | Х                                                                                         |                                                                                                           | A.12              |                 |
|                                                          |                                                                                                                              |                                                                                                                                  |                                                                                                                                                              |                                                                           |                                                                                                             |                                                                                                                    |                                                                                           |                                                                                                           | A.13              |                 |
|                                                          |                                                                                                                              |                                                                                                                                  | Х                                                                                                                                                            | Х                                                                         | Х                                                                                                           |                                                                                                                    |                                                                                           |                                                                                                           | A.13.a            |                 |
|                                                          |                                                                                                                              |                                                                                                                                  | x                                                                                                                                                            | x                                                                         | x                                                                                                           |                                                                                                                    |                                                                                           |                                                                                                           | A.13.b            |                 |
|                                                          |                                                                                                                              |                                                                                                                                  |                                                                                                                                                              |                                                                           |                                                                                                             | Х                                                                                                                  |                                                                                           |                                                                                                           | A.13.c            |                 |
|                                                          |                                                                                                                              |                                                                                                                                  |                                                                                                                                                              |                                                                           |                                                                                                             |                                                                                                                    | х                                                                                         |                                                                                                           | A.13.d            |                 |
|                                                          |                                                                                                                              |                                                                                                                                  |                                                                                                                                                              |                                                                           | Х                                                                                                           |                                                                                                                    |                                                                                           | Х                                                                                                         | A.13.e            |                 |

| A | P4 |  |
|---|----|--|
|   |    |  |

| Items in Appendix | A - GENERAL CHARACTERISTICS OF THE SATELLITE NETWORK,<br>EARTH STATION OR RADIO ASTRONOMY STATION                                                                                                                                                                                                                                                                                                              |
|-------------------|----------------------------------------------------------------------------------------------------------------------------------------------------------------------------------------------------------------------------------------------------------------------------------------------------------------------------------------------------------------------------------------------------------------|
| A.14              | FOR STATIONS OPERATING IN A FREQUENCY BAND SUBJECT TO Nos. 22.5C, 22.5D<br>OR 22.5F: SPECTRUM MASKS                                                                                                                                                                                                                                                                                                            |
| A.14.a            | For each e.i.r.p. mask used by the non-geostationary space station:                                                                                                                                                                                                                                                                                                                                            |
| A.14.a.1          | the mask identification code                                                                                                                                                                                                                                                                                                                                                                                   |
| A.14.a.2          | the lowest frequency for which the mask is valid                                                                                                                                                                                                                                                                                                                                                               |
| A.14.a.3          | the highest frequency for which the mask is valid                                                                                                                                                                                                                                                                                                                                                              |
| A.14.a.4          | the mask pattern defined in terms of the power in the reference bandwidth for a series of off-axis<br>angles with respect to a specified reference point                                                                                                                                                                                                                                                       |
| A.14.b            | For each associated earth station e.i.r.p. mask:                                                                                                                                                                                                                                                                                                                                                               |
| A.14.b.1          | the mask identification code                                                                                                                                                                                                                                                                                                                                                                                   |
| A.14.b.2          | the lowest frequency for which the mask is valid                                                                                                                                                                                                                                                                                                                                                               |
| A.14.b.3          | the highest frequency for which the mask is valid                                                                                                                                                                                                                                                                                                                                                              |
| A.14.b.4          | the minimum elevation angle at which any associated earth station can transmit to a<br>non-geostationary satellite                                                                                                                                                                                                                                                                                             |
| A.14.b.5          | the minimum separation angle between the geostationary-satellite orbit arc and the associated earth<br>station main beam-axis at which the associated earth station can transmit towards a non-<br>geostationary satellite                                                                                                                                                                                     |
| A.14.b.6          | the mask pattern defined in terms of the power in the reference bandwidth for a series of off-axis<br>angles with respect to a specified reference point                                                                                                                                                                                                                                                       |
| A.14.c            | For each pfd mask used by the non-geostationary space station:<br>Note – The space station pfd mask is defined by the maximum power flux-density generated by<br>any space station in the interfering non-geostationary-satellite system as seen from any point on<br>the surface of the Earth                                                                                                                 |
| A.14.c.1          | the mask identification code                                                                                                                                                                                                                                                                                                                                                                                   |
| A.14.c.2          | the lowest frequency for which the mask is valid                                                                                                                                                                                                                                                                                                                                                               |
| A.14.c.3          | the highest frequency for which the mask is valid                                                                                                                                                                                                                                                                                                                                                              |
| A.14.c.4          | the type of mask                                                                                                                                                                                                                                                                                                                                                                                               |
| A.14.c.5          | the mask pattern of the power flux-density defined in three dimensions                                                                                                                                                                                                                                                                                                                                         |
| A.15              | COMMITMENT REGARDING COMPLIANCE WITH ADDITIONAL OPERATIONAL<br>EQUIVALENT POWER FLUX DENSITY, epfd <sub>4</sub> , LIMITS                                                                                                                                                                                                                                                                                       |
| A.15.a            | a commitment that the filed for system will meet the additional operational epfd <sub>↓</sub> limits that are specified in Table <b>22-4A1</b> under No. <b>22.5I</b><br>Required only for non-geostationary-satellite systems operating in the fixed-satellite service in the bands 10.7-11.7 GHz (in all Regions), 11.7-12.2 GHz (Region 2), 12.2- 12.5 GHz (Region 3), and 12.5-12.75 GHz (Regions 1 and 3) |

| Advance publication of a geostationary-satellite network | Advance publication of a non-<br>geostationary-satellite network<br>subject to coordination under<br>Section II of Article 9 | Advance publication of a non-<br>geostationary-satellite network not<br>subject to coordination under<br>Section II of Article 9 | Notification or coordination of a<br>geostationary-satellite network<br>(including parce operation functions<br>under Article 2A of<br>Appendices 30 or 30A) | Notification or coordination of a non-<br>geostationary-satellite network | Notification or coordination of an<br>earth station (including notification<br>under Appendices 30A or 30B) | Notice for a satellite network in the<br>broadcasting-satellite service under<br>Appendix 30<br>(Articles 4 and 5) | Notice for a satellite network (feeder-<br>link) under Appendix 30A<br>(Articles 4 and 5) | Notice for a satellite network in the<br>fixed-satellite service under<br>Appendix 30B (Articles 6 and 8) | Items in Appendix | Radio astronomy |
|----------------------------------------------------------|------------------------------------------------------------------------------------------------------------------------------|----------------------------------------------------------------------------------------------------------------------------------|--------------------------------------------------------------------------------------------------------------------------------------------------------------|---------------------------------------------------------------------------|-------------------------------------------------------------------------------------------------------------|--------------------------------------------------------------------------------------------------------------------|-------------------------------------------------------------------------------------------|-----------------------------------------------------------------------------------------------------------|-------------------|-----------------|
|                                                          |                                                                                                                              |                                                                                                                                  |                                                                                                                                                              |                                                                           |                                                                                                             |                                                                                                                    |                                                                                           |                                                                                                           | A.14              |                 |
|                                                          |                                                                                                                              |                                                                                                                                  |                                                                                                                                                              |                                                                           |                                                                                                             |                                                                                                                    |                                                                                           |                                                                                                           | A.14.a            |                 |
|                                                          |                                                                                                                              |                                                                                                                                  |                                                                                                                                                              | Х                                                                         |                                                                                                             |                                                                                                                    |                                                                                           |                                                                                                           | A.14.a.1          |                 |
|                                                          |                                                                                                                              |                                                                                                                                  |                                                                                                                                                              | Х                                                                         |                                                                                                             |                                                                                                                    |                                                                                           |                                                                                                           | A.14.a.2          |                 |
|                                                          |                                                                                                                              |                                                                                                                                  |                                                                                                                                                              | Х                                                                         |                                                                                                             |                                                                                                                    |                                                                                           |                                                                                                           | A.14.a.3          |                 |
|                                                          |                                                                                                                              |                                                                                                                                  |                                                                                                                                                              | х                                                                         |                                                                                                             |                                                                                                                    |                                                                                           |                                                                                                           | A.14.a.4          |                 |
|                                                          |                                                                                                                              |                                                                                                                                  |                                                                                                                                                              |                                                                           |                                                                                                             |                                                                                                                    |                                                                                           |                                                                                                           | A.14.b            |                 |
|                                                          |                                                                                                                              |                                                                                                                                  |                                                                                                                                                              | Х                                                                         |                                                                                                             |                                                                                                                    |                                                                                           |                                                                                                           | A.14.b.1          |                 |
|                                                          |                                                                                                                              |                                                                                                                                  |                                                                                                                                                              | X<br>X                                                                    |                                                                                                             |                                                                                                                    |                                                                                           |                                                                                                           | A.14.b.2          |                 |
|                                                          |                                                                                                                              |                                                                                                                                  |                                                                                                                                                              | Х                                                                         |                                                                                                             |                                                                                                                    |                                                                                           |                                                                                                           | A.14.b.3          |                 |
|                                                          |                                                                                                                              |                                                                                                                                  |                                                                                                                                                              | Х                                                                         |                                                                                                             |                                                                                                                    |                                                                                           |                                                                                                           | A.14.b.4          |                 |
|                                                          |                                                                                                                              |                                                                                                                                  |                                                                                                                                                              | x                                                                         |                                                                                                             |                                                                                                                    |                                                                                           |                                                                                                           | A.14.b.5          |                 |
|                                                          |                                                                                                                              |                                                                                                                                  |                                                                                                                                                              | Х                                                                         |                                                                                                             |                                                                                                                    |                                                                                           |                                                                                                           | A.14.b.6          |                 |
|                                                          |                                                                                                                              |                                                                                                                                  |                                                                                                                                                              |                                                                           |                                                                                                             |                                                                                                                    |                                                                                           |                                                                                                           | A.14.c            |                 |
|                                                          |                                                                                                                              |                                                                                                                                  |                                                                                                                                                              | Х                                                                         |                                                                                                             |                                                                                                                    |                                                                                           |                                                                                                           | A.14.c.1          |                 |
|                                                          |                                                                                                                              |                                                                                                                                  |                                                                                                                                                              | X                                                                         |                                                                                                             |                                                                                                                    |                                                                                           |                                                                                                           | A.14.c.2          |                 |
|                                                          |                                                                                                                              |                                                                                                                                  |                                                                                                                                                              | Х                                                                         |                                                                                                             |                                                                                                                    |                                                                                           |                                                                                                           | A.14.c.3          |                 |
|                                                          |                                                                                                                              |                                                                                                                                  |                                                                                                                                                              | X<br>X<br>X                                                               |                                                                                                             |                                                                                                                    |                                                                                           |                                                                                                           | A.14.c.4          |                 |
|                                                          |                                                                                                                              |                                                                                                                                  |                                                                                                                                                              | Х                                                                         |                                                                                                             |                                                                                                                    |                                                                                           |                                                                                                           | A.14.c.5          |                 |
|                                                          |                                                                                                                              |                                                                                                                                  |                                                                                                                                                              |                                                                           |                                                                                                             |                                                                                                                    |                                                                                           |                                                                                                           | A.15              |                 |
|                                                          |                                                                                                                              |                                                                                                                                  |                                                                                                                                                              | +                                                                         |                                                                                                             |                                                                                                                    |                                                                                           |                                                                                                           | A.15.a            |                 |

| Items in Appendix | A - GENERAL CHARACTERISTICS OF THE SATELLITE NETWORK,<br>EARTH STATION OR RADIO ASTRONOMY STATION                                                                                                                                                                                                                                                                                                                                   |
|-------------------|-------------------------------------------------------------------------------------------------------------------------------------------------------------------------------------------------------------------------------------------------------------------------------------------------------------------------------------------------------------------------------------------------------------------------------------|
| A.16              | COMMITMENT REGARDING COMPLIANCE WITH OFF-AXIS POWER LIMITATIONS OR<br>POWER FLUX-DENSITY, pfd, LIMITS                                                                                                                                                                                                                                                                                                                               |
| A.16.a            | a commitment that the associated earth stations operating with a geostationary-satellite network in<br>the fixed-satellite service meet the off-axis power limitations given in Nos. 22.26 to 22.28 or 22.32<br>(as appropriate) under the conditions specified in Nos. 22.30, 22.31 and 22.34 to 22.39<br>Required only where the earth stations are subject to those power limitations                                            |
| A.16.b            | a commitment by administrations that the filed system will meet the single entry power flux-density<br>limits that are specified in No. <b>5.502</b><br>Required only for specific earth station antennas less than 4.5 m in diameter operating with<br>geostationary space stations in the fixed-satellite service in the band 13.75-14 GHz                                                                                        |
| A.17              | COMPLIANCE WITH POWER FLUX-DENSITY, pfd, LIMITS                                                                                                                                                                                                                                                                                                                                                                                     |
| A.17.a            | a commitment of compliance with per-satellite power-flux density level produced at the Earth's surface of –129 dB(W/(m <sup>2</sup> · MHz)) in any 1 MHz band under free space propagation conditions Required only for satellite systems operating in the radionavigation-satellite service in the band 1 164-1 215 MHz                                                                                                            |
| A.17.b.1          | the calculated aggregate power flux-density produced at the Earth's surface by any geostationary radionavigation-satellite system in the band 4 990-5 000 MHz in a 10 MHz bandwidth, as defined in <i>resolves</i> 1 of Resolution 741 (WRC-03)<br>Required only for geostationary satellite systems operating in the radionavigation-satellite service in the band 5 010-5 030 MHz                                                 |
| A.17.b.2          | the calculated aggregate power flux-density produced at the Earth's surface by all space stations within any radionavigation-satellite service system in the band 5 030-5 150 MHz in a 150 kHz bandwidth, as defined in No. <b>5.443B</b><br>Required only for satellite systems operating in the radionavigation-satellite service in the band 5 010-5 030 MHz                                                                     |
| A.17.b.3          | the equivalent power flux-density produced at the Earth's surface by all space stations within any<br>non-geostationary radionavigation-satellite service system in the band 4 990-5 000 MHz in a 10 MHz<br>bandwidth, as defined in <i>resolves</i> 2 of Resolution <b>741 (WRC-03)</b><br>Required only for non-geostationary satellite systems operating in the radionavigation-satellite<br>service in the band 5 010-5 030 MHz |

| Advance publication of a geostationary-satellite network | Advance publication of a non-<br>geostationary-satellite network<br>subject to coordination under<br>Section II of Article 9 | Advance publication of a non-<br>geostationary-satellite network not<br>subject to coordination under<br>Section II of Article 9 | Notification or coordination of a<br>geostationary-satellite network<br>(including space operation functions<br>under Article 2A of<br>Appendices 30 or 30A) | Notification or coordination of a non-<br>geostationary-satellite network | Notification or coordination of an<br>earth station (including notification<br>under Appendices 30A or 30B) | Notice for a satellite network in the<br>broadcasting-satellite service under<br>Appendix 30<br>(Articles 4 and 5) | Notice for a satellite network (feeder-<br>link) under Appendix 30A<br>(Articles 4 and 5) | Notice for a satellite network in the<br>fixed-satellite service under<br>Appendix 30B (Articles 6 and 8) | Items in Appendix | Radio astronomy |
|----------------------------------------------------------|------------------------------------------------------------------------------------------------------------------------------|----------------------------------------------------------------------------------------------------------------------------------|--------------------------------------------------------------------------------------------------------------------------------------------------------------|---------------------------------------------------------------------------|-------------------------------------------------------------------------------------------------------------|--------------------------------------------------------------------------------------------------------------------|-------------------------------------------------------------------------------------------|-----------------------------------------------------------------------------------------------------------|-------------------|-----------------|
|                                                          |                                                                                                                              |                                                                                                                                  |                                                                                                                                                              |                                                                           |                                                                                                             |                                                                                                                    |                                                                                           |                                                                                                           | A.16              |                 |
|                                                          |                                                                                                                              |                                                                                                                                  | +                                                                                                                                                            |                                                                           |                                                                                                             |                                                                                                                    |                                                                                           |                                                                                                           | A.16.a            |                 |
|                                                          |                                                                                                                              |                                                                                                                                  |                                                                                                                                                              |                                                                           | +                                                                                                           |                                                                                                                    |                                                                                           |                                                                                                           | A.16.b            |                 |
|                                                          | I                                                                                                                            |                                                                                                                                  | <u>.                                    </u>                                                                                                                 |                                                                           |                                                                                                             |                                                                                                                    |                                                                                           |                                                                                                           | A.17              |                 |
|                                                          |                                                                                                                              |                                                                                                                                  | +                                                                                                                                                            | +                                                                         |                                                                                                             |                                                                                                                    |                                                                                           |                                                                                                           | A.17.a            |                 |
|                                                          |                                                                                                                              |                                                                                                                                  | +                                                                                                                                                            |                                                                           |                                                                                                             |                                                                                                                    |                                                                                           |                                                                                                           | A.17.b.1          |                 |
|                                                          |                                                                                                                              |                                                                                                                                  | +                                                                                                                                                            | +                                                                         |                                                                                                             |                                                                                                                    |                                                                                           |                                                                                                           | A.17.b.2          |                 |
|                                                          |                                                                                                                              |                                                                                                                                  |                                                                                                                                                              | +                                                                         |                                                                                                             |                                                                                                                    |                                                                                           |                                                                                                           | A.17.b.3          |                 |

| ltems in Appendix | A - GENERAL CHARACTERISTICS OF THE SATELLITE NETWORK,<br>EARTH STATION OR RADIO ASTRONOMY STATION                                                                                                                                                                                                                      |
|-------------------|------------------------------------------------------------------------------------------------------------------------------------------------------------------------------------------------------------------------------------------------------------------------------------------------------------------------|
| A.17.c            | the aggregate power flux-density produced at the Earth's surface in the band 15.35-15.4 GHz, as defined in No. <b>5.511A</b><br>Required only for non-geostationary-satellite systems operating in the fixed-satellite service (feeder links) in the band 15.43-15.63 GHz (space-to-Earth)                             |
| A.17.d            | the mean power flux-density produced at the Earth's surface by any spaceborne sensor, as defined<br>in No. <b>5.549A</b><br>Required only for satellite systems operating in the Earth exploration-satellite service (active) or<br>space research service (active) in the band 35.5-36 GHz                            |
| A.17.e.1          | the calculated equivalent power flux-density produced at the site of a radio astronomy station in the band 42.5-43.5 GHz, as defined in No. <b>5.551H</b><br>Required only for non-geostationary-satellite systems operating in the fixed-satellite service and broadcasting-satellite service in the band 42-42.5 GHz |
| A.17.e.2          | the calculated power flux-density produced at the site of a radio astronomy station in the band<br>42.5-43.5 GHz, as defined in No. <b>5.5511</b><br>Required only for geostationary-satellite systems operating in the fixed-satellite service and<br>broadcasting-satellite service in the band 42-42.5 GHz          |
| A.18              | COMPLIANCE WITH NOTIFICATION OF AIRCRAFT EARTH STATION(S)                                                                                                                                                                                                                                                              |
| A.18.a            | a commitment that the characteristics of the aircraft earth station (AES) in the aeronautical mobile-<br>satellite service are within the characteristics of the specific and/or typical earth station published by<br>the Bureau for the space station to which the AES is associated                                 |
|                   | Required only for the band 14-14.5 GHz, when an aircraft earth station in the aeronautical mobile-<br>satellite service communicates with a space station in the fixed-satellite service                                                                                                                               |
| A.19              | COMPLIANCE WITH § 6.26 OF ARTICLE 6 OF APPENDIX 30B                                                                                                                                                                                                                                                                    |
| A.19.a            | a commitment that the use of the assignment shall not cause unacceptable interference to, nor claim<br>protection from, those assignments for which agreement still needs to be obtained<br>Required if the notice is submitted under § 6.25 of Article 6 of Appendix <b>30B</b>                                       |

| Advance publication of a geostationary-satellite network | Advance publication of a non-<br>geostationary-satellite network<br>subject to coordination under<br>Section II of Article 9 | Advance publication of a non-<br>geostationary-satellite network not<br>subject to coordination under<br>Section II of Article 9 | Notification or coordination of a<br>geostationary-satellite network<br>(including space operation functions<br>under Article 2A of<br>Appendices 30 or 30A) | Notification or coordination of a non-<br>geostationary-satellite network | Notification or coordination of an<br>earth station (including notification<br>under Appendices 30A or 30B) | Notice for a satellite network in the<br>broadcasting-satellite service under<br>Appendix 30<br>(Articles 4 and 5) | Notice for a satellite network (feeder-<br>link) under Appendix 30A<br>(Articles 4 and 5) | Notice for a satellite network in the<br>fixed-satellite service under<br>Appendix 30B (Articles 6 and 8) | Items in Appendix | Radio astronomy |
|----------------------------------------------------------|------------------------------------------------------------------------------------------------------------------------------|----------------------------------------------------------------------------------------------------------------------------------|--------------------------------------------------------------------------------------------------------------------------------------------------------------|---------------------------------------------------------------------------|-------------------------------------------------------------------------------------------------------------|--------------------------------------------------------------------------------------------------------------------|-------------------------------------------------------------------------------------------|-----------------------------------------------------------------------------------------------------------|-------------------|-----------------|
|                                                          |                                                                                                                              |                                                                                                                                  |                                                                                                                                                              | +                                                                         |                                                                                                             |                                                                                                                    |                                                                                           |                                                                                                           | A.17.c            |                 |
|                                                          |                                                                                                                              |                                                                                                                                  | +                                                                                                                                                            | +                                                                         |                                                                                                             |                                                                                                                    |                                                                                           |                                                                                                           | A.17.d            |                 |
|                                                          |                                                                                                                              |                                                                                                                                  |                                                                                                                                                              | +                                                                         |                                                                                                             |                                                                                                                    |                                                                                           |                                                                                                           | A.17.e.1          |                 |
|                                                          |                                                                                                                              |                                                                                                                                  | +                                                                                                                                                            |                                                                           |                                                                                                             |                                                                                                                    |                                                                                           |                                                                                                           | A.17.e.2          |                 |
|                                                          |                                                                                                                              |                                                                                                                                  |                                                                                                                                                              |                                                                           |                                                                                                             |                                                                                                                    |                                                                                           |                                                                                                           | A.18              |                 |
|                                                          |                                                                                                                              |                                                                                                                                  | +                                                                                                                                                            | +                                                                         |                                                                                                             |                                                                                                                    |                                                                                           |                                                                                                           | A.18.a            |                 |
|                                                          |                                                                                                                              |                                                                                                                                  |                                                                                                                                                              |                                                                           |                                                                                                             |                                                                                                                    |                                                                                           |                                                                                                           | A.19              |                 |
|                                                          |                                                                                                                              |                                                                                                                                  |                                                                                                                                                              |                                                                           |                                                                                                             |                                                                                                                    |                                                                                           | +                                                                                                         | A.19.a            |                 |

| B.1 IDENTIFICATION AND DIRECTION OF THE SATELLIT                                                                                                                                                                                                                                                                                                                                                                                                                                                                                                                                                                                                                                                                                                                                                                                                                                                                                                                                                                                                                                                                                                                                                                                                                                                                                                                                                                                                                                                                                                                                                                                                                                                                                                                                                                                                                                                                                                                                                                                                                                                                        | TE ANTENNA BEAM                                                                                                                                                                                                                                                                                                                                                                                 |
|-------------------------------------------------------------------------------------------------------------------------------------------------------------------------------------------------------------------------------------------------------------------------------------------------------------------------------------------------------------------------------------------------------------------------------------------------------------------------------------------------------------------------------------------------------------------------------------------------------------------------------------------------------------------------------------------------------------------------------------------------------------------------------------------------------------------------------------------------------------------------------------------------------------------------------------------------------------------------------------------------------------------------------------------------------------------------------------------------------------------------------------------------------------------------------------------------------------------------------------------------------------------------------------------------------------------------------------------------------------------------------------------------------------------------------------------------------------------------------------------------------------------------------------------------------------------------------------------------------------------------------------------------------------------------------------------------------------------------------------------------------------------------------------------------------------------------------------------------------------------------------------------------------------------------------------------------------------------------------------------------------------------------------------------------------------------------------------------------------------------------|-------------------------------------------------------------------------------------------------------------------------------------------------------------------------------------------------------------------------------------------------------------------------------------------------------------------------------------------------------------------------------------------------|
| B.1.a the designation of the satellite antenna beam                                                                                                                                                                                                                                                                                                                                                                                                                                                                                                                                                                                                                                                                                                                                                                                                                                                                                                                                                                                                                                                                                                                                                                                                                                                                                                                                                                                                                                                                                                                                                                                                                                                                                                                                                                                                                                                                                                                                                                                                                                                                     |                                                                                                                                                                                                                                                                                                                                                                                                 |
| For an earth station, the designation of the satellite antenna                                                                                                                                                                                                                                                                                                                                                                                                                                                                                                                                                                                                                                                                                                                                                                                                                                                                                                                                                                                                                                                                                                                                                                                                                                                                                                                                                                                                                                                                                                                                                                                                                                                                                                                                                                                                                                                                                                                                                                                                                                                          | -                                                                                                                                                                                                                                                                                                                                                                                               |
| B.1.b an indicator showing whether the antenna beam, under B.1.a<br>or reconfigurable                                                                                                                                                                                                                                                                                                                                                                                                                                                                                                                                                                                                                                                                                                                                                                                                                                                                                                                                                                                                                                                                                                                                                                                                                                                                                                                                                                                                                                                                                                                                                                                                                                                                                                                                                                                                                                                                                                                                                                                                                                   | i, is fixed or whether it is steerable and /                                                                                                                                                                                                                                                                                                                                                    |
| B.2 TRANSMISSION / RECEPTION INDICATOR FOR THE<br>OR THE ASSOCIATED SPACE STATION                                                                                                                                                                                                                                                                                                                                                                                                                                                                                                                                                                                                                                                                                                                                                                                                                                                                                                                                                                                                                                                                                                                                                                                                                                                                                                                                                                                                                                                                                                                                                                                                                                                                                                                                                                                                                                                                                                                                                                                                                                       | BEAM OF THE SPACE STATION                                                                                                                                                                                                                                                                                                                                                                       |
| B.3 SPACE STATION ANTENNA CHARACTERISTICS                                                                                                                                                                                                                                                                                                                                                                                                                                                                                                                                                                                                                                                                                                                                                                                                                                                                                                                                                                                                                                                                                                                                                                                                                                                                                                                                                                                                                                                                                                                                                                                                                                                                                                                                                                                                                                                                                                                                                                                                                                                                               |                                                                                                                                                                                                                                                                                                                                                                                                 |
| B.3.a For each space station antenna:                                                                                                                                                                                                                                                                                                                                                                                                                                                                                                                                                                                                                                                                                                                                                                                                                                                                                                                                                                                                                                                                                                                                                                                                                                                                                                                                                                                                                                                                                                                                                                                                                                                                                                                                                                                                                                                                                                                                                                                                                                                                                   |                                                                                                                                                                                                                                                                                                                                                                                                 |
| B.3.a.1 the maximum co-polar isotropic gain, in dBi<br>Where a steerable beam (see No. <b>1.191</b> ) is used, if the effer<br>identical with the global service area, the maximum antenna<br>on the Earth's visible surface                                                                                                                                                                                                                                                                                                                                                                                                                                                                                                                                                                                                                                                                                                                                                                                                                                                                                                                                                                                                                                                                                                                                                                                                                                                                                                                                                                                                                                                                                                                                                                                                                                                                                                                                                                                                                                                                                            | a gain, in dBi, is applicable to all points                                                                                                                                                                                                                                                                                                                                                     |
| B.3.a.2 if a non-elliptical beam, the maximum cross-polar isotropic an                                                                                                                                                                                                                                                                                                                                                                                                                                                                                                                                                                                                                                                                                                                                                                                                                                                                                                                                                                                                                                                                                                                                                                                                                                                                                                                                                                                                                                                                                                                                                                                                                                                                                                                                                                                                                                                                                                                                                                                                                                                  | ntenna gain, in dBi                                                                                                                                                                                                                                                                                                                                                                             |
| B.3.b Antenna gain contours:                                                                                                                                                                                                                                                                                                                                                                                                                                                                                                                                                                                                                                                                                                                                                                                                                                                                                                                                                                                                                                                                                                                                                                                                                                                                                                                                                                                                                                                                                                                                                                                                                                                                                                                                                                                                                                                                                                                                                                                                                                                                                            |                                                                                                                                                                                                                                                                                                                                                                                                 |
| <ul> <li>B.3.b.1 the co-polar antenna gain contours plotted on a map of the Exprojection from the satellite onto a plane perpendicular to the satellite</li> <li>The space station antenna gain contours shall be drawn as for -2, -4, -6, -10 and -20 dB and at 10 dB intervals the maximum antenna gain, when any of these contours is locc within the limit of visibility of the Earth from the given geost</li> <li>Whenever possible, the gain contours of the space station numerical format (e.g. equation or table)</li> <li>Where a steerable beam (see No. 1.191) is used, if the effective boo described above but shall also include the 0 dB relative gain The antenna gain contours shall include the effects of the pain the steerable beam and the limit defined by the effective boo described above but shall also include the offset steerable beam for the space station and the steerable beam and the limit defined by the effective boo described above but shall also include the offset steerable beam for the space station and the limit for a steerable beam for the space steerable</li></ul> | axis from the centre of the Earth to the<br>sciolines of the isotropic gain, at least<br>tereafter, as necessary, relative to the<br>ated either totally or partially anywhere<br>ationary satellite<br>antenna should also be provided in a<br>ective boresight area (see No. <b>1.175</b> ) is<br>and the moving the boresight of the<br>resight area and are to be provided as<br>in isoline |
| Iongitudinal tolerance and the planned pointing accuracy of<br>In the case of Appendix <b>30, 30A</b> or <b>30B</b> , required only for                                                                                                                                                                                                                                                                                                                                                                                                                                                                                                                                                                                                                                                                                                                                                                                                                                                                                                                                                                                                                                                                                                                                                                                                                                                                                                                                                                                                                                                                                                                                                                                                                                                                                                                                                                                                                                                                                                                                                                                 | f the antenna                                                                                                                                                                                                                                                                                                                                                                                   |
| B.3.b.2 if a non-elliptical beam, the cross-polar gain contours shall be                                                                                                                                                                                                                                                                                                                                                                                                                                                                                                                                                                                                                                                                                                                                                                                                                                                                                                                                                                                                                                                                                                                                                                                                                                                                                                                                                                                                                                                                                                                                                                                                                                                                                                                                                                                                                                                                                                                                                                                                                                                |                                                                                                                                                                                                                                                                                                                                                                                                 |

| Items in Appendix | B - CHARACTERISTICS TO BE PROVIDED FOR EACH SATELLITE<br>ANTENNA BEAM OR EACH EARTH STATION OR RADIO ASTRONOMY<br>ANTENNA                                                                                                                                                                                                                          |
|-------------------|----------------------------------------------------------------------------------------------------------------------------------------------------------------------------------------------------------------------------------------------------------------------------------------------------------------------------------------------------|
| B.3.c             | Antenna radiation patterns:                                                                                                                                                                                                                                                                                                                        |
| B.3.c.1           | the co-polar antenna radiation pattern<br>In the case of geostationary space stations required only where the antenna radiation beam is<br>directed towards another satellite<br>In the case of Appendix <b>30</b> , <b>30A</b> or <b>30B</b> , required only for elliptical antenna beams                                                         |
| B.3.c.2           | if an elliptical beam, the cross-polar antenna radiation pattern                                                                                                                                                                                                                                                                                   |
| B.3.d             | the pointing accuracy of the antenna                                                                                                                                                                                                                                                                                                               |
| B.3.e             | In the case of Appendix 30, 30A or 30B, required only for elliptical beams<br>if the space station is operating in a band allocated in the Earth-to-space direction and in the space-to-<br>Earth direction, the gain of the antenna in the direction of those parts of the geostationary-satellite orbit<br>which are not obstructed by the Earth |
| B.3.f             | For a space station submitted in accordance with Appendix 30, 30A or 30B:                                                                                                                                                                                                                                                                          |
| B.3.f.1           | the boresight or aim point of the antenna beam (longitude and latitude)                                                                                                                                                                                                                                                                            |
| B.3.f.2           | For each elliptical beam:                                                                                                                                                                                                                                                                                                                          |
| B.3.f.2.a         | the rotational accuracy, in degrees                                                                                                                                                                                                                                                                                                                |
| B.3.f.2.b         | the major axis orientation, in degrees, anticlockwise from the Equator                                                                                                                                                                                                                                                                             |
| B.3.f.2.c         | the major axis, in degrees, at the half-power beamwidth                                                                                                                                                                                                                                                                                            |
| B.3.f.2.d         | the minor axis, in degrees, at the half-power beamwidth                                                                                                                                                                                                                                                                                            |
| B.4               | ADDITIONAL CHARACTERISTICS FOR NON-GEOSTATIONARY SPACE STATION<br>ANTENNA                                                                                                                                                                                                                                                                          |
| B.4.a.1           | the reference number of each orbital plane in which the space station antenna characteristics are used                                                                                                                                                                                                                                             |
| B.4.a.2           | if the antenna characteristics of a space station are not common to every satellite in the specified<br>orbital plane, the reference number of each satellite in the specified orbital plane, on which the space<br>station antenna characteristics are used                                                                                       |
| B.4.a.3           | For a space station submitted in accordance with Nos. 9.11A, 9.12, 9.12A or for active or<br>passive sensors on board a non-geostationary-satellite network not subject to coordination<br>under Section II of Article 9:                                                                                                                          |
| B.4.a.3.a         | For the orientation angles of the satellite transmitting and receiving antenna beams:                                                                                                                                                                                                                                                              |
| B.4.a.3.a.1       | the orientation angle alpha, in degrees, (see the most recent version of Recommendation ITU-R SM.1413)                                                                                                                                                                                                                                             |
| B.4.a.3.a.2       | the orientation angle beta, in degrees, (see the most recent version of Recommendation ITU-R SM.1413)                                                                                                                                                                                                                                              |
| B.4.b             | For a space station submitted in accordance with Nos. 9.11A, 9.12 or 9.12A:                                                                                                                                                                                                                                                                        |
| B.4.b.1           | Not used                                                                                                                                                                                                                                                                                                                                           |
| B.4.b.1.a         | Not used                                                                                                                                                                                                                                                                                                                                           |
| B.4.b.1.b         | Not used                                                                                                                                                                                                                                                                                                                                           |

| Advance publication of a geostationary-satellite network | Advance publication of a non-<br>geostationary-satellite network<br>subject to coordination under<br>Section II of Article 9 | Advance publication of a non-<br>geostationary-satellite network not<br>subject to coordination under<br>Section II of Article 9 | Notification or coordination of a<br>geostationary-satellite network<br>(including space operation functions<br>under Article 2A of<br>Appendices 30 or 30A) | Notification or coordination of a non-<br>geostationary-satellite network | Notification or coordination of an<br>earth station (including notification<br>under Appendices 30A or 30B) | Notice for a satellite network in the<br>broadcasting-satellite service under<br>Appendix 30<br>(Articles 4 and 5) | Notice for a satellite network (feeder-<br>link) under Appendix 30A<br>(Articles 4 and 5) | Notice for a satellite network in the<br>fixed-satellite service under<br>Appendix 30B (Articles 6 and 8) | tems in Appendix       | Radio astronomy |
|----------------------------------------------------------|------------------------------------------------------------------------------------------------------------------------------|----------------------------------------------------------------------------------------------------------------------------------|--------------------------------------------------------------------------------------------------------------------------------------------------------------|---------------------------------------------------------------------------|-------------------------------------------------------------------------------------------------------------|--------------------------------------------------------------------------------------------------------------------|-------------------------------------------------------------------------------------------|-----------------------------------------------------------------------------------------------------------|------------------------|-----------------|
|                                                          |                                                                                                                              | x                                                                                                                                | +                                                                                                                                                            | x                                                                         |                                                                                                             | +                                                                                                                  | +                                                                                         | +                                                                                                         | B.3.c<br>B.3.c.1       |                 |
|                                                          |                                                                                                                              |                                                                                                                                  |                                                                                                                                                              |                                                                           |                                                                                                             | +                                                                                                                  | +                                                                                         |                                                                                                           | B.3.c.2                |                 |
|                                                          |                                                                                                                              |                                                                                                                                  | Х                                                                                                                                                            |                                                                           |                                                                                                             | +                                                                                                                  | +                                                                                         | +                                                                                                         | B.3.d                  |                 |
|                                                          |                                                                                                                              |                                                                                                                                  | +                                                                                                                                                            |                                                                           |                                                                                                             |                                                                                                                    | +                                                                                         |                                                                                                           | B.3.e                  |                 |
|                                                          |                                                                                                                              |                                                                                                                                  |                                                                                                                                                              |                                                                           |                                                                                                             |                                                                                                                    |                                                                                           |                                                                                                           | B.3.f                  |                 |
|                                                          |                                                                                                                              |                                                                                                                                  |                                                                                                                                                              |                                                                           |                                                                                                             | Х                                                                                                                  | Х                                                                                         | Х                                                                                                         | B.3.f.1                |                 |
|                                                          |                                                                                                                              |                                                                                                                                  |                                                                                                                                                              |                                                                           |                                                                                                             |                                                                                                                    |                                                                                           |                                                                                                           | B.3.f.2                |                 |
|                                                          |                                                                                                                              |                                                                                                                                  |                                                                                                                                                              |                                                                           |                                                                                                             | X                                                                                                                  | X                                                                                         | X                                                                                                         | B.3.f.2.a<br>B.3.f.2.b |                 |
|                                                          |                                                                                                                              |                                                                                                                                  |                                                                                                                                                              |                                                                           |                                                                                                             | X                                                                                                                  | X                                                                                         | X<br>X                                                                                                    | B.3.f.2.c              |                 |
|                                                          |                                                                                                                              |                                                                                                                                  |                                                                                                                                                              |                                                                           |                                                                                                             | X<br>X<br>X<br>X                                                                                                   | X<br>X<br>X<br>X                                                                          | X                                                                                                         | B.3.f.2.d              |                 |
|                                                          | I                                                                                                                            |                                                                                                                                  | <u> </u>                                                                                                                                                     |                                                                           |                                                                                                             |                                                                                                                    |                                                                                           |                                                                                                           | B.4                    |                 |
|                                                          |                                                                                                                              | Х                                                                                                                                |                                                                                                                                                              | х                                                                         |                                                                                                             |                                                                                                                    |                                                                                           |                                                                                                           | B.4.a.1                |                 |
|                                                          |                                                                                                                              | +                                                                                                                                |                                                                                                                                                              | +                                                                         |                                                                                                             |                                                                                                                    |                                                                                           |                                                                                                           | B.4.a.2                |                 |
|                                                          |                                                                                                                              |                                                                                                                                  |                                                                                                                                                              |                                                                           |                                                                                                             |                                                                                                                    |                                                                                           |                                                                                                           | B.4.a.3                |                 |
|                                                          |                                                                                                                              |                                                                                                                                  |                                                                                                                                                              |                                                                           |                                                                                                             |                                                                                                                    |                                                                                           |                                                                                                           | B.4.a.3.a              |                 |
|                                                          |                                                                                                                              | Х                                                                                                                                |                                                                                                                                                              | х                                                                         |                                                                                                             |                                                                                                                    |                                                                                           |                                                                                                           | B.4.a.3.a.1            |                 |
|                                                          |                                                                                                                              | Х                                                                                                                                |                                                                                                                                                              | Х                                                                         |                                                                                                             |                                                                                                                    |                                                                                           |                                                                                                           | B.4.a.3.a.2            |                 |
|                                                          |                                                                                                                              |                                                                                                                                  |                                                                                                                                                              |                                                                           |                                                                                                             |                                                                                                                    |                                                                                           |                                                                                                           | B.4.b                  |                 |
|                                                          |                                                                                                                              |                                                                                                                                  |                                                                                                                                                              |                                                                           |                                                                                                             |                                                                                                                    |                                                                                           |                                                                                                           | B.4.b.1                |                 |
|                                                          |                                                                                                                              |                                                                                                                                  |                                                                                                                                                              |                                                                           |                                                                                                             |                                                                                                                    |                                                                                           |                                                                                                           | B.4.b.1.a              |                 |
|                                                          |                                                                                                                              |                                                                                                                                  |                                                                                                                                                              |                                                                           |                                                                                                             |                                                                                                                    |                                                                                           |                                                                                                           | B.4.b.1.b              |                 |

| B - CHARACTERISTICS TO BE PROVIDED FOR EACH SATELLITE<br>ANTENNA BEAM OR EACH EARTH STATION OR RADIO ASTRONOMY<br>ANTENNA                                                                                               |
|-------------------------------------------------------------------------------------------------------------------------------------------------------------------------------------------------------------------------|
| the satellite antenna gain $G(\theta_e)$ as a function of elevation angle $(\theta_e)$ at a fixed point on the Earth                                                                                                    |
| the spreading loss as a function of elevation angle (to be determined by equations or provided in<br>graphical format)                                                                                                  |
| For each beam:                                                                                                                                                                                                          |
| the maximum beam peak e.i.r.p./4 kHz                                                                                                                                                                                    |
| the average beam peak e.i.r.p./4 kHz                                                                                                                                                                                    |
| the maximum beam peak e.i.r.p./1 MHz                                                                                                                                                                                    |
| the average beam peak e.i.r.p./1 MHz                                                                                                                                                                                    |
| the calculated peak value of power flux-density produced within ± 5° inclination of the geostationary-<br>satellite orbit<br>Required only for the fixed-satellite service (space-to-Earth) in the band 6 700-7 075 MHz |
| EARTH STATION ANTENNA CHARACTERISTICS                                                                                                                                                                                   |
| the isotropic gain, in dBi, of the antenna in the direction of maximum radiation (see No. 1.160)                                                                                                                        |
| the half-power beamwidth, in degrees                                                                                                                                                                                    |
| either the measured radiation pattern of the antenna or the reference radiation pattern to be used for<br>coordination<br>For coordination under No. <b>9.7A</b> , the reference radiation pattern is to be provided    |
| RADIO ASTRONOMY STATION ANTENNA CHARACTERISTICS                                                                                                                                                                         |
| the antenna type (see the Preface)                                                                                                                                                                                      |
| the antenna dimensions (see the Preface)                                                                                                                                                                                |
| the effective area of the antenna (see the Preface)                                                                                                                                                                     |
|                                                                                                                                                                                                                         |

| Advance publication of a geostationary-satellite network | Advance publication of a non-<br>geostationary-satellite network<br>subject to coordination under<br>Section II of Article 9 | Advance publication of a non-<br>geostationary-satel lite network not<br>subject to coordination under<br>Section II of Article 9 | Notification or coordination of a<br>geostationary-satellite network<br>(including space operation functions<br>under Article 2A of<br>Appendices 30 or 30A) | Notification or coordination of a non-<br>geostationary-satellite network | Notification or coordination of an<br>earth station (including notification<br>under Appendices 30A or 30B) | Notice for a satellite network in the<br>broadcasting-satellite service under<br>Appendix 30<br>(Articles 4 and 5) | Notice for a satellite network (feeder-<br>link) under Appendix 30A<br>(Articles 4 and 5) | Notice for a satellite network in the<br>fixed-satellite service under<br>Appendix 30B (Articles 6 and 8) | ltems in Appendix | Radio astronomy |
|----------------------------------------------------------|------------------------------------------------------------------------------------------------------------------------------|-----------------------------------------------------------------------------------------------------------------------------------|--------------------------------------------------------------------------------------------------------------------------------------------------------------|---------------------------------------------------------------------------|-------------------------------------------------------------------------------------------------------------|--------------------------------------------------------------------------------------------------------------------|-------------------------------------------------------------------------------------------|-----------------------------------------------------------------------------------------------------------|-------------------|-----------------|
|                                                          |                                                                                                                              |                                                                                                                                   |                                                                                                                                                              | Х                                                                         |                                                                                                             |                                                                                                                    |                                                                                           |                                                                                                           | B.4.b.2           |                 |
|                                                          |                                                                                                                              |                                                                                                                                   |                                                                                                                                                              | Х                                                                         |                                                                                                             |                                                                                                                    |                                                                                           |                                                                                                           | B.4.b.3           |                 |
|                                                          |                                                                                                                              |                                                                                                                                   |                                                                                                                                                              | Х                                                                         |                                                                                                             |                                                                                                                    |                                                                                           |                                                                                                           | B.4.b.4           |                 |
|                                                          |                                                                                                                              |                                                                                                                                   |                                                                                                                                                              | Х                                                                         |                                                                                                             |                                                                                                                    |                                                                                           |                                                                                                           | B.4.b.4.a         |                 |
|                                                          |                                                                                                                              |                                                                                                                                   |                                                                                                                                                              | X<br>X                                                                    |                                                                                                             |                                                                                                                    |                                                                                           |                                                                                                           | B.4.b.4.b         |                 |
|                                                          |                                                                                                                              |                                                                                                                                   |                                                                                                                                                              | Х                                                                         |                                                                                                             |                                                                                                                    |                                                                                           |                                                                                                           | B.4.b.4.c         |                 |
|                                                          |                                                                                                                              |                                                                                                                                   |                                                                                                                                                              | Х                                                                         |                                                                                                             |                                                                                                                    |                                                                                           |                                                                                                           | B.4.b.4.d         |                 |
|                                                          |                                                                                                                              |                                                                                                                                   |                                                                                                                                                              | +                                                                         |                                                                                                             |                                                                                                                    |                                                                                           |                                                                                                           | B.4.b.5           |                 |
|                                                          |                                                                                                                              |                                                                                                                                   |                                                                                                                                                              |                                                                           |                                                                                                             |                                                                                                                    |                                                                                           |                                                                                                           | B.5               |                 |
|                                                          |                                                                                                                              |                                                                                                                                   |                                                                                                                                                              |                                                                           | <b>X</b><br>+ <sup>1</sup>                                                                                  |                                                                                                                    |                                                                                           |                                                                                                           | B.5.a             |                 |
|                                                          |                                                                                                                              |                                                                                                                                   |                                                                                                                                                              |                                                                           | +1                                                                                                          |                                                                                                                    |                                                                                           |                                                                                                           | B.5.b             |                 |
|                                                          |                                                                                                                              |                                                                                                                                   |                                                                                                                                                              |                                                                           | x                                                                                                           |                                                                                                                    |                                                                                           |                                                                                                           | B.5.c             |                 |
|                                                          | 1                                                                                                                            |                                                                                                                                   | 1                                                                                                                                                            |                                                                           |                                                                                                             |                                                                                                                    | L                                                                                         |                                                                                                           | B.6               |                 |
|                                                          |                                                                                                                              |                                                                                                                                   |                                                                                                                                                              |                                                                           |                                                                                                             |                                                                                                                    |                                                                                           |                                                                                                           | B.6.a             | Х               |
|                                                          |                                                                                                                              |                                                                                                                                   |                                                                                                                                                              |                                                                           |                                                                                                             |                                                                                                                    |                                                                                           |                                                                                                           | B.6.b             | X               |
|                                                          |                                                                                                                              |                                                                                                                                   |                                                                                                                                                              |                                                                           |                                                                                                             |                                                                                                                    |                                                                                           |                                                                                                           | B.6.c             | Х               |

| Items in Appendix | C - CHARACTERISTICS TO BE PROVIDED FOR EACH GROUP OF<br>FREQUENCY ASSIGNMENTS FOR A SATELLITE ANTENNA BEAM OR<br>AN EARTH STATION OR RADIO ASTRONOMY ANTENNA                                                   |
|-------------------|----------------------------------------------------------------------------------------------------------------------------------------------------------------------------------------------------------------|
| C.1               | FREQUENCY RANGE                                                                                                                                                                                                |
| C.1.a             | the lower limit of the frequency range within which the carriers and the bandwidth of the emission will                                                                                                        |
| C.1.b             | be located for each Earth-to-space or space-to-Earth service area, or for each space-to-space relay<br>the upper limit of the frequency range within which the carriers and the bandwidth of the emission will |
| C.1.D             | be located for each Earth-to-space or space-to-Earth service area, or for each space-to-space relay                                                                                                            |
| C.2               | ASSIGNED FREQUENCY (FREQUENCIES)                                                                                                                                                                               |
| C.2.a.1           | the assigned frequency (frequencies), as defined in No. 1.148                                                                                                                                                  |
|                   | - in kHz up to 28 000 kHz inclusive                                                                                                                                                                            |
|                   | - in MHz above 28 000 kHz to 10 500 MHz inclusive                                                                                                                                                              |
|                   | ⁻ in GHz above 10 500 MHz                                                                                                                                                                                      |
|                   | If the basic characteristics are identical, with the exception of the assigned frequency, a list of                                                                                                            |
|                   | frequency assignments may be provided                                                                                                                                                                          |
|                   | In the case of advance publication, required only for active sensors<br>In the case of geostationary and non geo-stationary satellite networks, required for all space                                         |
|                   | applications except passive sensors                                                                                                                                                                            |
|                   | In the case of Appendix 30B, required only for notification under Article 8                                                                                                                                    |
| C.2.a.2           | the channel number                                                                                                                                                                                             |
| C.2.b             | the centre of the frequency band observed                                                                                                                                                                      |
|                   | - in kHz up to 28 000 kHz inclusive                                                                                                                                                                            |
|                   | - in MHz above 28 000 kHz to 10 500 MHz inclusive                                                                                                                                                              |
|                   | - in GHz above 10 500 MHz                                                                                                                                                                                      |
| 0.0               | In the case of satellite networks, required only for passive sensors                                                                                                                                           |
| C.2.c             | if the frequency assignment is to be filed under No. 4.4, an indication to that effect                                                                                                                         |
| C.3               | ASSIGNED FREQUENCY BAND                                                                                                                                                                                        |
| C.3.a             | the bandwidth of the assigned frequency band, in kHz (see No. 1.147)                                                                                                                                           |
|                   | In the case of advance publication, required only for active sensors                                                                                                                                           |
|                   | In the case of geostationary and non geo-stationary satellite networks, required for all space                                                                                                                 |
|                   | applications except passive sensors<br>In the case of Appendix <b>30B</b> , required only for notification under Article 8                                                                                     |
| C.3.b             | the bandwidth of the frequency band, in kHz, observed by the station                                                                                                                                           |
|                   | In the case of satellite networks, required only for passive sensors                                                                                                                                           |
| C.4               | CLASS OF STATION AND NATURE OF SERVICE                                                                                                                                                                         |
| C.4.a             | the class of station, using the symbols from the Preface                                                                                                                                                       |
| C.4.b             | the nature of service performed, using the symbols from the Preface                                                                                                                                            |

| X<br>X |     |       |   |       |     |       |   |       |         |          |                       | Х | X     |       | Advance publication of a geostationary-satellite network                                                                                                     |
|--------|-----|-------|---|-------|-----|-------|---|-------|---------|----------|-----------------------|---|-------|-------|--------------------------------------------------------------------------------------------------------------------------------------------------------------|
| X<br>X |     |       |   |       |     |       |   |       |         |          |                       | X | X     |       | Advance publication of a non-<br>geostationary-satellite network<br>subject to coordination under<br>Section II of Article 9                                 |
| X<br>X |     | +     | + |       |     | +     | + |       |         | +        |                       | X | X     |       | Advance publication of a non-<br>geostationary-satellite network not<br>subject to coordination under<br>Section II of Article 9                             |
| X<br>X | L   | +     | + |       |     | +     | + |       |         | +        | · · · · · ·           |   |       |       | Notification or coordination of a<br>geostationary-satellite network<br>(including space operation functions<br>under Article 2A of<br>Appendices 30 or 30A) |
| X<br>X |     | +     | + |       |     | +     | + |       |         | +        |                       |   |       |       | Notification or coordination of a non-<br>geostationary-satellite network                                                                                    |
| X<br>X |     |       | x |       |     | +     |   |       |         | x        |                       |   |       |       | Notification or coordination of an<br>earth station (including notification<br>under Appendices 30A or 30B)                                                  |
| X      |     |       | х |       |     |       |   |       | Х       | x        |                       |   |       |       | Notice for a satellite network in the<br>broadcasting-satellite service under<br>Appendix 30<br>(Articles 4 and 5)                                           |
| Х      |     |       | x |       |     |       |   |       | Х       | x        |                       |   |       |       | Notice for a satellite network (feeder-<br>link) under Appendix 30A<br>(Articles 4 and 5)                                                                    |
| X      |     |       | + |       |     |       |   |       |         | +        |                       | Х | Х     |       | Notice for a satellite network in the fixed-satellite service under Appendix 30B (Articles 6 and 8)                                                          |
| C.4.a  | C.4 | C.3.b |   | C.3.a | C.3 | C.2.c |   | C.2.b | C.2.a.2 | ₩.2.d. I | <b>C.2</b><br>C.2.a.1 |   | C.1.a | C.1.a | C)<br>Items in Appendix                                                                                                                                      |
| X<br>X |     | x     |   |       |     | +     | x |       |         |          |                       |   |       |       | Radio astronomy                                                                                                                                              |

| Items in Appendix | C - CHARACTERISTICS TO BE PROVIDED FOR EACH GROUP OF<br>FREQUENCY ASSIGNMENTS FOR A SATELLITE ANTENNA BEAM OR<br>AN EARTH STATION OR RADIO ASTRONOMY ANTENNA                                                                                                                                                                                                                                                    |
|-------------------|-----------------------------------------------------------------------------------------------------------------------------------------------------------------------------------------------------------------------------------------------------------------------------------------------------------------------------------------------------------------------------------------------------------------|
| C.5               | RECEIVING SYSTEM NOISE TEMPERATURE                                                                                                                                                                                                                                                                                                                                                                              |
| C.5.a             | the lowest total receiving system noise temperature, in kelvins, referred to the output of the receiving<br>antenna of the space station<br>In the case of satellite networks, required for all space applications except for active or passive<br>sensors                                                                                                                                                      |
| C.5.b             | the lowest total receiving system noise temperature, in kelvins, referred to the output of the receiving<br>antenna of the earth station under clear-sky conditions<br>This value shall be indicated for the nominal value of the angle of elevation when the associated<br>transmitting station is onboard a geostationary satellite and, in other cases, for the minimum value<br>of the angle of elevation   |
| C.5.c             | the overall receiving system noise temperature, in kelvins, referred to the output of the receiving<br>antenna                                                                                                                                                                                                                                                                                                  |
| C.5.d             | For active sensors:                                                                                                                                                                                                                                                                                                                                                                                             |
| C.5.d.1           | the system noise temperature at the output of the signal processor                                                                                                                                                                                                                                                                                                                                              |
| C.5.d.2           | the receiver noise bandwidth                                                                                                                                                                                                                                                                                                                                                                                    |
| C.6               | POLARIZATION                                                                                                                                                                                                                                                                                                                                                                                                    |
| C.6.a             | the type of polarization (see the Preface)<br>In the case of circular polarization, this includes the sense of polarization (see Nos. <b>1.154</b> and<br><b>1.155</b> )<br>In the case of a space station submitted in accordance with Appendix <b>30</b> or <b>30A</b> , see § 3.2 of<br>Annex 5 to Appendix <b>30</b>                                                                                        |
| C.6.b             | if linear polarization is used, the angle, in degrees, measured counter-clockwise in a plane normal to<br>the beam axis from the equatorial plane to the electric vector of the waves as seen from the satellite<br>In the case of a space station submitted in accordance with Appendix <b>30</b> or <b>30A</b> , see § 3.2 of<br>Annex 5 to Appendix <b>30</b>                                                |
| C.7               | NECESSARY BANDWIDTH AND CLASS OF EMISSION<br>(in accordance with Article 2 and Appendix 1)<br>For advance publication of a non-geostationary-satellite network not subject to coordination under<br>Section II of Article 9, changes to this information within the limits specified under C.1 shall not affect<br>consideration of notification under Article 11<br>Not required for active or passive sensors |
| C.7.a             | the necessary bandwidth and the class of emission: for each carrier<br>In the case of Appendix <b>30B</b> , required only for notification under Article 8                                                                                                                                                                                                                                                      |
| C.7.b             | the carrier frequency or frequencies of the emission(s)                                                                                                                                                                                                                                                                                                                                                         |

| Advance publication of a geostationary-satellite network | Advance publication of a non-<br>geostationary-satellite network<br>subject to coordination under<br>Section II of Article 9 | Advance publication of a non-<br>geostationary-satellite network not<br>subject to coordination under<br>Section II of Article 9 | Notification or coordination of a<br>geostationary-satellite network<br>(including pasee operation functions<br>under Article 2A of<br>Appendices 30 or 30A) | Notification or coordination of a non-<br>geostationary-satellite network | Notification or coordination of an<br>earth station (including notification<br>under Appendices 30A or 30B) | Notice for a satellite network in the<br>broadcasting-satellite service under<br>Appendix 30<br>(Articles 4 and 5) | Notice for a satellite network (feeder-<br>link) under Appendix 30A<br>(Articles 4 and 5) | Notice for a satellite network in the<br>fixed-satellite service under<br>Appendix 30B (Articles 6 and 8) | c.<br>trems in Appendix | Radio astronomy |
|----------------------------------------------------------|------------------------------------------------------------------------------------------------------------------------------|----------------------------------------------------------------------------------------------------------------------------------|--------------------------------------------------------------------------------------------------------------------------------------------------------------|---------------------------------------------------------------------------|-------------------------------------------------------------------------------------------------------------|--------------------------------------------------------------------------------------------------------------------|-------------------------------------------------------------------------------------------|-----------------------------------------------------------------------------------------------------------|-------------------------|-----------------|
|                                                          | 1                                                                                                                            |                                                                                                                                  |                                                                                                                                                              |                                                                           |                                                                                                             |                                                                                                                    |                                                                                           |                                                                                                           | C.5.a                   |                 |
|                                                          |                                                                                                                              | +                                                                                                                                | +                                                                                                                                                            | +                                                                         |                                                                                                             |                                                                                                                    | х                                                                                         | x                                                                                                         |                         |                 |
|                                                          |                                                                                                                              |                                                                                                                                  |                                                                                                                                                              |                                                                           | x                                                                                                           |                                                                                                                    |                                                                                           |                                                                                                           | C.5.b                   |                 |
|                                                          |                                                                                                                              |                                                                                                                                  |                                                                                                                                                              |                                                                           |                                                                                                             |                                                                                                                    |                                                                                           |                                                                                                           | C.5.c                   | х               |
|                                                          |                                                                                                                              |                                                                                                                                  |                                                                                                                                                              |                                                                           |                                                                                                             |                                                                                                                    |                                                                                           |                                                                                                           | C.5.d                   |                 |
|                                                          |                                                                                                                              | X<br>X                                                                                                                           | X<br>X                                                                                                                                                       | X<br>X                                                                    |                                                                                                             |                                                                                                                    |                                                                                           |                                                                                                           | C.5.d.1                 |                 |
|                                                          |                                                                                                                              | <u> </u>                                                                                                                         | X                                                                                                                                                            | X                                                                         |                                                                                                             |                                                                                                                    |                                                                                           |                                                                                                           | C.5.d.2<br><b>C.6</b>   |                 |
|                                                          | 1                                                                                                                            |                                                                                                                                  | 1                                                                                                                                                            | -                                                                         | r                                                                                                           | r                                                                                                                  |                                                                                           | r                                                                                                         | C.6.a                   |                 |
|                                                          |                                                                                                                              | х                                                                                                                                | x                                                                                                                                                            | x                                                                         | <b>+</b> <sup>1</sup>                                                                                       | x                                                                                                                  | x                                                                                         |                                                                                                           | 0.0.0                   |                 |
|                                                          |                                                                                                                              | +                                                                                                                                | +                                                                                                                                                            | +                                                                         | <b>+</b> <sup>1</sup>                                                                                       | +                                                                                                                  | +                                                                                         |                                                                                                           | C.6.b                   |                 |
|                                                          |                                                                                                                              |                                                                                                                                  |                                                                                                                                                              |                                                                           |                                                                                                             |                                                                                                                    |                                                                                           |                                                                                                           | C.7                     |                 |
|                                                          |                                                                                                                              | Х                                                                                                                                | x                                                                                                                                                            | х                                                                         | Х                                                                                                           | X                                                                                                                  | Х                                                                                         | +                                                                                                         | C.7.a                   |                 |
|                                                          |                                                                                                                              | Х                                                                                                                                | С                                                                                                                                                            | С                                                                         | С                                                                                                           |                                                                                                                    |                                                                                           |                                                                                                           | C.7.b                   |                 |

| AP4 |  |
|-----|--|
|     |  |

| Items in Appendix | C - CHARACTERISTICS TO BE PROVIDED FOR EACH GROUP OF<br>FREQUENCY ASSIGNMENTS FOR A SATELLITE ANTENNA BEAM OR<br>AN EARTH STATION OR RADIO ASTRONOMY ANTENNA                                                                                                                                  |
|-------------------|-----------------------------------------------------------------------------------------------------------------------------------------------------------------------------------------------------------------------------------------------------------------------------------------------|
| C.8               | POWER CHARACTERISTICS OF THE TRANSMISSION                                                                                                                                                                                                                                                     |
|                   | Not required for passive sensors                                                                                                                                                                                                                                                              |
| C.8.a             | For the case where individual carriers can be identified:                                                                                                                                                                                                                                     |
| C.8.a.1           | the maximum value of the peak envelope power, in dBW, supplied to the input of the antenna for<br>each carrier type                                                                                                                                                                           |
| C.8.a.2           | Required if neither C.8.b.1 nor C.8.b.3.a is provided                                                                                                                                                                                                                                         |
|                   | the maximum power density, in dB(W/Hz), supplied to the input of the antenna for each carrier type <sup>2</sup><br>Required if neither C.8.b.2 nor C.8.b.3.b is provided                                                                                                                      |
| C.8.b             | For the case where it is not appropriate to identify individual carriers:                                                                                                                                                                                                                     |
| C.8.b.1           | the total peak envelope power, in dBW, supplied to the input of the antenna                                                                                                                                                                                                                   |
|                   | For coordination or notification of an Appendix <b>30A</b> earth station the values shall include the<br>maximum range of power control<br>Required if neither C.8.a.1 nor C.8.b.3.a is provided                                                                                              |
| C.8.b.2           |                                                                                                                                                                                                                                                                                               |
| 0.0.0.2           | the maximum power density, in dB(W/Hz), supplied to the input of the antenna <sup>2</sup><br>For coordination or notification of an Appendix <b>30A</b> earth station the values shall include the<br>maximum range of power control<br>Required if neither C.8.a.2 nor C.8.b.3.b is provided |
| C.8.b.3           | For the case of active sensors:                                                                                                                                                                                                                                                               |
| C.8.b.3.a         | the mean peak envelope power, in dBW, supplied to the input of the antenna<br>Required if neither C.8.a.1 nor C.8.b.1 is provided                                                                                                                                                             |
| C.8.b.3.b         | the mean power density, in dB(W/Hz), supplied to the input of the antenna<br>Required if neither C.8.a.2 nor C.8.b.2 is provided                                                                                                                                                              |
| C.8.c             | For all space applications, except active or passive sensors:                                                                                                                                                                                                                                 |
| C.8.c.1           | the minimum value of the peak envelope power, in dBW, supplied to the input of the antenna for each<br>carrier type<br>If not provided, the reason for absence under C.8.c.2                                                                                                                  |
| C.8.c.2           | if C.8.c.1 is not provided, the reason for absence of the minimum value of the peak envelope power                                                                                                                                                                                            |
| C.8.c.3           |                                                                                                                                                                                                                                                                                               |
|                   | the minimum power density, in dB(W/Hz), supplied to the input of the antenna for each carrier type <sup>2</sup><br>If not provided, the reason for absence under C.8.c.4                                                                                                                      |
| C.8.c.4           | if C.8.c.3 is not provided, the reason for absence of the minimum power density                                                                                                                                                                                                               |
|                   |                                                                                                                                                                                                                                                                                               |

| Advance publication of a geostationary-satellite network | Advance publication of a non-<br>geostationary-satellite network<br>subject to coordination under<br>Section II of Article 9 | Advance publication of a non-<br>geostationary-satel lite network not<br>subject to coordination under<br>Section II of Article 9 | Notification or coordination of a<br>geostationary-satellite network<br>(including space operation functions<br>under Article 2A of<br>Appendices 30 or 30A) | Notification or coordination of a non-<br>geostationary-satellite network | Notification or coordination of an<br>earth station (including notification<br>under Appendices 30A or 30B) | Notice for a satellite network in the<br>broadcasting-satellite service under<br>Appendix 30<br>(Articles 4 and 5) | Notice for a satellite network (feeder-<br>link) under Appendix 30A<br>(Articles 4 and 5) | Notice for a satellite network in the<br>fixed-satellite service under<br>Appendix 30B (Articles 6 and 8) | ttems in Appendix | Radio astronomy |
|----------------------------------------------------------|------------------------------------------------------------------------------------------------------------------------------|-----------------------------------------------------------------------------------------------------------------------------------|--------------------------------------------------------------------------------------------------------------------------------------------------------------|---------------------------------------------------------------------------|-------------------------------------------------------------------------------------------------------------|--------------------------------------------------------------------------------------------------------------------|-------------------------------------------------------------------------------------------|-----------------------------------------------------------------------------------------------------------|-------------------|-----------------|
|                                                          |                                                                                                                              |                                                                                                                                   |                                                                                                                                                              |                                                                           |                                                                                                             |                                                                                                                    |                                                                                           |                                                                                                           | C.8               |                 |
|                                                          |                                                                                                                              |                                                                                                                                   |                                                                                                                                                              |                                                                           |                                                                                                             |                                                                                                                    |                                                                                           |                                                                                                           | C.8.a             |                 |
|                                                          |                                                                                                                              | +                                                                                                                                 | +                                                                                                                                                            | +                                                                         | С                                                                                                           |                                                                                                                    |                                                                                           |                                                                                                           | C.8.a.1           |                 |
|                                                          |                                                                                                                              | +                                                                                                                                 | +                                                                                                                                                            | +                                                                         | ο                                                                                                           |                                                                                                                    |                                                                                           |                                                                                                           | C.8.a.2           |                 |
|                                                          |                                                                                                                              |                                                                                                                                   |                                                                                                                                                              |                                                                           |                                                                                                             |                                                                                                                    |                                                                                           |                                                                                                           | C.8.b             |                 |
|                                                          |                                                                                                                              | +                                                                                                                                 | +                                                                                                                                                            | +                                                                         | <b>+</b> <sup>1</sup>                                                                                       | x                                                                                                                  | x                                                                                         |                                                                                                           | C.8.b.1           |                 |
|                                                          |                                                                                                                              | +                                                                                                                                 | +                                                                                                                                                            | +                                                                         | <b>+</b> <sup>1</sup>                                                                                       | x                                                                                                                  | x                                                                                         | x                                                                                                         | C.8.b.2           |                 |
|                                                          |                                                                                                                              |                                                                                                                                   |                                                                                                                                                              |                                                                           |                                                                                                             |                                                                                                                    |                                                                                           |                                                                                                           | C.8.b.3           |                 |
|                                                          |                                                                                                                              | +                                                                                                                                 | +                                                                                                                                                            | +                                                                         |                                                                                                             |                                                                                                                    |                                                                                           |                                                                                                           | C.8.b.3.a         |                 |
|                                                          |                                                                                                                              | +                                                                                                                                 | +                                                                                                                                                            | +                                                                         |                                                                                                             |                                                                                                                    |                                                                                           |                                                                                                           | C.8.b.3.b         |                 |
|                                                          |                                                                                                                              |                                                                                                                                   |                                                                                                                                                              |                                                                           |                                                                                                             |                                                                                                                    |                                                                                           |                                                                                                           | C.8.c             |                 |
|                                                          |                                                                                                                              | +                                                                                                                                 | +                                                                                                                                                            | +                                                                         | <b>+</b> <sup>1</sup>                                                                                       |                                                                                                                    |                                                                                           |                                                                                                           | C.8.c.1           |                 |
|                                                          |                                                                                                                              | +                                                                                                                                 | +                                                                                                                                                            | +                                                                         | +1                                                                                                          |                                                                                                                    |                                                                                           |                                                                                                           | C.8.c.2           |                 |
|                                                          |                                                                                                                              | +                                                                                                                                 | +                                                                                                                                                            | +                                                                         | <b>+</b> <sup>1</sup>                                                                                       |                                                                                                                    |                                                                                           |                                                                                                           | C.8.c.3           |                 |
|                                                          |                                                                                                                              | +                                                                                                                                 | +                                                                                                                                                            | +                                                                         | <b>+</b> <sup>1</sup>                                                                                       |                                                                                                                    |                                                                                           |                                                                                                           | C.8.c.4           |                 |

| ltems in Appendix | C - CHARACTERISTICS TO BE PROVIDED FOR EACH GROUP OF<br>FREQUENCY ASSIGNMENTS FOR A SATELLITE ANTENNA BEAM OR<br>AN EARTH STATION OR RADIO ASTRONOMY ANTENNA                                                                                                                                                                                                                                          |
|-------------------|-------------------------------------------------------------------------------------------------------------------------------------------------------------------------------------------------------------------------------------------------------------------------------------------------------------------------------------------------------------------------------------------------------|
| C.8.d.1           | the maximum total peak envelope power, in dBW, supplied to the input of the antenna for each<br>contiguous satellite bandwidth<br>For a satellite transponder, this corresponds to the maximum saturated peak envelope power<br>Required only for a space-to-Earth or space-to-space link                                                                                                             |
| C.8.d.2           | each contiguous satellite bandwidth<br>For the maximum saturated peak envelope power of the satellite transponder, this corresponds to<br>the bandwidth of each transponder<br>Required only for a space-to-Earth or space-to-space link, if different from item C.3.a                                                                                                                                |
| C.8.e.1           | for space-to-Earth, Earth-to-space or space-to-space links. for each carrier type, the greater of either the carrier-to-noise ratio, in dB, required to meet the performance of the link under clear-sky conditions or the carrier-to-noise ratio, in dB, required to meet the short-time objectives of the link inclusive of necessary margins If not provided, the reason for absence under C.8.e.2 |
| C.8.e.2           | if C.8.e.1 is not provided, the reason for absence of the carrier-to-noise ratio                                                                                                                                                                                                                                                                                                                      |
| C.8.f.1           | the space station's nominal equivalent isotropically radiated power(s) (e.i.r.p.) on the beam axis<br>Required only for a space-to-space link                                                                                                                                                                                                                                                         |
| C.8.f.2           | the associated space station's nominal equivalent isotropically radiated power(s) (e.i.r.p.) on the<br>beam axis<br>Required only for a space-to-space link                                                                                                                                                                                                                                           |
| C.8.g.1           | the maximum aggregate power, in dBW, of all carriers (per transponder, if applicable) supplied to the input of the transmitting antenna of the earth station or the associated earth station Not required for coordination of a specific earth station under Nos. 9.15, 9.17 or 9.17A                                                                                                                 |
| C.8.g.2           | the aggregate bandwidth of all carriers (per transponder, if applicable) supplied to the input of the transmitting antenna of the earth station or the associated earth station<br>Not required for coordination of a specific earth station under Nos. 9.15, 9.17 or 9.17A                                                                                                                           |
| C.8.g.3           | an indicator showing whether the bandwidth of the transponder corresponds to the aggregate bandwidth of all carriers (per transponder, if applicable) supplied to the input of the transmitting antenna of the earth station or the associated earth station Not required for coordination of a specific earth station under Nos. 9.15, 9.17 or 9.17A                                                 |
| C.8.h             | the maximum power density per Hz supplied to the input of the antenna, in dB(W/Hz), averaged over<br>the necessary bandwidth<br>In the case of Appendix <b>30A</b> , required only in the band 17.3-18.1 GHz                                                                                                                                                                                          |
| C.8.i             | If power control is used, the maximum range of power control, in dB                                                                                                                                                                                                                                                                                                                                   |
| C.8.j             | Not used                                                                                                                                                                                                                                                                                                                                                                                              |

| Advance publication of a geostationary-satellite network | Advance publication of a non-<br>geostationary-satellite network<br>subject to coordination under<br>Section II of Article 9 | Advance publication of a non-<br>geostationary-satellite network not<br>subject to coordination under<br>Section II of Article 9 | Notification or coordination of a<br>geostationary-satellite network<br>(including space operation functions<br>under Article 2A of<br>Appendices 30 or 30A) | Notification or coordination of a non-<br>geostationary-satellite network | Notification or coordination of an<br>earth station (including notification<br>under Appendices 30A or 30B) | Notice for a satellite network in the<br>broadcasting-satellite service under<br>Appendix 30<br>(Articles 4 and 5) | Notice for a satellite network (feeder-<br>link) under Appendix 30A<br>(Articles 4 and 5) | Notice for a satellite network in the<br>fixed-satellite service under<br>Appendix 30B (Articles 6 and 8) | tems in Appendix | Radio astronomy |
|----------------------------------------------------------|------------------------------------------------------------------------------------------------------------------------------|----------------------------------------------------------------------------------------------------------------------------------|--------------------------------------------------------------------------------------------------------------------------------------------------------------|---------------------------------------------------------------------------|-------------------------------------------------------------------------------------------------------------|--------------------------------------------------------------------------------------------------------------------|-------------------------------------------------------------------------------------------|-----------------------------------------------------------------------------------------------------------|------------------|-----------------|
|                                                          |                                                                                                                              | ο                                                                                                                                | +                                                                                                                                                            | +                                                                         |                                                                                                             |                                                                                                                    |                                                                                           |                                                                                                           | C.8.d.1          |                 |
|                                                          |                                                                                                                              | ο                                                                                                                                | +                                                                                                                                                            | +                                                                         |                                                                                                             |                                                                                                                    |                                                                                           |                                                                                                           | C.8.d.2          |                 |
|                                                          |                                                                                                                              | +                                                                                                                                | +                                                                                                                                                            | +                                                                         | <b>+</b> <sup>1</sup>                                                                                       |                                                                                                                    |                                                                                           |                                                                                                           | C.8.e.1          |                 |
|                                                          |                                                                                                                              | +                                                                                                                                | +                                                                                                                                                            | +                                                                         | +1                                                                                                          |                                                                                                                    |                                                                                           |                                                                                                           | C.8.e.2          |                 |
|                                                          |                                                                                                                              | +                                                                                                                                |                                                                                                                                                              |                                                                           |                                                                                                             |                                                                                                                    |                                                                                           |                                                                                                           | C.8.f.1          |                 |
|                                                          |                                                                                                                              | +                                                                                                                                |                                                                                                                                                              |                                                                           |                                                                                                             |                                                                                                                    |                                                                                           |                                                                                                           | C.8.f.2          |                 |
|                                                          |                                                                                                                              |                                                                                                                                  | С                                                                                                                                                            | С                                                                         | С                                                                                                           |                                                                                                                    |                                                                                           |                                                                                                           | C.8.g.1          |                 |
|                                                          |                                                                                                                              |                                                                                                                                  | С                                                                                                                                                            | С                                                                         | С                                                                                                           |                                                                                                                    |                                                                                           |                                                                                                           | C.8.g.2          |                 |
|                                                          |                                                                                                                              |                                                                                                                                  | с                                                                                                                                                            | С                                                                         | с                                                                                                           |                                                                                                                    |                                                                                           |                                                                                                           | C.8.g.3          |                 |
|                                                          |                                                                                                                              |                                                                                                                                  |                                                                                                                                                              |                                                                           |                                                                                                             | x                                                                                                                  | +                                                                                         | х                                                                                                         | C.8.h            |                 |
|                                                          |                                                                                                                              |                                                                                                                                  |                                                                                                                                                              |                                                                           |                                                                                                             |                                                                                                                    | +                                                                                         |                                                                                                           | C.8.i            |                 |
|                                                          |                                                                                                                              |                                                                                                                                  |                                                                                                                                                              |                                                                           |                                                                                                             |                                                                                                                    |                                                                                           |                                                                                                           | C.8.j            |                 |

| AP4 |  |
|-----|--|
|     |  |

| Items in Appendix  | C - CHARACTERISTICS TO BE PROVIDED FOR EACH GROUP OF<br>FREQUENCY ASSIGNMENTS FOR A SATELLITE ANTENNA BEAM OR<br>AN EARTH STATION OR RADIO ASTRONOMY ANTENNA                    |
|--------------------|---------------------------------------------------------------------------------------------------------------------------------------------------------------------------------|
| C.9                | INFORMATION ON MODULATION CHARACTERISTICS                                                                                                                                       |
| C.9.a              | For all space applications except active or passive sensors For each carrier, according to the nature of the signal modulating the carrier:                                     |
| C.9.a<br>C.9.a.1   |                                                                                                                                                                                 |
| C.9.a.1            | the type of modulation<br>In the case of a non-geostationary space station required only for Nos. 9.11A, 9.12 or 9.12A                                                          |
| C.9.a.2            | For a carrier frequency modulated by a frequency-division multichannel telephony baseband (FDM/FM) or by a signal that can be represented by a multichannel telephony baseband: |
| C.9.a.2.a          | the lowest frequency of the baseband                                                                                                                                            |
| C.9.a.2.b          | the highest frequency of the baseband                                                                                                                                           |
| C.9.a.2.c          | the r.m.s. frequency deviation of the pre-emphasized signal for a test tone as a function of<br>baseband frequency                                                              |
| C.9.a.3            | For a carrier frequency modulated by a television signal:                                                                                                                       |
| C.9.a.3.a          | the peak-to-peak frequency deviation of the pre-emphasized signal                                                                                                               |
| C.9.a.3.b          | the pre-emphasis characteristic                                                                                                                                                 |
| C.9.a.3.c          | if applicable, the characteristics of the multiplexing of the video signal with the sound signal(s) or<br>other signals                                                         |
| C.9.a.4            | For a carrier phase-shift modulated by a digital signal:                                                                                                                        |
| C.9.a.4.a          | the bit rate                                                                                                                                                                    |
| C.9.a.4.b          | the number of phases                                                                                                                                                            |
| C.9.a.5            | For an amplitude modulated carrier (including single sideband):                                                                                                                 |
| C.9.a.5.a          | the nature of the modulating signal, as precisely as possible                                                                                                                   |
| C.9.a.5.b          | the kind of amplitude modulation used                                                                                                                                           |
| C.9.a.6            | For a frequency modulated carrier:                                                                                                                                              |
| C.9.a.6.a          | the peak-to-peak frequency deviation, in MHz, of the energy dispersal waveform                                                                                                  |
| C.9.a.6.b          | the sweep frequency, in kHz, of the energy dispersal waveform                                                                                                                   |
| C.9.a.6.c          | the energy dispersal waveform                                                                                                                                                   |
| C.9.a.7            | if other forms of modulation than frequency modulation, are being used, the type of energy dispersal                                                                            |
| C.9.a.8<br>C.9.a.9 | for all other types of modulation, such particulars as may be useful for an interference study<br>the TV standard                                                               |
|                    |                                                                                                                                                                                 |
| C.9.b              | For analogue carriers:                                                                                                                                                          |
| C.9.b.1            | the sound-broadcasting characteristics                                                                                                                                          |
| C.9.b.2            | the composition of the baseband                                                                                                                                                 |

| Advance publication of a<br>geostationary-satellite network<br>Advance publication of a non- | geostatonary-satenine network<br>subject to coordination under<br>Section II of Article 9<br>Advance publication of a non- | geoscional y-science retwork not<br>subject to coordination under<br>Section II of Article 9 | Notification or coordination of a<br>geostationary-satellite network<br>(including space operation functions<br>under Article 2A of<br>Appendices 30 or 30A) | Notification or coordination of a non-<br>geostationary-satellite network | Notification or coordination of an<br>earth station (including notification<br>under Appendices 30A or 30B) | Notice for a satellite network in the<br>broadcasting-satellite service under<br>Appendix 30<br>(Articles 4 and 5) | Notice for a satellite network (feeder-<br>link) under Appendix 30A<br>(Articles 4 and 5) | Notice for a satellite network in the<br>fixed-satellite service under<br>Appendix 30B (Articles 6 and 8) | ttems in Appendix    | Radio astronomy |
|----------------------------------------------------------------------------------------------|----------------------------------------------------------------------------------------------------------------------------|----------------------------------------------------------------------------------------------|--------------------------------------------------------------------------------------------------------------------------------------------------------------|---------------------------------------------------------------------------|-------------------------------------------------------------------------------------------------------------|--------------------------------------------------------------------------------------------------------------------|-------------------------------------------------------------------------------------------|-----------------------------------------------------------------------------------------------------------|----------------------|-----------------|
|                                                                                              |                                                                                                                            |                                                                                              |                                                                                                                                                              |                                                                           |                                                                                                             |                                                                                                                    |                                                                                           |                                                                                                           | C.9                  |                 |
|                                                                                              |                                                                                                                            |                                                                                              |                                                                                                                                                              |                                                                           |                                                                                                             |                                                                                                                    |                                                                                           |                                                                                                           | C.9.a                |                 |
|                                                                                              |                                                                                                                            | 0                                                                                            | С                                                                                                                                                            | +                                                                         |                                                                                                             | Х                                                                                                                  | Х                                                                                         |                                                                                                           | C.9.a.1              |                 |
|                                                                                              |                                                                                                                            |                                                                                              |                                                                                                                                                              |                                                                           |                                                                                                             |                                                                                                                    |                                                                                           |                                                                                                           | C.9.a.2              |                 |
|                                                                                              |                                                                                                                            | 0                                                                                            | С                                                                                                                                                            | С                                                                         |                                                                                                             |                                                                                                                    |                                                                                           |                                                                                                           | C.9.a.2.a            |                 |
|                                                                                              |                                                                                                                            | 0                                                                                            | с<br>с                                                                                                                                                       | С                                                                         |                                                                                                             |                                                                                                                    |                                                                                           |                                                                                                           | C.9.a.2.b            |                 |
|                                                                                              |                                                                                                                            | 0                                                                                            | С                                                                                                                                                            | С                                                                         |                                                                                                             |                                                                                                                    |                                                                                           |                                                                                                           | C.9.a.2.c            |                 |
|                                                                                              |                                                                                                                            |                                                                                              |                                                                                                                                                              |                                                                           |                                                                                                             |                                                                                                                    |                                                                                           |                                                                                                           | C.9.a.3              |                 |
|                                                                                              |                                                                                                                            | 0                                                                                            | С                                                                                                                                                            | С                                                                         |                                                                                                             | Х                                                                                                                  | Х                                                                                         |                                                                                                           | C.9.a.3.a            |                 |
|                                                                                              |                                                                                                                            | 0                                                                                            | C<br>C                                                                                                                                                       | С                                                                         |                                                                                                             | X<br>X                                                                                                             | X<br>X                                                                                    |                                                                                                           | C.9.a.3.b            |                 |
|                                                                                              |                                                                                                                            | 0                                                                                            | С                                                                                                                                                            | С                                                                         |                                                                                                             | +                                                                                                                  | +                                                                                         |                                                                                                           | C.9.a.3.c            |                 |
|                                                                                              |                                                                                                                            |                                                                                              |                                                                                                                                                              |                                                                           |                                                                                                             |                                                                                                                    |                                                                                           |                                                                                                           | C.9.a.4              |                 |
|                                                                                              |                                                                                                                            | 0                                                                                            | с<br>с                                                                                                                                                       | С                                                                         |                                                                                                             |                                                                                                                    |                                                                                           |                                                                                                           | C.9.a.4.a            |                 |
|                                                                                              |                                                                                                                            | 0                                                                                            | С                                                                                                                                                            | С                                                                         |                                                                                                             |                                                                                                                    |                                                                                           |                                                                                                           | C.9.a.4.b            |                 |
|                                                                                              |                                                                                                                            |                                                                                              |                                                                                                                                                              |                                                                           |                                                                                                             |                                                                                                                    |                                                                                           |                                                                                                           | C.9.a.5              |                 |
|                                                                                              |                                                                                                                            | 0                                                                                            | с<br>с                                                                                                                                                       | C<br>C                                                                    |                                                                                                             |                                                                                                                    |                                                                                           |                                                                                                           | C.9.a.5.a            |                 |
|                                                                                              |                                                                                                                            | 0                                                                                            | C                                                                                                                                                            | С                                                                         |                                                                                                             |                                                                                                                    |                                                                                           |                                                                                                           | C.9.a.5.b<br>C.9.a.6 |                 |
|                                                                                              |                                                                                                                            | 0                                                                                            | C                                                                                                                                                            | <u> </u>                                                                  |                                                                                                             | Y                                                                                                                  | Y                                                                                         |                                                                                                           | C.9.a.6<br>C.9.a.6.a |                 |
|                                                                                              |                                                                                                                            | 0                                                                                            | C                                                                                                                                                            | с<br>С                                                                    |                                                                                                             | <u>х</u>                                                                                                           | ×<br>X                                                                                    |                                                                                                           | C.9.a.6.b            |                 |
|                                                                                              |                                                                                                                            | 0<br>0<br>0<br>0                                                                             | с<br>сс<br>сс<br>с<br>с<br>с                                                                                                                                 | 00000                                                                     |                                                                                                             | X<br>X<br>X<br>+                                                                                                   | X<br>X<br>X<br>+                                                                          |                                                                                                           | C.9.a.6.c            |                 |
|                                                                                              |                                                                                                                            | 0                                                                                            | Č                                                                                                                                                            | Č                                                                         |                                                                                                             | +                                                                                                                  | +                                                                                         |                                                                                                           | C.9.a.7              |                 |
|                                                                                              |                                                                                                                            |                                                                                              | С                                                                                                                                                            | С                                                                         |                                                                                                             |                                                                                                                    |                                                                                           |                                                                                                           | C.9.a.8              |                 |
|                                                                                              |                                                                                                                            | 0                                                                                            | С                                                                                                                                                            | С                                                                         |                                                                                                             | Х                                                                                                                  | Х                                                                                         |                                                                                                           | C.9.a.9              |                 |
|                                                                                              |                                                                                                                            |                                                                                              |                                                                                                                                                              |                                                                           |                                                                                                             |                                                                                                                    |                                                                                           |                                                                                                           | C.9.b                |                 |
|                                                                                              |                                                                                                                            |                                                                                              |                                                                                                                                                              |                                                                           |                                                                                                             | X<br>X                                                                                                             | X<br>X                                                                                    |                                                                                                           | C.9.b.1              |                 |
|                                                                                              |                                                                                                                            |                                                                                              |                                                                                                                                                              |                                                                           |                                                                                                             | X                                                                                                                  | X                                                                                         |                                                                                                           | C.9.b.2              |                 |

| Items in Appendix | C - CHARACTERISTICS TO BE PROVIDED FOR EACH GROUP OF<br>FREQUENCY ASSIGNMENTS FOR A SATELLITE ANTENNA BEAM OR<br>AN EARTH STATION OR RADIO ASTRONOMY ANTENNA                                                                   |
|-------------------|--------------------------------------------------------------------------------------------------------------------------------------------------------------------------------------------------------------------------------|
| C.9.c             | For a non-geostationary space station submitted in accordance with Nos. 9.11A, 9.12 or 9.12A:                                                                                                                                  |
| C.9.c.1           | the type of multiple access                                                                                                                                                                                                    |
| C.9.c.2           | the spectrum mask                                                                                                                                                                                                              |
| C.9.d             | For stations operating in a frequency band subject to Nos. 22.5C, 22.5D or 22.5F:                                                                                                                                              |
| C.9.d.1           | the type of mask                                                                                                                                                                                                               |
| C.9.d.2           | the pfd mask identification code                                                                                                                                                                                               |
| C.9.d.3           | the space station's e.i.r.p. mask identification code                                                                                                                                                                          |
| C.9.d.4           | the associated earth station's e.i.r.p. mask identification code                                                                                                                                                               |
| C.9.u.4           | TYPE AND IDENTITY OF THE ASSOCIATED STATION(S)                                                                                                                                                                                 |
| 0.10              | (the associated station may be another space station, a typical earth station of the network or a<br>specific earth station)<br>For all space applications except active or passive sensors                                    |
| C.10.a            | For an associated space station:                                                                                                                                                                                               |
| C.10.a.1          | the identity of the station                                                                                                                                                                                                    |
| C.10.a.2          | if the associated space station is in the geostationary orbit, its nominal longitude                                                                                                                                           |
| C.10.b            | For an associated earth station:                                                                                                                                                                                               |
| C.10.b.1          | the name of the station                                                                                                                                                                                                        |
| C.10.b.2          | the type of station (specific or typical)                                                                                                                                                                                      |
| C.10.c            | For a specific associated earth station:                                                                                                                                                                                       |
| C.10.c.1          | the geographical coordinates of the antenna site                                                                                                                                                                               |
| C.10.c.2          | the country or geographical area in which the earth station is located, using the symbols from the<br>Preface                                                                                                                  |
| C.10.d            | For an associated earth station (whether specific or typical):                                                                                                                                                                 |
| C.10.d.1          | the class of station, using the symbols from the Preface                                                                                                                                                                       |
| C.10.d.2          | the nature of service performed, using the symbols from the Preface                                                                                                                                                            |
| C.10.d.3          | the isotropic gain, in dBi, of the antenna in the direction of maximum radiation (see No. 1.160)                                                                                                                               |
| C.10.d.4          | the beamwidth, in degrees, between the half-power points (described in detail if not symmetrical)                                                                                                                              |
| C.10.d.5.a        | either the measured co-polar radiation pattern of the antenna or the co-polar reference radiation<br>pattern                                                                                                                   |
| C.10.d.5.b        | either the measured cross-polar radiation pattern of the antenna or the cross-polar reference<br>radiation pattern                                                                                                             |
| C.10.d.6          | if the associated station is a receiving earth station, the lowest total receiving system noise<br>temperature, in kelvins, referred to the output of the receiving antenna of the earth station under<br>clear-sky conditions |

| Advance publication of a geostationary-satellite network | Advance publication of a non-<br>geostationary-satellite network<br>subject to coordination under<br>Section II of Article 9 | Advance publication of a non-<br>geostationary-satellite network not<br>subject to coordination under<br>Section II of Article 9 | Notification or coordination of a<br>geostationary-satellite network<br>(including parce operation functions<br>under Article 2A of<br>Appendices 30 or 30A) | Notification or coordination of a non-<br>geostationary-satellite network | Notification or coordination of an<br>earth station (including notification<br>under Appendices 30A or 30B) | Notice for a satellite network in the<br>broadcasting-satellite service under<br>Appendix 30<br>(Articles 4 and 5) | Notice for a satellite network (feeder-<br>link) under Appendix 30A<br>(Articles 4 and 5) | Notice for a satellite network in the<br>fixed-satellite service under<br>Appendix 30B (Articles 6 and 8) | Items in Appendix    | Radio astronomy |
|----------------------------------------------------------|------------------------------------------------------------------------------------------------------------------------------|----------------------------------------------------------------------------------------------------------------------------------|--------------------------------------------------------------------------------------------------------------------------------------------------------------|---------------------------------------------------------------------------|-------------------------------------------------------------------------------------------------------------|--------------------------------------------------------------------------------------------------------------------|-------------------------------------------------------------------------------------------|-----------------------------------------------------------------------------------------------------------|----------------------|-----------------|
|                                                          |                                                                                                                              |                                                                                                                                  |                                                                                                                                                              |                                                                           |                                                                                                             |                                                                                                                    |                                                                                           |                                                                                                           | C.9.c                |                 |
|                                                          |                                                                                                                              |                                                                                                                                  |                                                                                                                                                              | Х                                                                         |                                                                                                             |                                                                                                                    |                                                                                           |                                                                                                           | C.9.c.1              |                 |
|                                                          |                                                                                                                              |                                                                                                                                  |                                                                                                                                                              | Х                                                                         |                                                                                                             |                                                                                                                    |                                                                                           |                                                                                                           | C.9.c.2              |                 |
|                                                          |                                                                                                                              |                                                                                                                                  |                                                                                                                                                              |                                                                           |                                                                                                             |                                                                                                                    |                                                                                           |                                                                                                           | C.9.d                |                 |
|                                                          |                                                                                                                              |                                                                                                                                  |                                                                                                                                                              | х                                                                         |                                                                                                             |                                                                                                                    |                                                                                           |                                                                                                           | C.9.d.1              |                 |
|                                                          |                                                                                                                              |                                                                                                                                  |                                                                                                                                                              | X<br>X                                                                    |                                                                                                             |                                                                                                                    |                                                                                           |                                                                                                           | C.9.d.2              |                 |
|                                                          |                                                                                                                              |                                                                                                                                  |                                                                                                                                                              | X                                                                         |                                                                                                             |                                                                                                                    |                                                                                           |                                                                                                           | C.9.d.3              |                 |
|                                                          |                                                                                                                              |                                                                                                                                  |                                                                                                                                                              | X<br>X                                                                    |                                                                                                             |                                                                                                                    |                                                                                           |                                                                                                           | C.9.d.4              |                 |
|                                                          | I                                                                                                                            |                                                                                                                                  | I                                                                                                                                                            |                                                                           | L                                                                                                           | l                                                                                                                  |                                                                                           | L                                                                                                         | C.10                 |                 |
|                                                          |                                                                                                                              |                                                                                                                                  |                                                                                                                                                              |                                                                           | [                                                                                                           | [                                                                                                                  |                                                                                           | [                                                                                                         | C.10.a               |                 |
|                                                          |                                                                                                                              | Х                                                                                                                                | X                                                                                                                                                            | Х                                                                         |                                                                                                             |                                                                                                                    |                                                                                           |                                                                                                           | C.10.a.1             |                 |
|                                                          |                                                                                                                              | +                                                                                                                                | +                                                                                                                                                            | +                                                                         |                                                                                                             |                                                                                                                    |                                                                                           |                                                                                                           | C.10.a.2             |                 |
|                                                          |                                                                                                                              |                                                                                                                                  | т                                                                                                                                                            | т                                                                         |                                                                                                             |                                                                                                                    |                                                                                           |                                                                                                           | C.10.b               |                 |
|                                                          |                                                                                                                              | Х                                                                                                                                | X                                                                                                                                                            | Х                                                                         |                                                                                                             |                                                                                                                    | Х                                                                                         |                                                                                                           | C.10.b.1             |                 |
|                                                          |                                                                                                                              | X                                                                                                                                | X                                                                                                                                                            | X                                                                         |                                                                                                             |                                                                                                                    | ^                                                                                         |                                                                                                           | C.10.b.2             |                 |
|                                                          |                                                                                                                              | ^                                                                                                                                | ^                                                                                                                                                            | ^                                                                         |                                                                                                             |                                                                                                                    |                                                                                           |                                                                                                           | C.10.c               |                 |
|                                                          |                                                                                                                              |                                                                                                                                  | v                                                                                                                                                            | - v                                                                       |                                                                                                             |                                                                                                                    | v                                                                                         |                                                                                                           | C.10.c.1             |                 |
| <u> </u>                                                 |                                                                                                                              | Х                                                                                                                                | X                                                                                                                                                            | Х                                                                         |                                                                                                             |                                                                                                                    | Х                                                                                         |                                                                                                           | C.10.c.1<br>C.10.c.2 |                 |
|                                                          |                                                                                                                              | Х                                                                                                                                | Х                                                                                                                                                            | Х                                                                         |                                                                                                             |                                                                                                                    | Х                                                                                         |                                                                                                           | 0.10.0.2             |                 |
|                                                          |                                                                                                                              |                                                                                                                                  |                                                                                                                                                              |                                                                           |                                                                                                             |                                                                                                                    |                                                                                           |                                                                                                           | C.10.d               |                 |
|                                                          |                                                                                                                              | Х                                                                                                                                | X                                                                                                                                                            | Х                                                                         |                                                                                                             |                                                                                                                    |                                                                                           |                                                                                                           | C.10.d.1             |                 |
|                                                          |                                                                                                                              | X<br>X<br>X<br>O                                                                                                                 | X                                                                                                                                                            | X<br>X<br>X<br>X                                                          |                                                                                                             |                                                                                                                    |                                                                                           |                                                                                                           | C.10.d.2             |                 |
|                                                          |                                                                                                                              | X                                                                                                                                | X<br>X<br>X                                                                                                                                                  | X                                                                         |                                                                                                             | X                                                                                                                  | Х                                                                                         | X                                                                                                         | C.10.d.3             |                 |
|                                                          |                                                                                                                              | 0                                                                                                                                | Х                                                                                                                                                            | Х                                                                         |                                                                                                             | X<br>X                                                                                                             | X<br>X                                                                                    | X<br>X                                                                                                    | C.10.d.4             |                 |
|                                                          |                                                                                                                              | х                                                                                                                                | X                                                                                                                                                            | х                                                                         |                                                                                                             | х                                                                                                                  | х                                                                                         | x                                                                                                         | C.10.d.5.a           |                 |
|                                                          |                                                                                                                              |                                                                                                                                  |                                                                                                                                                              |                                                                           |                                                                                                             | x                                                                                                                  | х                                                                                         |                                                                                                           | C.10.d.5.b           |                 |
|                                                          |                                                                                                                              | +                                                                                                                                | +                                                                                                                                                            | +                                                                         |                                                                                                             |                                                                                                                    |                                                                                           | +                                                                                                         | C.10.d.6             |                 |

| Items in Appendix | C - CHARACTERISTICS TO BE PROVIDED FOR EACH GROUP OF<br>FREQUENCY ASSIGNMENTS FOR A SATELLITE ANTENNA BEAM OR<br>AN EARTH STATION OR RADIO ASTRONOMY ANTENNA                                                                                                                                                                                                                                                                                                                                                                                                                                                                   |
|-------------------|--------------------------------------------------------------------------------------------------------------------------------------------------------------------------------------------------------------------------------------------------------------------------------------------------------------------------------------------------------------------------------------------------------------------------------------------------------------------------------------------------------------------------------------------------------------------------------------------------------------------------------|
| C.10.d.7          | the antenna diameter, in metres                                                                                                                                                                                                                                                                                                                                                                                                                                                                                                                                                                                                |
|                   | In cases other than Appendix <b>30A</b> , required for fixed-satellite service networks operating in the<br>frequency band 13.75-14 GHz and for maritime mobile-satellite service networks operating in the<br>frequency band 14-14.5 GHz                                                                                                                                                                                                                                                                                                                                                                                      |
| C.10.d.8          | the equivalent antenna diameter (i.e. the diameter, in metres, of a parabolic antenna with the same<br>off-axis performance as the receiving associated earth station antenna)                                                                                                                                                                                                                                                                                                                                                                                                                                                 |
| C.11              | SERVICE AREA (S)                                                                                                                                                                                                                                                                                                                                                                                                                                                                                                                                                                                                               |
|                   | For all space applications except active or passive sensors                                                                                                                                                                                                                                                                                                                                                                                                                                                                                                                                                                    |
| C.11.a            | the service area or areas of the satellite beam on the Earth, when the associated transmitting or receiving stations are earth stations<br>For a space station submitted in accordance with Appendix <b>30</b> , <b>30A</b> or <b>30B</b> , the service area identified by a set of a maximum of twenty test points and by a service area contour on the surface of the Earth or defined by a minimum elevation angle<br>For advance publication of satellite networks subject to coordination, only a list of countries and geographical areas, using the symbols from the Preface, or a narrative description of the service |
| C.11.b            | area shall be supplied<br>the appropriate information required to calculate the affected region (as defined in                                                                                                                                                                                                                                                                                                                                                                                                                                                                                                                 |
| 0                 | Recommendation ITU-R M.1187-1)<br>Required only for a non-geostationary space station in the mobile-satellite service submitted in<br>accordance with No. 9.11A                                                                                                                                                                                                                                                                                                                                                                                                                                                                |
| C.12              | REQUIRED PROTECTION RATIO                                                                                                                                                                                                                                                                                                                                                                                                                                                                                                                                                                                                      |
| C.12.a            | the minimum acceptable aggregate carrier-to-interference ratio, if less than 21 dB<br>The carrier-to-interference ratio is to be expressed in terms of the power averaged over the<br>necessary bandwidth of the modulated wanted and interfering signals, assuming both the desired<br>carrier and interfering signals have equivalent bandwidths and modulation types                                                                                                                                                                                                                                                        |
| C.13              | CHARACTERISTICS OF OBSERVATIONS FOR RADIO ASTRONOMY STATIONS                                                                                                                                                                                                                                                                                                                                                                                                                                                                                                                                                                   |
| C.13.a            | the class of observations to be taken on the frequency band shown under C.3.b                                                                                                                                                                                                                                                                                                                                                                                                                                                                                                                                                  |
|                   | - Class A observations are those in which the sensitivity of the equipment is not a primary factor                                                                                                                                                                                                                                                                                                                                                                                                                                                                                                                             |
|                   | <ul> <li>Class B observations are those of such a nature that they can be made only with advanced low-<br/>noise receivers using the best techniques</li> </ul>                                                                                                                                                                                                                                                                                                                                                                                                                                                                |

| Advance publication of a geostationary-satellite network | Advance publication of a non-<br>geostationary-satellite network<br>subject to coordination under<br>Section II of Article 9 | Advance publication of a non-<br>geostationary-satellite network not<br>subject to coordination under<br>Section II of Article 9 | Notification or coordination of a<br>geostationary-satellite network<br>(including space operation functions<br>under Article 2A of<br>Appendices 30 or 30A) | Notification or coordination of a non-<br>geostationary-satellite network | Notification or coordination of an<br>earth station (including notification<br>under Appendices 30A or 30B) | Notice for a satellite network in the<br>broadcasting-satellite service under<br>Appendix 30<br>(Articles 4 and 5) | Notice for a satellite network (feeder-<br>link) under Appendix 30A<br>(Articles 4 and 5) | Notice for a satellite network in the<br>fixed-satellite service under<br>Appendix 30B (Articles 6 and 8) | tems in Appendix | Radio astronomy |
|----------------------------------------------------------|------------------------------------------------------------------------------------------------------------------------------|----------------------------------------------------------------------------------------------------------------------------------|--------------------------------------------------------------------------------------------------------------------------------------------------------------|---------------------------------------------------------------------------|-------------------------------------------------------------------------------------------------------------|--------------------------------------------------------------------------------------------------------------------|-------------------------------------------------------------------------------------------|-----------------------------------------------------------------------------------------------------------|------------------|-----------------|
|                                                          |                                                                                                                              |                                                                                                                                  |                                                                                                                                                              |                                                                           |                                                                                                             |                                                                                                                    |                                                                                           |                                                                                                           | C.10.d.7         |                 |
|                                                          |                                                                                                                              |                                                                                                                                  | +                                                                                                                                                            | +                                                                         |                                                                                                             |                                                                                                                    |                                                                                           |                                                                                                           |                  |                 |
|                                                          |                                                                                                                              |                                                                                                                                  |                                                                                                                                                              |                                                                           |                                                                                                             |                                                                                                                    | х                                                                                         |                                                                                                           | C.10.d.8         |                 |
|                                                          |                                                                                                                              |                                                                                                                                  |                                                                                                                                                              |                                                                           |                                                                                                             |                                                                                                                    |                                                                                           |                                                                                                           | C.11             |                 |
|                                                          |                                                                                                                              |                                                                                                                                  |                                                                                                                                                              |                                                                           |                                                                                                             |                                                                                                                    |                                                                                           |                                                                                                           | C.11.a           |                 |
| x                                                        | x                                                                                                                            | x                                                                                                                                | x                                                                                                                                                            | x                                                                         |                                                                                                             | x                                                                                                                  | x                                                                                         | x                                                                                                         |                  |                 |
|                                                          |                                                                                                                              |                                                                                                                                  |                                                                                                                                                              |                                                                           |                                                                                                             |                                                                                                                    |                                                                                           |                                                                                                           | C.11.b           |                 |
|                                                          |                                                                                                                              |                                                                                                                                  |                                                                                                                                                              | +                                                                         |                                                                                                             |                                                                                                                    |                                                                                           |                                                                                                           |                  |                 |
|                                                          |                                                                                                                              |                                                                                                                                  |                                                                                                                                                              |                                                                           |                                                                                                             |                                                                                                                    |                                                                                           |                                                                                                           | C.12             |                 |
|                                                          |                                                                                                                              |                                                                                                                                  |                                                                                                                                                              |                                                                           |                                                                                                             |                                                                                                                    |                                                                                           |                                                                                                           | C.12.a           |                 |
|                                                          |                                                                                                                              |                                                                                                                                  |                                                                                                                                                              |                                                                           |                                                                                                             |                                                                                                                    |                                                                                           | +                                                                                                         |                  |                 |
|                                                          | L                                                                                                                            |                                                                                                                                  |                                                                                                                                                              |                                                                           |                                                                                                             | I                                                                                                                  |                                                                                           |                                                                                                           | C.13             |                 |
|                                                          |                                                                                                                              |                                                                                                                                  |                                                                                                                                                              |                                                                           |                                                                                                             |                                                                                                                    |                                                                                           |                                                                                                           | C.13.a           |                 |
|                                                          |                                                                                                                              |                                                                                                                                  |                                                                                                                                                              |                                                                           |                                                                                                             |                                                                                                                    |                                                                                           |                                                                                                           |                  | x               |
|                                                          |                                                                                                                              |                                                                                                                                  |                                                                                                                                                              |                                                                           |                                                                                                             |                                                                                                                    |                                                                                           |                                                                                                           |                  |                 |

| AP4 |  |
|-----|--|
|     |  |

| Items in Appendix | C - CHARACTERISTICS TO BE PROVIDED FOR EACH GROUP OF<br>FREQUENCY ASSIGNMENTS FOR A SATELLITE ANTENNA BEAM OR<br>AN EARTH STATION OR RADIO ASTRONOMY ANTENNA                                                                                         |
|-------------------|------------------------------------------------------------------------------------------------------------------------------------------------------------------------------------------------------------------------------------------------------|
| C.13.b            | the type of radio astronomy station in the frequency band shown under C.3.b                                                                                                                                                                          |
|                   | <ul> <li>Single-dish, "S", telescope used for spectral-line or continuum observations using single-dishes<br/>or closely connected arrays</li> <li>Very long baseline interferometry (VLBI), "V", station used only for VLBI observations</li> </ul> |
| C.13.c            | the minimum elevation angle $\theta_{min}$ at which the radio astronomy station conducts single-dish or VLBI observations in the frequency band                                                                                                      |
| C.14              | Not used                                                                                                                                                                                                                                             |
| C.15              | DESCRIPTION OF THE GROUP(S) REQUIRED IN THE CASE OF NON-SIMULTANEOUS<br>EMISSIONS                                                                                                                                                                    |
| C.15.a            | if part of an exclusive operation group, the group identification code                                                                                                                                                                               |
| C.16              | DESCRIPTION OF ACTIVE AND PASSIVE SENSOR SYSTEMS                                                                                                                                                                                                     |
| C.16.a            | For active sensors:                                                                                                                                                                                                                                  |
| C.16.a.1          | the pulse length, in µs                                                                                                                                                                                                                              |
| C.16.a.2          | the pulse repetition frequency, in kHz                                                                                                                                                                                                               |
| C.16.b            | For passive sensors:                                                                                                                                                                                                                                 |
| C.16.b.1          | the sensitivity threshold, in kelvins                                                                                                                                                                                                                |

| Advance publication of a<br>geostationary-satellite network | Advance publication of a non-<br>geostationary-satellite network<br>subject to coordination under<br>Section II of Article 9 | Advance publication of a non-<br>geostationary-satellite network not<br>subject to coordination under<br>Section II of Article 9 | Notification or coordination of a<br>geostationary-satellite network<br>(including space operation functions<br>under Article 2A of<br>Appendices 30 or 30A) | Notification or coordination of a non-<br>geostationary-satellite network | Notification or coordination of an<br>earth station (including notification<br>under Appendices 30A or 30B) | Notice for a satellite network in the<br>broadcasting-satellite service under<br>Appendix 30<br>(Articles 4 and 5) | Notice for a satellite network (feeder-<br>link) under Appendix 30A<br>(Articles 4 and 5) | Notice for a satellite network in the<br>fixed-satellite service under<br>Appendix 30B (Articles 6 and 8) | Xipbendix in Summary C. 13.b | X Radio astronomy |
|-------------------------------------------------------------|------------------------------------------------------------------------------------------------------------------------------|----------------------------------------------------------------------------------------------------------------------------------|--------------------------------------------------------------------------------------------------------------------------------------------------------------|---------------------------------------------------------------------------|-------------------------------------------------------------------------------------------------------------|--------------------------------------------------------------------------------------------------------------------|-------------------------------------------------------------------------------------------|-----------------------------------------------------------------------------------------------------------|------------------------------|-------------------|
|                                                             |                                                                                                                              |                                                                                                                                  |                                                                                                                                                              |                                                                           |                                                                                                             |                                                                                                                    |                                                                                           |                                                                                                           | C.13.c                       |                   |
|                                                             |                                                                                                                              |                                                                                                                                  |                                                                                                                                                              |                                                                           |                                                                                                             |                                                                                                                    |                                                                                           |                                                                                                           | 0.13.0                       | х                 |
|                                                             |                                                                                                                              |                                                                                                                                  |                                                                                                                                                              |                                                                           |                                                                                                             |                                                                                                                    |                                                                                           |                                                                                                           | C.14                         |                   |
|                                                             |                                                                                                                              |                                                                                                                                  |                                                                                                                                                              |                                                                           |                                                                                                             |                                                                                                                    |                                                                                           |                                                                                                           | C.15                         |                   |
|                                                             |                                                                                                                              |                                                                                                                                  |                                                                                                                                                              |                                                                           |                                                                                                             | +                                                                                                                  | +                                                                                         | +                                                                                                         | C.15.a                       |                   |
|                                                             |                                                                                                                              |                                                                                                                                  |                                                                                                                                                              |                                                                           |                                                                                                             |                                                                                                                    |                                                                                           |                                                                                                           | C.16                         |                   |
|                                                             |                                                                                                                              |                                                                                                                                  |                                                                                                                                                              |                                                                           |                                                                                                             |                                                                                                                    |                                                                                           |                                                                                                           | C.16.a                       |                   |
|                                                             |                                                                                                                              | Х                                                                                                                                | X                                                                                                                                                            | Х                                                                         |                                                                                                             |                                                                                                                    |                                                                                           |                                                                                                           | C.16.a.1                     |                   |
|                                                             |                                                                                                                              | Х                                                                                                                                | X                                                                                                                                                            | Х                                                                         |                                                                                                             |                                                                                                                    |                                                                                           |                                                                                                           | C.16.a.2                     |                   |
|                                                             |                                                                                                                              |                                                                                                                                  |                                                                                                                                                              |                                                                           |                                                                                                             |                                                                                                                    |                                                                                           |                                                                                                           | C.16.b                       |                   |
|                                                             |                                                                                                                              | Х                                                                                                                                | Х                                                                                                                                                            | Х                                                                         |                                                                                                             |                                                                                                                    |                                                                                           |                                                                                                           | C.16.b.1                     |                   |

| Items in Appendix | D - OVERALL LINK CHARACTERISTICS                                                                                                                                                                                 |
|-------------------|------------------------------------------------------------------------------------------------------------------------------------------------------------------------------------------------------------------|
|                   | For non-planned services, this data may be provided by administrations that so desire but only<br>when simple frequency-changing transponders are used on the space station onboard a<br>geostationary satellite |
| D.1               | CONNECTION BETWEEN EARTH-TO-SPACE AND SPACE-TO-EARTH FREQUENCIES<br>IN THE NETWORK                                                                                                                               |
| D.1.a             | the connection between uplink and downlink frequency assignments for each intended combination<br>of receiving and transmitting beams                                                                            |
|                   | In the case of Appendix 30 or 30A, required only in Region 2                                                                                                                                                     |
|                   | In the case of Appendix 30B, required except for submission of one link only                                                                                                                                     |
| D.2               | TRANSMISSION GAINS AND ASSOCIATED EQUIVALENT SATELLITE LINK NOISE                                                                                                                                                |
|                   | TEMPERATURES                                                                                                                                                                                                     |
| D.2.a             | For each entry under D.1.a:                                                                                                                                                                                      |
| D.2.a.1           | the lowest equivalent satellite link noise temperature                                                                                                                                                           |
|                   | These values shall be indicated for the nominal value of the angle of elevation                                                                                                                                  |
| D.2.a.2           | the associated transmission gain of the lowest equivalent satellite link noise temperature                                                                                                                       |
|                   | These values shall be indicated for the nominal value of the angle of elevation                                                                                                                                  |
|                   | The transmission gain is evaluated from the output of the receiving antenna of the space station to<br>the output of the receiving antenna of the earth station                                                  |
| D.2.b.1           | the values of associated equivalent satellite link noise temperature that correspond to the highest<br>ratio of transmission gain to equivalent satellite link noise temperature                                 |
| D.2.b.2           | the values of transmission gain that correspond to the highest ratio of transmission gain to equivalent<br>satellite link noise temperature                                                                      |

| Advance publication of a<br>geostationary-satellite network | Advance publication of a non-<br>geostationary-satellite network<br>subject to coordination under<br>Section II of Article 9 | Advance publication of a non-<br>geostationary-satellite network not<br>subject to coordination under<br>Section II of Article 9 | Notification or coordination of a<br>geostationary-satellite network<br>(including space operation functions<br>under Article 2A of<br>Appendices 30 or 30A) | Notification or coordination of a non-<br>geostationary-satellite network | Notification or coordination of an<br>earth station (including notification<br>under Appendices 30A or 30B) | Notice for a satellite network in the<br>broadcasting≪atellite service under<br>Appendix 30 (Articles 4 and 5) | Notice for a satellite network (feeder-<br>link) under Appendix 30A<br>(Articles 4 and 5) | Notice for a satellite network in the<br>fixed-satellite service under<br>Appendix 30B (Articles 6 and 8) | Items in Appendix | Radio astronomy |
|-------------------------------------------------------------|------------------------------------------------------------------------------------------------------------------------------|----------------------------------------------------------------------------------------------------------------------------------|--------------------------------------------------------------------------------------------------------------------------------------------------------------|---------------------------------------------------------------------------|-------------------------------------------------------------------------------------------------------------|----------------------------------------------------------------------------------------------------------------|-------------------------------------------------------------------------------------------|-----------------------------------------------------------------------------------------------------------|-------------------|-----------------|
|                                                             |                                                                                                                              |                                                                                                                                  |                                                                                                                                                              |                                                                           |                                                                                                             |                                                                                                                |                                                                                           |                                                                                                           |                   |                 |
|                                                             |                                                                                                                              |                                                                                                                                  |                                                                                                                                                              |                                                                           |                                                                                                             |                                                                                                                |                                                                                           |                                                                                                           | D.1               |                 |
|                                                             |                                                                                                                              |                                                                                                                                  | ο                                                                                                                                                            |                                                                           |                                                                                                             | +                                                                                                              | +                                                                                         | +                                                                                                         | D.1.a             |                 |
|                                                             |                                                                                                                              |                                                                                                                                  |                                                                                                                                                              |                                                                           |                                                                                                             |                                                                                                                |                                                                                           |                                                                                                           | D.2               |                 |
|                                                             |                                                                                                                              |                                                                                                                                  |                                                                                                                                                              |                                                                           |                                                                                                             |                                                                                                                |                                                                                           |                                                                                                           | D.2.a             |                 |
|                                                             |                                                                                                                              |                                                                                                                                  | 0                                                                                                                                                            |                                                                           |                                                                                                             |                                                                                                                |                                                                                           |                                                                                                           | D.2.a.1           |                 |
|                                                             |                                                                                                                              |                                                                                                                                  | ο                                                                                                                                                            |                                                                           |                                                                                                             |                                                                                                                |                                                                                           |                                                                                                           | D.2.a.2           |                 |
|                                                             |                                                                                                                              |                                                                                                                                  | 0                                                                                                                                                            |                                                                           |                                                                                                             |                                                                                                                |                                                                                           |                                                                                                           | D.2.b.1           |                 |
|                                                             |                                                                                                                              |                                                                                                                                  | 0                                                                                                                                                            |                                                                           |                                                                                                             |                                                                                                                |                                                                                           |                                                                                                           | D.2.b.2           |                 |

## APPENDIX 5 (Rev.WRC-07)

Identification of administrations with which coordination is to be effected or agreement sought under the provisions of Article 9

#### TABLE 5-1 (WRC-07)

## Technical conditions for coordination (see Article 9)

MOD COM5/287/6 (B8/293/10) (R4/335/62)

| Reference<br>of<br>Article 9 | Case                                                                                                                                                                                                                                                                                                                                                                                                                                                                                                                                                                   | Frequency bands<br>(and Region) of<br>the service for which<br>coordination is sought                                                                                                                                                                                                                                             | Threshold/condition                                                                                                                                                                                                                                                                                                                                                                                                                                                                                                                                                                                                                             | Calculation<br>method | Remarks                                                                                                                                                                                                                                                                                                                                                                                                                                                                                                                                                          |
|------------------------------|------------------------------------------------------------------------------------------------------------------------------------------------------------------------------------------------------------------------------------------------------------------------------------------------------------------------------------------------------------------------------------------------------------------------------------------------------------------------------------------------------------------------------------------------------------------------|-----------------------------------------------------------------------------------------------------------------------------------------------------------------------------------------------------------------------------------------------------------------------------------------------------------------------------------|-------------------------------------------------------------------------------------------------------------------------------------------------------------------------------------------------------------------------------------------------------------------------------------------------------------------------------------------------------------------------------------------------------------------------------------------------------------------------------------------------------------------------------------------------------------------------------------------------------------------------------------------------|-----------------------|------------------------------------------------------------------------------------------------------------------------------------------------------------------------------------------------------------------------------------------------------------------------------------------------------------------------------------------------------------------------------------------------------------------------------------------------------------------------------------------------------------------------------------------------------------------|
| No. <b>9.7</b><br>GSO/GSO    | A station in a satellite network<br>using the geostationary-<br>satellite orbit (GSO), in any<br>space radiocommunication<br>service, in a frequency band<br>and in a Region where this<br>service is not subject to a Plan,<br>in respect of any other satellite<br>network using that orbit, in<br>any space radio-<br>communication service in a<br>frequency band and in a<br>Region where this service is<br>not subject to a Plan, with the<br>exception of the coordination<br>between earth stations<br>operating in the opposite<br>direction of transmission | <ol> <li>3 400-4 200 MHz<br/>5 725-5 850 MHz<br/>(Region 1) and<br/>5 850-6 725 MHz<br/>7 025-7 075 MHz</li> <li>10.95-11.2 GHz<br/>11.45-11.7 GHz<br/>11.7-12.2 GHz<br/>(Region 2)<br/>12.2-12.5 GHz<br/>(Region 3)<br/>12.5-12.75 GHz<br/>(Regions 1 and 3)<br/>12.7-12.75 GHz<br/>(Region 2) and<br/>13.75-14.5 GHz</li> </ol> | <ul> <li>i) Bandwidth overlap, and</li> <li>ii) any network in the fixed-satellite service (FSS) and any associated space operation functions (see No. 1.23) with a space station within an orbital arc of ±10° of the nominal orbital position of a proposed network in the FSS</li> <li>i) Bandwidth overlap, and</li> <li>ii) any network in the FSS or broadcasting-satellite service (BSS), not subject to a Plan, and any associated space operation functions (see No. 1.23) with a space station within an orbital arc of ±9° of the nominal orbital position of a proposed network in the FSS or BSS, not subject to a Plan</li> </ul> |                       | With respect to the space services listed in the threshold/condition column in the bands in 1), 2), 3), 4), 5), 6), 7) and 8), an administration may request, pursuant to No. <b>9.41</b> , to be included in requests for coordination, indicating the networks for which the value of $\Delta T/T$ calculated by the method in § 2.2.1.2 and 3.2 of Appendix <b>8</b> exceeds 6%. When the Bureau, on request by an affected administration pursuant to No. <b>9.42</b> , the calculation method given in § 2.2.1.2 and 3.2 of Appendix <b>8</b> shall be used |

| Reference<br>of<br>Article 9                  | Case | Frequency bands<br>(and Region) of<br>the service for which<br>coordination is sought     | Threshold/condition                                                                                                                                                                                                                                                                  | Calculation<br>method | Remarks |
|-----------------------------------------------|------|-------------------------------------------------------------------------------------------|--------------------------------------------------------------------------------------------------------------------------------------------------------------------------------------------------------------------------------------------------------------------------------------|-----------------------|---------|
| No. <b>9.7</b><br>GSO/GSO<br>( <i>cont.</i> ) |      | 3) 17.7-20.2 GHz,<br>(Regions 2 and 3),<br>17.3-20.2 GHz<br>(Region 1) and<br>27.5-30 GHz | <ul> <li>i) Bandwidth overlap, and</li> <li>ii) any network in the FSS and any<br/>associated space operation functions (see<br/>No. 1.23) with a space station within an<br/>orbital arc of ±8° of the nominal orbital<br/>position of a proposed network in the<br/>FSS</li> </ul> |                       |         |
|                                               |      | 4) 17.3-17.7 GHz<br>(Regions 1 and 2)                                                     | <ul> <li>i) Bandwidth overlap, and</li> <li>ii) a) any network in the FSS and any associated space operation functions (see No. 1.23) with a space station within an orbital arc of ±8° of the nominal orbital position of a proposed network in the BSS,</li> </ul>                 |                       |         |
|                                               |      |                                                                                           | or<br>b) any network in the BSS and any<br>associated space operation functions<br>(see No. 1.23) with a space station<br>within an orbital arc of ±8° of the<br>nominal orbital position of a<br>proposed network in the FSS                                                        |                       |         |

| TABLE | 5-1 | (continued) | (WRC-07) |
|-------|-----|-------------|----------|
|-------|-----|-------------|----------|

| Reference<br>of<br>Article 9  | Case | Frequency bands<br>(and Region) of<br>the service for which<br>coordination is sought | Threshold/condition                                                                                                                                                                                                                                                                                                                                                                                                                                                                                                                                                         | Calculation<br>method | Remarks |
|-------------------------------|------|---------------------------------------------------------------------------------------|-----------------------------------------------------------------------------------------------------------------------------------------------------------------------------------------------------------------------------------------------------------------------------------------------------------------------------------------------------------------------------------------------------------------------------------------------------------------------------------------------------------------------------------------------------------------------------|-----------------------|---------|
| No. 9.7<br>GSO/GSO<br>(cont.) |      | <ul> <li>5) 17.7-17.8 GHz</li> <li>6) 18.0-18.3 GHz (Region 2)</li> </ul>             | <ul> <li>i) Bandwidth overlap, and</li> <li>ii) a) any network in the FSS and any associated space operation functions (see No. 1.23) with a space station within an orbital arc of ±8° of the nominal orbital position of a proposed network in the BSS, or</li> <li>b) any network in the BSS and any associated space operation functions (see No. 1.23) with a space station within an orbital arc of ±8° of the nominal orbital position of a proposed network in the FSS</li> <li>NOTE – No. 5.517 applies in Region 2.</li> <li>i) Bandwidth overlap, and</li> </ul> |                       |         |
|                               |      | 18.1-18.4 GHz (Regions 1<br>and 3)                                                    | <ul> <li>ii) any network in the FSS or<br/>meteorological-satellite service and any<br/>associated space operation functions (see<br/>No. 1.23) with a space station within an<br/>orbital arc of ±8° of the nominal orbital<br/>position of a proposed network in the FSS<br/>or the meteorological-satellite service</li> </ul>                                                                                                                                                                                                                                           |                       |         |

| Reference<br>of<br>Article 9                  | Case | Frequency bands<br>(and Region) of<br>the service for which<br>coordination is sought | Threshold/condition                                                                                                                                                                                                                                                                                                                                                                                                                                                                                                  | Calculation<br>method | Remarks |
|-----------------------------------------------|------|---------------------------------------------------------------------------------------|----------------------------------------------------------------------------------------------------------------------------------------------------------------------------------------------------------------------------------------------------------------------------------------------------------------------------------------------------------------------------------------------------------------------------------------------------------------------------------------------------------------------|-----------------------|---------|
| No. <b>9.7</b><br>GSO/GSO<br>( <i>cont.</i> ) |      |                                                                                       | <ul> <li>i) Bandwidth overlap, and</li> <li>ii) any network in the FSS and any associated space operation functions (see No. 1.23) with a space station within an orbital arc of ±8° of the nominal orbital position of a proposed network in the FSS (see also Resolution 901 (Rev.WRC-07))</li> <li>i) Bandwidth overlap, and</li> <li>ii) any network in the FSS or BSS, not subject to a Plan, and any associated space operation functions (see No. 1.23) with a space station within an orbital arc</li> </ul> |                       |         |
|                                               |      |                                                                                       | of $\pm 16^{\circ}$ of the nominal orbital position<br>of a proposed network in the FSS or<br>BSS, not subject to a Plan, except in the<br>case of a network in the FSS with<br>respect to a network in the FSS (see also<br>Resolution <b>901 (Rev.WRC-07</b> ))                                                                                                                                                                                                                                                    |                       |         |

TABLE 5-1 (continued) (WRC-07)

| GSO/GSO than those in 1), 2), 3),<br>4), 5), 6), 7) and 8),                                                                                     | <ul> <li>i) Bandwidth overlap, and</li> <li>ii) Value of Δ<i>T</i>/<i>T</i> exceeds 6%</li> </ul> | Appendix <b>8</b> | In application of Article 2A<br>of Appendix <b>30</b> for the space<br>operation functions using the<br>guardbands defined in § 3.9                                                                                                                                                                                                                                                               |
|-------------------------------------------------------------------------------------------------------------------------------------------------|---------------------------------------------------------------------------------------------------|-------------------|---------------------------------------------------------------------------------------------------------------------------------------------------------------------------------------------------------------------------------------------------------------------------------------------------------------------------------------------------------------------------------------------------|
| threshold/condition<br>column, or in the case of<br>coordination of space<br>stations operating in the<br>opposite direction of<br>transmission |                                                                                                   |                   | of Annex 5 of Appendix <b>30</b> ,<br>the threshold/condition<br>specified for the FSS in the<br>bands in 2) applies.<br>In application of Article 2A<br>of Appendix <b>30A</b> for the<br>space operation functions<br>using the guardbands defined<br>in § 3.1 and 4.1 of Annex 3 of<br>Appendix <b>30A</b> , the<br>threshold/condition specified<br>for the FSS in the bands in 7)<br>applies |

#### TABLE 5-1 (continued) (WRC-07)

| Reference<br>of<br>Article 9                | Case                                                                                                                                                                                                                                                                                                                                                     | Frequency bands<br>(and Region) of<br>the service for which<br>coordination is sought                                                                                                        | Threshold/condition                                                                                                                                                                                                                                                                                                                                                                                                                                                                         | Calculation<br>method                                                                                                                              | Remarks |
|---------------------------------------------|----------------------------------------------------------------------------------------------------------------------------------------------------------------------------------------------------------------------------------------------------------------------------------------------------------------------------------------------------------|----------------------------------------------------------------------------------------------------------------------------------------------------------------------------------------------|---------------------------------------------------------------------------------------------------------------------------------------------------------------------------------------------------------------------------------------------------------------------------------------------------------------------------------------------------------------------------------------------------------------------------------------------------------------------------------------------|----------------------------------------------------------------------------------------------------------------------------------------------------|---------|
| No. 9.11<br>GSO,<br>non-GSO/<br>terrestrial | A space station in the BSS in<br>any band shared on an equal<br>primary basis with terrestrial<br>services and where the BSS is<br>not subject to a Plan, in<br>respect of terrestrial services                                                                                                                                                          | 620-790 MHz<br>1 452-1 492 MHz<br>2 310-2 360 MHz<br>2 535-2 655 MHz<br>(Nos. <b>5.417A</b> and <b>5.418</b> )<br>12.5-12.75 GHz (Region 2)<br>21.4-22 GHz (Regions 1<br>and 3)<br>74-76 GHz | Bandwidths overlap: The detailed<br>conditions for the application of No. <b>9.11</b> in<br>the bands 2 630-2 655 MHz and 2 605-<br>2 630 MHz are provided in Resolution <b>539</b><br>( <b>Rev.WRC-03</b> ) for non-GSO BSS (sound)<br>systems pursuant to Nos. <b>5.417A</b> and <b>5.418</b> ,<br>and in Nos. <b>5.417A</b> and <b>5.418</b> for GSO BSS<br>(sound) networks pursuant to those<br>provisions. Resolution <b>549</b> ( <b>WRC-07</b> )<br>applies in the band 620-790 MHz | Check by using the<br>assigned frequencies<br>and bandwidths                                                                                       |         |
| No. 9.13<br>GSO/<br>non-GSO                 | COM5/230/7 (B4/234/6)<br>A station in a GSO satellite<br>network in the frequency<br>bands for which a footnote<br>refers to No. <b>9.11A</b> or<br>No. <b>9.13</b> , in respect of any<br>other non-GSO satellite<br>network, with the exception<br>of coordination between earth<br>stations operating in the<br>opposite direction of<br>transmission | (R3/292/98)<br>Frequency bands for which a<br>footnote refers to No. 9.11A<br>or No. 9.13                                                                                                    | <ol> <li>Bandwidths overlap</li> <li>For the band 1 668-1 668.4 MHz with<br/>respect to MSS network coordination<br/>with SRS (passive) networks, in addition<br/>to bandwidth overlap, the e.i.r.p. spectral<br/>density of mobile earth stations in a<br/>GSO network of the mobile-satellite<br/>service operating in this band exceeds<br/>-2.5 dB(W/4 kHz) or the power spectral<br/>density delivered to the mobile earth<br/>station antenna exceeds<br/>-10 dB(W/4 kHz)</li> </ol>  | <ol> <li>Check by using<br/>the assigned<br/>frequencies and<br/>bandwidths</li> <li>Check by using<br/>MSS network<br/>Appendix 4 data</li> </ol> |         |

## **MOD** COM4/392/17*bis* (B19/413/23)

| Reference<br>of<br>Article 9                                           | Case                                                                                                                                                                                                                                                                                                          | Frequency bands<br>(and Region) of<br>the service for which<br>coordination is sought                                                  | Threshold/condition                                                                                                                                                                                                                                                                                                                                                                                                                                                                                                                                                                | Calculation<br>method                                           | Remarks                                     |
|------------------------------------------------------------------------|---------------------------------------------------------------------------------------------------------------------------------------------------------------------------------------------------------------------------------------------------------------------------------------------------------------|----------------------------------------------------------------------------------------------------------------------------------------|------------------------------------------------------------------------------------------------------------------------------------------------------------------------------------------------------------------------------------------------------------------------------------------------------------------------------------------------------------------------------------------------------------------------------------------------------------------------------------------------------------------------------------------------------------------------------------|-----------------------------------------------------------------|---------------------------------------------|
| No. <b>9.14</b><br>Non-GSO/<br>terrestrial,<br>GSO/<br>terrestrial     | A space station in a satellite<br>network in the frequency<br>bands for which a footnote<br>refers to No. <b>9.11A</b> or to<br>No. <b>9.14</b> , in respect of stations<br>of terrestrial services where<br>threshold(s) is (are) exceeded                                                                   | <ol> <li>Frequency bands for which<br/>a footnote refers to<br/>No. 9.11A; or</li> <li>11.7-12.2 GHz (Region 2<br/>GSO FSS)</li> </ol> | <ol> <li>See § 1 of Annex 1 to this Appendix; In the bands specified in No. 5.414A, the detailed conditions for the application of No. 9.14 are provided in No. 5.414A for MSS networks or</li> <li>In the band 11.7-12.2 GHz (Region 2 GSO FSS):         <ul> <li>-124 dB(W/(m<sup>2</sup> · MHz)) for 0° ≤ θ ≤ 5°</li> <li>-124 + 0.5 (θ − 5) dB(W/(m<sup>2</sup> · MHz)) for 5° &lt; θ ≤ 25°</li> <li>-114 dB(W/(m<sup>2</sup> · MHz)) for θ &gt; 25°</li> <li>where θ is the angle of arrival of the incident wave above the horizontal plane (degrees)</li> </ul> </li> </ol> | 1) See § 1 of<br>Annex 1 to<br>this<br>Appendix                 |                                             |
| MOD                                                                    | COM4/392/17 (B19/413/22)                                                                                                                                                                                                                                                                                      |                                                                                                                                        |                                                                                                                                                                                                                                                                                                                                                                                                                                                                                                                                                                                    |                                                                 |                                             |
| No. <b>9.19</b><br>Terrestrial,<br>GSO,<br>non-GSO/<br>GSO,<br>non-GSO | Any transmitting station of a<br>terrestrial service or a<br>transmitting earth station in<br>the FSS (Earth-to-space) in a<br>frequency band shared on an<br>equal primary basis with the<br>BSS, with respect to typical<br>earth stations included in the<br>service area of a space station<br>in the BSS | Bands listed in No. <b>9.11</b> , the<br>band 2 520-2 670 MHz and the<br>band 11.7-12.7 GHz                                            | <ul> <li>i) Necessary bandwidths overlap; and</li> <li>ii) the power flux-density (pfd) of the<br/>interfering station at the edge of the BSS<br/>service area exceeds the permissible level</li> </ul>                                                                                                                                                                                                                                                                                                                                                                            | Check by using<br>the assigned<br>frequencies and<br>bandwidths | See also Article 6 of<br>Appendix <b>30</b> |

TABLE 5-1 (continued) (WRC-07)

## ANNEX 1

1 Coordination thresholds for sharing between MSS (space-to-Earth) and terrestrial services in the same frequency bands and between non-GSO MSS feeder links (space-to-Earth) and terrestrial services in the same frequency bands

| Frequency<br>band<br>(MHz) | Terrestrial<br>service<br>to be protected |                                                      | Coordir                 | nation threshold valu                                 | ies                     |                                 |
|----------------------------|-------------------------------------------|------------------------------------------------------|-------------------------|-------------------------------------------------------|-------------------------|---------------------------------|
|                            |                                           | GSO space sta                                        | tions                   | Non-GSO                                               | space sta               | tions                           |
|                            |                                           | pfd<br>(per space sta<br>calculation fac<br>(NOTE 2) | ctors                   | pfd<br>(per space stat<br>calculation fac<br>(NOTE 2) | ctors                   | % FDP<br>(in 1 MHz)<br>(NOTE 1) |
|                            |                                           | Р                                                    | <i>r</i> dB/<br>degrees | Р                                                     | <i>r</i> dB/<br>degrees |                                 |
|                            | •                                         |                                                      | •                       |                                                       | •                       |                                 |
| <b>SUP</b><br>2 500-2 520  |                                           |                                                      |                         |                                                       |                         |                                 |
| <b>SUP</b><br>2 520-2 535  |                                           |                                                      |                         |                                                       |                         |                                 |
|                            |                                           |                                                      |                         |                                                       |                         |                                 |

TABLE 5-2 (continued) (WRC-07)

## APPENDIX 7 (Rev.WRC-07)

AP7

# Methods for the determination of the coordination area around an earth station in frequency bands between 100 MHz and 105 GHz

## ANNEX 7

System parameters and predetermined coordination distances for determination of the coordination area around an earth station

#### TABLE 7b (WRC-07)

#### Parameters required for the determination of coordination distance for a transmitting earth station

| radiocom                             | itting space<br>amunication<br>lesignation | Fixed-<br>satellite,<br>mobile-<br>satellite | Fixed-<br>satellite                  | Fixed-<br>satellite        | Fixed-<br>satellite | Fix<br>sate       |        | Space oj<br>space r |         | Fixed-s<br>mobile-<br>meteoro<br>sate | satellite,<br>ological- | Fix.<br>sate    |               | Fix<br>sate     |        | Fixed-<br>satellite                             | Fixed-<br>satellite <sup>3</sup> | Fixed-<br>satellite | Fixed-<br>satellite <sup>3</sup> |
|--------------------------------------|--------------------------------------------|----------------------------------------------|--------------------------------------|----------------------------|---------------------|-------------------|--------|---------------------|---------|---------------------------------------|-------------------------|-----------------|---------------|-----------------|--------|-------------------------------------------------|----------------------------------|---------------------|----------------------------------|
| Frequency bar                        | nds (GHz)                                  | 2.655-<br>2.690                              | 5.091-5.150                          | 5.091-5.150                | 5.725-5.850         | 5.725             | -7.075 | 7.100-7             | 7.235 5 | 7.900                                 | -8.400                  | 10.7-           | 11.7          | 12.5            | -14.8  | 13.75-14.3                                      | 15.43-15.65                      | 17.7-18.4           | 19.3-19.7                        |
| Receiving terr<br>service design     |                                            | Fixed,<br>mobile                             | Aeronautical<br>radio-<br>navigation | Aeronautical<br>mobile (R) | Radio-<br>location  | Fixed,            | mobile | Fixed,              | mobile  | Fixed,                                | mobile                  | Fixed,          | Fixed, mobile |                 | mobile | Radiolocation<br>radionavigation<br>(land only) | Aeronautical radionavigation     | Fixed, mobile       | Fixed, mobile                    |
| Method to be                         | used                                       | § 2.1                                        |                                      |                            | § 2.1               | ş                 | 2.1    | § 2.1,              | § 2.2   | ş                                     | 2.1                     | § 2             | .1            | § 2.1, § 2.2    |        | § 2.1                                           |                                  | § 2.1, § 2.2        | § 2.2                            |
| Modulation at station                | terrestrial                                | A                                            |                                      |                            |                     | A                 | N      | А                   | N       | А                                     | N                       | A               | N             | Α               | N      | -                                               |                                  | N                   | N                                |
| Terrestrial                          | p0 (%)                                     | 0.01                                         |                                      |                            |                     | 0.01              | 0.005  | 0.01                | 0.005   | 0.01                                  | 0.005                   | 0.01            | 0.005         | 0.01            | 0.005  | 0.01                                            |                                  | 0.005               | 0.005                            |
| station                              | n                                          | 2                                            |                                      |                            |                     | 2                 | 2      | 2                   | 2       | 2                                     | 2                       | 2               | 2             | 2               | 2      | 1                                               |                                  | 2                   | 2                                |
| parameters                           | p (%)                                      | 0.005                                        |                                      |                            |                     | 0.005             | 0.0025 | 0.005               | 0.0025  | 0.005                                 | 0.0025                  | 0.005           | 0.0025        | 0.005           | 0.0025 | 0.01                                            |                                  | 0.0025              | 0.0025                           |
| and criteria                         | NL (dB)                                    | 0                                            |                                      |                            |                     | 0                 | 0      | 0                   | 0       | 0                                     | 0                       | 0               | 0             | 0               | 0      | 0                                               |                                  | 0                   | 0                                |
|                                      | $M_{S}$ (dB)                               | 26 2                                         |                                      |                            |                     | 33                | 37     | 33                  | 37      | 33                                    | 37                      | 33              | 40            | 33              | 40     | 1                                               |                                  | 25                  | 25                               |
|                                      | W(dB)                                      | 0                                            |                                      |                            |                     | 0                 | 0      | 0                   | 0       | 0                                     | 0                       | 0               | 0             | 0               | 0      | 0                                               |                                  | 0                   | 0                                |
| Terrestrial                          | $G_{\chi}$ (dBi) 4                         | 49 2                                         | 6                                    | 6                          |                     | 46                | 46     | 46                  | 46      | 46                                    | 46                      | 50              | 50            | 52              | 52     | 36                                              |                                  | 48                  | 48                               |
| station<br>parameters                | $T_e$ (K)                                  | 500 2                                        |                                      |                            |                     | 750               | 750    | 750                 | 750     | 750                                   | 750                     | 1 500           | 1 100         | 1 500           | 1 100  | 2 636                                           |                                  | 1 100               | 1 100                            |
| Reference<br>bandwidth               | B (Hz)                                     | $4 \times 10^3$                              | $150 \times 10^3$                    | 106                        |                     | 4×10 <sup>3</sup> | 106    | 4×10 <sup>3</sup>   | 106     | 4×10 <sup>3</sup>                     | 106                     | $4 \times 10^3$ | 106           | $4 \times 10^3$ | 106    | 107                                             |                                  | 106                 | 106                              |
| Permissible<br>interference<br>power | $P_r(p)$ (dBW)<br>in B                     | -140                                         | -160                                 | -143                       |                     | -131              | -103   | -131                | -103    | -131                                  | -103                    | -128            | -98           | -128            | -98    | -131                                            |                                  | -113                | -113                             |

<sup>1</sup> A: analogue modulation; N: digital modulation.

<sup>2</sup> The parameters for the terrestrial station associated with transhorizon systems have been used. Line-of-sight radio-relay parameters associated with the frequency band 5 725-7 075 MHz may also be used to determine a supplementary contour with the exception that G<sub>x</sub> = 37 dBi.

<sup>3</sup> Feeder links of non-geostationary-satellite systems in the mobile-satellite service.

4 Feeder losses are not included.

<sup>5</sup> Actual frequency bands are 7 100-7 155 MHz and 7 190-7 235 MHz for space operation service and 7 145-7 235 MHz for the space research service.

#### TABLE 8d (WRC-07)

#### Parameters required for the determination of coordination distance for a receiving earth station

| radiocom                             | ing space<br>municatio<br>lesignatior |                 | Meteoro-<br>logical-<br>satellite | Fixed-<br>satellite | Fixed-<br>satellite <sup>3</sup> | Broad-<br>casting-<br>satellite | Earth<br>exploration-<br>satellite 4 | Earth<br>exploration-<br>satellite 5 | Space research<br>(deep space) | Space         | research      | Fixed-<br>satellite <sup>6</sup> | Fixed-<br>satellite <sup>5</sup> | Mobile-<br>satellite | Broadcasting-<br>satellite,<br>fixed-satellite | Mobile-<br>satellite | Radio-<br>navigation | Broadcasting-<br>satellite     |
|--------------------------------------|---------------------------------------|-----------------|-----------------------------------|---------------------|----------------------------------|---------------------------------|--------------------------------------|--------------------------------------|--------------------------------|---------------|---------------|----------------------------------|----------------------------------|----------------------|------------------------------------------------|----------------------|----------------------|--------------------------------|
|                                      |                                       |                 |                                   |                     |                                  |                                 |                                      |                                      |                                | Unman-<br>ned | Manned        |                                  |                                  |                      |                                                |                      |                      |                                |
| Frequency ban                        | nds (GHz)                             |                 | 18.0-18.4                         | 18.8-19.3           | 19.3-19.7                        | 21.4-22.0                       | 25.5-27.0                            | 25.5-27.0                            | 31.8-32.3                      | 37.0          | 37.0-38.0 3   |                                  | 37.5-40.5                        | 39.5-40.5            | 40.5-42.5                                      | 43.5-47.0            | 43.5-47.0            | 84-86                          |
| Transmitting to<br>service design:   |                                       |                 | Fixed,<br>mobile                  | Fixed,<br>mobile    | Fixed,<br>mobile                 | Fixed,<br>mobile                | Fixed, mobile                        | Fixed, mobile                        | Fixed,<br>radio-<br>navigation | Fixed,        | Fixed, mobile |                                  | Fixed, mobile                    | Fixed,<br>mobile     | Broadcasting,<br>fixed                         | Mobile               | Mobile               | Fixed, mobile,<br>broadcasting |
| Method to be u                       | used                                  |                 | § 2.1                             | § 2.1, § 2.2        | § 2.2                            | § 1.4.5                         | § 2.2                                | § 2.1                                | § 2.1, § 2.2                   | § 2.1         | § 2.1, § 2.2  |                                  | § 2.1                            | § 1.4.6              | § 1.4.5, § 2.1                                 | § 1.4.6              | -                    | § 1.4.5                        |
| Modulation at                        | earth statio                          | on <sup>1</sup> | N                                 | N                   | N                                |                                 | N                                    | N                                    | N                              | 1             | N             |                                  | N                                | Ν                    | -                                              | N                    |                      |                                |
| Earth station                        | $p_0(\%)$                             |                 | 0.05                              | 0.003               | 0.01                             |                                 | 0.25                                 | 0.25                                 | 0.001                          | 0.1           | 0.1 0.001     |                                  | 0.003                            |                      |                                                |                      |                      |                                |
| interference                         | rference n                            |                 | 2                                 | 2                   | 1                                |                                 | 2                                    | 2                                    | 1                              | 1             | 1             |                                  | 2                                |                      |                                                |                      |                      |                                |
| and criteria                         | and criteria p (%)                    |                 | 0.025                             | 0.0015              | 0.01                             |                                 | 0.125                                | 0.125                                | 0.001                          | 0.1           | 0.001         | 1                                | 0.0015                           |                      |                                                |                      |                      |                                |
|                                      | $N_L(dB)$                             |                 | 0                                 | 0                   | 0                                |                                 | 0                                    | 0                                    | 0                              | 0             |               | 1                                | 1                                |                      |                                                |                      |                      |                                |
|                                      | $M_{S}(\mathrm{dB})$                  |                 | 18.8                              | 5                   | 5                                |                                 | 11.4                                 | 14                                   | 1                              |               | 1             | 6.8                              | 6                                |                      |                                                |                      |                      |                                |
|                                      | W(dB)                                 |                 | 0                                 | 0                   | 0                                |                                 | 0                                    | 0                                    | 0                              |               | 0             | 0                                | 0                                |                      |                                                |                      |                      |                                |
| Terrestrial                          | E (dBW)                               | Α               |                                   | -                   | -                                |                                 | -                                    | -                                    | -                              |               | _             | -                                | -                                | -                    | -                                              |                      |                      |                                |
| station<br>parameters                | in B <sup>2</sup>                     | Ν               | 40                                | 40                  | 40                               | 40                              | 42                                   | 42                                   | -28                            | -             | -28           |                                  | 35                               | 35                   | 44                                             | 40                   | 40                   |                                |
| -                                    | $P_t$ (dBW                            | ) A             |                                   | -                   | -                                |                                 | -                                    | -                                    | -                              |               | -             |                                  | -                                | _                    | -                                              |                      |                      |                                |
|                                      | in B                                  | Ν               | -7                                | -7                  | -7                               | -7                              | -3                                   | -3                                   | -81                            | -             | 73            | -10                              | -10                              | -10                  | -1                                             | -7                   | -7                   |                                |
|                                      | $G_{\chi}$ (dBi)                      |                 | 47                                | 47                  | 47                               | 47                              | 45                                   | 45                                   | 53                             | 4             | 15            | 45                               | 45                               | 45                   | 45                                             | 47                   | 47                   |                                |
| Reference<br>bandwidth 6             | B (Hz)                                |                 | 107                               | 106                 | 106                              |                                 | 107                                  | 107                                  | 1                              | 1             |               | 106                              | 106                              | 106                  | 106                                            |                      |                      |                                |
| Permissible<br>interference<br>power | $P_r(p)$ (d<br>in B                   | BW)             | -115                              | -140                | -137                             |                                 | -120                                 | -116                                 | -216                           | -2            | 217           | -140                             |                                  |                      |                                                |                      |                      |                                |

A: analogue modulation; N: digital modulation.

 $\frac{1}{2}$  E is defined as the equivalent isotropically radiated power of the interfering terrestrial station in the reference bandwidth.

<sup>3</sup> Non-geostationary mobile-satellite service feeder links.

4 Non-geostationary-satellite systems.

Geostationary-satellite systems.
 Non geostationary fixed satellite

Non-geostationary fixed-satellite service systems.

## MOD COM5/216/9 (B3/224/22) (R2/266/14)

### TABLE 10 (WRC-07)

#### Predetermined coordination distances

| Frequency sharing situation                                                                               |                             | Coordination distance (in sharing                                     |
|-----------------------------------------------------------------------------------------------------------|-----------------------------|-----------------------------------------------------------------------|
| Type of earth station                                                                                     | Type of terrestrial station | situations involving services<br>allocated with equal rights)<br>(km) |
|                                                                                                           |                             |                                                                       |
| Ground-based in the bands in which<br>the frequency sharing situation is not<br>covered in the rows above | Mobile (aircraft)           | 500                                                                   |

MOD COM6/229/7

## APPENDIX 10 (Rev.WRC-07)

## **Report of harmful interference**

(See Article 15, Section VI)

Particulars concerning the station causing the interference:

| <br>h                                                                         | Location/position/area/bearing (QTE <sup>2A</sup> ) | (WRC-07) |  |  |  |
|-------------------------------------------------------------------------------|-----------------------------------------------------|----------|--|--|--|
|                                                                               |                                                     |          |  |  |  |
| Particulars furnished by the receiving station experiencing the interference: |                                                     |          |  |  |  |

t Bearings (QTE<sup>2A</sup>) or other particulars (WRC-07)

 $<sup>^{2\</sup>mathrm{A}}$  See the most recent version of Recommendation ITU-R M.1172. (WRC-07)

SUP COM4/211/8 (B3/224/23)

# APPENDIX 13 (Rev.WRC-03)

# Distress and safety communications (non-GMDSS)

(See Article 30)

# APPENDIX 14 (Rev.WRC-07)

# Phonetic alphabet and figure code

(See Articles 30 and 57) (WRC-07)

# APPENDIX 15 (Rev.WRC-07)

# Frequencies for distress and safety communications for the Global Maritime Distress and Safety System (GMDSS)

# (See Article 31)

The frequencies for distress and safety communications for the GMDSS are given in Tables 15-1 and 15-2 for frequencies below and above 30 MHz, respectively.

#### TABLE 15-1 (WRC-07)

#### Frequencies below 30 MHz

| Frequency<br>(kHz) | Description<br>of usage | Notes                                                                                                                                                                                                                                                                                                                                                                     |
|--------------------|-------------------------|---------------------------------------------------------------------------------------------------------------------------------------------------------------------------------------------------------------------------------------------------------------------------------------------------------------------------------------------------------------------------|
| 490                | MSI                     | The frequency 490 kHz is used exclusively for maritime safety information (MSI). (WRC-03)                                                                                                                                                                                                                                                                                 |
| 518                | MSI                     | The frequency 518 kHz is used exclusively by the international NAVTEX system.                                                                                                                                                                                                                                                                                             |
| *2174.5            | NBDP-COM                |                                                                                                                                                                                                                                                                                                                                                                           |
| *2182              | RTP-COM                 | The frequency 2182 kHz uses class of emission J3E. See also No. 52.190.                                                                                                                                                                                                                                                                                                   |
| *2187.5            | DSC                     |                                                                                                                                                                                                                                                                                                                                                                           |
| 3 023              | AERO-SAR                | The aeronautical carrier (reference) frequencies 3 023 kHz and 5 680 kHz may be used for intercommunication between mobile stations engaged in coordinated search and rescue operations, and for communication between these stations and participating land stations, in accordance with the provisions of Appendix <b>27</b> (see Nos. <b>5.111</b> and <b>5.115</b> ). |
| *4125              | RTP-COM                 | See also No. <b>52.221</b> . The carrier frequency 4 125 kHz may be used by aircraft stations to communicate with stations of the maritime mobile service for distress and safety purposes, including search and rescue (see No. <b>30.11</b> ).                                                                                                                          |
| *4177.5            | NBDP-COM                |                                                                                                                                                                                                                                                                                                                                                                           |
| *4207.5            | DSC                     |                                                                                                                                                                                                                                                                                                                                                                           |
| 4 209.5            | MSI                     | The frequency 4209.5 kHz is exclusively used for NAVTEX-type transmissions (see Resolution <b>339</b> ( <b>Rev.WRC-07</b> )).                                                                                                                                                                                                                                             |
| 4210               | MSI-HF                  |                                                                                                                                                                                                                                                                                                                                                                           |
| 5 680              | AERO-SAR                | See note under 3 023 kHz above.                                                                                                                                                                                                                                                                                                                                           |
| *6215              | RTP-COM                 | See also No. 52.221.                                                                                                                                                                                                                                                                                                                                                      |
| *6268              | NBDP-COM                |                                                                                                                                                                                                                                                                                                                                                                           |
| *6312              | DSC                     |                                                                                                                                                                                                                                                                                                                                                                           |

| Frequency<br>(kHz) | Description<br>of usage | Notes |
|--------------------|-------------------------|-------|
| 6314               | MSI-HF                  |       |
| *8291              | RTP-COM                 |       |
| *8376.5            | NBDP-COM                |       |
| *8414.5            | DSC                     |       |
| 8416.5             | MSI-HF                  |       |
| *12290             | RTP-COM                 |       |
| *12 520            | NBDP-COM                |       |
| *12577             | DSC                     |       |
| 12 579             | MSI-HF                  |       |
| *16420             | RTP-COM                 |       |
| *16695             | NBDP-COM                |       |
| *16804.5           | DSC                     |       |
| 16806.5            | MSI-HF                  |       |
| 19680.5            | MSI-HF                  |       |
| 22 376             | MSI-HF                  |       |
| 26100.5            | MSI-HF                  |       |

| TABLE 15-1 | (end) | (WRC-07) |
|------------|-------|----------|
|------------|-------|----------|

#### Legend:

**AERO-SAR** These aeronautical carrier (reference) frequencies may be used for distress and safety purposes by mobile stations engaged in coordinated search and rescue operations.

**DSC** These frequencies are used exclusively for distress and safety calls using digital selective calling in accordance with No. **32.5** (see Nos. **33.8** and **33.32**). (WRC-07)

**MSI** In the maritime mobile service, these frequencies are used exclusively for the transmission of maritime safety information (MSI) (including meteorological and navigational warnings and urgent information) by coast stations to ships, by means of narrow-band direct-printing telegraphy.

**MSI-HF** In the maritime mobile service, these frequencies are used exclusively for the transmission of high seas MSI by coast stations to ships, by means of narrow-band direct-printing telegraphy.

**NBDP-COM** These frequencies are used exclusively for distress and safety communications (traffic) using narrowband direct-printing telegraphy.

RTP-COM These carrier frequencies are used for distress and safety communications (traffic) by radiotelephony.

\* Except as provided in these Regulations, any emission capable of causing harmful interference to distress, alarm, urgency or safety communications on the frequencies denoted by an asterisk (\*) is prohibited. Any emission causing harmful interference to distress and safety communications on any of the discrete frequencies identified in this Appendix is prohibited. (WRC-07)

# AP15

# TABLE 15-2 (WRC-07)

## Frequencies above 30 MHz (VHF/UHF)

| Frequency<br>(MHz) | Description<br>of usage  | Notes                                                                                                                                                                                                                                                                                                                                                                                                                                                                                                                                                        |
|--------------------|--------------------------|--------------------------------------------------------------------------------------------------------------------------------------------------------------------------------------------------------------------------------------------------------------------------------------------------------------------------------------------------------------------------------------------------------------------------------------------------------------------------------------------------------------------------------------------------------------|
| *121.5             | AERO-SAR                 | The aeronautical emergency frequency 121.5 MHz is used for the purposes of distress and urgency for radiotelephony by stations of the aeronautical mobile service using frequencies in the band between 117.975 MHz and 137 MHz. This frequency may also be used for these purposes by survival craft stations. Emergency position-indicating radio beacons use the frequency 121.5 MHz as indicated in Recommendation ITU-R M.690-1.                                                                                                                        |
|                    |                          | Mobile stations of the maritime mobile service may communicate with stations of the aeronautical mobile service on the aeronautical emergency frequency 121.5 MHz for the purposes of distress and urgency only, and on the aeronautical auxiliary frequency 123.1 MHz for coordinated search and rescue operations, using class A3E emissions for both frequencies (see also Nos. <b>5.111</b> and <b>5.200</b> ). They shall then comply with any special arrangement between governments concerned by which the aeronautical mobile service is regulated. |
| 123.1              | AERO-SAR                 | The aeronautical auxiliary frequency 123.1 MHz, which is auxiliary to the aeronautical emergency frequency 121.5 MHz, is for use by stations of the aeronautical mobile service and by other mobile and land stations engaged in coordinated search and rescue operations (see also No. <b>5.200</b> ).                                                                                                                                                                                                                                                      |
|                    |                          | Mobile stations of the maritime mobile service may communicate with stations of the aeronautical mobile service on the aeronautical emergency frequency 121.5 MHz for the purposes of distress and urgency only, and on the aeronautical auxiliary frequency 123.1 MHz for coordinated search and rescue operations, using class A3E emissions for both frequencies (see also Nos. <b>5.111</b> and <b>5.200</b> ). They shall then comply with any special arrangement between governments concerned by which the aeronautical mobile service is regulated. |
| 156.3              | VHF-CH06                 | The frequency 156.3 MHz may be used for communication between ship stations<br>and aircraft stations engaged in coordinated search and rescue operations. It may<br>also be used by aircraft stations to communicate with ship stations for other safety<br>purposes (see also Note $f$ ) in Appendix <b>18</b> ).                                                                                                                                                                                                                                           |
| *156.525           | VHF-CH70                 | The frequency 156.525 MHz is used in the maritime mobile service for distress and safety calls using digital selective calling (see also Nos. <b>4.9</b> , <b>5.227</b> , <b>30.2</b> and <b>30.3</b> ).                                                                                                                                                                                                                                                                                                                                                     |
| 156.650            | VHF-CH13                 | The frequency 156.650 MHz is used for ship-to-ship communications relating to the safety of navigation in accordance with Note $k$ ) in Appendix <b>18</b> .                                                                                                                                                                                                                                                                                                                                                                                                 |
| *156.8             | VHF-CH16                 | The frequency 156.8 MHz is used for distress and safety communications by radiotelephony. Additionally, the frequency 156.8 MHz may be used by aircraft stations for safety purposes only.                                                                                                                                                                                                                                                                                                                                                                   |
| *161.975           | AIS-SART<br>VHF CH AIS 1 | AIS 1 is used for AIS search and rescue transmitters (AIS-SART) for use in search and rescue operations.                                                                                                                                                                                                                                                                                                                                                                                                                                                     |
| *162.025           | AIS-SART<br>VHF CH AIS 2 | AIS 2 is used for AIS search and rescue transmitters (AIS-SART) for use in search and rescue operations.                                                                                                                                                                                                                                                                                                                                                                                                                                                     |

| Frequency<br>(MHz) | Description<br>of usage | Notes                                                                                                                                                                                                                                                                                                                                             |
|--------------------|-------------------------|---------------------------------------------------------------------------------------------------------------------------------------------------------------------------------------------------------------------------------------------------------------------------------------------------------------------------------------------------|
| *406-406.1         | 406-EPIRB               | This frequency band is used exclusively by satellite emergency position-<br>indicating radio beacons in the Earth-to-space direction (see No. <b>5.266</b> ).                                                                                                                                                                                     |
| 1 530-1 544        | SAT-COM                 | In addition to its availability for routine non-safety purposes, the band 1 530-<br>1 544 MHz is used for distress and safety purposes in the space-to-Earth direction<br>in the maritime mobile-satellite service. GMDSS distress, urgency and safety<br>communications have priority in this band (see No. <b>5.353A</b> ).                     |
| *1 544-1 545       | D&S-OPS                 | Use of the band 1544-1545 MHz (space-to-Earth) is limited to distress and safety operations (see No. <b>5.356</b> ), including feeder links of satellites needed to relay the emissions of satellite emergency position-indicating radio beacons to earth stations and narrow-band (space-to-Earth) links from space stations to mobile stations. |
| 1 626.5-1 645.5    | SAT-COM                 | In addition to its availability for routine non-safety purposes, the band 1 626.5-<br>1 645.5 MHz is used for distress and safety purposes in the Earth-to-space<br>direction in the maritime mobile-satellite service. GMDSS distress, urgency and<br>safety communications have priority in this band (see No. <b>5.353A</b> ).                 |
| *1 645.5-1 646.5   | D&S-OPS                 | Use of the band 1 645.5-1 646.5 MHz (Earth-to-space) is limited to distress and safety operations (see No. <b>5.375</b> ).                                                                                                                                                                                                                        |
| 9 200-9 500        | SARTS                   | This frequency band is used by radar transponders to facilitate search and rescue.                                                                                                                                                                                                                                                                |

#### Legend:

**AERO-SAR** These aeronautical carrier (reference) frequencies may be used for distress and safety purposes by mobile stations engaged in coordinated search and rescue operations.

**D&S-OPS** The use of these bands is limited to distress and safety operations of satellite emergency positionindicating radio beacons (EPIRBs).

**SAT-COM** These frequency bands are available for distress and safety purposes in the maritime mobile-satellite service (see Notes).

**VHF-CH#** These VHF frequencies are used for distress and safety purposes. The channel number (CH#) refers to the VHF channel as listed in Appendix 18, which should also be consulted.

AIS These frequencies are used by automatic identification systems (AIS), which should operate in accordance with the most recent version of Recommendation ITU-R M.1371. (WRC-07)

\* Except as provided in these Regulations, any emission capable of causing harmful interference to distress, alarm, urgency or safety communications on the frequencies denoted by an asterisk (\*) is prohibited. Any emission causing harmful interference to distress and safety communications on any of the discrete frequencies identified in this Appendix is prohibited. (WRC-07)

MOD COM4/332/177 (B14/365/40) (R7/411/210)

# APPENDIX 16 (Rev.WRC-07)

# Documents with which stations on board ships and aircraft shall be provided

(See Articles 42 and 51)

## Section I – Ship stations for which a Global Maritime Distress and Safety System installation is required by international agreement

These stations shall be provided with:

1 the licence prescribed by Article **18**;

2 certificates of the operator or operators;

3 a log in which the following are recorded as they occur, together with the time of the occurrence, unless administrations have adopted other arrangements for recording all information which the log should contain:

*a*) a summary of communications relating to distress, urgency and safety traffic;

b) a reference to important service incidents;

4 the List of Ship Stations and Maritime Mobile Service Identity Assignments (see Article **20**) in either printed or electronic format;

5 the List of Coast Stations and Special Service Stations (see Article 20) in either printed or electronic format;

6 the Manual for Use by the Maritime Mobile and Maritime Mobile-Satellite Services (see Article **20**) in either printed or electronic format.

NOTE – An administration may exempt a ship from the carriage of the documents mentioned in items 5 and 6 above under various circumstances (for example, when that ship carries equivalent information for the ship's specified trading area).

# Section II – Other ship stations for which a radio installation is required by regional or international agreement

These stations shall be provided with:

1 the licence prescribed by Article **18**;

2 certificates of the operator or operators;

3 a log or other arrangements which the administration may have adopted for that purpose, in which a summary of communications related to distress, urgency and safety traffic shall be recorded together with the time of their occurrence; 4 the List of Coast Stations and Special Service Stations (see Article **20**) in either printed or electronic format;

5 the relevant rules and procedures of radiocommunications, e.g. Manual for Use by the Maritime Mobile and Maritime Mobile-Satellite Services (paper or electronic format) (see Article **20**).

NOTE – An administration may exempt a ship from the carriage of the documents mentioned in items 4 and 5 above under various circumstances (for example, when that ship carries equivalent information for the ship's specified trading area).

# Section III - Other ship stations

These stations shall be provided with:

1 the documents mentioned in items 1 and 2 of Section II;

2 the documents mentioned in items 4 and 5 of Section II, in accordance with the requirements of the administrations concerned.

NOTE – An administration may exempt a ship from the carriage of the documents mentioned in item 2 above under various circumstances (for example, when that ship carries equivalent information for the ship's specified trading area). Administrations may also, by mutual agreement, exempt ships travelling only between their national jurisdictions from the licensing prescribed by Article **18** and the carriage of the documents mentioned in item 1 above, provided those vessels are otherwise licensed or authorized by regulation.

# Section IV – Stations on board aircraft

These stations shall be provided with:

1 the documents mentioned in items 1 and 2 of Section I;

2 a log, unless administrations have adopted other arrangements for recording all information which the log should contain;

3 those published documents, in either printed or electronic formats, containing official information relating to stations which the aircraft station may use for the execution of its service.

# APPENDIX 17 (Rev.WRC-07)

# Frequencies and channelling arrangements in the high-frequency bands for the maritime mobile service

(See Article 52)

MOD COM4/380/58 (B17/404/62)

#### PART A - Table of subdivided bands (WRC-07)

SUP COM4/380/59 (B17/404/63)

h)

*Note by the Secretariat:* The consequential change in the Table will be reflected in the forthcoming edition of the Radio Regulations.

MOD COM4/380/60 (B17/404/64)

 For the use of the carrier frequencies 4125 kHz, 6215 kHz, 8291 kHz, 12290 kHz and 16420 kHz in these sub-bands by ship and coast stations for distress and safety purposes, by single-sideband radiotelephony, see Article 31. (WRC-07)

#### PART B – Channelling arrangements (WRC-07)

#### Section I - Radiotelephony

MOD COM4/380/61 (B17/404/65)

5A For the use of the carrier frequencies:

4125 kHz (Channel No. 421); 6215 kHz (Channel No. 606); 8291 kHz (Channel No. 833); 12290 kHz (Channel No. 1221); 16420 kHz (Channel No. 1621);

in Sub-Section A, by coast and ship stations for distress and safety purposes, see Article 31. (WRC-07)

MOD COM4/380/62 (B17/404/66)

<sup>5</sup> For the conditions of use of the carrier frequency 6215 kHz, see Appendix **15**. (WRC-07)

# APPENDIX 18 (Rev.WRC-07)

# Table of transmitting frequencies in the VHF maritime mobile band

#### (See Article 52)

NOTE A – For assistance in understanding the Table, see Notes a) to q) below. (WRC-07)

ADD COM4/296/48 (B9/305/50) (R4/335/68)

NOTE B – The Table below defines the channel numbering for maritime VHF communications based on 25 kHz channel spacing and use of several duplex channels, but also allows the use of 12.5 kHz channel spacing. The channel numbering for 12.5 kHz channels and the conversion of two-frequency channels for single-frequency operation shall be in accordance with Recommendation ITU-R M.1084-4 Annex 4, Tables 1 and 3. (WRC-07)

MOD COM4/296/49 (B9/305/51) (R4/335/69)

| Channel<br>designator | Notes      | frequ                 | mitting<br>encies<br>Hz) | Inter-ship   | Port operations and ship movement |                   | Public<br>corres- |
|-----------------------|------------|-----------------------|--------------------------|--------------|-----------------------------------|-------------------|-------------------|
| designator            |            | From ship<br>stations | From coast<br>stations   |              | Single<br>frequency               | Two<br>frequency  | pondence          |
| 60                    | m), o)     | 156.025               | 160.625                  |              |                                   | х                 | х                 |
| 01                    | m), o)     | 156.050               | 160.650                  |              |                                   | x                 | x                 |
| 61                    | m), o)     | 156.075               | 160.675                  |              | Х                                 | х                 | х                 |
| 02                    | m), o)     | 156.100               | 160.700                  |              | х                                 | x                 | x                 |
| 62                    | m), o)     | 156.125               | 160.725                  |              | х                                 | x                 | х                 |
| 03                    | m), o)     | 156.150               | 160.750                  |              | х                                 | х                 | х                 |
| 63                    | m), o)     | 156.175               | 160.775                  |              | х                                 | x                 | x                 |
| 04                    | m), o)     | 156.200               | 160.800                  |              | х                                 | x                 | х                 |
| 64                    | m), o)     | 156.225               | 160.825                  |              | х                                 | x                 | x                 |
| 05                    | m), o)     | 156.250               | 160.850                  |              | Х                                 | х                 | x                 |
| 65                    | m), o)     | 156.275               | 160.875                  |              | х                                 | х                 | x                 |
| 06                    | <i>f</i> ) | 156.300               |                          | x            |                                   |                   |                   |
| 66                    | m), o)     | 156.325               | 160.925                  |              |                                   | х                 | x                 |
| 07                    | m), o)     | 156.350               | 160.950                  |              |                                   | x                 | x                 |
| 67                    | <i>h</i> ) | 156.375               | 156.375                  | x            | х                                 |                   |                   |
| 08                    |            | 156.400               |                          | x            |                                   |                   |                   |
| 68                    |            | 156.425               | 156.425                  |              | х                                 |                   |                   |
| 09                    | i)         | 156.450               | 156.450                  | x            | х                                 |                   |                   |
| 69                    |            | 156.475               | 156.475                  | x            | х                                 |                   |                   |
| 10                    | h), q)     | 156.500               | 156.500                  | x            | х                                 |                   |                   |
| 70                    | f), j)     | 156.525               | 156.525                  | Digital sele | ctive calling fo                  | or distress, safe | ty and calling    |

| Channel<br>designator |    | Notes      | otes                  |                        | Inter-ship | Port of<br>and ship | Public<br>corres- |          |
|-----------------------|----|------------|-----------------------|------------------------|------------|---------------------|-------------------|----------|
|                       |    |            | From ship<br>stations | From coast<br>stations |            | Single<br>frequency | Two<br>frequency  | pondence |
| 11                    |    | q)         | 156.550               | 156.550                |            | х                   |                   |          |
|                       | 71 |            | 156.575               | 156.575                |            | х                   |                   |          |
| 12                    |    |            | 156.600               | 156.600                |            | х                   |                   |          |
|                       | 72 | i)         | 156.625               |                        | x          |                     |                   |          |
| 13                    |    | <i>k</i> ) | 156.650               | 156.650                | x          | х                   |                   |          |
|                       | 73 | h), i)     | 156.675               | 156.675                | x          | х                   |                   |          |
| 14                    |    |            | 156.700               | 156.700                |            | х                   |                   |          |
|                       | 74 |            | 156.725               | 156.725                |            | х                   |                   |          |
| 15                    |    | g)         | 156.750               | 156.750                | x          | х                   |                   |          |
|                       | 75 | n)         | 156.775               | 156.775                |            | х                   |                   |          |
| 16                    |    | f)         | 156.800               | 156.800                | DISTRESS   | , SAFETY A          | ND CALLING        | j        |
|                       | 76 | n)         | 156.825               | 156.825                |            | х                   |                   |          |
| 17                    |    | g)         | 156.850               | 156.850                | x          | х                   |                   |          |
|                       | 77 |            | 156.875               |                        | x          |                     |                   |          |
| 18                    |    | m)         | 156.900               | 161.500                |            | х                   | х                 | х        |
|                       | 78 | m)         | 156.925               | 161.525                |            |                     | x                 | х        |
| 19                    |    | m)         | 156.950               | 161.550                |            |                     | x                 | x        |
|                       | 79 | m)         | 156.975               | 161.575                |            |                     | x                 | х        |
| 20                    |    | m)         | 157.000               | 161.600                |            |                     | x                 | x        |
|                       | 80 | m)         | 157.025               | 161.625                |            |                     | x                 | х        |
| 21                    |    | <i>m</i> ) | 157.050               | 161.650                |            |                     | x                 | x        |
|                       | 81 | <i>m</i> ) | 157.075               | 161.675                |            |                     | x                 | x        |
| 22                    |    | <i>m</i> ) | 157.100               | 161.700                |            | х                   | x                 | X        |
|                       | 82 | m), o)     | 157.125               | 161.725                |            | х                   | x                 | x        |
| 23                    |    | m), o)     | 157.150               | 161.750                |            | х                   | x                 | х        |
|                       | 83 | m), o)     | 157.175               | 161.775                |            | х                   | x                 | x        |
| 24                    |    | m), o)     | 157.200               | 161.800                |            | х                   | x                 | x        |
|                       | 84 | m), o)     | 157.225               | 161.825                |            | х                   | x                 | x        |
| 25                    |    | m), o)     | 157.250               | 161.850                |            | х                   | x                 | x        |
|                       | 85 | m), o)     | 157.275               | 161.875                |            | х                   | x                 | x        |
| 26                    |    | m), o)     | 157.300               | 161.900                |            | х                   | x                 | x        |
|                       | 86 | m), o)     | 157.325               | 161.925                |            | х                   | x                 | x        |
| 27                    |    |            | 157.350               | 161.950                |            |                     | x                 | x        |
|                       | 87 |            | 157.375               | 157.375                |            | х                   |                   |          |
| 28                    |    |            | 157.400               | 162.000                |            |                     | x                 | x        |
|                       | 88 |            | 157.425               | 157.425                |            | х                   |                   |          |
| AIS 1                 |    | f), l), p) | 161.975               | 161.975                |            |                     |                   |          |
| AIS 2                 |    | f), l), p) | 162.025               | 162.025                |            |                     |                   |          |

#### Notes referring to the Table

General notes

MOD COM4/296/50 (B9/305/52) (R4/335/70)

- e) Administrations may apply 12.5 kHz channel interleaving on a non-interference basis to 25 kHz channels, in accordance with the most recent version of Recommendation ITU-R M.1084, provided:
  - it shall not affect the 25 kHz channels of the present Appendix maritime mobile distress and safety frequencies, especially the channels 06, 13, 15, 16, 17, and 70, nor the technical characteristics set forth in Recommendation ITU-R M.489-2 for those channels;
  - implementation of 12.5 kHz channel interleaving and consequential national requirements shall be subject to coordination with affected administrations. (WRC-07)

MOD COM4/296/51 (B9/305/53) (R4/335/71)

#### Specific notes

f) The frequencies 156.300 MHz (channel 06), 156.525 MHz (channel 70), 156.800 MHz (channel 16), 161.975 MHz (AIS 1) and 162.025 MHz (AIS 2) may also be used by aircraft stations for the purpose of search and rescue operations and other safety-related communication. (WRC-07)

MOD COM4/296/52 (B9/305/54) (R4/335/72)

- These channels (AIS 1 and AIS 2) are used for an automatic identification system (AIS) capable of providing worldwide operation, unless other frequencies are designated on a regional basis for this purpose. Such use should be in accordance with the most recent version of Recommendation ITU-R M.1371. (WRC-07)
- m) These channels may be operated as single frequency channels, subject to coordination with affected administrations. (WRC-07)
- o) These channels may be used to provide bands for new technologies, subject to coordination with affected administrations. Stations using these channels or bands for new technologies shall not cause harmful interference to, and shall not claim protection from, other stations operating in accordance with Article 5. The design of such systems shall be such as to preclude the possibility of interference to the detection of AIS signals on 161.975 or 162.025 MHz. (WRC-07)

#### ADD COM4/296/53 (B16/401/5)

p) Additionally, AIS 1 and AIS 2 may be used by the mobile-satellite service (Earth-to-space) for the reception of AIS transmissions from ships. (WRC-07)

ADD COM4/296/54 (B9/305/56) (R4/335/73)

 q) When using these channels (10 and 11), all precautions should be taken to avoid harmful interference to channel 70. (WRC-07) **SUP** COM4/211/9 (B3/224/24) (R2/266/15)

# APPENDIX 19

# Technical characteristics of emergency position-indicating radiobeacons operating on the carrier frequency 2182 kHz

(See Appendix 13, Part A5)

# APPENDIX 30 (Rev.WRC-07)\*

**AP30** 

# Provisions for all services and associated Plans and List<sup>1</sup> for the broadcasting-satellite service in the frequency bands 11.7-12.2 GHz (in Region 3), 11.7-12.5 GHz (in Region 1) and 12.2-12.7 GHz (in Region 2) (WRC-03)

(See Articles 9 and 11) (WRC-03)

ARTICLE 2A (Rev.WRC-07)

# Use of the guardbands

MOD COM5/307/3 (B11/329/10) (R6/410/15)

2A.1 The use of the guardbands defined in § 3.9 of Annex 5 to provide space operation functions in accordance with No. **1.23** in support of the operation of geostationary-satellite networks in the broadcasting-satellite service (BSS) is not subject to the application of Section I of Article **9**.

2A.1.1 Coordination between assignments intended to provide the space operation functions and assignments of the BSS subject to a Plan shall be effected using the provisions of Article 7.

2A.1.2 Coordination among assignments intended to provide the space operation functions and services not subject to a Plan shall be effected using the provisions of Nos. **9.7**, **9.17**, **9.18** and the associated provisions of Section II of Article **9**, or  $\S$  4.1.1 *d*) or 4.2.3 *d*) of Article 4, as appropriate.

2A.1.3 Coordination of modifications to the Region 2 Plan or assignments to be included in the Regions 1 and 3 List with assignments intended to provide these functions shall be effected using § 4.1.1 *e*) or 4.2.3 *e*), as appropriate, of Article 4.

2A.1.4 Requests for the above-mentioned coordination shall be sent by the requesting administration to the Bureau, together with the appropriate information listed in Appendix **4**.

2A.2 Any assignment intended to provide these functions in support of a geostationarysatellite network in the BSS shall be notified under Article **11** and brought into use within the following time-limits:

2A.2.1 *a)* for the case where the associated BSS assignments are contained in one of the initial Plans (Region 2 Plans incorporated in the Radio Regulations at WARC Orb-85 and the Regions 1 and 3 Plan adopted at WRC-2000), within the regulatory time-limit referred to in § 4.1.3 or § 4.2.6 of Article 4 from the date of receipt by the Bureau of the complete Appendix **4** data for those assignments intended to provide the space operation functions;

2A.2.2 b) for the case where the associated BSS assignments have been submitted under § 4.1.3 or § 4.2.6 of Article 4 for entry in the Regions 1 and 3 List or a modification to the Region 2 Plan, within the regulatory time-limit referred to in § 4.1.3 or § 4.2.6 of Article 4 for those associated BSS assignments;

2A.2.3 c) for the case where the associated BSS assignments have already been brought into use in accordance with the Radio Regulations, within the regulatory time-limit referred to in § 4.1.3 and § 4.2.6 of Article 4 from the date of receipt by the Bureau of the complete Appendix 4 data for those assignments intended to provide the space operation functions.

2A.3 Section II of Article **23** does not apply to assignments in the guardbands intended to provide the above-mentioned functions.

# ARTICLE 4 (Rev.WRC-03)

# Procedures for modifications to the Region 2 Plan or for additional uses in Regions 1 and 3<sup>3</sup>

MOD COM5/307/4 (B11/329/11) (R6/410/16)

4.1.3 An administration, or one<sup>4</sup> acting on behalf of a group of named administrations, intending to include a new or modified assignment in the List shall send to the Bureau, not earlier than eight years but preferably not later than two years before the date on which the assignment is to be brought into use, the relevant information listed in Appendix **4**. An assignment in the List shall lapse if it is not brought into use within eight years after the date of receipt by the Bureau of the relevant complete information<sup>5</sup>. A proposed new or modified assignment not included in the List within eight years after the date of receipt by the Bureau of the relevant complete information shall also lapse<sup>5</sup>. (WRC-07)

MOD COM5/307/5 (B11/329/12) (R6/410/17)

4.1.5 The Bureau shall determine, on the basis of Annex 1, the administrations whose frequency assignments are considered to be affected. The Bureau shall publish<sup>7</sup>, in a Special Section of its International Frequency Information Circular (BR IFIC), the complete information received under § 4.1.3, together with the names of the affected administrations, the corresponding fixed-satellite service networks, the corresponding broadcasting-satellite service assignments and terrestrial stations, as appropriate. The Bureau shall immediately send a telegram/fax to the administration proposing the assignment, drawing its attention to the information contained in the relevant BR IFIC. (WRC-07)

#### AP30

### MOD COM5/308/5 (B10/326/5) (R6/410/18)

<sup>7</sup> If the payments are not received in accordance with the provisions of Council Decision 482, as amended, on the implementation of cost recovery for satellite network filings, the Bureau shall cancel the publication, after informing the administration concerned. The Bureau shall inform all administrations of such action and that the network specified in the publication in question no longer has to be taken into consideration by the Bureau and other administrations. The Bureau shall send a reminder to the notifying administration not later than two months prior to the deadline for the payment in accordance with the above-mentioned Council Decision 482 unless the payment has already been received. (WRC-07)

MOD COM5/308/6 (B10/326/6) (R6/410/20)

<sup>8</sup> If the payments are not received in accordance with the provisions of Council Decision 482, as amended, on the implementation of cost recovery for satellite network filings, the Bureau shall cancel the publication, after informing the administration concerned. The Bureau shall inform all administrations of such action and that the network specified in the publication in question no longer has to be taken into consideration by the Bureau and other administrations. The Bureau shall send a reminder to the notifying administration not later than two months prior to the deadline for the payment in accordance with the above-mentioned Council Decision 482 unless the payment has already been received. (WRC-07)

MOD COM5/307/6 (B11/329/13) (R6/410/19)

4.1.6 The Bureau shall send a telegram/fax to the administrations listed in the Special Section of the BR IFIC, drawing their attention to the information it contains. (WRC-07)

#### MOD COM5/379/5 (B16/401/6)

4.1.11 If, in seeking agreement, an administration modifies its initial proposal, it shall again apply the provisions of  $\S$  4.1 and the subsequent procedure in cases where:

- the assignments of any other administration received by the Bureau in accordance with § 4.1.3 or § 4.2.6, or § 7.1 of Article 7, or No. 9.7 before this modified proposal is received under § 4.1.12;
- the assignments of any other administration contained in the Plans or the Lists; or
- the terrestrial services of any other administration,

are considered as being affected and receive more interference as a result of the modifications than that produced by the initial proposal. (WRC-07)

MOD COM5/307/7 (B11/329/14) (R6/410/21)

4.2.6 An administration, or  $one^{13}$  acting on behalf of a group of named administrations, intending to make a modification to the Region 2 Plan shall send to the Bureau, not earlier than eight years but preferably not later than two years before the date on which the assignment is to be brought into use, the relevant information listed in Appendix 4. Modifications to that Plan shall lapse if the assignment is not brought into use within eight years after the date of receipt by the Bureau of the relevant complete information<sup>14</sup>. A request for a modification that has not been included in that Plan within eight years after the date of receipt by the Bureau of the relevant complete information shall also lapse<sup>14</sup>. (WRC-07)

MOD COM5/307/8 (B11/329/15) (R6/410/22)

4.2.8 The Bureau shall determine, on the basis of Annex 1, the administrations whose frequency assignments are considered to be affected within the meaning of § 4.2.3. The Bureau shall publish<sup>16</sup>, in a Special Section of its BR IFIC, the complete information received under § 4.2.6, together with the names of the affected administrations, the corresponding fixed-satellite service networks, the corresponding broadcasting-satellite service assignments and terrestrial stations, as appropriate. The Bureau shall immediately send a telegram/fax to the administration proposing the modification to the Region 2 Plan, drawing its attention to the information contained in the relevant BR IFIC. (WRC-07)

MOD COM5/308/7 (B10/326/7) (R6/410/23)

MOD COM5/307/9 (B11/329/16) (R6/410/24)

4.2.9 The Bureau shall send a telegram/fax to the administrations listed in the Special Section of its BR IFIC, drawing their attention to the information it contains. (WRC-07)

MOD COM5/307/10 (B11/329/17) (R6/410/25)

4.2.10 An administration which considers that it should have been included in the publication referred to under § 4.2.8 above shall, within four months of the date of publication in the relevant BR IFIC, and giving the technical reasons for so doing, request the Bureau to include its name in the publication. The Bureau shall study this information on the basis of Annex 1 and shall inform both administrations of its conclusions. Should the Bureau agree to the administration's request, it shall publish an addendum to the publication under § 4.2.8. (WRC-07)

MOD COM5/308/8 (B10/326/8) (R6/410/26)

<sup>&</sup>lt;sup>16</sup> If the payments are not received in accordance with the provisions of Council Decision 482, as amended, on the implementation of cost recovery for satellite network filings, the Bureau shall cancel the publication, after informing the administration concerned. The Bureau shall inform all administrations of such action and that the network specified in the publication in question no longer has to be taken into consideration by the Bureau and other administrations. The Bureau shall send a reminder to the notifying administration not later than two months prior to the deadline for the payment in accordance with the above-mentioned Council Decision 482 unless the payment has already been received. (WRC-07)

<sup>&</sup>lt;sup>17</sup> If the payments are not received in accordance with the provisions of Council Decision 482, as amended, on the implementation of cost recovery for satellite network filings, the Bureau shall cancel the publication, after informing the administration concerned. The Bureau shall inform all administrations of such action and that the network specified in the publication in question no longer has to be taken into consideration by the Bureau and other administrations. The Bureau shall send a reminder to the notifying administration not later than two months prior to the deadline for the payment in accordance with the above-mentioned Council Decision 482 unless the payment has already been received. (WRC-07)

# ARTICLE 5 (WRC-03)

# Notification, examination and recording in the Master International Frequency Register of frequency assignments to space stations in the broadcasting-satellite service<sup>17A</sup> (WRC-07)

ADD COM5/308/10 (B10/326/10) (R6/410/28)

<sup>17A</sup> If the payments are not received in accordance with the provisions of Council Decision 482, as amended, on the implementation of cost recovery for satellite network filings, the Bureau shall cancel the publication specified in § 5.1.6 and the corresponding entries in the Master Register under § 5.2.2, 5.2.2.1, 5.2.2.0 or 5.2.6, as appropriate, and the corresponding entries included in the Plan on and after 3 June 2000 or in the List, as appropriate, after informing the administration concerned. The Bureau shall inform all administrations of such action. The Bureau shall send a reminder to the notifying administration not later than two months prior to the deadline for the payment in accordance with the above-mentioned Council Decision 482 unless the payment has already been received. See also Resolution **905 (WRC-07)**. (WRC-07)

MOD COM5/307/11 (B11/329/18) (R6/410/29)

5.2.2 Where the Bureau reaches a favourable finding with respect to § 5.2.1 a), 5.2.1 b) and 5.2.1 c), the frequency assignment of an administration shall be recorded in the Master Register. The date of receipt of the notice by the Bureau shall be entered in the Master Register. In relations between administrations, all frequency assignments brought into use in conformity with the appropriate Regional Plan and recorded in the Master Register shall be considered to have the same status irrespective of the dates of receipt entered in the Master Register for such frequency assignments. (WRC-07)

MOD COM5/307/12 (B11/329/19) (R6/410/30)

5.2.2.1 Where the Bureau reaches a favourable finding with respect to § 5.2.1 *a*), 5.2.1 *c*) and 5.2.1 *d*), the frequency assignment shall be recorded in the Master Register. The date of receipt of the notice by the Bureau shall be entered in the Master Register. In relations between administrations, all frequency assignments brought into use in conformity with the appropriate Regional Plan and recorded in the Master Register shall be considered to have the same status irrespective of the dates of receipt entered in the Master Register for such frequency assignments. When recording these assignments, the Bureau shall indicate by an appropriate symbol the characteristics having a value different from that appearing in the appropriate regional Plan. (WRC-07)

#### AP30

MOD COM5/307/13 (B11/329/20) (R6/410/31)

5.2.2.2 In the case of Region 2, where the Bureau reaches a favourable finding with respect to  $\S$  5.2.1 *a*) and 5.2.1 *c*), but an unfavourable finding with respect to  $\S$  5.2.1 *b*) and 5.2.1 *d*), it shall examine the notice with respect to the successful application of the provisions of Resolution 42 (**Rev.WRC-03**). A frequency assignment for which the provisions of Resolution 42 (**Rev.WRC-03**) have been successfully applied shall be recorded in the Master Register with an appropriate symbol to indicate its interim status. The date of receipt of the notice by the Bureau shall be entered in the Master Register. In relations between administrations all frequency assignments brought into use following the successful application of the provisions of Resolution 42 (**Rev.WRC-03**) and recorded in the Master Register shall be considered to have the same status irrespective of the dates of receipt entered in the Master Register for such frequency assignments. (WRC-07)

MOD COM5/307/14 (B11/329/21) (R6/410/32)

5.2.3 Whenever a frequency assignment is recorded in the Master Register, the finding reached by the Bureau shall be indicated. (WRC-07)

MOD COM5/307/15 (B11/329/22) (R6/410/33)

5.2.9 The date of bringing into use notified by the administration concerned shall be recorded in the Master Register. (WRC-07)

MOD COM5/307/16 (B11/329/23) (R6/410/34)

5.3.1 Any notified frequency assignment to which the Article 4 procedures have been applied and which has been provisionally recorded under § 5.2.7 shall be brought into use no later than the end of the period provided under § 4.1.3 or 4.2.6 of Article 4. Any other frequency assignment provisionally recorded under § 5.2.7 shall be brought into use by the date specified in the notice. Unless the Bureau has been informed by the notifying administration of the bringing into use of the assignment under § 5.2.8, it shall, no later than fifteen days before the notified date of bringing into use or the end of the regulatory period established under § 4.1.3 or 4.2.6 of Article 4, as appropriate, send a reminder requesting confirmation that the assignment has been brought into use within the regulatory period. If the Bureau does not receive that confirmation within thirty days following the notified date of bringing into use or the period provided under § 4.1.3 or 4.2.6 of Article 4, as the case may be, it shall cancel the entry in the Master Register. (WRC-07)

# ARTICLE 10

# The Plan for the broadcasting-satellite service in the frequency band 12.2-12.7 GHz in Region 2

MOD COM5/216/10 (B3/224/25) (R2/266/16)

(*Note after Table 3*)

Note – The administrations listed in Table 3 were identified on the basis of the criteria adopted at the Regional Administrative Conference for the Planning of the Broadcasting-satellite Service in Region 2 (Geneva, 1983) (RARC Sat-R2), as shown in Table 2. WRC-2000 and WRC-03 revised the criteria applicable to determine affected administrations. Therefore, the Bureau, when receiving a notification for an assignment in the Region 2 Plan, shall determine which countries are affected on the basis of the revised criteria adopted by WRC-03, which may lead to a different set of affected administration(s) from that currently contained in Table 3. (WRC-07)

ARTICLE 11 (Rev.WRC-03)

# Plan for the broadcasting-satellite service in the frequency bands 11.7-12.2 GHz in Region 3 and 11.7-12.5 GHz in Region 1

11.2

TEXT FOR NOTES IN THE REMARKS COLUMN OF THE PLAN (WRC-03) **SUP** COM5/328/1 (B12/346/1) (R6/410/35)

TABLE 2

ADD COM5/328/5 (B12/346/2) (R6/410/36)

## TABLE 2 (WRC-07)

#### Affected administrations and corresponding networks/beams identified based on Note 5 in § 11.2 of Article 11

| Beam name | Channels                             | Ref.<br>Table 1 | Affected administrations*                                                | Affected networks/beams/terrestrial stations*                                                                                                                                                                                                                                                                                                                        |
|-----------|--------------------------------------|-----------------|--------------------------------------------------------------------------|----------------------------------------------------------------------------------------------------------------------------------------------------------------------------------------------------------------------------------------------------------------------------------------------------------------------------------------------------------------------|
| ARS34000  | 40                                   | с               | BLR/IK, CHN, F/EUT, G, HOL, INS, J,<br>KOR, MLA, PAK, THA, TON, UAE, USA | AM-SAT A4, APSTAR-4, ASIASAT-AKX, ASIASAT-CKX, ASIASAT-EK1, ASIASAT-EKX,<br>EMARSAT-1F, EMARSAT-1G, EUTELSAT 3-36E, EUTELSAT 3-48E, EUTELSAT 3-70.5E,<br>INTELSAT7 66E, INTERSPUTNIK-27E-Q, JCSAT-3A, JCSAT-3B, KOREASAT-1, MEASAT-91.5E, MEASAT-95E, N-SAT-110E, N-SAT-128, NSS-8, NSS-9, PAKSAT-1,<br>SJC-1, THAICOM-A2B, THAICOM-C1, THAICOM-G1K, TONGASAT C/KU-1 |
| AUSA_100  | 1, 5, 9                              | с               | BLR/IK                                                                   | INTERSPUTNIK-153.5EQ                                                                                                                                                                                                                                                                                                                                                 |
| AZE06400  | 25, 27, 29, 31, 33, 35,<br>37, 39    | с               | BLR/IK                                                                   | INTERSPUTNIK-27E-Q                                                                                                                                                                                                                                                                                                                                                   |
| BEL01800  | 26, 28, 30, 32, 34, 36, 38, 40       | с               | РАК                                                                      | PAKSAT-1                                                                                                                                                                                                                                                                                                                                                             |
| BFA10700  | 22, 24                               | с               | Е                                                                        | HISPASAT-1, HISPASAT-2C3 KU                                                                                                                                                                                                                                                                                                                                          |
| BHR25500  | 25                                   | с               | BLR/IK, F/EUT, PAK                                                       | EUTELSAT 3-36E, INTERSPUTNIK-27E-Q, PAKSAT-1                                                                                                                                                                                                                                                                                                                         |
| BHR25500  | 29, 33, 37                           | с               | BLR/IK, F/EUT                                                            | EUTELSAT 3-36E, INTERSPUTNIK-27E-Q                                                                                                                                                                                                                                                                                                                                   |
| CAF25800  | 22, 26                               | с               | F/EUT                                                                    | EUTELSAT 3-12.5W                                                                                                                                                                                                                                                                                                                                                     |
| CME30000  | 22, 24, 26                           | с               | F/EUT                                                                    | EUTELSAT 3-12.5W                                                                                                                                                                                                                                                                                                                                                     |
| COG23500  | 1, 3, 5, 7, 9, 11, 13, 15,<br>17, 19 | с               | F/EUT                                                                    | EUTELSAT 3-12.5W                                                                                                                                                                                                                                                                                                                                                     |
| CPV30100  | 2, 4, 6, 8, 10, 12                   | с               | USA                                                                      | INTELSAT7 325.5E                                                                                                                                                                                                                                                                                                                                                     |
| CVA08300  | 1, 3, 5, 7, 9, 11                    | с               | USA                                                                      | INTELSAT7 359E, INTELSAT8 359E, INTELSAT10 359E                                                                                                                                                                                                                                                                                                                      |
| CYP08600  | 1, 3, 5, 7, 9, 11, 13                | с               | USA                                                                      | INTELSAT7 359E, INTELSAT8 359E                                                                                                                                                                                                                                                                                                                                       |
| CZE14401  | 1, 9, 17, 25                         | с               | F/EUT                                                                    | EUTELSAT 3-12.5W                                                                                                                                                                                                                                                                                                                                                     |
| CZE14402  | 14                                   | с               | F/EUT                                                                    | EUTELSAT 3-12.5W                                                                                                                                                                                                                                                                                                                                                     |
| CZE14403  | 2, 22, 24                            | с               | F/EUT                                                                    | EUTELSAT 3-12.5W                                                                                                                                                                                                                                                                                                                                                     |
| FSM00000  | 1, 3, 5, 7, 9, 11, 13                | с               | J, USA                                                                   | INTELSAT7 157E, SUPERBIRD-A2                                                                                                                                                                                                                                                                                                                                         |

AP30

| Beam name | Channels                              | Ref.<br>Table 1 | Affected administrations* | Affected networks/beams/terrestrial stations*                                                                                                 |
|-----------|---------------------------------------|-----------------|---------------------------|-----------------------------------------------------------------------------------------------------------------------------------------------|
| FSM00000  | 15, 17, 19, 21, 23                    | с               | 1                         | SUPERBIRD-A2                                                                                                                                  |
| GAB26000  | 1, 5, 9, 13, 17                       | с               | F/EUT                     | EUTELSAT 3-12.5W                                                                                                                              |
| GMB30200  | 1, 5, 9, 13, 17                       | с               | USA                       | USASAT-26A                                                                                                                                    |
| GNB30400  | 22, 24                                | с               | Е                         | HISPASAT-1, HISPASAT-2C3 KU                                                                                                                   |
| GRC10500  | 2, 4, 6, 8, 10, 12                    | с               | USA                       | INTELSAT7 359E, INTELSAT8 359E, INTELSAT10 359E                                                                                               |
| GUI19200  | 2, 4, 6, 8, 10, 12, 14,<br>16, 18, 20 | с               | USA                       | USASAT-26A                                                                                                                                    |
| HNG10601  | 3, 11, 19                             | с               | F/EUT                     | EUTELSAT 3-12.5W                                                                                                                              |
| HNG10602  | 6                                     | с               | F/EUT                     | EUTELSAT 3-12.5W                                                                                                                              |
| HNG10603  | 2, 22, 24                             | с               | F/EUT                     | EUTELSAT 3-12.5W                                                                                                                              |
| HRV14801  | 5, 13, 21                             | с               | F/EUT                     | EUTELSAT 3-12.5W                                                                                                                              |
| HRV14802  | 10                                    | с               | F/EUT                     | EUTELSAT 3-12.5W                                                                                                                              |
| HRV14803  | 2, 22, 24                             | с               | F/EUT                     | EUTELSAT 3-12.5W                                                                                                                              |
| I 08200   | 22                                    | с               | F/EUT                     | EUTELSAT 3-7E                                                                                                                                 |
| I 08200   | 26                                    | с               | F/EUT                     | EUTELSAT 3-7E                                                                                                                                 |
| IRL21100  | 1, 3, 5, 7, 9, 11, 13, 15,<br>17, 19  | с               | USA                       | USASAT-26A                                                                                                                                    |
| ISL04900  | 27                                    | а               | GUY                       | GUY00302                                                                                                                                      |
| ISL04900  | 29, 39                                | а               | JMC                       | JMC00005                                                                                                                                      |
| ISL04900  | 31, 33, 35, 37                        | a               | GUY, JMC                  | GUY00302, JMC00005                                                                                                                            |
| ISL04900  | 23                                    | с               | B, F, F/EUT, HOL, USA     | B-SAT I, EUTELSAT 3-12.5W, EUTELSAT 3-7E, F-SAT-KU-E-5W, INTELSAT8 304.5E,<br>INTELSAT8 310E, NSS-18, USASAT-14L, USASAT-26G                  |
| ISL05000  | 22, 24, 26                            | с               | HOL                       | NSS-18                                                                                                                                        |
| KIR_100   | 1, 3, 5, 7, 9, 11, 13                 | с               | USA                       | INTELSAT7 174E, INTELSAT7 176E, INTELSAT7 177E, INTELSAT7 178E, INTELSAT7 180E,<br>INTELSAT8 174E, INTELSAT8 176E, INTELSAT8 178E, USASAT-14K |
| KIR_100   | 17, 21                                | с               | USA                       | USASAT-14K                                                                                                                                    |
| LBR24400  | 1, 5, 9, 13                           | с               | USA                       | INTELSAT7 325.5E                                                                                                                              |
| MAU_100   | 26, 28, 30, 32, 34, 36, 38, 40        | с               | BLR/IK, F/EUT             | EUTELSAT 3-36E, INTERSPUTNIK-27E-Q                                                                                                            |
| MDA06300  | 28, 30, 32, 34, 36, 38,<br>40         | c               | THA                       | THAICOM-C1                                                                                                                                    |
| MLI_100   | 1, 3, 5, 7, 9, 11, 13                 | с               | USA                       | INTELSAT IBS 342E, INTELSAT7 342E, INTELSAT7 340E, INTELSAT8 342E, INTELSAT8 340E                                                             |

| Beam name | Channels                                      | Ref.<br>Table 1 | Affected administrations*    | Affected networks/beams/terrestrial stations*                                        |  |
|-----------|-----------------------------------------------|-----------------|------------------------------|--------------------------------------------------------------------------------------|--|
| MNG24800  | 27                                            | с               | BLR/IK, F/EUT, IND           | EUTELSAT 3-70.5E, INSAT-EK74, INTERSPUTNIK-75E-Q                                     |  |
| MNG24800  | 31, 35                                        | с               | BLR/IK, CHN, F/EUT, IND, THA | APSTAR-4, EUTELSAT 3-70.5E, INSAT-EK74, INTERSPUTNIK-75E-Q, THAICOM-A2B, THAICOM-G1K |  |
| MOZ30700  | 2, 6, 10                                      | с               | USA                          | INTELSAT7 359E, INTELSAT8 359E, INTELSAT10 359E                                      |  |
| NGR11500  | 2, 4, 6, 8, 10, 12, 14,<br>16, 18, 20         | с               | USA                          | USASAT-26A                                                                           |  |
| NOR12000  | 1, 3, 5, 7, 9, 11, 13                         | с               | USA                          | INTELSAT7 359E, INTELSAT8 359E, INTELSAT10 359E                                      |  |
| NZL_100   | 2, 4, 6, 8, 10, 12, 14,<br>16, 18, 20, 22, 24 | с               | 1                            | SUPERBIRD-A2                                                                         |  |
| POL13200  | 28, 30, 32, 34, 36, 38,<br>40                 | с               | THA                          | THAICOM-C1                                                                           |  |
| POR_100   | 1, 3, 5, 7, 9, 11, 13, 15,<br>17, 19          | с               | USA                          | USASAT-26A                                                                           |  |
| RUS-4     | 26                                            | с               | J                            | N-SAT-110, N-SAT-110E                                                                |  |
| RUS-4     | 28                                            | с               | G, J, KOR                    | AM-SAT A4, KOREASAT-1, KOREASAT-2, N-SAT-110, N-SAT-110E                             |  |
| RUS-4     | 29                                            | с               | G, J, KOR                    | AM-SAT A4, KOREASAT-1, KOREASAT-2, N-SAT-110, N-SAT-110E                             |  |
| RUS-4     | 31, 35, 39                                    | с               | G                            | AM-SAT A4                                                                            |  |
| RUS-4     | 33, 37                                        | с               | G, J, KOR                    | AM-SAT A4, KOREASAT-1, KOREASAT-2, N-SAT-110, N-SAT-110E                             |  |
| SEN22200  | 23                                            | с               | USA                          | USASAT-26A                                                                           |  |
| S 13800   | 21, 23, 25                                    | с               | F/EUT                        | EUTELSAT 3-7E                                                                        |  |
| SEY00000  | 26, 28, 30, 32, 34, 36, 38, 40                | с               | F/EUT, PAK, UAE              | EMARSAT-IF, EUTELSAT 3-36E, EUTELSAT 3-48E, PAKSAT-2                                 |  |
| SOM31200  | 26                                            | с               | F/EUT, PAK                   | EUTELSAT 3-36E, PAKSAT-1, PAKSAT-2                                                   |  |
| SOM31200  | 28, 30, 32, 34, 36, 38,<br>40                 | с               | F/EUT, PAK                   | EUTELSAT 3-36E, PAKSAT-1, PAKSAT-2                                                   |  |
| SVK14401  | 7, 15, 23                                     | с               | F/EUT                        | EUTELSAT 3-12.5W                                                                     |  |
| SVK14402  | 18, 26                                        | с               | F/EUT                        | EUTELSAT 3-12.5W                                                                     |  |
| SVK14403  | 2, 22, 24                                     | с               | F/EUT                        | EUTELSAT 3-12.5W                                                                     |  |
| TGO22600  | 1, 3, 5, 7, 9, 11                             | с               | USA                          | INTELSAT7 330.5E, INTELSAT8 330.5E                                                   |  |
| TGO22600  | 13                                            | с               | E, USA                       | HISPASAT-1, INTELSAT7 330.5E, HISPASAT-2C3 KU, INTELSAT8 330.5E                      |  |
| TGO22600  | 15, 17, 19                                    | с               | Е                            | HISPASAT-1, HISPASAT-2C3 KU                                                          |  |
| TJK06900  | 26                                            | с               | F/EUT, PAK, UAE              | EMARSAT-1F, EUTELSAT 3-36E, EUTELSAT 3-48E, PAKSAT-1, PAKSAT-2                       |  |

| Beam name | Channels                        | Ref.<br>Table 1 | Affected administrations*         | Affected networks/beams/terrestrial stations*                                                                              |
|-----------|---------------------------------|-----------------|-----------------------------------|----------------------------------------------------------------------------------------------------------------------------|
| TJK06900  | 28, 30, 32, 34, 36, 38,<br>40   | с               | F/EUT, PAK, UAE                   | EMARSAT-1F, EUTELSAT 3-36E, EUTELSAT 3-48E, PAKSAT-1, PAKSAT-2                                                             |
| TKM06800  | 26                              | с               | F/EUT, HOL, IND, UAE              | EMARSAT-1F, EMARSAT-1G, EUTELSAT 3-48E, INSAT-EK48, NSS-8, PAKSAT-1, PAKSAT-2                                              |
| TKM06800  | 28                              | с               | F/EUT, HOL, IND, J, PAK, THA, UAE | EMARSAT-IF, EMARSAT-1G, EUTELSAT 3-48E, INSAT-EK48, JCSAT-3B, NSS-8, PAKSAT-1, PAKSAT-2, THAICOM-C1                        |
| TKM06800  | 30, 32, 34, 36, 38, 40          | с               | F/EUT, HOL, IND, J, KOR, THA, UAE | EMARSAT-1F, EMARSAT-1G, EUTELSAT 3-48E, INSAT-EK48, JCSAT-3B, KOREASAT-1, NSS-<br>8, PAKSAT-1, PAKSAT-2, SJC-1, THAICOM-C1 |
| TON21500  | 2, 6, 10, 14, 18, 20, 22,<br>24 | с               | USA                               | USASAT-14K                                                                                                                 |
| TUV00000  | 4, 8, 12                        | с               | USA                               | INTELSAT7 176E, INTELSAT8 176E                                                                                             |
| UAE27400  | 27                              | с               | F/EUT, HOL                        | EUTELSAT 3-48E, NSS-8                                                                                                      |
| UAE27400  | 31, 35, 39                      | с               | F/EUT, HOL, THA                   | EUTELSAT 3-48E, NSS-8, THAICOM-C1                                                                                          |
| ZWE13500  | 1, 3, 5, 7, 9, 11, 13           | с               | USA                               | INTELSAT7 359E, INTELSAT8 359E                                                                                             |

\* Administrations and corresponding networks/beams/terrestrial stations whose assignment(s) may receive interference from the beam shown in the left-hand column.

| SUP | COM5/328/2 | (B12/346/3) | (R6/410/37) |
|-----|------------|-------------|-------------|
|     |            |             |             |

TABLE 3

ADD COM5/328/6 (B12/346/4) (R6/410/38)

#### TABLE 3 (WRC-07)

#### Affecting administrations and corresponding networks/beams identified based on Notes 6 and 7 in § 11.2 of Article 11

| Beam name | Channels                       | Note | Affecting<br>administrations* | Affecting networks/beams*                                       |
|-----------|--------------------------------|------|-------------------------------|-----------------------------------------------------------------|
| AGL29500  | 1, 3, 5, 7, 9, 11, 13          | 7    | HOL, USA                      | INTELSAT7 338.5E, INTELSAT7 342E, INTELSAT8 338.5E              |
| AND34100  | 2, 6, 10, 12                   | 7    | HOL, USA                      | INTELSAT7 319.5E, INTELSAT8 319.5E, USASAT-26A INTELSAT8 328.5E |
| AND34100  | 14, 16, 18, 20                 | 7    | USA                           | USASAT-26A                                                      |
| ARM06400  | 26, 28, 30, 32, 34, 36, 38, 40 | 7    | J                             | JCSAT-3B                                                        |
| ARS34000  | 40                             | 7    | J                             | JCSAT-3A, JCSAT-3B                                              |
| ARS_100   | 26, 28, 30, 32, 34, 36, 38, 40 | 7    | J                             | JCSAT-3A, JCSAT-3B                                              |

| Beam name | Channels                       | Note | Affecting<br>administrations* | Affecting networks/beams*                                                         |
|-----------|--------------------------------|------|-------------------------------|-----------------------------------------------------------------------------------|
| AUSB_100  | 4, 8, 12                       | 7    | USA                           | INTELSAT7 174E                                                                    |
| AZE06400  | 25, 27, 29, 31, 33, 35, 37, 39 | 7    | J                             | JCSAT-3A, JCSAT-3B                                                                |
| BEN23300  | 1, 3, 5, 7, 9, 11, 13          | 7    | HOL, USA                      | INTELSAT7 338.5E, INTELSAT7 342E, INTELSAT8 338.5E                                |
| BFA10700  | 22, 24                         | 7    | Е                             | HISPASAT-1, HISPASAT-2C3 KU                                                       |
| BHR25500  | 25, 27, 29, 31, 33, 35, 37, 39 | 7    | J                             | JCSAT-3A, JCSAT-3B                                                                |
| COD_100   | 2, 4, 6, 8, 10, 12             | 7    | HOL, USA                      | INTELSAT7 338.5E, INTELSAT7 342E, INTELSAT8 338.5E                                |
| COG23500  | 1, 3, 5, 7, 9, 11, 13          | 7    | USA                           | INTELSAT7 342E                                                                    |
| COM20700  | 25, 27, 29, 31, 33, 35, 37, 39 | 7    | 1                             | JCSAT-3B                                                                          |
| CPV30100  | 2, 4, 6, 8, 10, 12             | 7    | USA                           | INTELSAT8 328.5E                                                                  |
| CTI23700  | 1, 3, 5, 7, 9, 11, 13          | 7    | HOL, USA                      | INTELSAT7 338.5E, INTELSAT7 342E, INTELSAT8 338.5E                                |
| CVA08300  | 1, 3, 5, 7, 9, 11              | 7    | USA                           | INTELSAT7 359E                                                                    |
| CYP08600  | 1, 3, 5, 7, 9, 11, 13          | 7    | USA                           | INTELSAT7 359E                                                                    |
| CZE14401  | 1,9                            | 7    | USA                           | INTELSAT7 342E                                                                    |
| CZE14403  | 2                              | 7    | USA                           | INTELSAT7 342E                                                                    |
| D 08700   | 1, 3, 5, 7, 9, 11, 13          | 7    | HOL, USA                      | INTELSAT7 338.5E, INTELSAT7 342E, INTELSAT8 338.5E                                |
| DNK090XR  | 29                             | 6    | JMC                           | JMC00005                                                                          |
| DNK090XR  | 33                             | 6    | GUY, JMC                      | GUY00302, JMC00005                                                                |
| DNK091XR  | 31, 35                         | 6    | GUY, JMC                      | GUY00302, JMC00005                                                                |
| DNK_100   | 1, 3, 5, 7, 9, 11, 13          | 7    | HOL, USA                      | INTELSAT7 338.5E, INTELSAT7 342E, INTELSAT8 338.5E                                |
| EGY02600  | 2, 6, 8, 10, 12                | 7    | USA                           | INTELSAT7 359E                                                                    |
| ERI09200  | 25, 27, 29, 31, 33, 35, 37, 39 | 7    | J                             | JCSAT-3B                                                                          |
| FJI19300  | 1, 3, 5, 7, 9, 11, 13          | 7    | HOL, USA                      | INTELSAT7 174E, INTELSAT7 177E, INTELSAT7 180E, INTELSAT7 183E, INTELSAT IBS 183E |
| F100      | 25, 27, 29, 31, 33, 35, 37, 39 | 7    | l                             | JCSAT-3A, JCSAT-3B                                                                |
| G 02700   | 2, 4, 6, 8, 10, 12             | 7    | USA                           | INTELSAT8 328.5E                                                                  |
| GAB26000  | 1, 3, 5, 7, 9, 11, 13          | 7    | USA                           | INTELSAT7 342E                                                                    |
| GMB30200  | 1, 3, 5, 7, 9, 11, 13          | 7    | HOL, USA                      | INTELSAT7 319.5E, INTELSAT8 319.5E, USASAT-26A, INTELSAT8 328.5E                  |
| GMB30200  | 15, 17, 19                     | 7    | USA                           | USASAT-26A                                                                        |
| GNB30400  | 22, 24                         | 7    | Е                             | HISPASAT-1, HISPASAT-2C3 KU                                                       |
| GRC10500  | 2, 4, 6, 8, 10, 12             | 7    | USA                           | INTELSAT7 359E                                                                    |
| GUI19200  | 2, 4, 6, 8, 10, 12             | 7    | HOL, USA                      | INTELSAT7 319.5E, INTELSAT8 319.5E, USASAT-26A, INTELSAT8 328.5E                  |

| Beam name | Channels                       | Note | Affecting<br>administrations* | Affecting networks/beams*                                        |
|-----------|--------------------------------|------|-------------------------------|------------------------------------------------------------------|
| GUI19200  | 14, 16, 18, 20                 | 7    | USA                           | USASAT-26A                                                       |
| HNG10601  | 3, 11                          | 7    | USA                           | INTELSAT7 342E                                                   |
| HNG10602  | 6                              | 7    | USA                           | INTELSAT7 342E                                                   |
| HNG10603  | 2                              | 7    | USA                           | INTELSAT7 342E                                                   |
| HRV14801  | 5, 13                          | 7    | USA                           | INTELSAT7 342E                                                   |
| HRV14802  | 10                             | 7    | USA                           | INTELSAT7 342E                                                   |
| HRV14803  | 2                              | 7    | USA                           | INTELSAT7 342E                                                   |
| IRL21100  | 1, 3, 5, 7, 9, 11, 13          | 7    | HOL, USA                      | INTELSAT7 319.5E, INTELSAT8 319.5E, USASAT-26A                   |
| IRL21100  | 15, 17, 19                     | 7    | USA                           | USASAT-26A                                                       |
| ISL04900  | 27                             | 6    | GUY                           | GUY00302                                                         |
| ISL04900  | 29, 39                         | 6    | JMC                           | JMC00005                                                         |
| ISL04900  | 31, 33, 35, 37                 | 6    | GUY, JMC                      | GUY00302, JMC00005                                               |
| KIR_100   | 1, 3, 5, 7, 9, 11, 13          | 7    | USA                           | INTELSAT7 174E, INTELSAT7 177E, INTELSAT7 180E, INTELSAT8 174E   |
| KWT11300  | 26, 28, 30, 32, 34, 36, 38, 40 | 7    | J                             | JCSAT-3A, JCSAT-3B                                               |
| LBR24400  | 1, 5, 7, 9, 11, 13             | 7    | USA                           | INTELSAT8 328.5E                                                 |
| LBY_100   | 2, 4, 6, 8, 10, 12             | 7    | HOL, USA                      | INTELSAT7 338.5E, INTELSAT7 342E, INTELSAT8 338.5E               |
| LSO30500  | 1, 3, 5, 7, 9, 11, 13          | 7    | USA                           | INTELSAT7 359E                                                   |
| MAU_100   | 26, 28, 30, 32, 34, 36, 38, 40 | 7    | J                             | JCSAT-3A, JCSAT-3B                                               |
| MLI_100   | 1, 3, 5, 7, 9, 11, 13          | 7    | HOL, USA                      | INTELSAT7 338.5E, INTELSAT7 342E, INTELSAT8 338.5E               |
| MNG24800  | 27                             | 7    | J                             | JCSAT-3A, JCSAT-3B, JCSAT-1R, SUPERBIRD-C                        |
| MNG24800  | 29, 31, 33, 35, 37, 39         | 7    | CHN, J, THA                   | JCSAT-3A, JCSAT-3B, APSTAR-4, JCSAT-1R, THAICOM-A2B, SUPERBIRD-C |
| MOZ30700  | 2, 6, 10, 12                   | 7    | USA                           | INTELSAT7 359E                                                   |
| MRC20900  | 1, 3, 5, 7, 9, 11, 13          | 7    | HOL, USA                      | INTELSAT7 338.5E, INTELSAT7 342E, INTELSAT8 338.5E               |
| MTN_100   | 22, 24, 26                     | 7    | USA                           | USASAT-26A                                                       |
| MWI30800  | 2, 4, 6, 8, 10, 12             | 7    | USA                           | INTELSAT7 359E                                                   |
| NGR11500  | 2, 4, 6, 8, 10, 12             | 7    | HOL, USA                      | INTELSAT7 319.5E, INTELSAT8 319.5E, USASAT-26A, INTELSAT8 328.5E |
| NGR11500  | 14, 16, 18, 20                 | 7    | USA                           | USASAT-26A                                                       |
| NOR12000  | 1, 3, 5, 7, 9, 11, 13          | 7    | USA                           | INTELSAT7 359E                                                   |
| OMA12300  | 26, 28, 30, 32, 34, 36, 38, 40 | 7    | J                             | JCSAT-3A, JCSAT-3B                                               |
| POR_100   | 1, 3, 5, 7, 9, 11, 13          | 7    | HOL, USA                      | INTELSAT7 319.5E, INTELSAT8 319.5E, USASAT-26A, INTELSAT8 328.5E |

| Beam name | Channels                       | Note | Affecting<br>administrations* | Affecting networks/beams*                                                         |
|-----------|--------------------------------|------|-------------------------------|-----------------------------------------------------------------------------------|
| POR_100   | 15, 17, 19                     | 7    | USA                           | USASAT-26A                                                                        |
| RUS-4     | 25                             | 7    | J                             | JCSAT-3A, JCSAT-3B, JCSAT-1R, SUPERBIRD-C                                         |
| RUS-4     | 26, 27                         | 7    | J                             | JCSAT-3A, JCSAT-3B, JCSAT-1R, SUPERBIRD-C                                         |
| RUS-4     | 28, 29                         | 7    | J, KOR                        | JCSAT-3A, JCSAT-3B, JCSAT-1R, SUPERBIRD-C, KOREASAT-1, KOREASAT-2                 |
| RUS-4     | 31, 33, 35, 37, 39             | 7    | J, KOR                        | JCSAT-3A, JCSAT-3B, JCSAT-1R, SUPERBIRD-C, KOREASAT-1, KOREASAT-2                 |
| SEN22200  | 23, 25                         | 7    | USA                           | USASAT-26A                                                                        |
| SEY00000  | 26, 28, 30, 32, 34, 36, 38, 40 | 7    | J                             | JCSAT-3A, JCSAT-3B                                                                |
| SMO05700  | 1, 3, 5, 7, 9, 11, 13          | 7    | HOL, USA                      | INTELSAT7 174E, INTELSAT7 177E, INTELSAT7 180E, INTELSAT7 183E, INTELSAT IBS 183E |
| SMR31100  | 1, 3, 5, 7, 9, 11, 13          | 7    | HOL, USA                      | INTELSAT7 319.5E, INTELSAT8 319.5E, USASAT-26A, INTELSAT8 328.5E                  |
| SMR31100  | 15, 17, 19                     | 7    | USA                           | USASAT-26A                                                                        |
| SOM31200  | 26, 28, 30, 32, 34, 36, 38, 40 | 7    | J                             | JCSAT-3A, JCSAT-3B                                                                |
| SRL25900  | 27                             | 6    | GUY                           | GUY00302                                                                          |
| SRL25900  | 29, 39                         | 6    | JMC                           | JMC00005                                                                          |
| SRL25900  | 31, 33, 35, 37                 | 6    | GUY, JMC                      | GUY00302, JMC00005                                                                |
| STP24100  | 2, 4, 6, 8, 10, 12             | 7    | USA                           | INTELSAT7 359E                                                                    |
| SUI14000  | 2, 4, 6, 8, 10, 12             | 7    | HOL, USA                      | INTELSAT7 338.5E, INTELSAT7 342E, INTELSAT8 338.5E                                |
| SVK14401  | 7                              | 7    | USA                           | INTELSAT7 342E                                                                    |
| SVK14403  | 2                              | 7    | USA                           | INTELSAT7 342E                                                                    |
| SWZ31300  | 1, 3, 5, 7, 9, 11, 13          | 7    | USA                           | INTELSAT7 359E                                                                    |
| TGO22600  | 1, 3, 5, 7, 9, 11              | 7    | USA                           | INTELSAT8 328.5E                                                                  |
| TGO22600  | 13                             | 7    | E, USA                        | INTELSAT8 328.5E, HISPASAT-2C3 KU                                                 |
| TGO22600  | 15, 17, 19                     | 7    | Е                             | HISPASAT-1, HISPASAT-2C3 KU                                                       |
| TJK06900  | 26, 28, 30, 32, 34, 36, 38, 40 | 7    | J                             | JCSAT-3A, JCSAT-3B, JCSAT-1R                                                      |
| TKM06800  | 26, 28, 30, 32, 34, 36, 38, 40 | 7    | J                             | JCSAT-3A, JCSAT-3B                                                                |
| TON21500  | 2, 4, 6, 8, 10, 12             | 7    | USA                           | INTELSAT7 174E, INTELSAT7 177E, INTELSAT7 180E, INTELSAT8 174E                    |
| TUV00000  | 2, 4, 6, 8, 10, 12             | 7    | USA                           | INTELSAT7 174E, INTELSAT7 177E, INTELSAT7 180E, INTELSAT8 174E                    |
| UAE27400  | 25, 27, 29, 31, 33, 35, 37, 39 | 7    | J                             | JCSAT-3A, JCSAT-3B                                                                |
| ZWE13500  | 1, 3, 5, 7, 9, 11, 13          | 7    | USA                           | INTELSAT7 359E                                                                    |

\* Administrations and corresponding networks/beams whose assignment(s) may cause interference to the beam shown in the left-hand column.

SUP COM5/328/3 (B12/346/5) (R6/410/39) TABLE 4

ADD COM5/328/7 (B12/346/6) (R6/410/40)

#### TABLE 4 (WRC-07)

#### Affecting administrations and corresponding terrestrial stations identified based on Note 8 in § 11.2 of Article 11

| Beam name | Channels                               | Affecting administrations* | Affecting terrestrial stations* |
|-----------|----------------------------------------|----------------------------|---------------------------------|
| EGY02600  | 2                                      | ISR                        | HERZILIYA                       |
| F 09300   | 24, 26                                 | SUI                        | GENEVE STUDIO C VOGT            |
| I 08200   | 38, 40                                 | AUT                        | EHRWALD                         |
| JOR22400  | 2                                      | ISR                        | HERZILIYA, JERUSALEM            |
| RUS-4     | 25, 26, 27, 28, 29, 31, 33, 35, 37, 39 | J <sup>1</sup>             |                                 |

\* Administrations and corresponding terrestrial stations whose assignment(s) may cause interference to the beam shown in the left-hand column.

<sup>1</sup> The identification of this administration is based on its typical terrestrial station assignments as recorded in the Master Register.

| SUP | COM5/328/4 | (B12/346/7) | (R6/410/41) |
|-----|------------|-------------|-------------|
|     | TABLE 6A   |             |             |

ADD COM5/328/8 (B12/346/8) (R6/410/42)

#### TABLE 6A (WRC-07)

#### Basic characteristics of the Regions 1 and 3 Plan (sorted by administration)

| 1      | 2        | 3        | 4     |         |                    | 5                      |                  | 6             | 7      | 8                   |                 | 9                 |       | 1     | .0      | 11       | 12          | 13                               | 14    | 15     | 16      |
|--------|----------|----------|-------|---------|--------------------|------------------------|------------------|---------------|--------|---------------------|-----------------|-------------------|-------|-------|---------|----------|-------------|----------------------------------|-------|--------|---------|
| Admin  | Boom     | Orbital  | Bores | sight - |                    | e station<br>haracteri |                  | Space station | Shaped | Space st<br>antenna |                 | Earth st<br>anten |       | Polar | ization |          | Designation | Identity of the                  | Group |        |         |
| symbol |          | position | Long. | Lat.    | Ma-<br>jor<br>axis | Minor<br>axis          | Orien-<br>tation | antenna code  | beam   | Co-polar            | Cross-<br>polar | Code              | Gain  | Туре  | Angle   | e.ı.r.p. | of emission | Identity of the<br>space station | code  | Status | Remarks |
| AFG    | AFG100   | 50.00    | 65.88 | 33.86   |                    |                        |                  | CB_TSS_AFGA   |        | 42.71               |                 | MODRES            | 35.50 | CL    |         | 58.4     | 27M0G7W     |                                  |       | Р      |         |
| AFS    | AFS02100 | 4.80     | 24.50 | -28.00  | 3.13               | 1.68                   | 27.00            | R13TSS        |        | 37.24               |                 | MODRES            | 35.50 | CL    |         | 59.1     | 27M0G7W     |                                  |       | Р      |         |
| AGL    | AGL29500 | -24.80   | 16.06 | -12.45  | 2.42               | 1.88                   | 77.88            | R13TSS        |        | 37.87               |                 | MODRES            | 35.50 | CL    |         | 59.1     | 27M0G7W     |                                  |       | Р      | 7       |

245

| 1                | 2                      | 3                   | 4      |        |                    | 5                      |                  | 6                             | 7              | 8                   |                 | 9                 |       | 1     | 10      | 11       | 12                         | 13                               | 14            | 15     | 16      |
|------------------|------------------------|---------------------|--------|--------|--------------------|------------------------|------------------|-------------------------------|----------------|---------------------|-----------------|-------------------|-------|-------|---------|----------|----------------------------|----------------------------------|---------------|--------|---------|
|                  |                        |                     | Bores  | sight  |                    | e station<br>haracteri |                  |                               |                | Space st<br>antenna |                 | Earth st<br>anten |       | Polar | ization |          |                            |                                  |               |        |         |
| Admin.<br>symbol | Beam<br>identification | Orbital<br>position | Long.  | Lat.   | Ma-<br>jor<br>axis | Minor<br>axis          | Orien-<br>tation | Space station<br>antenna code | Shaped<br>beam | Co-polar            | Cross-<br>polar | Code              | Gain  | Туре  | Angle   | e.i.r.p. | Designation<br>of emission | Identity of the<br>space station | Group<br>code | Status | Remarks |
| ALB              | ALB29600               | 62.00               | 20.04  | 41.23  | 0.60               | 0.60                   | 61.32            | R13TSS                        |                | 48.88               |                 | MODRES            | 35.50 | CL    |         | 58.9     | 27M0G7W                    |                                  |               | Р      |         |
| ALG              | ALG100                 | -24.80              | 1.86   | 27.60  |                    | 1                      |                  | CB_TSS_ALGA                   |                | 39.59               |                 | MODRES            | 35.50 | CL    |         | 54.5     | 27M0G7W                    |                                  |               | Р      |         |
| AND              | AND34100               | -37.00              | 1.60   | 42.50  | 0.60               | 0.60                   | 0.00             | R13TSS                        |                | 48.88               |                 | MODRES            | 35.50 | CL    |         | 56.5     | 27M0G7W                    |                                  |               | Р      | 7       |
| ARM              | ARM06400               | 22.80               | 44.99  | 39.95  | 0.73               | 0.60                   | 148.17           | R13TSS                        |                | 48.02               |                 | MODRES            | 35.50 | CR    |         | 58.9     | 27M0G7W                    |                                  |               | Р      | 7       |
| ARS              | ARS_100                | 17.00               | 44.72  | 23.76  |                    |                        |                  | CB_TSS_ARSA                   |                | 37.81               |                 | MODRES            | 35.50 | CL    |         | 57.7     | 27M0G7W                    |                                  | 54            | Р      | 7       |
| ARS              | ARS34000               | 17.00               | 52.30  | 24.80  | 2.68               | 0.70                   | 143.00           | R13TSS                        |                | 41.71               |                 | MODRES            | 35.50 | CL    |         | 59.2     | 27M0G7W                    |                                  | 54            | Р      | 5, 7    |
| AUS              | AUS00400               | 152.00              | 123.00 | -24.20 | 3.06               | 2.17                   | 102.00           | R13TSS                        |                | 36.22               |                 | MODRES            | 35.50 | CR    |         | 58.2     | 27M0G7W                    |                                  | 30            | Р      |         |
| AUS              | AUS0040A               | 152.00              | 96.83  | -12.19 | 0.60               | 0.60                   | 0.00             | R13TSS                        |                | 48.88               |                 | MODRES            | 35.50 | CR    |         | 58.9     | 27M0G7W                    |                                  | 30            | Р      |         |
| AUS              | AUS0040B               | 152.00              | 105.69 | -10.45 | 0.60               | 0.60                   | 0.00             | R13TSS                        |                | 48.88               |                 | MODRES            | 35.50 | CR    |         | 58.9     | 27M0G7W                    |                                  | 30            | Р      |         |
| AUS              | AUS0040C               | 152.00              | 110.52 | -66.28 | 0.60               | 0.60                   | 0.00             | R13TSS                        |                | 48.88               |                 | MODRES            | 35.50 | CR    |         | 58.9     | 27M0G7W                    |                                  | 30            | Р      |         |
| AUS              | AUS00500               | 152.00              | 133.90 | -18.40 | 2.82               | 1.74                   | 105.00           | R13TSS                        |                | 37.53               |                 | MODRES            | 35.50 | CL    |         | 59.4     | 27M0G7W                    |                                  |               | Р      |         |
| AUS              | AUS00600               | 152.00              | 136.60 | -30.90 | 2.41               | 1.52                   | 161.00           | R13TSS                        |                | 38.80               |                 | MODRES            | 35.50 | CL    |         | 58.4     | 27M0G7W                    |                                  |               | Р      |         |
| AUS              | AUS00700               | 164.00              | 145.20 | -38.10 | 2.12               | 1.02                   | 147.00           | R13TSS                        |                | 41.09               |                 | MODRES            | 35.50 | CR    |         | 58.5     | 27M0G7W                    |                                  | 31            | Р      |         |
| AUS              | AUS0070A               | 164.00              | 158.94 | -54.50 | 0.60               | 0.60                   | 0.00             | R13TSS                        |                | 48.88               |                 | MODRES            | 35.50 | CR    |         | 58.9     | 27M0G7W                    |                                  | 31            | Р      |         |
| AUS              | AUS00800               | 164.00              | 145.90 | -21.70 | 3.62               | 1.63                   | 136.00           | R13TSS                        |                | 36.73               |                 | MODRES            | 35.50 | CL    |         | 58.8     | 27M0G7W                    |                                  |               | Р      |         |
| AUS              | AUS00900               | 164.00              | 147.50 | -32.10 | 2.31               | 1.43                   | 187.00           | R13TSS                        |                | 39.25               |                 | MODRES            | 35.50 | CR    |         | 59.3     | 27M0G7W                    |                                  | 32            | Р      |         |
| AUS              | AUS0090A               | 164.00              | 159.06 | -31.52 | 0.60               | 0.60                   | 0.00             | R13TSS                        |                | 48.88               |                 | MODRES            | 35.50 | CR    |         | 58.9     | 27M0G7W                    |                                  | 32            | Р      |         |
| AUS              | AUS0090B               | 164.00              | 167.93 | -29.02 | 0.60               | 0.60                   | 0.00             | R13TSS                        |                | 48.88               |                 | MODRES            | 35.50 | CR    |         | 58.9     | 27M0G7W                    |                                  | 32            | Р      |         |
| AUS              | AUSA_100               | 152.00              | 132.38 | -38.37 |                    |                        |                  | CB_TSS_AUSA                   |                | 48.88               |                 | MODRES            | 35.50 | CR    |         | 58.9     | 27M0G7W                    |                                  |               | Р      | 5       |
| AUS              | AUSB_100               | 164.00              | 132.38 | -38.37 |                    |                        |                  | CB_TSS_AUSB                   |                | 48.88               |                 | MODRES            | 35.50 | CL    |         | 58.9     | 27M0G7W                    |                                  |               | Р      | 7       |
| AUT              | AUT01600               | -18.80              | 10.31  | 49.47  | 1.82               | 0.92                   | 151.78           | MOD13FRTSS                    |                | 42.19               |                 | MODRES            | 35.50 | CR    |         | 59.1     | 27M0G7W                    |                                  |               | Р      |         |
| AZE              | AZE06400               | 23.20               | 47.47  | 40.14  | 0.93               | 0.60                   | 158.14           | R13TSS                        |                | 46.98               |                 | MODRES            | 35.50 | CL    |         | 58.9     | 27M0G7W                    |                                  |               | Р      | 5, 7    |
| BDI              | BDI27000               | 11.00               | 29.90  | -3.10  | 0.71               | 0.60                   | 80.00            | R13TSS                        |                | 48.15               |                 | MODRES            | 35.50 | CL    |         | 58.4     | 27M0G7W                    |                                  |               | Р      |         |
| BEL              | BEL01800               | 38.20               | 5.12   | 51.96  | 1.00               | 1.00                   | 24.53            | MOD13FRTSS                    |                | 44.45               |                 | MODRES            | 35.50 | CL    |         | 55.5     | 27M0G7W                    |                                  |               | Р      | 5       |
| BEN              | BEN23300               | -19.20              | 2.20   | 9.50   | 1.44               | 0.68                   | 97.00            | R13TSS                        |                | 44.54               |                 | MODRES            | 35.50 | CL    |         | 58.3     | 27M0G7W                    |                                  |               | Р      | 7       |
| BFA              | BFA10700               | -30.00              | -1.50  | 12.20  | 1.45               | 1.14                   | 29.00            | R13TSS                        |                | 42.26               |                 | MODRES            | 35.50 | CL    |         | 57.0     | 27M0G7W                    |                                  |               | Р      | 5, 7    |
| BGD              | BGD22000               | 74.00               | 90.30  | 23.60  | 1.46               | 0.84                   | 135.00           | R13TSS                        |                | 43.56               |                 | MODRES            | 35.50 | CR    |         | 58.7     | 27M0G7W                    |                                  |               | Р      |         |
| BHR              | BHR25500               | 34.00               | 50.50  | 26.10  | 0.60               | 0.60                   | 0.00             | MOD13FRTSS                    |                | 48.88               |                 | MODRES            | 35.50 | CR    |         | 54.5     | 27M0G7W                    |                                  |               | Р      | 5, 7    |
| BIH              | BIH14800               | 56.00               | 18.22  | 43.97  | 0.60               | 0.60                   | 90.00            | R13TSS                        |                | 48.88               |                 | MODRES            | 35.50 | CL    |         | 58.9     | 27M0G7W                    |                                  |               | Р      |         |
| BLR              | BLR06200               | 37.80               | 27.91  | 53.06  | 1.21               | 0.60                   | 11.47            | R13TSS                        |                | 45.83               |                 | MODRES            | 35.50 | CL    |         | 58.9     | 27M0G7W                    |                                  |               | Р      |         |
| BOT              | BOT29700               | -0.80               | 23.30  | -22.20 | 2.13               | 1.50                   | 36.00            | R13TSS                        |                | 39.40               |                 | MODRES            | 35.50 | CL    |         | 58.7     | 27M0G7W                    |                                  |               | Р      |         |
| BRM              | BRM29800               | 104.00              | 96.97  | 18.67  | 3.33               | 1.66                   | 91.58            | R13TSS                        |                | 37.04               |                 | MODRES            | 35.50 | CL    |         | 58.9     | 27M0G7W                    |                                  |               | Р      |         |
| BRU              | BRU33000               | 74.00               | 114.70 | 4.40   | 0.60               | 0.60                   | 0.00             | R13TSS                        |                | 48.88               |                 | MODRES            | 35.50 | CR    |         | 57.5     | 27M0G7W                    |                                  |               | Р      |         |
| BTN              | BTN03100               | 86.00               | 90.44  | 27.05  | 0.72               | 0.60                   | 175.47           | R13TSS                        |                | 48.11               |                 | MODRES            | 35.50 | CR    |         | 58.9     | 27M0G7W                    |                                  |               | Р      |         |
| BUL              | BUL02000               | -1.20               | 25.00  | 43.00  | 1.04               | 0.60                   | 165.00           | R13TSS                        |                | 46.50               |                 | MODRES            | 35.50 | CL    |         | 58.6     | 27M0G7W                    |                                  |               | Р      |         |
| CAF              | CAF25800               | -13.20              | 21.00  | 6.30   | 2.25               | 1.68                   | 31.00            | R13TSS                        |                | 38.67               |                 | MODRES            | 35.50 | CL    |         | 59.3     | 27M0G7W                    |                                  |               | Р      | 5       |

| 1      | 2              | 3        | 4      |        |                    | 5                        |                  | 6             | 7      | 8                   |                 | 9                 |       | 1      | .0      | 11       | 12          | 13              | 14    | 15     | 16      |
|--------|----------------|----------|--------|--------|--------------------|--------------------------|------------------|---------------|--------|---------------------|-----------------|-------------------|-------|--------|---------|----------|-------------|-----------------|-------|--------|---------|
| Admin. | Beam           | Orbital  | Bores  | ight   |                    | e station :<br>haracteri |                  | Space station | Shaped | Space st<br>antenna |                 | Earth st<br>anten |       | Polari | ization |          | Designation | Identity of the | Group |        |         |
| symbol | identification | position | Long.  | Lat.   | Ma-<br>jor<br>axis | Minor<br>axis            | Orien-<br>tation | antenna code  | beam   | Co-polar            | Cross-<br>polar | Code              | Gain  | Туре   | Angle   | e.i.r.p. | of emission | space station   | code  | Status | Remarks |
| CBG    | CBG29900       | 86.00    | 104.82 | 12.34  | 1.04               | 0.86                     | 9.45             | R13TSS        |        | 44.91               |                 | MODRES            | 35.50 | CR     |         | 59.3     | 27M0G7W     |                 |       | Р      |         |
| CHN    | CHN15500       | 62.00    | 88.18  | 31.20  | 3.03               | 1.24                     | 163.23           | R13TSS        |        | 38.69               |                 | MODRES            | 35.50 | CL     |         | 57.9     | 27M0G7W     |                 |       | Р      |         |
| CHN    | CHN15800       | 134.00   | 113.29 | 39.70  | 2.80               | 1.55                     | 35.44            | R13TSS        |        | 38.07               |                 | MODRES            | 35.50 | CR     |         | 57.0     | 27M0G7W     |                 |       | Р      |         |
| CHN    | CHN19000       | 122.00   | 114.17 | 23.32  | 0.91               | 0.60                     | 2.88             | MOD13FRTSS    |        | 47.08               |                 | MODRES            | 35.50 | CR     |         | 58.9     | 27M0G7W     |                 |       | Р      |         |
| CHN    | CHN20000       | 122.00   | 113.55 | 22.20  | 0.60               | 0.60                     | 0.00             | MOD13FRTSS    |        | 48.88               |                 | MODRES            | 35.50 | CL     |         | 57.0     | 27M0G7W     |                 |       | Р      |         |
| CHN    | CHNA_100       | 62.00    | 90.56  | 39.22  |                    |                          |                  | CB_TSS_CHNA   |        | 40.01               |                 | MODRES            | 35.50 | CR     |         | 58.5     | 27M0G7W     |                 |       | Р      |         |
| CHN    | CHNC_100       | 134.00   | 105.77 | 27.56  |                    |                          |                  | CB_TSS_CHNC   |        | 39.51               |                 | MODRES            | 35.50 | CL     |         | 57.1     | 27M0G7W     |                 |       | Р      |         |
| CHN    | CHNE_100       | 92.20    | 114.96 | 20.16  |                    |                          |                  | CB_TSS_CHNE   |        | 44.74               |                 | MODRES            | 35.50 | CL     |         | 59.4     | 27M0G7W     |                 |       | Р      |         |
| CHN    | CHNF_100       | 92.20    | 123.54 | 45.78  |                    |                          |                  | CB_TSS_CHNF   |        | 43.71               |                 | MODRES            | 35.50 | CR     |         | 60.4     | 27M0G7W     |                 |       | Р      |         |
| CLN    | CLN21900       | 50.00    | 80.60  | 7.70   | 1.18               | 0.60                     | 106.00           | R13TSS        |        | 45.95               |                 | MODRES            | 35.50 | CL     |         | 56.7     | 27M0G7W     |                 |       | Р      |         |
| CME    | CME30000       | -13.00   | 12.70  | 6.20   | 2.54               | 1.68                     | 87.00            | R13TSS        |        | 38.15               |                 | MODRES            | 35.50 | CR     |         | 58.5     | 27M0G7W     |                 |       | Р      | 5       |
| COD    | COD_100        | -19.20   | 21.85  | -3.40  |                    |                          |                  | CB_TSS_CODA   |        | 38.36               |                 | MODRES            | 35.50 | CR     |         | 59.7     | 27M0G7W     |                 |       | Р      | 7       |
| COG    | COG23500       | -13.20   | 14.60  | -0.70  | 2.02               | 1.18                     | 59.00            | R13TSS        |        | 40.67               |                 | MODRES            | 35.50 | CL     |         | 58.8     | 27M0G7W     |                 |       | Р      | 5, 7    |
| COM    | COM20700       | 29.00    | 44.10  | -12.10 | 0.76               | 0.60                     | 149.00           | R13TSS        |        | 47.86               |                 | MODRES            | 35.50 | CR     |         | 58.1     | 27M0G7W     |                 |       | Р      | 7       |
| CPV    | CPV30100       | -33.50   | -24.12 | 16.09  | 0.77               | 0.63                     | 94.46            | R13TSS        |        | 47.56               |                 | MODRES            | 35.50 | CL     |         | 57.2     | 27M0G7W     |                 |       | Р      | 5, 7    |
| СТІ    | CTI23700       | -24.80   | -5.78  | 7.19   | 1.50               | 1.26                     | 111.74           | R13TSS        |        | 41.67               |                 | MODRES            | 35.50 | CL     |         | 58.8     | 27M0G7W     |                 |       | Р      | 7       |
| CVA    | CVA08300       | -1.20    | 13.02  | 42.09  | 0.75               | 0.66                     | 20.53            | R13TSS        |        | 47.50               |                 | MODRES            | 35.50 | CR     |         | 60.2     | 27M0G7W     |                 |       | Р      | 5, 7    |
| CVA    | CVA08500       | -1.20    | 12.59  | 41.09  | 1.72               | 1.31                     | 144.13           | MOD13FRTSS    |        | 40.92               |                 | MODRES            | 35.50 | CR     |         | 56.5     | 27M0G7W     |                 |       | Р      |         |
| CYP    | CYP08600       | -1.20    | 33.45  | 35.12  | 0.60               | 0.60                     | 0.00             | MOD13FRTSS    |        | 48.88               |                 | MODRES            | 35.50 | CR     |         | 56.1     | 27M0G7W     |                 |       | Р      | 5, 7    |
| CZE    | CZE14401       | -12.80   | 16.77  | 46.78  | 1.71               | 0.89                     | 149.15           | MOD13FRTSS    |        | 42.64               |                 | MODRES            | 35.50 | CL     |         | 58.8     | 27M0G7W     |                 |       | Р      | 5, 7    |
| CZE    | CZE14402       | -12.80   | 16.77  | 46.78  | 1.71               | 0.89                     | 149.15           | MOD13FRTSS    |        | 42.64               |                 | MODRES            | 35.50 | CR     |         | 58.8     | 27M0G7W     |                 |       | Р      | 5       |
| CZE    | CZE14403       | -12.80   | 16.77  | 46.78  | 1.71               | 0.89                     | 149.15           | MOD13FRTSS    |        | 42.64               |                 | MODRES            | 35.50 | CR     |         | 58.8     | 27M0G7W     |                 | 37    | Р      | 5, 7    |
| D      | D 08700        | -18.80   | 10.31  | 49.47  | 1.82               | 0.92                     | 151.78           | MOD13FRTSS    |        | 42.19               |                 | MODRES            | 35.50 | CR     |         | 59.1     | 27M0G7W     |                 |       | Р      | 7       |
| ILD    | DJI09900       | 16.80    | 42.68  | 11.68  | 0.60               | 0.60                     | 90.00            | R13TSS        |        | 48.88               |                 | MODRES            | 35.50 | CL     |         | 57.5     | 27M0G7W     |                 |       | Р      |         |
| DNK    | DNK_100        | -25.20   | 2.92   | 59.62  |                    |                          |                  | CB_TSS_DNKA   |        | 48.88               |                 | MODRES            | 35.50 | CL     |         | 58.3     | 27M0G7W     |                 |       | Р      | 7       |
| DNK    | DNK090XR       | -33.50   | 13.27  | 60.86  | 1.99               | 0.63                     | 151.38           | MOD13FRTSS    |        | 43.48               |                 | MODRES            | 35.50 | CR     |         | 54.5     | 27M0G7W     |                 |       | Р      | 6       |
| DNK    | DNK091XR       | -33.50   | -15.16 | 63.67  | 1.56               | 0.60                     | 170.63           | MOD13FRTSS    |        | 44.73               |                 | MODRES            | 35.50 | CR     |         | 58.6     | 27M0G7W     |                 |       | Р      | 6       |
| E      | E100           | -30.00   | -9.40  | 34.15  |                    |                          |                  | CB_TSS_EA     |        | 44.79               |                 | MODRES            | 35.50 | CL     |         | 58.9     | 27M0G7W     |                 | 01    | Р      |         |
| E      | HISP33D1       | -30.00   | -4.00  | 39.00  |                    |                          |                  |               | COP    | 39.80               | 5.50            | MODRES            | 35.50 | CL     |         | 57.6     | 33M0G7W     | HISPASAT-1      | 01    | PE     |         |
| E      | HISP33D2       | -30.00   | -4.00  | 39.00  |                    |                          |                  |               | COP    | 39.80               | 5.50            | MODRES            | 32.50 | CL     |         | 57.6     | 33M0G7W     | HISPASAT-1      | 01    | PE     |         |
| E      | HISPA27D       | -30.00   | -4.00  | 39.00  |                    |                          |                  |               | COP    | 39.80               | 5.50            | MODRES            |       | CL     |         | 57.6     | 27M0G7W     | HISPASAT-1      | 01    | PE     |         |
| E      | HISPASA4       | -30.00   | -4.00  | 39.00  |                    |                          |                  |               | COP    | 39.80               | 5.50            | MODRES            |       | CL     |         | 57.6     | 27M0F8W     | HISPASAT-1      | 01    | PE     |         |
| EGY    | EGY02600       | -7.00    | 29.70  | 26.80  | 2.33               | 1.72                     | 136.00           | R13TSS        |        | 38.42               | 2.00            | MODRES            | 35.50 |        |         | 58.1     | 27M0G7W     |                 | 12    | P      | 7,8     |
| ERI    | ERI09200       | 22.80    | 39.41  | 14.98  | 1.67               | 0.95                     |                  | R13TSS        |        | 42.44               |                 | MODRES            | 35.50 |        |         | 58.9     | 27M0G7W     |                 |       | Р      | 7       |
| EST    | EST06100       | 44.50    | 25.06  | 58.60  | 0.77               | 0.60                     |                  | R13TSS        |        | 47.81               |                 | MODRES            |       | CR     |         | 58.7     | 27M0G7W     |                 |       | Р      |         |
| ETH    | ETH09200       | 36.00    | 40.29  | 8.95   | 2.87               | 2.16                     |                  | R13TSS        |        | 36.52               |                 | MODRES            | 35.50 | CL     |         | 58.7     | 27M0G7W     |                 |       | Р      |         |

| 1                | 2                      | 3                   | 4       |        |                    | 5                      |                  | 6                             | 7              | 8                   |                 | 9                 |       | 1     | 10      | 11       | 12                         | 13                               | 14            | 15     | 16      |
|------------------|------------------------|---------------------|---------|--------|--------------------|------------------------|------------------|-------------------------------|----------------|---------------------|-----------------|-------------------|-------|-------|---------|----------|----------------------------|----------------------------------|---------------|--------|---------|
|                  |                        |                     | Bores   | ight   |                    | e station<br>haracteri |                  | <b>a</b>                      |                | Space st<br>antenna |                 | Earth st<br>anten |       | Polar | ization |          |                            |                                  |               |        |         |
| Admin.<br>symbol | Beam<br>identification | Orbital<br>position | Long.   | Lat.   | Ma-<br>jor<br>axis | Minor<br>axis          | Orien-<br>tation | Space station<br>antenna code | Shaped<br>beam | Co-polar            | Cross-<br>polar | Code              | Gain  | Туре  | Angle   | e.i.r.p. | Designation<br>of emission | Identity of the<br>space station | Group<br>code | Status | Remarks |
| F                | F 09300                | -7.00               | 3.52    | 45.41  | 2.22               | 1.15                   | 159.34           | R13TSS                        |                | 40.39               |                 | MODRES            | 35.50 | CL    |         | 58.8     | 27M0G7W                    |                                  | 21            | Р      | 8       |
| F                | F100                   | -7.00               | 50.00   | -15.65 |                    |                        |                  | CB_TSS_FA                     |                | 48.88               |                 | MODRES            | 35.50 | CR    |         | 58.9     | 27M0G7W                    |                                  | 1             | Р      | 7       |
| F                | NCL10000               | 140.00              | 166.00  | -21.00 | 1.14               | 0.72                   | 146.00           | R13TSS                        |                | 45.30               |                 | MODRES            | 35.50 | CR    |         | 58.7     | 27M0G7W                    |                                  |               | Р      |         |
| F                | OCE10100               | -160.00             | -145.00 | -16.30 | 4.34               | 3.54                   | 4.00             | R13TSS                        |                | 32.58               |                 | MODRES            | 35.50 | CL    |         | 58.5     | 27M0G7W                    |                                  | 1             | Р      |         |
| F                | WAL10200               | 140.00              | -176.80 | -14.00 | 0.74               | 0.60                   | 29.00            | R13TSS                        |                | 47.97               |                 | MODRES            | 35.50 | CR    |         | 59.4     | 27M0G7W                    |                                  | 1             | Р      |         |
| FIN              | FIN10300               | 22.80               | 22.50   | 64.50  | 1.38               | 0.76                   | 171.00           | MOD13FRTSS                    |                | 44.24               |                 | MODRES            | 35.50 | CL    |         | 54.5     | 27M0G7W                    |                                  | 52            | Р      |         |
| FIN              | FIN10400               | 22.80               | 15.87   | 61.15  | 2.24               | 0.91                   | 16.70            | MOD13FRTSS                    |                | 41.37               |                 | MODRES            | 35.50 | CL    |         | 54.5     | 27M0G7W                    |                                  | 52            | Р      |         |
| FJI              | FJI19300               | -178.00             | 179.62  | -17.87 | 1.16               | 0.92                   | 155.22           | R13TSS                        | i              | 44.16               |                 | MODRES            | 35.50 | CR    |         | 58.7     | 27M0G7W                    |                                  | 1             | Р      | 7       |
| FSM              | FSM00000               | 158.00              | 151.90  | 5.48   | 5.15               | 1.57                   | 167.00           | R13TSS                        |                | 35.38               |                 | MODRES            | 35.50 | CR    |         | 58.9     | 27M0G7W                    |                                  |               | Р      | 5       |
| G                | G 02700                | -33.50              | -3.50   | 53.80  | 1.84               | 0.72                   | 142.00           | R13TSS                        |                | 43.23               |                 | MODRES            | 35.50 | CR    |         | 58.0     | 27M0G7W                    |                                  |               | Р      | 7       |
| GAB              | GAB26000               | -13.20              | 11.80   | -0.60  | 1.43               | 1.12                   | 64.00            | R13TSS                        |                | 42.40               |                 | MODRES            | 35.50 | CR    |         | 58.3     | 27M0G7W                    |                                  |               | Р      | 5,7     |
| GEO              | GEO06400               | 23.20               | 43.35   | 42.27  | 1.11               | 0.60                   | 161.21           | R13TSS                        |                | 46.23               |                 | MODRES            | 35.50 | CR    |         | 58.9     | 27M0G7W                    |                                  | 1             | Р      |         |
| GHA              | GHA10800               | -25.00              | -1.20   | 7.90   | 1.48               | 1.06                   | 102.00           | R13TSS                        |                | 42.49               |                 | MODRES            | 35.50 | CR    |         | 58.6     | 27M0G7W                    |                                  |               | Р      |         |
| GMB              | GMB30200               | -37.20              | -15.10  | 13.40  | 0.79               | 0.60                   | 4.00             | R13TSS                        |                | 47.69               |                 | MODRES            | 35.50 | CL    |         | 58.3     | 27M0G7W                    |                                  |               | Р      | 5, 7    |
| GNB              | GNB30400               | -30.00              | -15.00  | 12.00  | 0.90               | 0.60                   | 172.00           | R13TSS                        |                | 47.12               |                 | MODRES            | 35.50 | CL    |         | 58.1     | 27M0G7W                    |                                  |               | Р      | 5, 7    |
| GNE              | GNE30300               | -18.80              | 10.30   | 1.50   | 0.68               | 0.60                   | 10.00            | R13TSS                        |                | 48.34               |                 | MODRES            | 35.50 | CL    |         | 58.8     | 27M0G7W                    |                                  |               | Р      |         |
| GRC              | GRC10500               | -1.20               | 24.51   | 38.08  | 1.70               | 0.95                   | 152.97           | MOD13FRTSS                    |                | 42.40               |                 | MODRES            | 35.50 | CL    |         | 56.3     | 27M0G7W                    |                                  |               | Р      | 5, 7    |
| GUI              | GUI19200               | -37.00              | -11.00  | 10.20  | 1.58               | 1.04                   | 147.00           | R13TSS                        |                | 42.29               |                 | MODRES            | 35.50 | CR    |         | 58.4     | 27M0G7W                    |                                  |               | Р      | 5, 7    |
| HNG              | HNG10601               | -12.80              | 16.77   | 46.78  | 1.71               | 0.89                   | 149.15           | MOD13FRTSS                    |                | 42.64               |                 | MODRES            | 35.50 | CL    |         | 59.3     | 27M0G7W                    |                                  |               | Р      | 5,7     |
| HNG              | HNG10602               | -12.80              | 16.77   | 46.78  | 1.71               | 0.89                   | 149.15           | MOD13FRTSS                    |                | 42.64               |                 | MODRES            | 35.50 | CR    |         | 59.3     | 27M0G7W                    |                                  |               | Р      | 5, 7    |
| HNG              | HNG10603               | -12.80              | 16.77   | 46.78  | 1.71               | 0.89                   | 149.15           | MOD13FRTSS                    |                | 42.64               |                 | MODRES            | 35.50 | CR    |         | 59.3     | 27M0G7W                    |                                  | 37            | Р      | 5, 7    |
| HOL              | HOL21300               | 38.20               | 5.12    | 51.96  | 1.00               | 1.00                   | 24.53            | MOD13FRTSS                    |                | 44.45               |                 | MODRES            | 35.50 | CL    |         | 58.5     | 27M0G7W                    |                                  |               | Р      |         |
| HRV              | HRV14801               | -12.80              | 16.77   | 46.78  | 1.71               | 0.89                   | 149.15           | MOD13FRTSS                    |                | 42.64               |                 | MODRES            | 35.50 | CL    |         | 58.8     | 27M0G7W                    |                                  |               | Р      | 5, 7    |
| HRV              | HRV14802               | -12.80              | 16.77   | 46.78  | 1.71               | 0.89                   | 149.15           | MOD13FRTSS                    |                | 42.64               |                 | MODRES            | 35.50 | CR    |         | 58.8     | 27M0G7W                    |                                  |               | Р      | 5, 7    |
| HRV              | HRV14803               | -12.80              | 16.77   | 46.78  | 1.71               | 0.89                   | 149.15           | MOD13FRTSS                    |                | 42.64               |                 | MODRES            | 35.50 | CR    |         | 58.8     | 27M0G7W                    |                                  | 37            | Р      | 5, 7    |
| 1                | I 08200                | 9.00                | 12.67   | 40.74  | 1.99               | 1.35                   | 144.20           | R13TSS                        |                | 40.14               |                 | MODRES            | 35.50 | CR    |         | 54.5     | 27M0G7W                    |                                  | 1             | Р      | 5, 8    |
| IND              | IND03700               | 68.00               | 93.00   | 25.50  | 1.46               | 1.13                   | 40.00            | R13TSS                        |                | 42.27               |                 | MODRES            | 35.50 | CL    |         | 58.9     | 27M0G7W                    |                                  |               | Р      |         |
| IND              | IND04700               | 68.00               | 93.30   | 11.10  | 1.92               | 0.60                   | 96.00            | R13TSS                        |                | 43.83               |                 | MODRES            | 35.50 | CR    | ĺ       | 58.4     | 27M0G7W                    |                                  |               | Р      |         |
| IND              | INDA_100               | 55.80               | 76.16   | 14.72  |                    |                        |                  | CB_TSS_INDA                   |                | 45.66               |                 | MODRES            | 35.50 | CR    |         | 58.8     | 27M0G7W                    |                                  | 1             | Р      |         |
| IND              | INDB_100               | 55.80               | 83.43   | 24.22  |                    |                        |                  | CB_TSS_INDB                   |                | 43.15               |                 | MODRES            | 35.50 | CL    |         | 58.9     | 27M0G7W                    |                                  | 1             | Р      |         |
| IND              | INDD_100               | 68.00               | 74.37   | 29.16  |                    |                        |                  | CB_TSS_INDD                   |                | 41.80               |                 | MODRES            | 35.50 | CR    | i i     | 59.3     | 27M0G7W                    |                                  | 1             | Р      |         |
| INS              | INSA_100               | 80.20               | 108.82  | -0.73  |                    |                        |                  | CB_TSS_INSA                   | i              | 38.88               |                 | MODRES            | 35.50 | CR    | İ       | 59.2     | 27M0G7W                    |                                  | i –           | Р      |         |
| INS              | INSB_100               | 104.00              | 129.75  | -3.50  |                    |                        |                  | CB_TSS_INSB                   |                | 37.53               |                 | MODRES            | 35.50 | CL    | İ       | 58.8     | 27M0G7W                    |                                  |               | Р      |         |
| IRL              | IRL21100               | -37.20              | -8.25   | 53.22  | 0.72               | 0.60                   | 157.56           | R13TSS                        | i              | 48.08               |                 | MODRES            | 35.50 | CL    |         | 59.2     | 27M0G7W                    |                                  | 1             | Р      | 5, 7    |
| IRN              | IRN10900               | 34.00               | 54.20   | 32.40  | 3.82               | 1.82                   | 149.00           | R13TSS                        |                | 36.03               |                 | MODRES            | 35.50 | CL    |         | 57.8     | 27M0G7W                    |                                  |               | Р      |         |
| IRQ              | IRQ25600               | 50.00               | 43.78   | 33.28  | 1.74               | 1.23                   | 156.76           | R13TSS                        | l              | 41.14               |                 | MODRES            | 35.50 | CL    |         | 58.3     | 27M0G7W                    |                                  | 1             | Р      |         |

| 1      | 2              | 3        | 4       |        |                    | 5                      |                  | 6             | 7      | 8                  |                 | 9                 |       | 1     | 10      | 11       | 12          | 13              | 14    | 15     | 16      |
|--------|----------------|----------|---------|--------|--------------------|------------------------|------------------|---------------|--------|--------------------|-----------------|-------------------|-------|-------|---------|----------|-------------|-----------------|-------|--------|---------|
| Admin. | Beam           | Orbital  | Bores   | ight   |                    | e station<br>haracteri |                  | Space station | Shaped | Space s<br>antenna |                 | Earth st<br>anten |       | Polar | ization |          | Designation | Identity of the | Group |        |         |
| symbol | identification | position | Long.   | Lat.   | Ma-<br>jor<br>axis | Minor<br>axis          | Orien-<br>tation | antenna code  | beam   | Co-polar           | Cross-<br>polar | Code              | Gain  | Туре  | Angle   | e.i.r.p. | of emission | space station   | code  | Status | Remarks |
| ISL    | ISL04900       | -33.50   | -19.00  | 64.90  | 1.00               | 0.60                   | 177.00           | R13TSS        |        | 46.67              |                 | MODRES            | 35.50 | CL    |         | 60.8     | 27M0G7W     |                 |       | Р      | 5, 6    |
| ISL    | ISL05000       | -33.50   | -15.35  | 63.25  | 1.58               | 0.60                   | 169.00           | R13TSS        |        | 44.67              |                 | MODRES            | 35.50 | CR    |         | 57.3     | 27M0G7W     |                 |       | Р      | 5       |
| ISR    | ISR11000       | -4.00    | 34.95   | 31.32  | 0.73               | 0.60                   | 110.02           | R13TSS        |        | 48.01              |                 | MODRES            | 35.50 | CR    |         | 58.8     | 27M0G7W     |                 |       | Р      |         |
| J      | 000BS-3N       | 109.85   | 134.50  | 31.50  | 3.52               | 3.30                   | 68.00            | R13TSS        |        | 33.80              |                 | MODRES            | 35.50 | CR    |         | *        | 27M0F8W     | BS-3N           | 02    | PE     |         |
| J      | J 10985        | 109.85   | 134.50  | 31.50  | 3.52               | 3.30                   | 68.00            | R13TSS        |        | 33.80              |                 | MODRES            | 35.50 | CR    |         | *        | 34M5G7W     |                 | 02    | Р      |         |
| J      | J 11100        | 110.00   | 134.50  | 31.50  | 3.52               | 3.30                   | 68.00            | R13TSS        |        | 33.80              |                 | MODRES            | 35.50 | CR    |         | *        | 34M5G7W     |                 | 02    | Р      |         |
| J      | J 1110E        | 110.00   | 134.50  | 31.50  | 3.52               | 3.30                   | 68.00            | R13TSS        |        | 33.80              |                 | MODRES            | 35.50 | CR    |         | *        | 27M0F8W     | BS-3M           | 02    | PE     |         |
| JOR    | JOR22400       | 11.00    | 37.55   | 34.02  | 1.47               | 0.91                   | 73.16            | MOD13FRTSS    |        | 43.19              |                 | MODRES            | 35.50 | CL    |         | 55.5     | 27M0G7W     |                 |       | Р      | 8       |
| KAZ    | KAZ06600       | 56.40    | 65.73   | 46.40  | 4.58               | 1.76                   | 177.45           | R13TSS        |        | 35.38              |                 | MODRES            | 35.50 | CR    |         | 58.9     | 27M0G7W     |                 |       | Р      |         |
| KEN    | KEN24900       | -0.80    | 37.95   | 0.92   | 2.13               | 1.34                   | 98.35            | R13TSS        |        | 39.90              |                 | MODRES            | 35.50 | CL    |         | 58.7     | 27M0G7W     |                 |       | Р      |         |
| KGZ    | KGZ07000       | 50.00    | 73.91   | 41.32  | 1.47               | 0.64                   | 5.05             | R13TSS        |        | 44.75              |                 | MODRES            | 35.50 | CR    |         | 59.0     | 27M0G7W     |                 |       | Р      |         |
| KIR    | KIR_100        | 176.00   | -170.31 | -0.56  |                    |                        |                  | CB_TSS_KIRA   |        | 42.58              |                 | MODRES            | 35.50 | CL    |         | 58.9     | 27M0G7W     |                 |       | Р      | 5, 7    |
| KOR    | KO11201D       | 116.00   | 127.50  | 36.00  | 1.24               | 1.02                   | 168.00           | R13TSS        |        | 43.40              |                 | MODRES            | 38.43 | CL    |         | **       | 27M0G7W     | KOREASAT-1      | 03    | PE     |         |
| KOR    | KOR11200       | 116.00   | 127.50  | 36.00  | 1.24               | 1.02                   | 168.00           | R13TSS        |        | 43.80              |                 | MODRES            | 35.50 | CL    |         | ***      | 27M0G7W     |                 | 03    | Р      |         |
| KOR    | KOR11201       | 116.00   | 127.50  | 36.00  | 1.24               | 1.02                   | 168.00           | R13TSS        |        | 43.40              |                 | MODRES            | 38.43 | CL    |         | **       | 27M0F8W     | KOREASAT-1      | 03    | PE     |         |
| KRE    | KRE28600       | 140.00   | 128.45  | 40.32  | 1.63               | 0.68                   | 18.89            | R13TSS        |        | 44.00              |                 | MODRES            | 35.50 | CL    |         | 59.0     | 27M0G7W     |                 |       | Р      |         |
| KWT    | KWT11300       | 11.00    | 47.48   | 29.12  | 0.60               | 0.60                   | 90.00            | R13TSS        |        | 48.88              |                 | MODRES            | 35.50 | CR    |         | 58.2     | 27M0G7W     |                 |       | Р      | 7       |
| LAO    | LAO28400       | 122.20   | 103.71  | 18.17  | 1.87               | 1.03                   | 123.99           | MOD13FRTSS    |        | 41.60              |                 | MODRES            | 35.50 | CR    |         | 58.8     | 33M0G7W     |                 |       | Р      |         |
| LBN    | LBN27900       | 11.00    | 37.55   | 34.02  | 1.47               | 0.91                   | 73.16            | MOD13FRTSS    |        | 43.19              |                 | MODRES            | 35.50 | CR    |         | 55.5     | 27M0G7W     |                 |       | Р      |         |
| LBR    | LBR24400       | -33.50   | -9.30   | 6.60   | 1.22               | 0.70                   | 133.00           | R13TSS        |        | 45.13              |                 | MODRES            | 35.50 | CR    |         | 58.2     | 27M0G7W     |                 |       | Р      | 5, 7    |
| LBY    | LBY_100        | -24.80   | 17.62   | 26.55  |                    |                        |                  | CB_TSS_LBYA   |        | 40.30              |                 | MODRES            | 35.50 | CL    |         | 58.0     | 27M0G7W     |                 |       | Р      | 7       |
| LIE    | LIE25300       | -18.80   | 10.31   | 49.47  | 1.82               | 0.92                   | 151.78           | MOD13FRTSS    |        | 42.19              |                 | MODRES            | 35.50 | CL    |         | 59.1     | 27M0G7W     |                 |       | Р      |         |
| LSO    | LSO30500       | 4.80     | 27.80   | -29.80 | 0.66               | 0.60                   | 36.00            | R13TSS        |        | 48.47              |                 | MODRES            | 35.50 | CR    |         | 59.2     | 27M0G7W     |                 |       | Р      | 7       |
| LTU    | LTU06100       | 23.20    | 24.51   | 56.09  |                    | 1                      |                  | CB_TSS_LTUA   |        | 48.21              |                 | MODRES            | 35.50 | CL    |         | 56.9     | 27M0G7W     |                 | İ     | Р      |         |
| LUX    | LUX11400       | 28.20    | 5.21    | 49.20  | 0.60               | 0.60                   | 90.00            | R13TSS        |        | 48.88              |                 | MODRES            | 35.50 | CL    |         | 57.9     | 27M0G7W     | İ               | 09    | Р      |         |
| LVA    | LVA06100       | 23.20    | 24.51   | 56.09  |                    | 1                      |                  | CB_TSS_LVAA   |        | 48.21              |                 | MODRES            | 35.50 | CR    |         | 56.9     | 27M0G7W     |                 | i i   | Р      |         |
| MAU    | MAU_100        | 29.00    | 58.61   | -15.88 |                    | İ                      |                  | CB_TSS_MAUA   |        | 41.42              |                 | MODRES            | 35.50 | CL    |         | 59.0     | 27M0G7W     |                 | İ     | Р      | 5, 7    |
| мсо    | MCO11600       | 34.20    | 7.93    | 43.59  | 1.28               | 0.60                   | 21.73            | MOD13FRTSS    |        | 45.58              |                 | MODRES            | 35.50 | CL    |         | 58.6     | 27M0G7W     | İ               |       | Р      |         |
| MDA    | MDA06300       | 50.00    | 28.45   | 46.99  | 0.60               | 0.60                   | 90.00            | R13TSS        |        | 48.88              |                 | MODRES            | 35.50 | CR    |         | 58.9     | 27M0G7W     |                 |       | Р      | 5       |
| MDG    | MDG23600       | 29.00    | 46.60   | -18.80 | 2.72               | 1.14                   | 65.00            | R13TSS        |        | 39.53              |                 | MODRES            | 35.50 | CL    |         | 58.3     | 27M0G7W     |                 | l l   | Р      |         |
| MHL    | MHL00000       | 146.00   | 167.64  | 9.83   | 2.07               | 0.90                   | 157.42           | R13TSS        |        | 41.75              |                 | MODRES            | 35.50 | CR    |         | 59.0     | 27M0G7W     | İ               | l I   | Р      |         |
| MKD    | MKD14800       | 22.80    | 21.61   | 41.56  | 0.60               | 0.60                   | 90.00            | R13TSS        |        | 48.88              |                 | MODRES            | 35.50 | CR    |         | 58.9     | 27M0G7W     |                 |       | Р      |         |

AP30

<sup>\*</sup> Channel 1: 58.2 dBW, channels 3, 5, 7: 59.2 dBW, channels 9, 11, 13: 59.3 dBW, other channels: 59.4 dBW.

<sup>\*\*</sup> Channels 2, 4, 6: 63.6 dBW, channels 8, 10, 12: 63.7 dBW.

<sup>\*\*\*</sup> Channels 2, 4, 6: 59.0 dBW, other channels: 59.1 dBW.

| 1                | 2                      | 3                   | 4       |        |                    | 5                      |                  | 6                             | 7              | 8                   |                 | 9                 |       | 1     | 10      | 11       | 12                         | 13                               | 14            | 15     | 16      |
|------------------|------------------------|---------------------|---------|--------|--------------------|------------------------|------------------|-------------------------------|----------------|---------------------|-----------------|-------------------|-------|-------|---------|----------|----------------------------|----------------------------------|---------------|--------|---------|
|                  | Burn                   | 0.1/1               | Bores   | sight  |                    | e station<br>haracteri |                  | Same at the                   | 61 I           | Space st<br>antenna |                 | Earth st<br>anten |       | Polar | ization |          | Deduction                  | D. Constant                      | C             |        |         |
| Admin.<br>symbol | Beam<br>identification | Orbital<br>position | Long.   | Lat.   | Ma-<br>jor<br>axis | Minor<br>axis          | Orien-<br>tation | Space station<br>antenna code | Shaped<br>beam | Co-polar            | Cross-<br>polar | Code              | Gain  | Туре  | Angle   | e.i.r.p. | Designation<br>of emission | Identity of the<br>space station | Group<br>code | Status | Remarks |
| MLA              | MLA100                 | 91.50               | 108.05  | 4.00   |                    |                        |                  | CB_TSS_MLAA                   |                | 43.00               |                 | MODRES            | 35.50 | CR    |         | 58.4     | 27M0G7W                    | 1                                |               | Р      |         |
| MLD              | MLD30600               | 50.00               | 72.95   | 5.78   | 1.19               | 0.91                   | 104.53           | R13TSS                        |                | 44.09               |                 | MODRES            | 35.50 | CR    |         | 58.7     | 27M0G7W                    |                                  |               | Р      |         |
| MLI              | MLI_100                | -19.20              | -5.35   | 17.11  |                    |                        |                  | CB_TSS_MLIB                   |                | 41.21               |                 | MODRES            | 35.50 | CR    |         | 58.7     | 27M0G7W                    |                                  |               | Р      | 5, 7    |
| MLT              | MLT14700               | 22.80               | 14.40   | 35.90  | 0.60               | 0.60                   | 0.00             | R13TSS                        |                | 48.88               |                 | MODRES            | 35.50 | CR    |         | 56.0     | 27M0G7W                    |                                  |               | Р      |         |
| MNG              | MNG24800               | 74.00               | 102.20  | 46.60  | 3.60               | 1.13                   | 169.00           | R13TSS                        |                | 38.35               |                 | MODRES            | 35.50 | CR    |         | 59.0     | 27M0G7W                    |                                  |               | Р      | 5, 7    |
| MOZ              | MOZ30700               | -1.00               | 34.00   | -18.00 | 3.57               | 1.38                   | 55.00            | R13TSS                        |                | 37.52               |                 | MODRES            | 35.50 | CL    |         | 59.2     | 27M0G7W                    |                                  |               | Р      | 5, 7    |
| MRC              | MRC20900               | -25.20              | -8.95   | 28.98  | 3.56               | 1.23                   | 49.23            | R13TSS                        |                | 38.02               |                 | MODRES            | 35.50 | CR    |         | 54.9     | 27M0G7W                    |                                  |               | Р      | 7       |
| MTN              | MTN_100                | -36.80              | -10.52  | 19.66  |                    |                        |                  | CB_TSS_MTNA                   |                | 41.91               |                 | MODRES            | 35.50 | CR    |         | 55.5     | 27M0G7W                    |                                  |               | Р      | 7       |
| MWI              | MWI30800               | 4.80                | 33.79   | -13.25 | 1.56               | 0.70                   | 92.69            | R13TSS                        |                | 44.10               |                 | MODRES            | 35.50 | CR    |         | 59.2     | 27M0G7W                    |                                  |               | Р      | 7       |
| NGR              | NGR11500               | -37.20              | 7.63    | 17.01  | 2.20               | 1.80                   | 102.40           | R13TSS                        |                | 38.48               |                 | MODRES            | 35.50 | CL    |         | 59.5     | 27M0G7W                    |                                  |               | Р      | 5, 7    |
| NIG              | NIG11900               | -19.20              | 7.80    | 9.40   | 2.16               | 2.02                   | 45.00            | R13TSS                        |                | 38.05               |                 | MODRES            | 35.50 | CR    |         | 58.9     | 27M0G7W                    |                                  |               | Р      |         |
| NMB              | NMB02500               | -18.80              | 17.50   | -21.60 | 2.66               | 1.90                   | 48.00            | R13TSS                        |                | 37.41               |                 | MODRES            | 35.50 | CL    |         | 59.7     | 27M0G7W                    |                                  |               | Р      |         |
| NOR              | NOR12000               | -0.80               | 13.42   | 62.76  | 1.43               | 0.60                   | 19.61            | MOD13FRTSS                    |                | 45.10               |                 | MODRES            | 35.50 | CL    |         | 56.2     | 27M0G7W                    |                                  | 06            | Р      | 5, 7    |
| NOR              | NOR12100               | -0.80               | 18.00   | 60.23  | 1.67               | 0.83                   | 23.85            | R13TSS                        |                | 43.02               |                 | MODRES            | 35.50 | CL    |         | 57.8     | 27M0G7W                    |                                  | 06            | Р      |         |
| NPL              | NPL12200               | 50.00               | 83.70   | 28.30  | 1.72               | 0.60                   | 163.00           | R13TSS                        |                | 44.31               |                 | MODRES            | 35.50 | CR    |         | 59.6     | 27M0G7W                    |                                  |               | Р      |         |
| NRU              | NRU30900               | 134.00              | 167.00  | -0.50  | 0.60               | 0.60                   | 0.00             | R13TSS                        |                | 48.88               |                 | MODRES            | 35.50 | CL    |         | 57.5     | 27M0G7W                    |                                  |               | Р      |         |
| NZL              | NZL_100                | 158.00              | -170.68 | -19.72 |                    |                        |                  | CB_TSS_NZLA                   |                | 48.88               |                 | MODRES            | 35.50 | CL    |         | 59.6     | 27M0G7W                    |                                  |               | Р      | 5       |
| OMA              | OMA12300               | 17.20               | 55.60   | 21.00  | 1.88               | 1.02                   | 100.00           | R13TSS                        |                | 41.62               |                 | MODRES            | 35.50 | CR    |         | 58.3     | 27M0G7W                    |                                  |               | Р      | 7       |
| PAK              | PAK12700               | 38.20               | 69.60   | 29.50  | 2.30               | 2.16                   | 14.00            | R13TSS                        |                | 37.49               |                 | MODRES            | 35.50 | CR    |         | 58.9     | 27M0G7W                    |                                  |               | Р      |         |
| PHL              | PHL28500               | 98.00               | 121.30  | 11.10  | 3.46               | 1.76                   | 99.00            | R13TSS                        |                | 36.60               |                 | MODRES            | 35.50 | CL    |         | 58.7     | 27M0G7W                    |                                  |               | Р      |         |
| PLW              | PLW00000               | 140.00              | 132.98  | 5.51   | 1.30               | 0.60                   | 55.41            | R13TSS                        |                | 45.53               |                 | MODRES            | 35.50 | CR    |         | 58.8     | 27M0G7W                    |                                  |               | Р      |         |
| PNG              | PNG13100               | 134.00              | 148.07  | -6.65  | 3.13               | 2.30                   | 168.32           | MOD13FRTSS                    |                | 35.87               |                 | MODRES            | 35.50 | CR    |         | 54.5     | 27M0G7W                    |                                  |               | Р      |         |
| POL              | POL13200               | 50.00               | 20.07   | 51.86  | 1.20               | 0.69                   | 17.76            | R13TSS                        |                | 45.26               |                 | MODRES            | 35.50 | CL    |         | 59.2     | 27M0G7W                    |                                  |               | Р      | 5       |
| POR              | POR_100                | -37.00              | -15.92  | 37.65  |                    |                        |                  | CB_TSS_PORA                   |                | 47.17               |                 | MODRES            | 35.50 | CR    |         | 58.4     | 27M0G7W                    |                                  |               | Р      | 5, 7    |
| PSE              | YYY00000               | -13.20              | 34.99   | 31.86  | 0.60               | 0.60                   | 90.00            | R13TSS                        |                | 48.88               |                 | MODRES            | 35.50 | CL    |         | 58.9     | 27M0G7W                    |                                  |               | Р      | 3       |
| QAT              | QAT24700               | 20.00               | 51.38   | 25.26  | 0.60               | 0.60                   | 90.00            | R13TSS                        |                | 48.88               |                 | MODRES            | 35.50 | CL    |         | 54.5     | 27M0G7W                    |                                  |               | Р      |         |
| ROU              | ROU13600               | 50.00               | 25.12   | 45.75  | 1.17               | 0.73                   | 9.52             | R13TSS                        |                | 45.15               |                 | MODRES            | 35.50 | CR    |         | 58.9     | 27M0G7W                    |                                  |               | Р      |         |
| RRW              | RRW31000               | 11.00               | 30.00   | -2.10  | 0.66               | 0.60                   | 42.00            | R13TSS                        |                | 48.47               |                 | MODRES            | 35.50 | CL    |         | 59.8     | 27M0G7W                    |                                  |               | Р      |         |
| RUS              | RSTREA11               | 36.00               | 38.00   | 53.00  | 2.20               | 2.20                   | 0.00             | R13TSS                        |                | 37.70               |                 | MODRES            | 35.50 | CL    |         | 53.0     | 27M0F8W                    | RST-1                            | 05            | PE     |         |
| RUS              | RSTREA12               | 36.00               | 38.00   | 53.00  | 2.20               | 2.20                   | 0.00             | R13TSS                        |                | 37.70               |                 | MODRES            | 35.50 | CR    |         | 53.0     | 27M0F8W                    | RST-1                            | 05            | PE     |         |
| RUS              | RSTRED11               | 36.00               | 38.00   | 53.00  | 2.20               | 2.20                   | 0.00             | R13TSS                        |                | 37.70               |                 | MODRES            | 35.50 | CL    |         | 53.0     | 27M0G7W                    | RST-1                            | 05            | PE     |         |
| RUS              | RSTRED12               | 36.00               | 38.00   | 53.00  | 2.20               | 2.20                   | 0.00             | R13TSS                        |                | 37.70               |                 | MODRES            | 35.50 | CR    |         | 53.0     | 27M0G7W                    | RST-1                            | 05            | PE     |         |
| RUS              | RSTRSD11               | 36.00               | 38.00   | 53.00  | 2.20               | 2.20                   | 0.00             | R13TSS                        |                | 37.70               |                 | MODRES            | 35.50 | CL    |         | 53.0     | 27M0G7W                    | RST-1                            | 05            | Р      |         |
| RUS              | RSTRSD12               | 36.00               | 38.00   | 53.00  | 2.20               | 2.20                   | 0.00             | R13TSS                        |                | 37.70               |                 | MODRES            | 35.50 | CR    |         | 53.0     | 27M0G7W                    | RST-1                            | 05            | Р      |         |
| RUS              | RSTRSD13               | 36.00               | 38.00   | 53.00  | 2.20               | 2.20                   | 0.00             | R13TSS                        |                | 37.70               |                 | MODRES            | 39.02 | CL    |         | 53.0     | 27M0G7W                    | RST-1                            | 05            | Р      |         |
| RUS              | RSTRSD14               | 36.00               | 38.00   | 53.00  | 2.20               | 2.20                   | 0.00             | R13TSS                        |                | 37.70               |                 | MODRES            | 39.02 | CR    |         | 53.0     | 27M0G7W                    | RST-1                            | 05            | Р      |         |
| RUS              | RSTRSD21               | 56.00               | 65.00   | 63.00  | 2.20               | 2.20                   | 0.00             | R123FR                        |                | 37.70               |                 | MODRES            | 35.50 | CL    |         | 55.0     | 27M0G7W                    | RST-2                            | 14            | Р      |         |

| 1                | 2                      | 3                   | 4         |        | 5                                        |               |                  | 6                             | 7              | 8                             |                 | 9                        |       | 10           |       | 11       | 12                         | 13                               | 14            | 15     | 16      |
|------------------|------------------------|---------------------|-----------|--------|------------------------------------------|---------------|------------------|-------------------------------|----------------|-------------------------------|-----------------|--------------------------|-------|--------------|-------|----------|----------------------------|----------------------------------|---------------|--------|---------|
| Admin.<br>symbol | Beam<br>identification | Orbital<br>position | Boresight |        | Space station antenna<br>characteristics |               |                  | Canona stati                  | G              | Space station<br>antenna gain |                 | Earth station<br>antenna |       | Polarization |       |          | Deduction                  | The day of the                   | 6             |        |         |
|                  |                        |                     | Long.     | Lat.   | Ma-<br>jor<br>axis                       | Minor<br>axis | Orien-<br>tation | Space station<br>antenna code | Shaped<br>beam | Co-polar                      | Cross-<br>polar | Code                     | Gain  | Туре         | Angle | e.i.r.p. | Designation<br>of emission | Identity of the<br>space station | Group<br>code | Status | Remarks |
| RUS              | RSTRSD22               | 56.00               | 65.00     | 63.00  | 2.20                                     | 2.20          | 0.00             | R123FR                        |                | 37.70                         |                 | MODRES                   | 35.50 | CR           |       | 55.0     | 27M0G7W                    | RST-2                            | 14            | Р      |         |
| RUS              | RSTRSD31               | 86.00               | 97.00     | 62.00  | 2.20                                     | 2.20          | 0.00             | R13TSS                        |                | 37.70                         |                 | MODRES                   | 35.50 | CL           |       | 55.0     | 27M0G7W                    | RST-3                            | 33            | Р      |         |
| RUS              | RSTRSD32               | 86.00               | 97.00     | 62.00  | 2.20                                     | 2.20          | 0.00             | R13TSS                        |                | 37.70                         |                 | MODRES                   | 35.50 | CR           |       | 55.0     | 27M0G7W                    | RST-3                            | 33            | Р      |         |
| RUS              | RSTRSD51               | 140.00              | 158.00    | 56.00  | 2.20                                     | 2.20          | 0.00             | R13TSS                        |                | 37.70                         |                 | MODRES                   | 35.50 | CL           |       | 55.0     | 27M0G7W                    | RST-5                            | 35            | Р      |         |
| RUS              | RSTRSD52               | 140.00              | 158.00    | 56.00  | 2.20                                     | 2.20          | 0.00             | R13TSS                        |                | 37.70                         |                 | MODRES                   | 35.50 | CR           |       | 55.0     | 27M0G7W                    | RST-5                            | 35            | Р      |         |
| RUS              | RUS00401               | 110.00              | 128.73    | 54.30  | 4.25                                     | 2.02          | 156.81           | R13TSS                        |                | 35.11                         |                 | MODRES                   | 35.50 | CL           |       | 58.9     | 27M0G7W                    | RUS-4                            | 34            | Р      | 5, 7, 8 |
| RUS              | RUS00402               | 110.00              | 128.73    | 54.30  | 4.25                                     | 2.02          | 156.81           | R13TSS                        |                | 35.11                         |                 | MODRES                   | 35.50 | CR           |       | 58.9     | 27M0G7W                    | RUS-4                            | 34            | Р      | 5, 7, 8 |
| S                | S 13800                | 5.00                | 16.20     | 61.00  | 1.04                                     | 0.98          | 14.00            | R13TSS                        |                | 44.36                         |                 | MODRES                   | 35.50 | CL           |       | 55.6     | 27M0G7W                    |                                  | 04            | Р      | 5       |
| s                | S 13900                | 5.00                | 17.00     | 61.50  | 2.00                                     | 1.00          | 10.00            | R13TSS                        |                | 41.44                         |                 | MODRES                   | 35.50 | CL           |       | 61.1     | 27M0G7W                    |                                  | 04            | Р      |         |
| SCG*             | SCG14800               | -7.00               | 20.50     | 43.98  | 0.91                                     | 0.60          | 145.16           | R13TSS                        |                | 47.07                         |                 | MODRES                   | 35.50 | CR           |       | 58.9     | 27M0G7W                    |                                  |               | Р      |         |
| SDN              | SDN 100                | -7.00               | 30.24     | 13.53  |                                          |               |                  | CB TSS SDNA                   |                | 40.26                         |                 | MODRES                   | 35.50 | CR           |       | 59.4     | 27M0G7W                    |                                  |               | Р      |         |
| SEN              | SEN22200               | -37.00              | -14.40    | 13.80  | 1.46                                     | 1.04          | 139.00           | R13TSS                        |                | 42.63                         |                 | MODRES                   | 35.50 | CL           |       | 58.6     | 27M0G7W                    |                                  | 1             | Р      | 5, 7    |
| SEY              | SEY00000               | 42.50               | 51.86     | -7.23  | 2.43                                     | 1.04          | 27.51            | R13TSS                        |                | 40.44                         |                 | MODRES                   | 35.50 | CR           |       | 58.9     | 27M0G7W                    |                                  |               | Р      | 5,7     |
| SLM              | SLM00000               | 128.00              | 159.27    | -8.40  | 1.35                                     | 1.08          | 118.59           | R13TSS                        |                | 42.81                         |                 | MODRES                   | 35.50 | CL           |       | 58.9     | 27M0G7W                    |                                  | i             | Р      |         |
| SMO              | SMO05700               | -178.00             | -171.70   | -13.87 | 0.60                                     | 0.60          | 90.00            | R13TSS                        |                | 48.88                         |                 | MODRES                   | 35.50 | CR           |       | 58.6     | 27M0G7W                    |                                  |               | Р      | 7       |
| SMR              | SMR31100               | -36.80              | 12.60     | 43.70  | 0.60                                     | 0.60          | 0.00             | R13TSS                        |                | 48.88                         |                 | MODRES                   | 35.50 | CR           |       | 57.4     | 27M0G7W                    |                                  |               | Р      | 7       |
| SNG              | SNG15100               | 88.00               | 103.86    | 1.42   | 0.92                                     | 0.72          | 175.12           | R13TSS                        |                | 46.25                         |                 | MODRES                   | 35.50 | CL           |       | 58.5     | 27M0G7W                    |                                  |               | Р      |         |
| SOM              | SOM31200               | 37.80               | 45.16     | 7.11   | 3.31                                     | 1.51          | 65.48            | R13TSS                        |                | 37.46                         |                 | MODRES                   | 35.50 | CR           |       | 57.4     | 27M0G7W                    |                                  |               | Р      | 5, 7    |
| SRL              | SRL25900               | -33.50              | -11.80    | 8.60   | 0.78                                     | 0.68          | 114.00           | R13TSS                        |                | 47.20                         |                 | MODRES                   | 35.50 | CR           |       | 58.4     | 27M0G7W                    |                                  | 1             | Р      | 6       |
| STP              | STP24100               | -7.00               | 6.17      | 1.45   | 0.65                                     | 0.60          | 153.51           | R13TSS                        |                | 48.56                         |                 | MODRES                   | 35.50 | CR           |       | 56.4     | 27M0G7W                    |                                  |               | Р      | 7       |
| SUI              | SUI14000               | -18.80              | 10.31     | 49.47  | 1.82                                     | 0.92          | 151.78           | MOD13FRTSS                    |                | 42.19                         |                 | MODRES                   | 35.50 | CL           |       | 59.1     | 27M0G7W                    |                                  |               | Р      | 7       |
| SVK              | SVK14401               | -12.80              | 16.77     | 46.78  | 1.71                                     | 0.89          | 149.15           | MOD13FRTSS                    |                | 42.64                         |                 | MODRES                   | 35.50 | CL           |       | 59.3     | 27M0G7W                    | ĺ                                |               | Р      | 5,7     |
| SVK              | SVK14402               | -12.80              | 16.77     | 46.78  | 1.71                                     | 0.89          | 149.15           | MOD13FRTSS                    |                | 42.64                         |                 | MODRES                   | 35.50 | CR           |       | 59.3     | 27M0G7W                    |                                  |               | Р      | 5       |
| SVK              | SVK14403               | -12.80              | 16.77     | 46.78  | 1.71                                     | 0.89          | 149.15           | MOD13FRTSS                    |                | 42.64                         |                 | MODRES                   | 35.50 | CR           |       | 59.3     | 27M0G7W                    |                                  | 37            | Р      | 5, 7    |
| SVN              | SVN14800               | 33.80               | 15.01     | 46.18  | 0.60                                     | 0.60          | 90.00            | R13TSS                        |                | 48.88                         |                 | MODRES                   | 35.50 | CR           |       | 58.9     | 27M0G7W                    |                                  | 1             | Р      |         |
| SWZ              | SWZ31300               | 4.80                | 31.39     | -26.44 | 0.60                                     | 0.60          | 90.00            | R13TSS                        |                | 48.88                         |                 | MODRES                   | 35.50 | CL           |       | 57.9     | 27M0G7W                    |                                  | i             | Р      | 7       |
| SYR              | SYR22900               | 11.00               | 37.55     | 34.02  | 1.47                                     | 0.91          | 73.16            | MOD13FRTSS                    |                | 43.19                         |                 | MODRES                   | 35.50 | CL           |       | 55.5     | 27M0G7W                    |                                  | 53            | Р      |         |
| SYR              | SYR33900               | 11.00               | 37.60     | 34.20  | 1.32                                     | 0.88          | 74.00            | MOD13FRTSS                    |                | 43.80                         |                 | MODRES                   | 35.50 | CL           |       | 56.4     | 27M0G7W                    | İ                                | 53            | Р      |         |
| TCD              | TCD14300               | 17.00               | 18.36     | 15.47  | 3.23                                     | 2.05          | 82.89            | R13TSS                        |                | 36.23                         |                 | MODRES                   | 35.50 | CR           |       | 58.9     | 27M0G7W                    |                                  | İ 👘           | Р      |         |

<sup>\*</sup> Note by the Secretariat: This designation replaces the former designation "YUG" which was used previously as a three-letter code for the Administration of Serbia and Montenegro.

| 1                | 2                      | 3                   | 4         |        | 5                                        |               | 6                | 7               | 8      |                               | 9               |                          | 10    |              | 11    | 12       | 13          | 14              | 15            | 16     |         |
|------------------|------------------------|---------------------|-----------|--------|------------------------------------------|---------------|------------------|-----------------|--------|-------------------------------|-----------------|--------------------------|-------|--------------|-------|----------|-------------|-----------------|---------------|--------|---------|
| Admin.<br>symbol | Beam<br>identification | Orbital<br>position | Boresight |        | Space station antenna<br>characteristics |               |                  | - Space station | Shaped | Space station<br>antenna gain |                 | Earth station<br>antenna |       | Polarization |       |          | Designation | Identity of the | Crown         |        |         |
|                  |                        |                     | Long.     | Lat.   | Ma-<br>jor<br>axis                       | Minor<br>axis | Orien-<br>tation | antenna code    | beam   | Co-polar                      | Cross-<br>polar | Code                     | Gain  | Туре         | Angle | e.i.r.p. | of emission | space station   | Group<br>code | Status | Remarks |
| TGO              | TGO22600               | -30.00              | 0.72      | 8.61   | 1.12                                     | 0.60          | 109.54           | R13TSS          |        | 46.19                         |                 | MODRES                   | 35.50 | CR           |       | 58.5     | 27M0G7W     |                 |               | Р      | 5, 7    |
| THA              | THA14200               | 98.00               | 100.75    | 12.88  | 2.80                                     | 1.82          | 93.77            | R13TSS          |        | 37.37                         |                 | MODRES                   | 35.50 | CL           |       | 58.6     | 27M0G7W     |                 |               | Р      |         |
| TJK              | TJK06900               | 38.00               | 71.14     | 38.41  | 1.21                                     | 0.73          | 155.31           | R13TSS          |        | 45.00                         |                 | MODRES                   | 35.50 | CL           |       | 58.8     | 27M0G7W     |                 |               | Р      | 5, 7    |
| TKM              | TKM06800               | 50.00               | 59.24     | 38.83  | 2.26                                     | 1.02          | 166.64           | R13TSS          |        | 40.81                         |                 | MODRES                   | 35.50 | CR           |       | 58.9     | 27M0G7W     |                 |               | Р      | 5, 7    |
| TMP              | TMP00000               | 128.00              | 126.03    | -8.72  | 0.66                                     | 0.60          | 13.92            | R13TSS          |        | 48.50                         |                 | MODRES                   | 35.50 | CR           |       | 58.9     | 27M0G7W     |                 |               | Р      | 9       |
| TON              | TON21500               | 170.75              | -175.23   | -18.19 | 1.59                                     | 0.60          | 71.33            | R13TSS          |        | 44.64                         |                 | MODRES                   | 35.50 | CR           |       | 58.3     | 27M0G7W     |                 |               | Р      | 5, 7    |
| TUN              | TUN15000               | -25.20              | 9.50      | 33.50  | 1.88                                     | 0.72          | 135.00           | MOD13FRTSS      |        | 43.13                         |                 | MODRES                   | 35.50 | CR           |       | 57.3     | 27M0G7W     |                 | 55            | Р      |         |
| TUN              | TUN27200               | -25.20              | 2.10      | 31.75  | 3.41                                     | 1.81          | 179.18           | MOD13FRTSS      |        | 36.54                         |                 | MODRES                   | 35.50 | CR           |       | 55.5     | 27M0G7W     |                 | 55            | Р      | 4       |
| TUR              | TUR14500               | 42.00               | 34.95     | 39.09  | 3.18                                     | 0.99          | 0.79             | R13TSS          |        | 39.47                         |                 | MODRES                   | 35.50 | CL           |       | 58.8     | 27M0G7W     |                 | 36            | Р      |         |
| TUV              | TUV00000               | 176.00              | 177.61    | -7.11  | 0.94                                     | 0.60          | 137.58           | R13TSS          |        | 46.93                         |                 | MODRES                   | 35.50 | CR           |       | 58.9     | 27M0G7W     |                 |               | Р      | 5, 7    |
| TZA              | TZA22500               | 11.00               | 34.60     | -6.20  | 2.41                                     | 1.72          | 129.00           | R13TSS          |        | 38.27                         |                 | MODRES                   | 35.50 | CR           |       | 58.7     | 27M0G7W     |                 |               | Р      |         |
| UAE              | UAE27400               | 52.50               | 53.85     | 24.34  | 1.19                                     | 0.85          | 3.72             | R13TSS          |        | 44.39                         |                 | MODRES                   | 35.50 | CR           |       | 58.2     | 27M0G7W     |                 |               | Р      | 5, 7    |
| UGA              | UGA05100               | 17.00               | 32.20     | 1.04   | 1.50                                     | 1.02          | 68.73            | R13TSS          |        | 42.62                         |                 | MODRES                   | 35.50 | CL           |       | 58.2     | 27M0G7W     |                 |               | Р      |         |
| UKR              | UKR06300               | 38.20               | 31.74     | 48.22  | 2.29                                     | 0.96          | 177.78           | R13TSS          |        | 41.01                         |                 | MODRES                   | 35.50 | CR           |       | 58.9     | 27M0G7W     |                 |               | Р      |         |
| USA              | GUM33100               | 122.00              | 144.50    | 13.10  | 0.60                                     | 0.60          | 0.00             | R13TSS          |        | 48.88                         |                 | MODRES                   | 35.50 | CL           |       | 58.3     | 27M0G7W     |                 |               | Р      |         |
| USA              | MRA33200               | 121.80              | 145.90    | 16.90  | 1.20                                     | 0.60          | 76.00            | R13TSS          |        | 45.87                         |                 | MODRES                   | 35.50 | CR           |       | 58.5     | 27M0G7W     |                 |               | Р      |         |
| USA              | PLM33200               | 170.00              | -161.40   | 7.00   | 0.60                                     | 0.60          | 0.00             | R13TSS          |        | 48.88                         |                 | MODRES                   | 35.50 | CL           |       | 57.4     | 27M0G7W     |                 |               | Р      |         |
| USA              | USAA_100               | 170.00              | -170.51   | -12.72 |                                          |               |                  | CB_TSS_USAA     |        | 48.88                         |                 | MODRES                   | 35.50 | CL           |       | 56.1     | 27M0G7W     |                 |               | Р      |         |
| USA              | WAK33400               | 140.00              | 166.50    | 19.20  | 0.60                                     | 0.60          | 0.00             | R13TSS          |        | 48.88                         |                 | MODRES                   | 35.50 | CR           |       | 58.6     | 27M0G7W     |                 |               | Р      |         |
| UZB              | UZB07100               | 33.80               | 63.80     | 41.21  | 2.56                                     | 0.89          | 159.91           | R13TSS          |        | 40.84                         |                 | MODRES                   | 35.50 | CR           |       | 58.8     | 27M0G7W     |                 |               | Р      |         |
| VTN              | VTN32500               | 107.00              | 106.84    | 14.21  | 3.43                                     | 1.76          | 109.43           | R13TSS          |        | 36.65                         |                 | MODRES                   | 35.50 | CR           |       | 58.4     | 27M0G7W     |                 |               | Р      |         |
| VUT              | VUT12800               | 140.00              | 168.00    | -16.40 | 1.52                                     | 0.68          | 87.00            | R13TSS          |        | 44.30                         |                 | MODRES                   | 35.50 | CL           |       | 57.8     | 27M0G7W     |                 |               | Р      |         |
| YEM              | YEM100                 | 11.00               | 48.05     | 14.64  |                                          |               |                  | CB_TSS_YEMA     |        | 47.63                         |                 | MODRES                   | 35.50 | CL           |       | 54.9     | 27M0G7W     |                 |               | Р      |         |
| ZMB              | ZMB31400               | -0.80               | 27.50     | -13.10 | 2.38                                     | 1.48          | 39.00            | R13TSS          |        | 38.98                         |                 | MODRES                   | 35.50 | CR           |       | 58.7     | 27M0G7W     |                 |               | Р      |         |
| ZWE              | ZWE13500               | -0.80               | 29.60     | -18.80 | 1.46                                     | 1.36          | 37.00            | R13TSS          |        | 41.47                         |                 | MODRES                   | 35.50 | CR           |       | 59.2     | 27M0G7W     |                 |               | Р      | 5, 7    |

## ANNEX 1 (Rev.WRC-03)

# Limits for determining whether a service of an administration is affected by a proposed modification to the Region 2 Plan or by a proposed new or modified assignment in the Regions 1 and 3 List or when it is necessary under this Appendix to seek the agreement of any other administration<sup>25</sup>

MOD COM5/216/13 (B3/224/28) (R2/266/17)

# 7 Limits to the change in equivalent noise temperature to protect the fixed-satellite service (Earth-to-space) in Region 1 from modifications to the Region 2 Plan in the band 12.5-12.7 GHz

With respect to 4.2.3 *e*) of Article 4, an administration is considered as being affected if the proposed modification to the Region 2 Plan would result in:

- the value of  $\Delta T/T$  of its overlapping frequency assignments in the fixed-satellite service in Region 1 resulting from the proposed modification is greater than the value of  $\Delta T/T$  resulting from the assignment in the Region 2 Plan as of the date of entry into force of the Final Acts of the 1985 Conference; *and*
- the value of  $\Delta T/T$  of its overlapping frequency assignments in the fixed-satellite service in Region 1 resulting from the proposed modification exceeds 6%,

using the method of Appendix 8 (Case II). (WRC-07)

### ANNEX 4 (Rev.WRC-03)

Need for coordination of a transmitting space station in the fixed-satellite service or in the broadcasting-satellite service where this service is not subject to a Plan: in Region 2 (11.7-12.2 GHz) with respect to the Plan, the List or proposed new or modified assignments in the List for Regions 1 and 3; in Region 1 (12.5-12.7 GHz) and in Region 3 (12.2-12.7 GHz) with respect to the Plan or proposed modifications to the Plan in Region 2; in Region 3 (12.2-12.5 GHz) with respect to the Plan, List or proposed new or modified assignments in the List for Region 1

(See Article 7)

MOD COM5/216/14 (B3/224/29) (R2/266/18)

With respect to § 7.1 and 7.2 of Article 7, coordination of a transmitting space station in the fixedsatellite service (FSS) (space-to-Earth) of Region 2 or Region 3 is required when, under assumed free-space propagation conditions, the power flux-density over any portion of the service area of the overlapping frequency assignments in the BSS of an administration in Region 1 or Region 3 exceeds the following values: (WRC-07)

### ANNEX 5

### Technical data used in establishing the provisions and associated Plans and the Regions 1 and 3 List, which should be used for their application<sup>34</sup> (Rev.WRC-03)

MOD COM5/216/15 (B3/224/30) (R2/266/19)

3.7.1

• • •

In revising this Plan at WRC-97, the minimum receiving antenna diameter was such that the half-power beamwidth was 2.86°. (WRC-07)

• • •

MOD COM5/216/16 (B3/224/31) (R2/266/20)

(Figure 7bis – Cross-polar pattern)

3.7.2

. . .

$$G_{cross}(\phi) = G_{max} - 17 + C \left| \frac{\phi - \phi_0}{\phi_1 - \phi_0} \right| \qquad \text{for} \qquad \phi_0 \le \phi < \phi_1 \quad (\text{WRC-07})$$

• • •

# APPENDIX 30A (Rev.WRC-07)\*

# Provisions and associated Plans and List<sup>1</sup> for feeder links for the broadcasting-satellite service (11.7-12.5 GHz in Region 1, 12.2-12.7 GHz in Region 2 and 11.7-12.2 GHz in Region 3) in the frequency bands 14.5-14.8 GHz<sup>2</sup> and 17.3-18.1 GHz in Regions 1 and 3, and 17.3-17.8 GHz in Region 2 (WRC-03)

(See Articles 9 and 11) (WRC-03)

ARTICLE 2A (Rev.WRC-07)

# Use of the guardbands

MOD COM5/307/17 (B11/329/24) (R6/410/43)

2A.1 The use of the guardbands defined in § 3.1 and 4.1 of Annex 3 to provide space operation functions in accordance with No. **1.23** in support of the operation of geostationary-satellite networks for the broadcasting-satellite service (BSS) feeder link is not subject to the application of Section I of Article **9**.

2A.1.1 Coordination between assignments intended to provide the space operation functions and assignments of the BSS feeder link subject to a Plan shall be effected using the provisions of Article 7.

2A.1.2 Coordination among assignments intended to provide the space operation functions and services not subject to a Plan shall be effected using the provisions of Nos. **9.7**, **9.17**, **9.17A**, **9.18**, and the associated provisions of Section II of Article **9**, as appropriate.

2A.1.3 Coordination of modifications to the Region 2 feeder-link Plan or assignments to be included in the Regions 1 and 3 feeder-link List, with assignments intended to provide these functions shall be effected using  $\S$  4.1.1 *d*) of Article 4.

2A.1.4 Requests for the above-mentioned coordination shall be sent by the requesting administration to the Bureau, together with the appropriate information listed in Appendix **4**.

2A.2 Any assignment intended to provide these functions in support of a geostationarysatellite network for the BSS feeder link shall be notified under Article **11** and brought into use within the following time-limits: 2A.2.1 *a)* for the case where the associated BSS feeder-link assignments are contained in one of the initial Plans (Region 2 Plans incorporated in the Radio Regulations at WARC Orb-85 and Regions 1 and 3 Plan adopted at WRC-2000), within the regulatory time-limit referred to in § 4.1.3 or 4.2.6 of Article 4 from the date of receipt by the Bureau of the complete Appendix **4** data for those assignments intended to provide the space operation functions;

2A.2.2 b) for the case where the associated BSS feeder-link assignments have been submitted under § 4.1.3 or § 4.2.6 of Article 4 for entry in the Regions 1 and 3 List or a modification to the Region 2 Plan, within the regulatory time-limit referred to in § 4.1.3 or § 4.2.6 of Article 4 for those associated BSS feeder-link assignments;

2A.2.3 c) for the case where the associated BSS feeder-link assignments have already been brought into use in accordance with the Radio Regulations, within the regulatory time-limit referred to in § 4.1.3 and § 4.2.6 of Article 4 from the date of receipt by the Bureau of the complete Appendix 4 data for those assignments intended to provide these space operation functions.

# ARTICLE 4 (Rev.WRC-03)

# Procedures for modifications to the Region 2 feeder-link Plan or for additional uses in Regions 1 and 3

MOD COM5/307/18 (B11/329/25) (R6/410/44)

4.1.3 An administration, or one<sup>6</sup> acting on behalf of a group of named administrations, intending to include a new or modified assignment in the feeder-link List shall send to the Bureau, not earlier than eight years but preferably not later than two years before the date on which the assignment is to be brought into use, the relevant information listed in Appendix 4. An assignment in the feeder-link List shall lapse if it is not brought into use within eight years after the date of receipt by the Bureau of the relevant complete information. A proposed new or modified assignment not included in the List within eight years after the date of receipt by the Bureau of the relevant complete information<sup>7</sup> shall also lapse. (WRC-07)

MOD COM5/307/19 (B11/329/26) (R6/410/45)

4.1.5 The Bureau shall determine, on the basis of Annex 1, the administrations whose frequency assignments are considered to be affected. The Bureau shall publish<sup>9</sup>, in a Special Section of its International Frequency Information Circular (BR IFIC), the complete information received under 4.1.3, together with the names of the affected administrations, the corresponding fixed-satellite service networks, and the corresponding feeder-links to broadcasting-satellite service assignments, as appropriate. The Bureau shall immediately send a telegram/fax to the administration proposing the assignment, drawing its attention to the information contained in the relevant BR IFIC. (WRC-07)

#### MOD COM5/308/11 (B10/326/11) (R6/410/46)

MOD COM5/307/20 (B11/329/27) (R6/410/47)

4.1.6 The Bureau shall send a telegram/fax to the administrations listed in the Special Section of the BR IFIC, drawing their attention to the information it contains. (WRC-07)

MOD COM5/379/6 (B16/401/7)

4.1.11 If, in seeking agreement, an administration modifies its initial proposal, it shall again apply the provisions of § 4.1 and the subsequent procedure in cases where:

- the assignments of any other administration received by the Bureau in accordance with § 4.1.3 or § 4.2.6, or § 7.1 of Article 7, or No. 9.7 before this modified proposal is received under § 4.1.12; or
- the assignments of any other administration contained in the Plans or the Lists,

are considered as being affected and receive more interference as a result of the modifications than that produced by the initial proposal. (WRC-07)

MOD COM5/308/12 (B10/326/12) (R6/410/48)

MOD COM5/307/21 (B11/329/28) (R6/410/49)

4.2.6 An administration, or one<sup>16</sup> acting on behalf of a group of named administrations, intending to make a modification to the Region 2 feeder-link Plan shall send to the Bureau, not earlier than eight years but preferably not later than two years before the date on which the assignment is to be brought into use, the relevant information listed in Appendix 4. Modifications to that Plan shall lapse if the assignment is not brought into use within eight years after the date of receipt by the Bureau of the relevant complete information<sup>17</sup>. A request for a modification that has not been included in that Plan within eight years after the date of receipt by the Bureau of the relevant complete information<sup>17</sup> shall also lapse. (WRC-07)

<sup>&</sup>lt;sup>9</sup> If the payments are not received in accordance with the provisions of Council Decision 482, as amended, on the implementation of cost recovery for satellite network filings, the Bureau shall cancel the publication, after informing the administration concerned. The Bureau shall inform all administrations of such action and that the network specified in the publication in question no longer has to be taken into consideration by the Bureau and other administrations. The Bureau shall send a reminder to the notifying administration not later than two months prior to the deadline for the payment in accordance with the above-mentioned Council Decision 482 unless the payment has already been received. (WRC-07)

<sup>&</sup>lt;sup>10</sup> If the payments are not received in accordance with the provisions of Council Decision 482, as amended, on the implementation of cost recovery for satellite network filings, the Bureau shall cancel the publication, after informing the administration concerned. The Bureau shall inform all administrations of such action and that the network specified in the publication in question no longer has to be taken into consideration by the Bureau and other administrations. The Bureau shall send a reminder to the notifying administration not later than two months prior to the deadline for the payment in accordance with the above-mentioned Council Decision 482 unless the payment has already been received. (WRC-07)

MOD COM5/307/22 (B11/329/29) (R6/410/50)

4.2.8 The Bureau shall determine, on the basis of Annex 1, the administrations whose frequency assignments are considered to be affected within the meaning of § 4.2.2. The Bureau shall publish<sup>19</sup>, in a Special Section of its BR IFIC, the complete information received under § 4.2.6, together with the names of the affected administrations, the corresponding fixed-satellite service networks, and the corresponding feeder links to broadcasting-satellite service assignments, as appropriate. The Bureau shall immediately send a telegram/fax to the administration proposing the modification to the Region 2 feeder-link Plan, drawing its attention to the information contained in the relevant BR IFIC. (WRC-07)

MOD COM5/308/13 (B10/326/13) (R6/410/51)

MOD COM5/307/23 (B11/329/30) (R6/410/52)

4.2.9 The Bureau shall send a telegram/fax to the administrations listed in the Special Section of its BR IFIC, drawing their attention to the information it contains. (WRC-07)

MOD COM5/307/24 (B11/329/31) (R6/410/53)

4.2.10 An administration which considers that it should have been included in the publication referred to under § 4.2.8 above shall, within four months of the date of publication in the relevant BR IFIC, and giving the technical reasons for so doing, request the Bureau to include its name in the publication. The Bureau shall study this information on the basis of Annex 1 and shall inform both administrations of its conclusions. Should the Bureau agree to the administration's request, it shall publish an addendum to the publication under § 4.2.8. (WRC-07)

MOD COM5/308/14 (B10/326/14) (R6/410/54)

<sup>&</sup>lt;sup>19</sup> If the payments are not received in accordance with the provisions of Council Decision 482, as amended, on the implementation of cost recovery for satellite network filings, the Bureau shall cancel the publication, after informing the administration concerned. The Bureau shall inform all administrations of such action and that the network specified in the publication in question no longer has to be taken into consideration by the Bureau and other administrations. The Bureau shall send a reminder to the notifying administration not later than two months prior to the deadline for the payment in accordance with the above-mentioned Council Decision 482 unless the payment has already been received. (WRC-07)

 $<sup>^{20}</sup>$  If the payments are not received in accordance with the provisions of Council Decision 482, as amended, on the implementation of cost recovery for satellite network filings, the Bureau shall cancel the publication, after informing the administration concerned. The Bureau shall inform all administrations of such action and that the network specified in the publication in question no longer has to be taken into consideration by the Bureau and other administrations. The Bureau shall send a reminder to the notifying administration not later than two months prior to the deadline for the payment in accordance with the above-mentioned Council Decision 482 unless the payment has already been received. (WRC-07)

#### ARTICLE 5 (Rev.WRC-03)

# Coordination, notification, examination and recording in the Master International Frequency Register of frequency assignments to feeder-link transmitting earth stations and receiving space stations in the fixed-satellite service<sup>21, 21A</sup> (WRC-07)

ADD COM5/308/16 (B10/326/16) (R6/410/56)

<sup>21A</sup>If the payments are not received in accordance with the provisions of Council Decision 482, as amended, on the implementation of cost recovery for satellite network filings, the Bureau shall cancel the publication specified in § 5.1.10 and the corresponding entries in the Master Register under § 5.2.2, 5.2.2.1 or 5.2.2.2, as appropriate, and the corresponding entries included in the Plan on and after 3 June 2000 or in the List, as appropriate, after informing the administration concerned. The Bureau shall inform all administrations of such action. The Bureau shall send a reminder to the notifying administration not later than two months prior to the deadline for the payment in accordance with the above-mentioned Council Decision 482 unless the payment has already been received. See also Resolution **905** (WRC-07). (WRC-07)

MOD COM5/307/25 (B11/329/32) (R6/410/57)

5.2.2 When the Bureau reaches a favourable finding with respect to § 5.2.1 *a*), 5.2.1 *b*), 5.2.1 *c*) and 5.2.1 *f*), the frequency assignment of an administration shall be recorded in the Master Register. The date of receipt of the notice by the Bureau shall be entered in the Master Register. In relations between administrations all frequency assignments brought into use in conformity with the feeder-link Plan and recorded in the Master Register shall be considered to have the same status irrespective of the dates of receipt entered in the Master Register for such frequency assignments. (WRC-07)

MOD COM5/307/26 (B11/329/33) (R6/410/58)

5.2.2.1 When the Bureau reaches a favourable finding with respect to § 5.2.1 *a*), 5.2.1 *c*), 5.2.1 *d*) and 5.2.1 *f*), the frequency assignment shall be recorded in the Master Register. The date of receipt of the notice by the Bureau shall be entered in the Master Register. In relations between administrations, all frequency assignments brought into use in conformity with the feeder-link Plan and recorded in the Master Register shall be considered to have the same status irrespective of the dates of receipt entered in the Master Register for such frequency assignments. When recording these assignments, the Bureau shall indicate by an appropriate symbol the characteristics having a value different from that appearing in that Plan. (WRC-07)

MOD COM5/307/27 (B11/329/34) (R6/410/59)

5.2.2.2 In the case of Region 2, when the Bureau reaches a favourable finding with respect to  $\S$  5.2.1 *a*) and 5.2.1 *c*) but an unfavourable finding with respect to  $\S$  5.2.1 *b*) and 5.2.1 *d*), it shall examine the notice with respect to the successful application of the provisions of Resolution 42 (**Rev.WRC-03**). A frequency assignment for which the provisions of Resolution 42 (**Rev.WRC-03**) have been successfully applied shall be recorded in the Master Register with an appropriate symbol to indicate its interim status. The date of receipt of the notice by the Bureau shall be entered in the Master Register. In relations between administrations all frequency assignments brought into use following the successful application of the provisions of Resolution 42 (**Rev.WRC-03**) and recorded in the Master Register shall be considered to have the same status irrespective of the dates of receipt entered in the Master Register for such frequency assignments. If the finding with respect to  $\S$  5.2.1 *e*), where applicable, is unfavourable, the notice shall be returned immediately by airmail to the notifying administration. (WRC-07)

MOD COM5/307/28 (B11/329/35) (R6/410/60)

5.2.3 Whenever a frequency assignment is recorded in the Master Register, the finding reached by the Bureau shall be indicated. (WRC-07)

MOD COM5/307/29 (B11/329/36) (R6/410/61)

5.2.9 The date of bringing into use notified by the administration concerned shall be recorded in the Master Register. (WRC-07)

MOD COM5/307/30 (B11/329/37) (R6/410/62)

5.3.1 Any notified frequency assignment to which the Article 4 procedures have been applied and which has been provisionally recorded under § 5.2.7 shall be brought into use no later than the end of the period provided under § 4.1.3 or 4.2.6 of Article 4. Any other frequency assignment provisionally recorded under § 5.2.7 shall be brought into use by the date specified in the notice. Unless the Bureau has been informed by the notifying administration of the bringing into use of the assignment under § 5.2.8, it shall, no later than fifteen days before the notified date of bringing into use or the end of the regulatory period established under § 4.1.3 or 4.2.6 of Article 4, as appropriate, send a reminder requesting confirmation that the assignment has been brought into use within the regulatory period. If the Bureau does not receive that confirmation within thirty days following the notified date of bringing into use or the period provided under § 4.1.3 or 4.2.6 of Article 4, as the case may be, it shall cancel the entry in the Master Register. (WRC-07)

### ARTICLE 9A (Rev.WRC-03)

# Plan for feeder links for the broadcasting-satellite service in the fixed-satellite service in the frequency bands 14.5-14.8 GHz and 17.3-18.1 GHz in Regions 1 and 3

9A.2

TEXT FOR NOTES IN THE REMARKS COLUMN OF THE REGIONS 1 AND 3 FEEDER-LINK PLAN (WRC-03)

SUP COM5/328/9 (B12/346/9) (R6/410/63)

TABLE 1A

ADD COM5/328/12 (B12/346/10) (R6/410/64)

#### TABLE 1A (WRC-07)

#### Affected administrations and corresponding networks/beams identified based on Note 5 in § 9A.2 of Article 9A

| Beam name | Channels        | Affected administrations* | Affected networks/beams* |
|-----------|-----------------|---------------------------|--------------------------|
| CPV30100  | 2, 4, 8, 10, 12 | GUY JMC                   | GUY00302, JMC00005       |
| CPV30100  | 6               | JMC                       | JMC00005                 |
| G 02700   | 2, 4, 8, 10, 12 | GUY JMC                   | GUY00302, JMC00005       |
| G 02700   | 6               | JMC                       | JMC00005                 |
| LBR24400  | 1               | GUY                       | GUY00302                 |
| LBR24400  | 3, 9, 13        | JMC                       | JMC00005                 |
| LBR24400  | 5, 7, 11        | GUY JMC                   | GUY00302, JMC00005       |

Administrations and corresponding networks or beams whose assignment(s) may receive interference from the beam shown in the left-hand column.

SUP COM5/328/10 (B12/346/11) (R6/410/65)

TABLE 1B

\*

ADD COM5/328/13 (B12/346/12) (R6/410/66)

TABLE 1B (WRC-07)

#### Affecting administrations and corresponding networks/beams identified based on Notes 6 and 7 in § 9A.2 of Article 9A

| Beam name | Channels              | Note | Affecting administrations* | Affecting networks/beams* |
|-----------|-----------------------|------|----------------------------|---------------------------|
| CPV30100  | 2, 4, 8, 10, 12       | 6    | GUY JMC                    | GUY00302, JMC00005        |
| CPV30100  | 6                     | 6    | JMC                        | JMC00005                  |
| E100      | 1, 3, 5, 7, 9, 11, 13 | 6    | G                          | BERBER02                  |
| G 02700   | 2, 4, 8, 10, 12       | 6    | GUY JMC                    | GUY00302, JMC00005        |
| G 02700   | 6                     | 6    | JMC                        | JMC00005                  |
| LBR24400  | 1                     | 6    | GUY                        | GUY00302                  |
| LBR24400  | 3, 9, 13              | 6    | JMC                        | JMC00005                  |
| LBR24400  | 5, 7, 11              | 6    | GUY JMC                    | GUY00302, JMC00005        |
| NZL_100   | 24                    | 7    | J                          | SUPERBIRD-A               |

\* Administrations and corresponding networks or beams whose assignment(s) may cause interference to the beam shown in the left-hand column.

**SUP** COM5/328/11 (B12/346/13) (R6/410/67)

TABLE 3A2

ADD COM5/328/14 (B12/346/14) (R6/410/68)

#### TABLE 3A2 (WRC-07)

#### Basic characteristics of the Regions 1 and 3 feeder-link Plan in the frequency band 17.3-18.1 GHz (sorted by administration)

| 1      | 2              | 3        | 4      |        |               | 5                           |                  | 6             | 7      | 8                 | 1               | 9               | )     |      | 10       | 11       | 12      | 13             | 14                       | 15    | 16     | 17      |
|--------|----------------|----------|--------|--------|---------------|-----------------------------|------------------|---------------|--------|-------------------|-----------------|-----------------|-------|------|----------|----------|---------|----------------|--------------------------|-------|--------|---------|
| Admin. | Beam           | Orbital  | Bores  | ight   |               | ce station a<br>characteris |                  | Space station | Shaped | Space :<br>antenn |                 | Earth s<br>ante |       | Pola | rization | e.i.r.p. | Power   | Designation of | Identity of<br>the space | Group | Status | Remarks |
| symbol | identification | position | Long.  | Lat.   | Major<br>axis | Minor<br>axis               | Orien-<br>tation | antenna code  | beam   | Co-<br>polar      | Cross-<br>polar | Code            | Gain  | Туре | Angle    | e.ı.r.p. | control | emission       | station                  | code  | Status | Remarks |
| AFG    | AFG24501       | 50.00    | 67.00  | 34.30  | 1.89          | 1.19                        | 18.00            | MODRSS        |        | 40.93             |                 | MODTES          | 57.00 | CL   |          | 84.0     |         | 27M0G7W        |                          | 71    | Р      |         |
| AFG    | AFG24502       | 50.00    | 67.00  | 34.30  | 1.89          | 1.19                        | 18.00            | MODRSS        |        | 40.93             |                 | MODTES          | 57.00 | CR   |          | 84.0     |         | 27M0G7W        |                          | 71    | Р      |         |
| AGL    | AGL29500       | -24.80   | 16.43  | -12.37 | 2.66          | 1.75                        | 77.43            | MODRSS        |        | 37.77             |                 | MODTES          | 57.00 | CR   |          | 84.0     |         | 27M0G7W        |                          |       | Р      |         |
| ALB    | ALB29600       | 62.00    | 19.50  | 41.37  | 0.60          | 0.60                        | 69.35            | MODRSS        |        | 48.88             |                 | MODTES          | 57.00 | CL   |          | 82.6     |         | 27M0G7W        |                          |       | Р      |         |
| ALG    | ALG25152       | -24.80   | 1.50   | 27.60  | 3.65          | 2.94                        | 135.00           | MODRSS        |        | 34.14             |                 | MODTES          | 57.00 | CL   |          | 84.0     |         | 27M0G7W        |                          |       | Р      |         |
| AND    | AND34100       | -37.00   | 1.60   | 42.50  | 0.60          | 0.60                        | 0.00             | MODRSS        |        | 48.88             |                 | MODTES          | 57.00 | CL   |          | 83.0     |         | 27M0G7W        |                          |       | Р      |         |
| ARM    | ARM06400       | 22.80    | 44.99  | 39.95  | 0.73          | 0.60                        | 148.17           | MODRSS        |        | 48.02             |                 | MODTES          | 57.00 | CR   |          | 84.0     |         | 27M0G7W        |                          |       | Р      |         |
| ARS    | ARS00375       | 17.00    | 44.60  | 23.40  | 4.21          | 2.48                        | 145.00           | MODRSS        |        | 34.26             |                 | MODTES          | 57.00 | CL   |          | 84.0     |         | 27M0G7W        |                          | 54    | Р      |         |
| ARS    | ARS34000       | 17.00    | 44.60  | 23.40  | 4.21          | 2.48                        | 145.00           | MODRSS        |        | 34.28             |                 | MODTES          | 57.00 | CL   |          | 84.0     |         | 27M0G7W        |                          | 54    | Р      |         |
| AUS    | AUS00400       | 152.00   | 135.00 | -24.20 | 7.19          | 5.20                        | 140.00           | MODRSS        |        | 28.71             |                 | MODTES          | 57.00 | CL   |          | 87.0     |         | 27M0G7W        |                          | 30    | Р      |         |
| AUS    | AUS00401       | 152.00   | 96.83  | -12.19 | 0.60          | 0.60                        | 0.00             | MODRSS        |        | 48.88             |                 | MODTES          | 57.00 | CL   |          | 87.0     |         | 27M0G7W        |                          | 30    | Р      |         |
| AUS    | AUS00402       | 152.00   | 105.69 | -10.45 | 0.60          | 0.60                        | 0.00             | MODRSS        |        | 48.88             |                 | MODTES          | 57.00 | CL   |          | 87.0     |         | 27M0G7W        |                          | 30    | Р      |         |
| AUS    | AUS00403       | 152.00   | 110.52 | -66.28 | 0.60          | 0.60                        | 0.00             | MODRSS        |        | 48.88             |                 | MODTES          | 57.00 | CL   |          | 87.0     |         | 27M0G7W        |                          | 30    | Р      |         |
| AUS    | AUS00404       | 152.00   | 158.94 | -54.50 | 0.60          | 0.60                        | 0.00             | MODRSS        |        | 48.88             |                 | MODTES          | 57.00 | CL   |          | 87.0     |         | 27M0G7W        |                          | 30    | Р      |         |
| AUS    | AUS00405       | 152.00   | 159.06 | -31.52 | 0.60          | 0.60                        | 0.00             | MODRSS        |        | 48.88             |                 | MODTES          | 57.00 | CL   |          | 87.0     |         | 27M0G7W        |                          | 30    | Р      |         |
| AUS    | AUS00406       | 152.00   | 167.93 | -29.02 | 0.60          | 0.60                        | 0.00             | MODRSS        |        | 48.88             |                 | MODTES          | 57.00 | CL   |          | 87.0     |         | 27M0G7W        |                          | 30    | Р      |         |
| AUS    | AUS0040A       | 152.00   | 135.36 | -23.95 | 6.89          | 4.83                        | 141.15           | R123FR        |        | 29.23             |                 | MODTES          | 57.00 | CL   |          | 87.0     |         | 27M0G7W        |                          | 30    | Р      |         |
| AUS    | AUS00500       | 152.00   | 135.00 | -24.20 | 7.19          | 5.20                        | 140.00           | MODRSS        |        | 28.71             |                 | MODTES          | 57.00 | CR   |          | 87.0     |         | 27M0G7W        |                          | 41    | Р      |         |
| AUS    | AUS00501       | 152.00   | 96.83  | -12.19 | 0.60          | 0.60                        | 0.00             | MODRSS        |        | 48.88             |                 | MODTES          | 57.00 | CR   |          | 87.0     |         | 27M0G7W        |                          | 41    | Р      |         |
| AUS    | AUS00502       | 152.00   | 105.69 | -10.45 | 0.60          | 0.60                        | 0.00             | MODRSS        |        | 48.88             |                 | MODTES          | 57.00 | CR   |          | 87.0     |         | 27M0G7W        |                          | 41    | Р      |         |
| AUS    | AUS00503       | 152.00   | 110.52 | -66.28 | 0.60          | 0.60                        | 0.00             | MODRSS        |        | 48.88             |                 | MODTES          | 57.00 | CR   |          | 87.0     |         | 27M0G7W        |                          | 41    | Р      |         |
| AUS    | AUS00504       | 152.00   | 158.94 | -54.50 | 0.60          | 0.60                        | 0.00             | MODRSS        |        | 48.88             |                 | MODTES          | 57.00 | CR   |          | 87.0     |         | 27M0G7W        |                          | 41    | Р      |         |

| 1      | 2              | 3        | 4      |        |               | 5                         |                  | 6             | 7      |              | 3                  | 9               | )     |      | 10       | 11       | 12      | 13             | 14                       | 15    | 16     | 17       |
|--------|----------------|----------|--------|--------|---------------|---------------------------|------------------|---------------|--------|--------------|--------------------|-----------------|-------|------|----------|----------|---------|----------------|--------------------------|-------|--------|----------|
| Admin. | Beam           | Orbital  | Bores  | ight   |               | e station a<br>haracteris |                  | Space station | Shaped |              | station<br>1a gain | Earth s<br>ante |       | Pola | rization | e.i.r.p. | Power   | Designation of | Identity of<br>the space | Group | Status | Remarks  |
| symbol | identification | position | Long.  | Lat.   | Major<br>axis | Minor<br>axis             | Orien-<br>tation | antenna code  | beam   | Co-<br>polar | Cross-<br>polar    | Code            | Gain  | Туре | Angle    | ea.r.p.  | control | emission       | station                  | code  | Status | Keinarks |
| AUS    | AUS00505       | 152.00   | 159.06 | -31.52 | 0.60          | 0.60                      | 0.00             | MODRSS        |        | 48.88        |                    | MODTES          | 57.00 | CR   |          | 87.0     |         | 27M0G7W        |                          | 41    | Р      |          |
| AUS    | AUS00506       | 152.00   | 167.93 | -29.02 | 0.60          | 0.60                      | 0.00             | MODRSS        |        | 48.88        |                    | MODTES          | 57.00 | CR   |          | 87.0     |         | 27M0G7W        |                          | 41    | Р      |          |
| AUS    | AUS00600       | 152.00   | 135.50 | -24.20 | 7.19          | 5.20                      | 140.00           | MODRSS        |        | 28.71        |                    | MODTES          | 57.00 | CR   |          | 87.0     |         | 27M0G7W        |                          | 42    | Р      |          |
| AUS    | AUS00601       | 152.00   | 96.83  | -12.19 | 0.60          | 0.60                      | 0.00             | MODRSS        |        | 48.88        |                    | MODTES          | 57.00 | CR   |          | 87.0     |         | 27M0G7W        |                          | 42    | Р      |          |
| AUS    | AUS00602       | 152.00   | 105.69 | -10.45 | 0.60          | 0.60                      | 0.00             | MODRSS        |        | 48.88        |                    | MODTES          | 57.00 | CR   |          | 87.0     |         | 27M0G7W        |                          | 42    | Р      |          |
| AUS    | AUS00603       | 152.00   | 110.52 | -66.28 | 0.60          | 0.60                      | 0.00             | MODRSS        |        | 48.88        |                    | MODTES          | 57.00 | CR   |          | 87.0     |         | 27M0G7W        |                          | 42    | Р      |          |
| AUS    | AUS00604       | 152.00   | 158.94 | -54.50 | 0.60          | 0.60                      | 0.00             | MODRSS        |        | 48.88        |                    | MODTES          | 57.00 | CR   |          | 87.0     |         | 27M0G7W        |                          | 42    | Р      |          |
| AUS    | AUS00605       | 152.00   | 159.06 | -31.52 | 0.60          | 0.60                      | 0.00             | MODRSS        |        | 48.88        |                    | MODTES          | 57.00 | CR   |          | 87.0     |         | 27M0G7W        |                          | 42    | Р      |          |
| AUS    | AUS00606       | 152.00   | 167.93 | -29.02 | 0.60          | 0.60                      | 0.00             | MODRSS        |        | 48.88        |                    | MODTES          | 57.00 | CR   |          | 87.0     |         | 27M0G7W        |                          | 42    | Р      |          |
| AUS    | AUS00700       | 164.00   | 136.00 | -23.90 | 7.26          | 4.48                      | 132.00           | MODRSS        |        | 29.32        |                    | MODTES          | 57.00 | CR   |          | 87.0     |         | 27M0G7W        |                          | 31    | Р      |          |
| AUS    | AUS00701       | 164.00   | 96.83  | -12.19 | 0.60          | 0.60                      | 0.00             | MODRSS        |        | 48.88        |                    | MODTES          | 57.00 | CR   |          | 87.0     |         | 27M0G7W        |                          | 31    | Р      |          |
| AUS    | AUS00702       | 164.00   | 105.69 | -10.45 | 0.60          | 0.60                      | 0.00             | MODRSS        |        | 48.88        |                    | MODTES          | 57.00 | CR   |          | 87.0     |         | 27M0G7W        |                          | 31    | Р      |          |
| AUS    | AUS00703       | 164.00   | 110.52 | -66.28 | 0.60          | 0.60                      | 0.00             | MODRSS        |        | 48.88        |                    | MODTES          | 57.00 | CR   |          | 87.0     |         | 27M0G7W        |                          | 31    | Р      |          |
| AUS    | AUS00704       | 164.00   | 158.94 | -54.50 | 0.60          | 0.60                      | 0.00             | MODRSS        |        | 48.88        |                    | MODTES          | 57.00 | CR   |          | 87.0     |         | 27M0G7W        |                          | 31    | Р      |          |
| AUS    | AUS00705       | 164.00   | 159.06 | -31.52 | 0.60          | 0.60                      | 0.00             | MODRSS        |        | 48.88        |                    | MODTES          | 57.00 | CR   |          | 87.0     |         | 27M0G7W        |                          | 31    | Р      |          |
| AUS    | AUS00706       | 164.00   | 167.93 | -29.02 | 0.60          | 0.60                      | 0.00             | MODRSS        |        | 48.88        |                    | MODTES          | 57.00 | CR   |          | 87.0     |         | 27M0G7W        |                          | 31    | Р      |          |
| AUS    | AUS0070A       | 164.00   | 136.62 | -24.16 | 6.82          | 4.20                      | 134.19           | R123FR        |        | 29.87        |                    | MODTES          | 57.00 | CR   |          | 87.0     |         | 27M0G7W        |                          | 31    | Р      |          |
| AUS    | AUS00800       | 164.00   | 136.00 | -23.90 | 7.26          | 4.48                      | 132.00           | MODRSS        |        | 29.32        |                    | MODTES          | 57.00 | CL   |          | 87.0     |         | 27M0G7W        |                          | 44    | Р      |          |
| AUS    | AUS00801       | 164.00   | 96.83  | -12.19 | 0.60          | 0.60                      | 0.00             | MODRSS        |        | 48.88        |                    | MODTES          | 57.00 | CL   |          | 87.0     |         | 27M0G7W        |                          | 44    | Р      |          |
| AUS    | AUS00802       | 164.00   | 105.69 | -10.45 | 0.60          | 0.60                      | 0.00             | MODRSS        |        | 48.88        |                    | MODTES          | 57.00 | CL   |          | 87.0     |         | 27M0G7W        |                          | 44    | Р      |          |
| AUS    | AUS00803       | 164.00   | 110.52 | -66.28 | 0.60          | 0.60                      | 0.00             | MODRSS        |        | 48.88        |                    | MODTES          | 57.00 | CL   |          | 87.0     |         | 27M0G7W        |                          | 44    | Р      |          |
| AUS    | AUS00804       | 164.00   | 158.94 | -54.50 | 0.60          | 0.60                      | 0.00             | MODRSS        |        | 48.88        |                    | MODTES          | 57.00 | CL   |          | 87.0     |         | 27M0G7W        |                          | 44    | Р      |          |
| AUS    | AUS00805       | 164.00   | 159.06 | -31.52 | 0.60          | 0.60                      | 0.00             | MODRSS        |        | 48.88        |                    | MODTES          | 57.00 | CL   |          | 87.0     |         | 27M0G7W        |                          | 44    | Р      |          |
| AUS    | AUS00806       | 164.00   | 167.93 | -29.02 | 0.60          | 0.60                      | 0.00             | MODRSS        |        | 48.88        |                    | MODTES          | 57.00 | CL   |          | 87.0     |         | 27M0G7W        |                          | 44    | Р      |          |
| AUS    | AUS00900       | 164.00   | 136.00 | -23.90 | 7.26          | 4.48                      | 132.00           | MODRSS        |        | 29.32        |                    | MODTES          | 57.00 | CR   |          | 87.0     |         | 27M0G7W        |                          | 32    | Р      |          |
| AUS    | AUS00901       | 164.00   | 96.83  | -12.19 | 0.60          | 0.60                      | 0.00             | MODRSS        |        | 48.88        |                    | MODTES          | 57.00 | CR   |          | 87.0     |         | 27M0G7W        |                          | 32    | Р      |          |
| AUS    | AUS00902       | 164.00   | 105.69 | -10.45 | 0.60          | 0.60                      | 0.00             | MODRSS        |        | 48.88        |                    | MODTES          | 57.00 | CR   |          | 87.0     |         | 27M0G7W        |                          | 32    | Р      |          |
| AUS    | AUS00903       | 164.00   | 110.52 | -66.28 | 0.60          | 0.60                      | 0.00             | MODRSS        |        | 48.88        |                    | MODTES          | 57.00 | CR   |          | 87.0     |         | 27M0G7W        |                          | 32    | Р      |          |
| AUS    | AUS00904       | 164.00   | 158.94 | -54.50 | 0.60          | 0.60                      | 0.00             | MODRSS        |        | 48.88        |                    | MODTES          | 57.00 | CR   |          | 87.0     |         | 27M0G7W        |                          | 32    | Р      |          |
| AUS    | AUS00905       | 164.00   | 159.06 | -31.52 | 0.60          | 0.60                      | 0.00             | MODRSS        |        | 48.88        |                    | MODTES          | 57.00 | CR   |          | 87.0     |         | 27M0G7W        |                          | 32    | Р      |          |

| 1      | 2              | 3        | 4      |        |               | 5                         |                  | 6             | 7      | 8               | 3               | 9               | ,     |      | 10       | 11       | 12      | 13             | 14                       | 15    | 16     | 17       |
|--------|----------------|----------|--------|--------|---------------|---------------------------|------------------|---------------|--------|-----------------|-----------------|-----------------|-------|------|----------|----------|---------|----------------|--------------------------|-------|--------|----------|
| Admin. | Beam           | Orbital  | Bores  | ight   |               | e station a<br>haracteris |                  | Space station | Shaped | Space<br>antenr |                 | Earth s<br>ante |       | Pola | rization | e.i.r.p. | Power   | Designation of | Identity of<br>the space | Group | Status | Remarks  |
| symbol | identification | position | Long.  | Lat.   | Major<br>axis | Minor<br>axis             | Orien-<br>tation | antenna code  | beam   | Co-<br>polar    | Cross-<br>polar | Code            | Gain  | Туре | Angle    | ср.      | control | emission       | station                  | code  | Status | Keinarks |
| AUS    | AUS00906       | 164.00   | 167.93 | -29.02 | 0.60          | 0.60                      | 0.00             | MODRSS        |        | 48.88           |                 | MODTES          | 57.00 | CR   |          | 87.0     |         | 27M0G7W        |                          | 32    | Р      |          |
| AUS    | AUS0090A       | 164.00   | 136.62 | -24.16 | 6.82          | 4.20                      | 134.19           | R123FR        |        | 29.87           |                 | MODTES          | 57.00 | CR   |          | 87.0     |         | 27M0G7W        |                          | 32    | Р      |          |
| AUS    | AUSA0000       | 152.00   | 135.36 | -23.95 | 6.89          | 4.83                      | 141.15           | R123FR        |        | 29.23           |                 | MODTES          | 57.00 | CL   |          | 87.0     |         | 27M0G7W        |                          | 40    | Р      |          |
| AUS    | AUSA0001       | 152.00   | 96.83  | -12.19 | 0.60          | 0.60                      | 0.00             | MODRSS        |        | 48.88           |                 | MODTES          | 57.00 | CL   |          | 87.0     |         | 27M0G7W        |                          | 40    | Р      |          |
| AUS    | AUSA0002       | 152.00   | 105.69 | -10.45 | 0.60          | 0.60                      | 0.00             | MODRSS        |        | 48.88           |                 | MODTES          | 57.00 | CL   |          | 87.0     |         | 27M0G7W        |                          | 40    | Р      |          |
| AUS    | AUSA0003       | 152.00   | 110.52 | -66.28 | 0.60          | 0.60                      | 0.00             | MODRSS        |        | 48.88           |                 | MODTES          | 57.00 | CL   |          | 87.0     |         | 27M0G7W        |                          | 40    | Р      |          |
| AUS    | AUSA0004       | 152.00   | 158.94 | -54.50 | 0.60          | 0.60                      | 0.00             | MODRSS        |        | 48.88           |                 | MODTES          | 57.00 | CL   |          | 87.0     |         | 27M0G7W        |                          | 40    | Р      |          |
| AUS    | AUSA0005       | 152.00   | 159.06 | -31.52 | 0.60          | 0.60                      | 0.00             | MODRSS        |        | 48.88           |                 | MODTES          | 57.00 | CL   |          | 87.0     |         | 27M0G7W        |                          | 40    | Р      |          |
| AUS    | AUSA0006       | 152.00   | 167.93 | -29.02 | 0.60          | 0.60                      | 0.00             | MODRSS        |        | 48.88           |                 | MODTES          | 57.00 | CL   |          | 87.0     |         | 27M0G7W        |                          | 40    | Р      |          |
| AUS    | AUSB0000       | 164.00   | 136.62 | -24.16 | 6.82          | 4.20                      | 134.19           | R123FR        |        | 29.87           |                 | MODTES          | 57.00 | CL   |          | 87.0     |         | 27M0G7W        |                          | 43    | Р      |          |
| AUS    | AUSB0001       | 164.00   | 96.83  | -12.19 | 0.60          | 0.60                      | 0.00             | MODRSS        |        | 48.88           |                 | MODTES          | 57.00 | CL   |          | 87.0     |         | 27M0G7W        |                          | 43    | Р      |          |
| AUS    | AUSB0002       | 164.00   | 105.69 | -10.45 | 0.60          | 0.60                      | 0.00             | MODRSS        |        | 48.88           |                 | MODTES          | 57.00 | CL   |          | 87.0     |         | 27M0G7W        |                          | 43    | Р      |          |
| AUS    | AUSB0003       | 164.00   | 110.52 | -66.28 | 0.60          | 0.60                      | 0.00             | MODRSS        |        | 48.88           |                 | MODTES          | 57.00 | CL   |          | 87.0     |         | 27M0G7W        |                          | 43    | Р      |          |
| AUS    | AUSB0004       | 164.00   | 158.94 | -54.50 | 0.60          | 0.60                      | 0.00             | MODRSS        |        | 48.88           |                 | MODTES          | 57.00 | CL   |          | 87.0     |         | 27M0G7W        |                          | 43    | Р      |          |
| AUS    | AUSB0005       | 164.00   | 159.06 | -31.52 | 0.60          | 0.60                      | 0.00             | MODRSS        |        | 48.88           |                 | MODTES          | 57.00 | CL   |          | 87.0     |         | 27M0G7W        |                          | 43    | Р      |          |
| AUS    | AUSB0006       | 164.00   | 167.93 | -29.02 | 0.60          | 0.60                      | 0.00             | MODRSS        |        | 48.88           |                 | MODTES          | 57.00 | CL   |          | 87.0     |         | 27M0G7W        |                          | 43    | Р      |          |
| AUT    | AUT01600       | -18.80   | 10.31  | 49.47  | 1.82          | 0.92                      | 151.78           | MODRSS        |        | 42.19           |                 | MODTES          | 57.00 | CR   |          | 84.0     |         | 27M0G7W        |                          |       | Р      |          |
| AZE    | AZE06400       | 23.20    | 47.47  | 40.14  | 0.93          | 0.60                      | 158.14           | MODRSS        |        | 46.98           |                 | MODTES          | 57.00 | CL   |          | 84.0     |         | 27M0G7W        |                          |       | Р      |          |
| BDI    | BDI27000       | 11.00    | 29.90  | -3.10  | 0.71          | 0.60                      | 80.00            | MODRSS        |        | 48.15           |                 | MODTES          | 57.00 | CL   |          | 81.0     |         | 27M0G7W        |                          |       | Р      |          |
| BEL    | BEL01800       | 38.20    | 5.12   | 51.96  | 1.00          | 1.00                      | 0.00             | MODRSS        |        | 44.44           |                 | MODTES          | 57.00 | CR   |          | 85.5     |         | 27M0G7W        |                          |       | Р      |          |
| BEN    | BEN23300       | -19.20   | 2.20   | 9.50   | 1.44          | 0.68                      | 97.00            | MODRSS        |        | 44.54           |                 | MODTES          | 57.00 | CL   |          | 84.0     |         | 27M0G7W        |                          |       | Р      |          |
| BFA    | BFA10700       | -30.00   | -1.50  | 12.20  | 1.45          | 1.14                      | 29.00            | MODRSS        |        | 42.26           |                 | MODTES          | 57.00 | CL   |          | 84.0     |         | 27M0G7W        |                          |       | Р      |          |
| BGD    | BGD22000       | 74.00    | 90.30  | 23.60  | 1.46          | 0.84                      | 135.00           | MODRSS        |        | 43.56           |                 | MODTES          | 57.00 | CR   |          | 84.0     |         | 27M0G7W        |                          |       | Р      |          |
| BHR    | BHR25500       | 34.00    | 50.50  | 26.10  | 0.60          | 0.60                      | 0.00             | MODRSS        |        | 48.88           |                 | MODTES          | 57.00 | CR   |          | 83.0     |         | 27M0G7W        |                          |       | Р      |          |
| BIH    | BIH14800       | 56.00    | 18.22  | 43.97  | 0.60          | 0.60                      | 90.00            | MODRSS        |        | 48.88           |                 | MODTES          | 57.00 | CR   |          | 84.0     |         | 27M0G7W        |                          |       | Р      |          |
| BLR    | BLR06200       | 37.80    | 28.04  | 53.18  | 1.17          | 0.60                      | 9.68             | MODRSS        |        | 45.96           |                 | MODTES          | 57.00 | CL   |          | 84.0     |         | 27M0G7W        |                          |       | Р      |          |
| BOT    | BOT29700       | -0.80    | 23.30  | -22.20 | 2.13          | 1.50                      | 36.00            | MODRSS        |        | 39.40           |                 | MODTES          | 57.00 | CL   |          | 84.0     |         | 27M0G7W        |                          |       | Р      |          |
| BRM    | BRM29800       | 104.00   | 96.97  | 18.68  | 3.33          | 1.66                      | 91.63            | MODRSS        |        | 37.02           |                 | MODTES          | 57.00 | CR   |          | 84.0     |         | 27M0G7W        |                          |       | Р      |          |
| BRU    | BRU3300A       | 74.00    | 114.70 | 4.40   | 0.60          | 0.60                      | 0.00             | MODRSS        |        | 48.88           |                 | MODTES          | 57.00 | CR   |          | 84.0     |         | 27M0G7W        |                          |       | Р      |          |
| BTN    | BTN03100       | 86.00    | 90.44  | 27.05  | 0.72          | 0.60                      | 175.47           | MODRSS        |        | 48.11           |                 | MODTES          | 57.00 | CR   |          | 84.0     |         | 27M0G7W        |                          |       | Р      |          |

| 1      | 2              | 3        | 4      |        |               | 5                         |                  | 6             | 7      |              | 3                  | 9               | ,     |      | 10       | 11       | 12      | 13             | 14                   | 15    | 16     | 17      |
|--------|----------------|----------|--------|--------|---------------|---------------------------|------------------|---------------|--------|--------------|--------------------|-----------------|-------|------|----------|----------|---------|----------------|----------------------|-------|--------|---------|
| Admin. | Beam           | Orbital  | Bores  | ight   |               | e station a<br>haracteris |                  | Space station | Shaped |              | station<br>1a gain | Earth s<br>ante |       | Pola | rization | e.i.r.p. | Power   | Designation of | Identity of          | Group | Status | Remarks |
| symbol | identification | position | Long.  | Lat.   | Major<br>axis | Minor<br>axis             | Orien-<br>tation | antenna code  | beam   | Co-<br>polar | Cross-<br>polar    | Code            | Gain  | Туре | Angle    | e.i.r.p. | control | emission       | the space<br>station | code  | Status | Kemarks |
| BUL    | BUL02000       | -1.20    | 25.00  | 43.00  | 1.04          | 0.60                      | 165.00           | MODRSS        |        | 46.50        |                    | MODTES          | 57.00 | CL   |          | 83.0     |         | 27M0G7W        |                      |       | Р      |         |
| CAF    | CAF25800       | -13.20   | 21.00  | 6.30   | 2.25          | 1.68                      | 31.00            | MODRSS        |        | 38.67        |                    | MODTES          | 57.00 | CR   |          | 84.0     |         | 27M0G7W        |                      |       | Р      |         |
| CBG    | CBG29900       | 86.00    | 104.89 | 12.79  | 1.12          | 0.94                      | 32.89            | MODRSS        |        | 44.22        |                    | MODTES          | 57.00 | CR   |          | 84.0     |         | 27M0G7W        |                      |       | Ρ      |         |
| CHN    | CHN15400       | 62.00    | 101.90 | 33.50  | 5.10          | 2.80                      | 143.00           | MODRSS        |        | 32.90        |                    | MODTES          | 57.00 | CR   |          | 84.0     |         | 27M0G7W        |                      | 45    | Р      |         |
| CHN    | CHN15500       | 62.00    | 101.90 | 33.50  | 5.10          | 2.80                      | 143.00           | MODRSS        |        | 32.90        |                    | MODTES          | 57.00 | CL   |          | 84.0     |         | 27M0G7W        |                      | 45    | Р      |         |
| CHN    | CHN15800       | 134.00   | 113.21 | 34.27  | 6.40          | 3.16                      | 10.74            | MODRSS        |        | 31.39        |                    | MODTES          | 57.00 | CL   |          | 84.0     |         | 27M0G7W        |                      | 46    | Р      |         |
| CHN    | CHN15900       | 134.00   | 113.21 | 34.27  | 6.40          | 3.16                      | 10.74            | MODRSS        |        | 31.39        |                    | MODTES          | 57.00 | CR   |          | 84.0     |         | 27M0G7W        |                      | 46    | Р      |         |
| CHN    | CHN16000       | 92.20    | 108.10 | 33.70  | 5.00          | 4.00                      | 148.00           | MODRSS        |        | 31.44        |                    | MODTES          | 57.00 | CR   |          | 84.0     |         | 27M0G7W        |                      | 47    | Р      |         |
| CHN    | CHN16100       | 92.20    | 108.10 | 33.70  | 5.00          | 4.00                      | 148.00           | MODRSS        |        | 31.44        |                    | MODTES          | 57.00 | CL   |          | 84.0     |         | 27M0G7W        |                      | 47    | Р      |         |
| CHN    | CHN20000       | 122.00   | 113.55 | 22.20  | 0.60          | 0.60                      | 0.00             | MODRSS        |        | 48.88        |                    | MODTES          | 57.00 | CL   |          | 84.0     |         | 27M0G7W        |                      |       | Р      |         |
| CLN    | CLN21900       | 50.00    | 80.60  | 7.70   | 1.18          | 0.60                      | 106.00           | MODRSS        |        | 45.95        |                    | MODTES          | 57.00 | CL   |          | 84.0     |         | 27M0G7W        |                      |       | Р      |         |
| COD    | COD100         | -19.20   | 21.85  | -3.40  |               |                           |                  | CB_RSS_CODA   |        | 38.36        |                    | MODTES          | 57.00 | CL   |          | 84.0     |         | 27M0G7W        |                      |       | Р      |         |
| COG    | COG23500       | -13.20   | 14.60  | -0.70  | 2.02          | 1.18                      | 59.00            | MODRSS        |        | 40.67        |                    | MODTES          | 57.00 | CR   |          | 84.0     |         | 27M0G7W        |                      |       | Р      |         |
| СОМ    | COM20700       | 29.00    | 44.10  | -12.10 | 0.76          | 0.60                      | 149.00           | MODRSS        |        | 47.86        |                    | MODTES          | 57.00 | CR   |          | 84.0     |         | 27M0G7W        |                      |       | Р      |         |
| CPV    | CPV30100       | -33.50   | -24.12 | 16.09  | 0.77          | 0.63                      | 94.46            | MODRSS        |        | 47.56        |                    | MODTES          | 57.00 | CL   |          | 84.0     |         | 27M0G7W        |                      |       | Р      | 5, 6    |
| СТІ    | CTI23700       | -24.80   | -5.66  | 7.39   | 1.45          | 1.29                      | 126.59           | MODRSS        |        | 41.73        |                    | MODTES          | 57.00 | CR   |          | 84.0     |         | 27M0G7W        |                      |       | Р      |         |
| CVA    | CVA08300       | -1.20    | 13.02  | 42.09  | 0.75          | 0.66                      | 20.53            | MODRSS        |        | 47.48        |                    | MODTES          | 57.00 | CR   |          | 84.0     |         | 27M0G7W        |                      |       | Р      |         |
| CVA    | CVA08500       | -1.20    | 13.02  | 42.09  | 0.75          | 0.66                      | 20.53            | MODRSS        |        | 47.48        |                    | MODTES          | 57.00 | CR   |          | 84.0     |         | 27M0G7W        |                      |       | Р      |         |
| СҮР    | CYP08600       | -1.20    | 33.45  | 35.12  | 0.60          | 0.60                      | 90.00            | MODRSS        |        | 48.88        |                    | MODTES          | 57.00 | CL   |          | 84.0     |         | 27M0G7W        |                      |       | Р      |         |
| CZE    | CZE14401       | -12.80   | 16.77  | 46.78  | 1.71          | 0.89                      | 149.15           | MODRSS        |        | 42.64        |                    | MODTES          | 57.00 | CR   |          | 84.0     |         | 27M0G7W        |                      |       | Р      |         |
| CZE    | CZE14402       | -12.80   | 16.77  | 46.78  | 1.71          | 0.89                      | 149.15           | MODRSS        |        | 42.64        |                    | MODTES          | 57.00 | CL   |          | 84.0     |         | 27M0G7W        |                      |       | Р      |         |
| CZE    | CZE14403       | -12.80   | 16.77  | 46.78  | 1.71          | 0.89                      | 149.15           | MODRSS        |        | 42.64        |                    | MODTES          | 57.00 | CL   |          | 84.0     |         | 27M0G7W        |                      | 37    | Р      |         |
| D      | D 08700        | -18.80   | 10.31  | 49.47  | 1.82          | 0.92                      | 151.78           | MODRSS        |        | 42.19        |                    | MODTES          | 57.00 | CR   |          | 84.0     |         | 27M0G7W        |                      |       | Р      |         |
| ILD    | DJI09900       | 16.80    | 42.68  | 11.68  | 0.60          | 0.60                      | 90.00            | MODRSS        |        | 48.88        |                    | MODTES          | 57.00 | CL   |          | 84.0     |         | 27M0G7W        |                      |       | Р      |         |
| DNK    | DNK_100        | -25.20   | 5.28   | 61.83  |               |                           |                  | CB_RSS_DNKA   |        | 48.88        |                    | MODTES          | 57.00 | CL   |          | 79.5     |         | 27M0G7W        |                      |       | Р      |         |
| DNK    | DNK09000       | -33.50   | 14.34  | 61.72  | 1.83          | 0.60                      | 151.50           | MODRSS        |        | 44.05        |                    | MODTES          | 57.00 | CR   |          | 84.0     |         | 27M0G7W        |                      |       | Р      |         |
| DNK    | DNK09100       | -33.50   | -14.94 | 63.79  | 1.52          | 0.60                      | 168.57           | MODRSS        |        | 44.86        |                    | MODTES          | 57.00 | CR   |          | 84.0     |         | 27M0G7W        |                      |       | Р      |         |
| E      | E100           | -30.00   | -9.40  | 34.15  |               |                           |                  | CB_RSS_EA     |        | 44.79        |                    | MODTES          | 57.00 | CR   |          | 84.0     |         | 27M0G7W        |                      | 01    | Р      | 6       |
| E      | HISP27D4       | -30.00   | -3.10  | 39.90  |               |                           |                  |               | EC0    | 43.00        | 18.70              | R13TES          | 55.00 | CR   |          | 82.5     |         | 27M0G7W        | HISPASAT-1           | 01    | PE     |         |
| E      | HISP27D6       | -30.00   | -3.10  | 39.90  |               |                           |                  |               | ECO    | 43.00        | 18.70              | R13TES          | 58.50 | CR   |          | 83.5     |         | 27M0G7W        | HISPASAT-1           | 01    | PE     |         |

| 1      | 2              | 3        | 4       |        |               | 5                           |                  | 6             | 7      | 1               | 3               | 9          | )     |      | 10       | 11       | 12      | 13             | 14                       | 15    | 16     | 17       |
|--------|----------------|----------|---------|--------|---------------|-----------------------------|------------------|---------------|--------|-----------------|-----------------|------------|-------|------|----------|----------|---------|----------------|--------------------------|-------|--------|----------|
| Admin. | Beam           | Orbital  | Bores   | ight   |               | ce station a<br>characteris |                  | Space station | Shaped | Space<br>antenr |                 | Earth ante |       | Pola | rization | e.i.r.p. | Power   | Designation of | Identity of<br>the space | Group | Status | Remarks  |
| symbol | identification | position | Long.   | Lat.   | Major<br>axis | Minor<br>axis               | Orien-<br>tation | antenna code  | beam   | Co-<br>polar    | Cross-<br>polar | Code       | Gain  | Туре | Angle    | ср.      | control | emission       | station                  | code  | Status | Keinarks |
| E      | HISP33D4       | -30.00   | -3.10   | 39.90  |               |                             |                  |               | ECO    | 43.00           | 18.70           | MODTES     | 55.00 | CR   |          | 82.5     |         | 33M0G7W        | HISPASAT-1               | 01    | PE     |          |
| E      | HISP33D6       | -30.00   | -3.10   | 39.90  |               |                             |                  |               | ECO    | 43.00           | 18.70           | MODTES     | 58.50 | CR   |          | 83.5     |         | 33M0G7W        | HISPASAT-1               | 01    | PE     |          |
| E      | HISPASA4       | -30.00   | -3.10   | 39.90  |               |                             |                  |               | ECO    | 43.00           | 18.70           | R13TES     | 55.00 | CR   |          | 82.5     |         | 27M0F8W        | HISPASAT-1               | 01    | PE     |          |
| E      | HISPASA6       | -30.00   | -3.10   | 39.90  |               |                             |                  |               | ECO    | 43.00           | 18.70           | R13TES     | 58.50 | CR   |          | 83.5     |         | 27M0F8W        | HISPASAT-1               | 01    | PE     |          |
| EGY    | EGY02600       | -7.00    | 29.70   | 26.80  | 2.33          | 1.72                        | 136.00           | MODRSS        |        | 38.42           |                 | MODTES     | 57.00 | CR   |          | 84.0     |         | 27M0G7W        |                          | 12    | Р      |          |
| ERI    | ERI09200       | 22.80    | 39.41   | 14.98  | 1.67          | 0.95                        | 145.49           | MODRSS        |        | 42.44           |                 | MODTES     | 57.00 | CL   |          | 84.0     |         | 27M0G7W        |                          |       | Р      |          |
| EST    | EST06100       | 44.50    | 25.40   | 59.18  | 0.67          | 0.60                        | 5.99             | MODRSS        |        | 48.42           |                 | MODTES     | 57.00 | CR   |          | 84.0     |         | 27M0G7W        |                          |       | Р      |          |
| F      | F 09300        | -7.00    | 3.30    | 45.37  | 2.18          | 1.20                        | 156.36           | MODRSS        |        | 40.27           |                 | MODTES     | 57.00 | CR   |          | 84.0     |         | 27M0G7W        |                          | 21    | Р      |          |
| F      | F100           | -7.00    | 29.16   | 13.43  |               |                             |                  | CB_RSS_FA     |        | 48.88           |                 | MODTES     | 57.00 | CL   |          | 84.0     |         | 27M0G7W        |                          | 12    | Р      |          |
| F      | F200           | 140.00   | 174.50  | -17.30 |               |                             |                  | CB_RSS_FB     |        | 45.80           |                 | MODTES     | 57.00 | CL   |          | 84.0     |         | 27M0G7W        |                          | 7F    | Р      |          |
| F      | F300           | 140.00   | 174.65  | -17.65 |               |                             |                  | CB_RSS_FC     |        | 47.97           |                 | MODTES     | 57.00 | CR   |          | 84.0     |         | 27M0G7W        |                          | 7F    | Р      |          |
| F      | OCE10100       | -160.00  | -145.00 | -16.30 | 4.34          | 3.54                        | 4.00             | MODRSS        |        | 32.58           |                 | MODTES     | 57.00 | CL   |          | 84.0     |         | 27M0G7W        |                          |       | Р      |          |
| FIN    | FIN10300       | 22.80    | 17.61   | 61.54  | 2.18          | 0.90                        | 11.59            | MODRSS        |        | 41.53           |                 | MODTES     | 57.00 | CL   |          | 84.0     |         | 27M0G7W        |                          | 52    | Р      |          |
| FIN    | FIN10400       | 22.80    | 17.61   | 61.54  | 2.18          | 0.90                        | 11.59            | MODRSS        |        | 41.53           |                 | MODTES     | 57.00 | CL   |          | 84.0     |         | 27M0G7W        |                          | 52    | Р      |          |
| FJI    | FJI19300       | -178.00  | 179.62  | -17.87 | 1.16          | 0.92                        | 155.22           | MODRSS        |        | 44.16           |                 | MODTES     | 57.00 | CR   |          | 84.0     |         | 27M0G7W        |                          |       | Р      |          |
| FSM    | FSM00000       | 158.00   | 151.90  | 5.48   | 5.15          | 1.57                        | 167.00           | MODRSS        |        | 35.38           |                 | MODTES     | 57.00 | CR   |          | 84.0     |         | 27M0G7W        |                          |       | Р      |          |
| G      | G 02700        | -33.50   | -3.50   | 53.80  | 1.84          | 0.72                        | 142.00           | MODRSS        |        | 43.23           |                 | MODTES     | 57.00 | CR   |          | 84.0     |         | 27M0G7W        | Ì                        |       | Р      | 5, 6     |
| GAB    | GAB26000       | -13.20   | 11.80   | -0.60  | 1.43          | 1.12                        | 64.00            | MODRSS        |        | 42.40           |                 | MODTES     | 57.00 | CL   |          | 84.0     |         | 27M0G7W        | Ì                        |       | Р      |          |
| GEO    | GEO06400       | 23.20    | 43.35   | 42.27  | 1.11          | 0.60                        | 161.21           | MODRSS        |        | 46.23           |                 | MODTES     | 57.00 | CL   |          | 84.0     |         | 27M0G7W        |                          |       | Р      |          |
| GMB    | GMB30200       | -37.20   | -15.10  | 13.40  | 0.79          | 0.60                        | 4.00             | MODRSS        |        | 47.69           |                 | MODTES     | 57.00 | CL   |          | 83.0     |         | 27M0G7W        | Ì                        |       | Р      |          |
| GNB    | GNB30400       | -30.00   | -15.00  | 12.00  | 0.90          | 0.60                        | 172.00           | MODRSS        |        | 47.12           |                 | MODTES     | 57.00 | CL   |          | 84.0     |         | 27M0G7W        |                          |       | Р      |          |
| GNE    | GNE30300       | -18.80   | 10.30   | 1.50   | 0.68          | 0.60                        | 10.00            | MODRSS        |        | 48.34           |                 | MODTES     | 57.00 | CR   |          | 84.0     |         | 27M0G7W        |                          |       | Р      |          |
| GRC    | GRC10500       | -1.20    | 24.52   | 38.11  | 1.70          | 0.95                        | 152.55           | MODRSS        |        | 42.37           |                 | MODTES     | 57.00 | CR   |          | 84.0     |         | 27M0G7W        |                          |       | Р      |          |
| GUI    | GUI19200       | -37.00   | -11.00  | 10.20  | 1.58          | 1.04                        | 147.00           | MODRSS        |        | 42.29           |                 | MODTES     | 57.00 | CR   |          | 85.0     |         | 27M0G7W        |                          |       | Р      |          |
| HNG    | HNG10601       | -12.80   | 16.77   | 46.78  | 1.71          | 0.89                        | 149.15           | MODRSS        |        | 42.64           |                 | MODTES     | 57.00 | CR   |          | 84.0     |         | 27M0G7W        |                          |       | Р      |          |
| HNG    | HNG10602       | -12.80   | 16.77   | 46.78  | 1.71          | 0.89                        | 149.15           | MODRSS        |        | 42.64           |                 | MODTES     | 57.00 | CL   |          | 84.0     |         | 27M0G7W        |                          |       | Р      |          |
| HNG    | HNG10603       | -12.80   | 16.77   | 46.78  | 1.71          | 0.89                        | 149.15           | MODRSS        |        | 42.64           |                 | MODTES     | 57.00 | CL   |          | 84.0     |         | 27M0G7W        |                          | 37    | Р      |          |
| HOL    | HOL21300       | 38.20    | 5.12    | 51.96  | 1.00          | 1.00                        | 0.00             | MODRSS        |        | 44.44           |                 | MODTES     | 57.00 | CL   |          | 85.5     |         | 27M0G7W        |                          |       | Р      |          |
| HRV    | HRV14801       | -12.80   | 16.77   | 46.78  | 1.71          | 0.89                        | 149.15           | MODRSS        |        | 42.64           |                 | MODTES     | 57.00 | CR   |          | 84.0     |         | 27M0G7W        |                          |       | Р      |          |
| HRV    | HRV14802       | -12.80   | 16.77   | 46.78  | 1.71          | 0.89                        | 149.15           | MODRSS        |        | 42.64           |                 | MODTES     | 57.00 | CL   |          | 84.0     |         | 27M0G7W        |                          |       | Р      |          |

| 1      | 2              | 3        | 4       |       |               | 5                         |                  | 6             | 7      |                 | 3               | 9               |       |      | 10       | 11       | 12      | 13             | 14                       | 15    | 16     | 17       |
|--------|----------------|----------|---------|-------|---------------|---------------------------|------------------|---------------|--------|-----------------|-----------------|-----------------|-------|------|----------|----------|---------|----------------|--------------------------|-------|--------|----------|
| Admin. | Beam           | Orbital  | Bores   | ight  |               | e station a<br>haracteris |                  | Space station | Shaped | Space<br>anteni |                 | Earth s<br>ante |       | Pola | rization | e.i.r.p. | Power   | Designation of | Identity of<br>the space | Group | Status | Remarks  |
| symbol | identification | position | Long.   | Lat.  | Major<br>axis | Minor<br>axis             | Orien-<br>tation | antenna code  | beam   | Co-<br>polar    | Cross-<br>polar | Code            | Gain  | Туре | Angle    | c.a.a.p. | control | emission       | station                  | code  | Status | Keinarks |
| HRV    | HRV14803       | -12.80   | 16.77   | 46.78 | 1.71          | 0.89                      | 149.15           | MODRSS        |        | 42.64           |                 | MODTES          | 57.00 | CL   |          | 84.0     |         | 27M0G7W        |                          | 37    | Р      |          |
| I.     | 1 08200        | 9.00     | 12.67   | 40.74 | 1.99          | 1.35                      | 144.20           | MODRSS        |        | 40.14           |                 | MODTES          | 57.00 | CR   |          | 84.0     |         | 27M0G7W        |                          |       | Ρ      |          |
| IND    | IND03700       | 68.00    | 93.00   | 25.50 | 1.46          | 1.13                      | 40.00            | MODRSS        |        | 42.27           |                 | MODTES          | 57.00 | CL   |          | 84.0     |         | 27M0G7W        |                          |       | Р      |          |
| IND    | IND04701       | 68.00    | 93.30   | 11.10 | 1.92          | 0.60                      | 96.00            | MODRSS        |        | 43.83           |                 | MODTES          | 57.00 | CR   |          | 84.0     |         | 27M0G7W        |                          | 7E    | Р      |          |
| IND    | IND04702       | 68.00    | 93.30   | 11.10 | 1.92          | 0.60                      | 96.00            | MODRSS        |        | 43.83           |                 | MODTES          | 57.00 | CL   |          | 84.0     |         | 27M0G7W        |                          | 7E    | Р      |          |
| IND    | INDA_101       | 55.80    | 76.16   | 14.72 |               |                           |                  | CB_RSS_INDA   |        | 45.66           |                 | MODTES          | 57.00 | CR   |          | 84.0     |         | 27M0G7W        |                          | 7G    | Р      |          |
| IND    | INDA_102       | 55.80    | 76.16   | 14.72 |               |                           |                  | CB_RSS_INDA   |        | 45.66           |                 | MODTES          | 57.00 | CL   |          | 84.0     |         | 27M0G7W        |                          | 7G    | Р      |          |
| IND    | INDB_101       | 55.80    | 83.67   | 23.73 |               |                           |                  | CB_RSS_INDB   |        | 43.13           |                 | MODTES          | 57.00 | CR   |          | 84.0     |         | 27M0G7W        |                          | 7H    | Р      |          |
| IND    | INDB_102       | 55.80    | 83.67   | 23.73 |               |                           |                  | CB_RSS_INDB   |        | 43.13           |                 | MODTES          | 57.00 | CL   |          | 84.0     |         | 27M0G7W        |                          | 7H    | Р      |          |
| IND    | INDD_100       | 68.00    | 74.37   | 29.16 |               |                           |                  | CB_RSS_INDD   |        | 41.79           |                 | MODTES          | 57.00 | CR   |          | 84.0     |         | 27M0G7W        |                          |       | Р      |          |
| INS    | INS02800       | 80.20    | 113.60  | -1.40 | 6.73          | 3.33                      | 160.00           | MODRSS        |        | 30.94           |                 | MODTES          | 57.00 | CR   |          | 84.0     |         | 27M0G7W        |                          |       | Р      |          |
| INS    | INS03501       | 104.00   | 115.20  | -1.70 | 9.14          | 3.43                      | 170.00           | MODRSS        |        | 29.48           |                 | MODTES          | 57.00 | CL   |          | 84.0     |         | 27M0G7W        |                          | 7D    | Р      |          |
| INS    | INS03502       | 104.00   | 115.20  | -1.70 | 9.14          | 3.43                      | 170.00           | MODRSS        |        | 29.48           |                 | MODTES          | 57.00 | CR   |          | 84.0     |         | 27M0G7W        |                          | 7D    | Р      |          |
| IRL    | IRL21100       | -37.20   | -8.25   | 53.22 | 0.72          | 0.60                      | 157.56           | MODRSS        |        | 48.08           |                 | MODTES          | 57.00 | CR   |          | 84.0     |         | 27M0G7W        |                          |       | Р      |          |
| IRN    | IRN10900       | 34.00    | 54.20   | 32.40 | 3.82          | 1.82                      | 149.00           | MODRSS        |        | 36.03           |                 | MODTES          | 57.00 | CL   |          | 83.0     |         | 27M0G7W        |                          |       | Р      |          |
| ISL    | ISL04900       | -33.50   | -19.00  | 64.90 | 1.00          | 0.60                      | 177.00           | MODRSS        |        | 46.67           |                 | MODTES          | 57.00 | CL   |          | 83.0     |         | 27M0G7W        |                          |       | Р      |          |
| ISL    | ISL05000       | -33.50   | -14.94  | 63.79 | 1.52          | 0.60                      | 168.57           | MODRSS        |        | 44.86           |                 | MODTES          | 57.00 | CR   |          | 84.0     |         | 27M0G7W        |                          |       | Р      |          |
| ISR    | ISR11000       | -4.00    | 34.95   | 31.32 | 0.73          | 0.60                      | 110.02           | MODRSS        |        | 48.03           |                 | MODTES          | 57.00 | CR   |          | 84.0     |         | 27M0G7W        |                          |       | Р      |          |
| J      | 000BS-3N       | 109.85   | 134.50  | 31.50 | 3.52          | 3.30                      | 68.00            | MODRSS        |        | 33.80           |                 | MODTES          | 57.00 | CR   |          | 87.0     |         | 27M0F8W        | BS-3N                    | 02    | PE     |          |
| J      | J 10985        | 109.85   | 134.50  | 31.50 | 3.52          | 3.30                      | 68.00            | MODRSS        |        | 33.80           |                 | MODTES          | 57.00 | CR   |          | 87.0     |         | 34M5G7W        |                          | 02    | Р      |          |
| J      | J 11100        | 110.00   | 134.50  | 31.50 | 3.52          | 3.30                      | 68.00            | MODRSS        |        | 33.80           |                 | MODTES          | 57.00 | CR   |          | 87.0     |         | 34M5G7W        |                          | 02    | Р      |          |
| J      | J 1110E        | 110.00   | 134.50  | 31.50 | 3.52          | 3.30                      | 68.00            | MODRSS        |        | 33.80           |                 | MODTES          | 57.00 | CR   |          | 87.0     |         | 27M0F8W        | BS-3M                    | 02    | PE     |          |
| JOR    | JOR22400       | 11.00    | 37.55   | 34.02 | 1.47          | 0.91                      | 73.16            | MODRSS        |        | 43.19           |                 | MODTES          | 57.00 | CL   |          | 85.0     |         | 27M0G7W        |                          |       | Ρ      |          |
| KAZ    | KAZ06600       | 56.40    | 65.73   | 46.40 | 4.58          | 1.76                      | 177.45           | MODRSS        |        | 35.38           |                 | MODTES          | 57.00 | CL   |          | 84.0     |         | 27M0G7W        |                          |       | Р      |          |
| KEN    | KEN24900       | -0.80    | 37.99   | 0.88  | 2.06          | 1.30                      | 99.68            | MODRSS        |        | 40.17           |                 | MODTES          | 57.00 | CR   |          | 84.0     |         | 27M0G7W        |                          |       | Ρ      |          |
| KGZ    | KGZ07000       | 50.00    | 73.91   | 41.32 | 1.47          | 0.64                      | 5.05             | MODRSS        |        | 44.75           |                 | MODTES          | 57.00 | CR   |          | 84.0     |         | 27M0G7W        |                          |       | Р      |          |
| KIR    | KIR_100        | 176.00   | -170.31 | -0.56 |               |                           |                  | CB_RSS_KIRA   |        | 42.60           |                 | MODTES          | 57.00 | CL   |          | 84.0     |         | 27M0G7W        |                          |       | Р      |          |
| KOR    | KOR11201       | 116.00   | 127.50  | 36.00 | 1.24          | 1.02                      | 168.00           | MODRSS        |        | 43.43           |                 | MODTES          | 57.00 | CL   |          | 89.0     |         | 27M0G7W        |                          | 03    | Р      |          |

| 1      | 2              | 3        | 4      |        |               | 5                         |                  | 6             | 7      | 1               | 3                  | 9               | )     |      | 10       | 11       | 12      | 13             | 14                       | 15    | 16     | 17      |
|--------|----------------|----------|--------|--------|---------------|---------------------------|------------------|---------------|--------|-----------------|--------------------|-----------------|-------|------|----------|----------|---------|----------------|--------------------------|-------|--------|---------|
| Admin. | Beam           | Orbital  | Bores  | ight   |               | e station a<br>haracteris |                  | Space station | Shaped | Space<br>antenr | station<br>1a gain | Earth s<br>ante |       | Pola | rization | e.i.r.p. | Power   | Designation of | Identity of<br>the space | Group | Status | Demode  |
| symbol | identification | position | Long.  | Lat.   | Major<br>axis | Minor<br>axis             | Orien-<br>tation | antenna code  | beam   | Co-<br>polar    | Cross-<br>polar    | Code            | Gain  | Туре | Angle    | e.i.r.p. | control | emission       | station                  | code  | Status | Remarks |
| KOR    | KOR11202       | 116.00   | 127.50 | 36.00  | 1.24          | 1.02                      | 168.00           | MODRSS        |        | 43.43           |                    | MODTES          | 57.00 | CR   |          | 89.0     |         | 27M0G7W        |                          | 03    | Р      |         |
| KRE    | KRE28600       | 140.00   | 128.45 | 40.32  | 1.63          | 0.68                      | 18.89            | MODRSS        |        | 44.00           |                    | MODTES          | 57.00 | CL   |          | 87.0     |         | 27M0G7W        |                          |       | Р      |         |
| KWT    | KWT11300       | 11.00    | 47.48  | 29.12  | 0.60          | 0.60                      | 90.00            | MODRSS        |        | 48.88           |                    | MODTES          | 57.00 | CR   |          | 83.0     |         | 27M0G7W        |                          |       | Р      |         |
| LAO    | LAO28400       | 122.20   | 103.71 | 18.17  | 1.87          | 1.03                      | 123.99           | MODRSS        |        | 42.18           |                    | MODTES          | 57.00 | CR   |          | 84.0     |         | 33M0G7W        |                          |       | Р      |         |
| LBN    | LBN27900       | 11.00    | 37.55  | 34.02  | 1.47          | 0.91                      | 73.16            | MODRSS        |        | 43.19           |                    | MODTES          | 57.00 | CR   |          | 84.0     |         | 27M0G7W        |                          |       | Р      |         |
| LBR    | LBR24400       | -33.50   | -9.30  | 6.60   | 1.22          | 0.70                      | 133.00           | MODRSS        |        | 45.13           |                    | MODTES          | 57.00 | CR   |          | 84.0     |         | 27M0G7W        |                          |       | Р      | 5, 6    |
| LBY    | LBY28021       | -24.80   | 17.50  | 26.30  | 3.68          | 1.84                      | 130.00           | MODRSS        |        | 36.14           |                    | MODTES          | 57.00 | CL   |          | 84.0     |         | 27M0G7W        |                          |       | Р      |         |
| LIE    | LIE25300       | -18.80   | 10.31  | 49.47  | 1.82          | 0.92                      | 151.78           | MODRSS        |        | 42.19           |                    | MODTES          | 57.00 | CL   |          | 84.0     |         | 27M0G7W        |                          |       | Р      |         |
| LSO    | LSO30500       | 4.80     | 27.80  | -29.80 | 0.66          | 0.60                      | 36.00            | MODRSS        |        | 48.47           |                    | MODTES          | 57.00 | CL   |          | 84.0     |         | 27M0G7W        |                          |       | Р      |         |
| LTU    | LTU06100       | 23.20    | 24.52  | 56.11  |               |                           |                  | CB_RSS_LTUA   |        | 47.92           |                    | MODTES          | 57.00 | CR   |          | 84.0     |         | 27M0G7W        |                          |       | Р      |         |
| LUX    | LUX11400       | 28.20    | 5.21   | 49.20  | 0.60          | 0.60                      | 90.00            | MODRSS        |        | 48.88           |                    | MODTES          | 57.00 | CL   |          | 84.0     |         | 27M0G7W        |                          | 09    | Р      |         |
| LVA    | LVA06100       | 23.20    | 24.52  | 56.11  |               |                           |                  | CB_RSS_LVAA   |        | 47.92           |                    | MODTES          | 57.00 | CR   |          | 84.0     |         | 27M0G7W        |                          |       | Р      |         |
| MAU    | MAU100         | 29.00    | 58.61  | -15.88 |               |                           |                  | CB_RSS_MAUA   |        | 41.42           |                    | MODTES          | 57.00 | CL   |          | 84.0     |         | 27M0G7W        |                          |       | Р      |         |
| мсо    | MCO11600       | 34.20    | 7.40   | 43.70  | 0.60          | 0.60                      | 0.00             | MODRSS        |        | 48.88           |                    | MODTES          | 57.00 | CR   |          | 81.0     |         | 27M0G7W        |                          |       | Р      |         |
| MDA    | MDA06300       | 50.00    | 28.45  | 46.99  | 0.60          | 0.60                      | 90.00            | MODRSS        |        | 48.88           |                    | MODTES          | 57.00 | CR   |          | 84.0     |         | 27M0G7W        |                          |       | Р      |         |
| MDG    | MDG23600       | 29.00    | 46.20  | -18.60 | 2.57          | 0.80                      | 67.00            | MODRSS        |        | 41.32           |                    | MODTES          | 57.00 | CL   |          | 84.0     |         | 27M0G7W        |                          |       | Р      |         |
| MHL    | MHL00000       | 146.00   | 167.64 | 9.83   | 2.07          | 0.90                      | 157.42           | MODRSS        |        | 41.75           |                    | MODTES          | 57.00 | CR   |          | 84.0     |         | 27M0G7W        |                          |       | Р      |         |
| MKD    | MKD14800       | 22.80    | 21.53  | 41.50  | 0.60          | 0.60                      | 90.00            | MODRSS        |        | 48.88           |                    | MODTES          | 57.00 | CL   |          | 84.0     |         | 27M0G7W        |                          |       | Р      |         |
| MLA    | MLA100         | 91.50    | 108.07 | 3.92   |               |                           |                  | CB_RSS_MLAA   |        | 41.75           |                    | MODTES          | 57.00 | CR   |          | 84.0     |         | 27M0G7W        |                          |       | Р      |         |
| MLD    | MLD30600       | 50.00    | 73.10  | 6.00   | 0.60          | 0.60                      | 0.00             | MODRSS        |        | 48.88           |                    | MODTES          | 57.00 | CR   |          | 84.0     |         | 27M0G7W        |                          |       | Р      |         |
| MLI    | MLI_100        | -19.20   | -4.80  | 16.10  |               |                           |                  | CB_RSS_MLIA   |        | 41.11           |                    | MODTES          | 57.00 | CR   |          | 87.0     |         | 27M0G7W        |                          |       | Р      |         |
| MLT    | MLT14700       | 22.80    | 14.40  | 35.90  | 0.60          | 0.60                      | 0.00             | MODRSS        |        | 48.88           |                    | MODTES          | 57.00 | CR   |          | 84.0     |         | 27M0G7W        |                          |       | Р      |         |
| MNG    | MNG24800       | 74.00    | 101.95 | 46.79  | 3.32          | 1.04                      | 169.27           | MODRSS        |        | 39.07           |                    | MODTES          | 59.92 | CL   |          | 86.9     |         | 27M0G7W        |                          |       | Р      |         |
| MRC    | MRC20900       | -25.20   | -8.90  | 28.90  | 3.96          | 1.55                      | 50.00            | MODRSS        |        | 36.57           |                    | MODTES          | 57.00 | CR   |          | 80.0     |         | 27M0G7W        |                          |       | Р      |         |
| MTN    | MTN_100        | -36.80   | -11.24 | 20.91  |               |                           |                  | CB_RSS_MTNA   |        | 37.55           |                    | MODTES          | 57.00 | CR   |          | 86.0     |         | 27M0G7W        |                          |       | Р      |         |
| MWI    | MWI30800       | 4.80     | 33.79  | -13.25 | 1.56          | 0.70                      | 92.69            | MODRSS        |        | 44.10           |                    | MODTES          | 57.00 | CR   |          | 84.0     |         | 27M0G7W        |                          |       | Р      |         |
| NGR    | NGR11500       | -37.20   | 7.63   | 16.97  | 2.20          | 1.80                      | 100.58           | MODRSS        |        | 38.47           |                    | MODTES          | 57.00 | CL   |          | 84.0     |         | 27M0G7W        |                          |       | Р      |         |
| NOR    | NOR12000       | -0.80    | 16.70  | 61.58  | 1.84          | 0.95                      | 177.31           | MODRSS        |        | 42.02           |                    | MODTES          | 57.00 | CR   |          | 84.0     |         | 27M0G7W        |                          | 06    | Р      |         |
| NOR    | NOR12100       | -0.80    | 16.70  | 61.58  | 1.84          | 0.95                      | 177.31           | MODRSS        |        | 42.02           |                    | MODTES          | 57.00 | CL   |          | 84.0     |         | 27M0G7W        |                          | 06    | Р      |         |
| NRU    | NRU30900       | 134.00   | 167.00 | -0.50  | 0.60          | 0.60                      | 0.00             | MODRSS        |        | 48.88           |                    | MODTES          | 57.00 | CL   |          | 84.0     |         | 27M0G7W        |                          |       | Р      |         |

| 1      | 2              | 3        | 4       |        |               | 5                         |                  | 6             | 7      | 1               | 3               | 9               | )     |      | 10       | 11       | 12      | 13             | 14                       | 15    | 16     | 17       |
|--------|----------------|----------|---------|--------|---------------|---------------------------|------------------|---------------|--------|-----------------|-----------------|-----------------|-------|------|----------|----------|---------|----------------|--------------------------|-------|--------|----------|
| Admin. | Beam           | Orbital  | Bores   | ight   |               | e station a<br>haracteris |                  | Space station | Shaped | Space<br>antenr |                 | Earth s<br>ante |       | Pola | rization | e.i.r.p. | Power   | Designation of | Identity of<br>the space | Group | Status | Remarks  |
| symbol | identification | position | Long.   | Lat.   | Major<br>axis | Minor<br>axis             | Orien-<br>tation | antenna code  | beam   | Co-<br>polar    | Cross-<br>polar | Code            | Gain  | Туре | Angle    | c.a.a.p. | control | emission       | station                  | code  | Status | Keinarks |
| NZL    | NZL100         | 158.00   | -174.35 | -24.30 |               |                           |                  | CB_RSS_NZLA   |        | 48.88           |                 | MODTES          | 57.00 | CL   |          | 84.0     |         | 27M0G7W        |                          |       | Р      | 7        |
| OMA    | OMA12300       | 17.20    | 55.60   | 21.00  | 1.88          | 1.02                      | 100.00           | MODRSS        |        | 41.62           |                 | MODTES          | 57.00 | CL   |          | 85.0     |         | 27M0G7W        |                          |       | Р      |          |
| PHL    | PHL28500       | 98.00    | 121.30  | 11.10  | 3.46          | 1.76                      | 99.00            | MODRSS        |        | 36.60           |                 | MODTES          | 57.00 | CL   |          | 84.0     |         | 27M0G7W        |                          |       | Р      |          |
| PLW    | PLW00000       | 140.00   | 132.98  | 5.51   | 1.30          | 0.60                      | 55.41            | MODRSS        |        | 45.53           |                 | MODTES          | 57.00 | CR   |          | 84.0     |         | 27M0G7W        |                          |       | Р      |          |
| POL    | POL13200       | 50.00    | 19.71   | 52.18  | 1.22          | 0.63                      | 16.12            | MODRSS        |        | 45.59           |                 | MODTES          | 57.00 | CR   |          | 84.0     |         | 27M0G7W        |                          |       | Р      |          |
| POR    | POR_100        | -37.00   | -15.92  | 37.65  |               |                           |                  | CB_RSS_PORA   |        | 47.17           |                 | MODTES          | 57.00 | CR   |          | 84.0     |         | 27M0G7W        |                          |       | Р      |          |
| PSE    | YYY00001       | -13.20   | 34.99   | 31.86  | 0.60          | 0.60                      | 90.00            | MODRSS        |        | 48.88           |                 | MODTES          | 57.00 | CL   |          | 80.5     |         | 27M0G7W        |                          |       | Р      | 8        |
| QAT    | QAT24700       | 20.00    | 51.59   | 25.35  | 0.60          | 0.60                      | 90.00            | MODRSS        |        | 48.88           |                 | MODTES          | 57.00 | CL   |          | 84.0     |         | 27M0G7W        |                          |       | Р      |          |
| ROU    | ROU13600       | 50.00    | 25.12   | 45.75  | 1.17          | 0.73                      | 9.52             | MODRSS        |        | 45.15           |                 | MODTES          | 57.00 | CL   |          | 84.0     |         | 27M0G7W        |                          |       | Р      |          |
| RRW    | RRW31000       | 11.00    | 30.00   | -2.10  | 0.66          | 0.60                      | 42.00            | MODRSS        |        | 48.47           |                 | MODTES          | 57.00 | CR   |          | 81.0     |         | 27M0G7W        |                          |       | Р      |          |
| RUS    | RSTREA11       | 36.00    | 38.00   | 53.00  |               |                           |                  |               | COP    | 38.40           | 8.40            | MODTES          | 57.00 | CR   |          | 84.0     |         | 27M0F8W        | RST-1                    | 05    | PE     |          |
| RUS    | RSTREA12       | 36.00    | 38.00   | 53.00  |               |                           |                  |               | COP    | 38.40           | 8.40            | MODTES          | 57.00 | CL   |          | 84.0     |         | 27M0F8W        | RST-1                    | 05    | PE     |          |
| RUS    | RSTRED11       | 36.00    | 38.00   | 53.00  |               |                           |                  |               | COP    | 38.40           | 8.40            | MODTES          | 57.00 | CR   |          | 84.0     |         | 27M0G7W        | RST-1                    | 05    | PE     |          |
| RUS    | RSTRED12       | 36.00    | 38.00   | 53.00  |               |                           |                  |               | COP    | 38.40           | 8.40            | MODTES          | 57.00 | CL   |          | 84.0     |         | 27M0G7W        | RST-1                    | 05    | PE     |          |
| RUS    | RSTRSD11       | 36.00    | 38.00   | 53.00  |               |                           |                  |               | COP    | 38.40           | 8.40            | MODTES          | 57.00 | CR   |          | 84.0     |         | 27M0G7W        | RST-1                    | 05    | Р      |          |
| RUS    | RSTRSD12       | 36.00    | 38.00   | 53.00  |               |                           |                  |               | COP    | 38.40           | 8.40            | MODTES          | 57.00 | CL   |          | 84.0     |         | 27M0G7W        | RST-1                    | 05    | Р      |          |
| RUS    | RSTRSD21       | 56.00    | 65.00   | 63.00  |               |                           |                  |               | COP    | 38.40           | 8.40            | MODTES          | 57.00 | CR   |          | 84.0     |         | 27M0G7W        | RST-2                    | 14    | Р      |          |
| RUS    | RSTRSD22       | 56.00    | 65.00   | 63.00  |               |                           |                  |               | COP    | 38.40           | 8.40            | MODTES          | 57.00 | CL   |          | 84.0     |         | 27M0G7W        | RST-2                    | 14    | Р      |          |
| RUS    | RSTRSD31       | 86.00    | 97.00   | 62.00  |               |                           |                  |               | COP    | 38.40           | 8.40            | MODTES          | 57.00 | CR   |          | 84.0     |         | 27M0G7W        | RST-3                    | 33    | Р      |          |
| RUS    | RSTRSD32       | 86.00    | 97.00   | 62.00  |               |                           |                  |               | COP    | 38.40           | 8.40            | MODTES          | 57.00 | CL   |          | 84.0     |         | 27M0G7W        | RST-3                    | 33    | Р      |          |
| RUS    | RSTRSD51       | 140.00   | 158.00  | 56.00  |               |                           |                  |               | COP    | 38.40           | 8.40            | MODTES          | 57.00 | CR   |          | 84.0     |         | 27M0G7W        | RST-5                    | 35    | Р      |          |
| RUS    | RSTRSD52       | 140.00   | 158.00  | 56.00  |               |                           |                  |               | COP    | 38.40           | 8.40            | MODTES          | 57.00 | CL   |          | 84.0     |         | 27M0G7W        | RST-5                    | 35    | Р      |          |
| RUS    | RUS00401       | 110.00   | 118.22  | 51.52  |               |                           |                  |               | COP    | 38.40           | 8.40            | MODTES          | 57.00 | CR   |          | 84.0     |         | 27M0G7W        | RUS-4                    | 34    | Р      |          |
| RUS    | RUS00402       | 110.00   | 118.22  | 51.52  |               |                           |                  |               | COP    | 38.40           | 8.40            | MODTES          | 57.00 | CL   |          | 84.0     |         | 27M0G7W        | RUS-4                    | 34    | Р      |          |
| s      | S 13800        | 5.00     | 17.00   | 61.50  | 2.00          | 1.00                      | 10.00            | MODRSS        |        | 41.44           |                 | MODTES          | 57.00 | CL   |          | 84.0     |         | 27M0G7W        |                          | 04    | Р      |          |
| S      | S 13900        | 5.00     | 17.00   | 61.50  | 2.00          | 1.00                      | 10.00            | MODRSS        |        | 41.44           |                 | MODTES          | 57.00 | CL   |          | 84.0     |         | 27M0G7W        |                          | 04    | Р      |          |
| SCG*   | SCG14800       | -7.00    | 20.50   | 43.98  | 0.91          | 0.60                      | 145.16           | MODRSS        |        | 47.07           |                 | MODTES          | 57.00 | CL   |          | 84.0     |         | 27M0G7W        |                          |       | Р      |          |
| SEY    | SEY00000       | 42.50    | 51.86   | -7.23  | 2.43          | 1.04                      | 27.51            | MODRSS        |        | 40.44           |                 | MODTES          | 57.00 | CR   |          | 84.0     |         | 27M0G7W        |                          |       | Р      |          |

<sup>-</sup>

\*

Note by the Secretariat: This designation replaces the former designation "YUG" which was used previously as a three-letter code for the Administration of Serbia and Montenegro.

| 1      | 2              | 3        | 4       |        |               | 5                         |                  | 6             | 7      | 1               | 8               | 9          | )     |      | 10       | 11       | 12      | 13             | 14                       | 15    | 16     | 17      |
|--------|----------------|----------|---------|--------|---------------|---------------------------|------------------|---------------|--------|-----------------|-----------------|------------|-------|------|----------|----------|---------|----------------|--------------------------|-------|--------|---------|
| Admin. | Beam           | Orbital  | Boresi  | ight   |               | e station a<br>haracteris |                  | Space station | Shaped | Space<br>antenr |                 | Earth ante |       | Pola | rization | e.i.r.p. | Power   | Designation of | Identity of<br>the space | Group | Status | Remarks |
| symbol | identification | position | Long.   | Lat.   | Major<br>axis | Minor<br>axis             | Orien-<br>tation | antenna code  | beam   | Co-<br>polar    | Cross-<br>polar | Code       | Gain  | Туре | Angle    | c.a.a.p. | control | emission       | station                  | code  | Status | Remarks |
| SLM    | SLM00000       | 128.00   | 159.27  | -8.40  | 1.35          | 1.08                      | 118.59           | MODRSS        |        | 42.81           |                 | MODTES     | 57.00 | CL   |          | 84.0     |         | 27M0G7W        |                          |       | Р      |         |
| SMO    | SMO05700       | -178.00  | -171.70 | -13.87 | 0.60          | 0.60                      | 90.00            | MODRSS        |        | 48.88           |                 | MODTES     | 57.00 | CL   |          | 84.0     |         | 27M0G7W        |                          |       | Ρ      |         |
| SMR    | SMR31100       | -36.80   | 12.50   | 43.90  | 0.60          | 0.60                      | 0.00             | MODRSS        |        | 48.88           |                 | MODTES     | 57.00 | CL   |          | 83.0     |         | 27M0G7W        |                          |       | Ρ      |         |
| SNG    | SNG15100       | 88.00    | 103.86  | 1.42   | 0.92          | 0.72                      | 175.12           | MODRSS        |        | 46.25           |                 | MODTES     | 57.00 | CL   |          | 84.0     |         | 27M0G7W        |                          |       | Ρ      |         |
| SRL    | SRL25900       | -33.50   | -11.80  | 8.60   | 0.78          | 0.68                      | 114.00           | MODRSS        |        | 47.20           |                 | MODTES     | 57.00 | CR   |          | 84.0     |         | 27M0G7W        |                          |       | Ρ      |         |
| STP    | STP24100       | -7.00    | 7.00    | 0.80   | 0.60          | 0.60                      | 0.00             | MODRSS        |        | 48.88           |                 | MODTES     | 57.00 | CL   |          | 84.0     |         | 27M0G7W        |                          |       | Ρ      |         |
| SUI    | SUI14000       | -18.80   | 10.31   | 49.47  | 1.82          | 0.92                      | 151.78           | MODRSS        |        | 42.19           |                 | MODTES     | 57.00 | CL   |          | 84.0     |         | 27M0G7W        |                          |       | Ρ      |         |
| SVK    | SVK14401       | -12.80   | 16.77   | 46.78  | 1.71          | 0.89                      | 149.15           | MODRSS        |        | 42.64           |                 | MODTES     | 57.00 | CR   |          | 84.0     |         | 27M0G7W        |                          |       | Р      |         |
| SVK    | SVK14402       | -12.80   | 16.77   | 46.78  | 1.71          | 0.89                      | 149.15           | MODRSS        |        | 42.64           |                 | MODTES     | 57.00 | CL   |          | 84.0     |         | 27M0G7W        |                          |       | Р      |         |
| SVK    | SVK14403       | -12.80   | 16.77   | 46.78  | 1.71          | 0.89                      | 149.15           | MODRSS        |        | 42.64           |                 | MODTES     | 57.00 | CL   |          | 84.0     |         | 27M0G7W        |                          | 37    | Р      |         |
| SVN    | SVN14800       | 33.80    | 15.01   | 46.18  | 0.60          | 0.60                      | 90.00            | MODRSS        |        | 48.88           |                 | MODTES     | 57.00 | CR   |          | 82.0     |         | 27M0G7W        |                          |       | Р      |         |
| SWZ    | SWZ31300       | 4.80     | 31.39   | -26.44 | 0.60          | 0.60                      | 90.00            | MODRSS        |        | 48.88           |                 | MODTES     | 57.00 | CR   |          | 82.0     |         | 27M0G7W        |                          |       | Р      |         |
| SYR    | SYR22900       | 11.00    | 37.55   | 34.02  | 1.47          | 0.91                      | 73.16            | MODRSS        |        | 43.19           |                 | MODTES     | 57.00 | CL   |          | 84.0     |         | 27M0G7W        |                          | 53    | Р      |         |
| SYR    | SYR33900       | 11.00    | 37.60   | 34.20  | 1.32          | 0.88                      | 74.00            | MODRSS        |        | 43.80           |                 | MODTES     | 57.00 | CL   |          | 84.0     |         | 27M0G7W        |                          | 53    | Р      |         |
| TCD    | TCD14300       | 17.00    | 18.39   | 15.52  | 3.21          | 2.05                      | 83.26            | MODRSS        |        | 36.26           |                 | MODTES     | 57.00 | CR   |          | 84.0     |         | 27M0G7W        |                          |       | Р      |         |
| THA    | THA14200       | 98.00    | 100.75  | 12.88  | 2.80          | 1.82                      | 93.77            | MODRSS        |        | 37.38           |                 | MODTES     | 57.00 | CR   |          | 84.0     |         | 27M0G7W        |                          |       | Р      |         |
| TJK    | TJK06900       | 38.00    | 71.14   | 38.41  | 1.21          | 0.73                      | 155.31           | MODRSS        |        | 45.00           |                 | MODTES     | 57.00 | CL   |          | 82.0     |         | 27M0G7W        |                          |       | Р      |         |
| ткм    | TKM06800       | 50.00    | 59.24   | 38.83  | 2.26          | 1.02                      | 166.64           | MODRSS        |        | 40.81           |                 | MODTES     | 57.00 | CL   |          | 85.7     |         | 27M0G7W        |                          |       | Р      |         |
| TMP    | TMP00000       | 128.00   | 126.03  | -8.72  | 0.66          | 0.60                      | 13.92            | MODRSS        |        | 48.50           |                 | MODTES     | 57.00 | CR   |          | 84.0     |         | 27M0G7W        |                          |       | Р      | 10      |
| TON    | TON21500       | 170.75   | -175.23 | -18.19 | 1.59          | 0.60                      | 71.33            | MODRSS        |        | 44.64           |                 | MODTES     | 57.00 | CR   |          | 84.0     |         | 27M0G7W        |                          |       | Р      |         |
| TUN    | TUN15000       | -25.20   | 9.50    | 33.50  | 1.88          | 0.72                      | 135.00           | MODRSS        |        | 43.13           |                 | MODTES     | 57.00 | CR   |          | 84.0     |         | 27M0G7W        |                          | 55    | Р      |         |
| TUN    | TUN27200       | -25.20   | 2.50    | 32.00  | 3.59          | 1.75                      | 175.00           | MODRSS        |        | 36.47           |                 | MODTES     | 57.00 | CR   |          | 84.0     |         | 27M0G7W        |                          | 55    | Р      |         |
| TUR    | TUR14500       | 42.00    | 35.14   | 38.99  | 3.19          | 1.10                      | 0.03             | MODRSS        |        | 39.00           |                 | MODTES     | 57.00 | CL   |          | 84.0     |         | 27M0G7W        |                          | 36    | Р      |         |
| TUV    | TUV00000       | 176.00   | 177.61  | -7.11  | 0.94          | 0.60                      | 137.58           | MODRSS        |        | 46.93           |                 | MODTES     | 57.00 | CR   |          | 84.0     |         | 27M0G7W        |                          |       | Р      |         |
| TZA    | TZA22500       | 11.00    | 34.60   | -6.20  | 2.41          | 1.72                      | 129.00           | MODRSS        |        | 38.27           |                 | MODTES     | 57.00 | CR   |          | 84.0     |         | 27M0G7W        |                          |       | Р      |         |
| UAE    | UAE27400       | 52.50    | 53.98   | 24.37  | 1.23          | 0.84                      | 6.62             | MODRSS        |        | 44.31           |                 | MODTES     | 57.00 | CR   |          | 84.0     |         | 27M0G7W        |                          |       | Р      |         |
| UGA    | UGA05100       | 17.00    | 32.20   | 1.04   | 1.50          | 1.02                      | 68.73            | MODRSS        |        | 42.62           |                 | MODTES     | 57.00 | CR   |          | 84.0     |         | 27M0G7W        |                          |       | Р      |         |
| UKR    | UKR06300       | 38.20    | 31.82   | 48.19  | 2.32          | 0.95                      | 177.32           | MODRSS        |        | 41.01           |                 | MODTES     | 57.00 | CR   |          | 84.0     |         | 27M0G7W        |                          |       | Р      |         |
| USA    | GUM33101       | 122.00   | 155.56  | 13.21  |               |                           |                  | CB_RSS_GUMA   |        | 43.61           |                 | MODTES     | 57.00 | CR   |          | 87.0     |         | 27M0G7W        |                          | 7C    | Р      |         |
| USA    | GUM33102       | 122.00   | 155.56  | 13.21  |               |                           |                  | CB_RSS_GUMA   |        | 43.61           |                 | MODTES     | 57.00 | CL   |          | 87.0     |         | 27M0G7W        |                          | 7C    | Р      |         |

| 1      | 2              | 3        | 4       |        |               | 5                         |                  | 6             | 7      | 8                 | 1               | 9               | )     |      | 10       | 11       | 12      | 13             | 14                   | 15    | 16     | 17      |
|--------|----------------|----------|---------|--------|---------------|---------------------------|------------------|---------------|--------|-------------------|-----------------|-----------------|-------|------|----------|----------|---------|----------------|----------------------|-------|--------|---------|
| Admin. | Beam           | Orbital  | Boresi  | ight   |               | e station a<br>haracteris |                  | Space station | Shaped | Space :<br>antenn |                 | Earth s<br>ante |       | Pola | rization | e.i.r.p. | Power   | Designation of | Identity of          | Group | Status | Remarks |
| symbol | identification | position | Long.   | Lat.   | Major<br>axis | Minor<br>axis             | Orien-<br>tation | antenna code  | beam   | Co-<br>polar      | Cross-<br>polar | Code            | Gain  | Туре | Angle    | e.i.r.p. | control | emission       | the space<br>station | code  | Status | Remarks |
| USA    | MRA33200       | 121.80   | 155.56  | 13.21  |               |                           |                  | CB_RSS_MRAA   |        | 43.61             |                 | MODTES          | 57.00 | CR   |          | 91.0     |         | 27M0G7W        |                      |       | Ρ      |         |
| USA    | PLM33200       | 170.00   | -145.55 | 19.50  |               |                           |                  | CB_RSS_PLMA   |        | 39.35             |                 | MODTES          | 57.00 | CL   |          | 87.0     |         | 27M0G7W        |                      |       | Ρ      |         |
| USA    | USAA_101       | 170.00   | -145.55 | 19.50  |               |                           |                  | CB_RSS_USAA   |        | 39.35             |                 | MODTES          | 57.00 | CR   |          | 87.0     |         | 27M0G7W        |                      | 7A    | Р      |         |
| USA    | USAA_102       | 170.00   | -145.55 | 19.50  |               |                           |                  | CB_RSS_USAA   |        | 39.35             |                 | MODTES          | 57.00 | CL   |          | 87.0     |         | 27M0G7W        |                      | 7A    | Р      |         |
| UZB    | UZB07100       | 33.80    | 63.80   | 41.21  | 2.56          | 0.89                      | 159.91           | MODRSS        |        | 40.84             |                 | MODTES          | 57.00 | CR   |          | 82.0     |         | 27M0G7W        |                      |       | Р      |         |
| VTN    | VTN32500       | 107.00   | 106.84  | 14.21  | 3.43          | 1.76                      | 109.43           | MODRSS        |        | 36.64             |                 | MODTES          | 57.00 | CR   |          | 84.0     |         | 27M0G7W        |                      |       | Р      |         |
| VUT    | VUT12801       | 140.00   | 168.00  | -16.40 | 1.52          | 0.68                      | 87.00            | MODRSS        |        | 44.30             |                 | MODTES          | 57.00 | CL   |          | 84.0     |         | 27M0G7W        |                      | 7B    | Р      |         |
| VUT    | VUT12802       | 140.00   | 168.00  | -16.40 | 1.52          | 0.68                      | 87.00            | MODRSS        |        | 44.30             |                 | MODTES          | 57.00 | CR   |          | 84.0     |         | 27M0G7W        |                      | 7B    | Р      |         |
| ZMB    | ZMB31400       | -0.80    | 27.50   | -13.10 | 2.38          | 1.48                      | 39.00            | MODRSS        |        | 38.98             |                 | MODTES          | 57.00 | CR   |          | 84.0     |         | 27M0G7W        |                      |       | Р      |         |
| ZWE    | ZWE13500       | -0.80    | 29.60   | -18.80 | 1.46          | 1.36                      | 37.00            | MODRSS        |        | 41.47             |                 | MODTES          | 57.00 | CL   |          | 85.0     |         | 27M0G7W        |                      |       | Р      |         |

# ANNEX 3

# Technical data used in establishing the provisions and associated Plans and Regions 1 and 3 feeder-link List, which should be used for their application<sup>36</sup> (Rev.WRC-03)

**MOD** COM6/341/22 (B14/365/41) (R7/411/211)

## 2.2 Rain attenuation

...

Step 6 remains the same except the frequency dependent coefficients *k* and  $\alpha$  shall be obtained from Recommendation ITU-R P.838-3. (WRC-07)

•••

### APPENDIX 30B (Rev.WRC-07)

# Provisions and associated Plan for the fixed-satellite service in the frequency bands 4500-4800 MHz, 6725-7025 MHz, 10.70-10.95 GHz, 11.20-11.45 GHz and 12.75-13.25 GHz

#### TABLE OF CONTENTS

Page

| MOD        | COM5/385/1B (B18/405/2)                                                                                                                                             |   |
|------------|---------------------------------------------------------------------------------------------------------------------------------------------------------------------|---|
| Article 1  | Objective of the provisions and associated Plan                                                                                                                     |   |
| Article 2  | Definitions                                                                                                                                                         |   |
| Article 3  | Frequency bands                                                                                                                                                     |   |
| Article 4  | Execution of the provisions and associated Plan                                                                                                                     |   |
| Article 6  | Procedures for the conversion of an allotment into an assignment, for the introduction of an additional system or for the modification to an assignment in the List |   |
| Article 7  | Procedure for the addition of a new allotment to the Plan for a new<br>Member State of the Union                                                                    | 1 |
| Article 8  | Procedure for notification and recording in the Master Register of assignments in the planned bands for the fixed-satellite service                                 | 1 |
| Article 9  | General provisions                                                                                                                                                  | 1 |
| Article 10 | Plan for the fixed-satellite service in the frequency bands 4500-<br>4800 MHz, 6725-7025 MHz, 10.70-10.95 GHz, 11.20-11.45 GHz and<br>12.75-13.25 GHz               | 1 |
| Article 11 | Period of validity of the provisions and associated Plan                                                                                                            | 3 |

### ANNEXES

| Annex 1 | Parameters used in characterizing the fixed-satellite service Plan                          | 30 |
|---------|---------------------------------------------------------------------------------------------|----|
| Annex 3 | Limits applicable to submissions received under Article 6 or Article 7                      | 28 |
| Annex 4 | Criteria for determining whether an allotment or an assignment is considered to be affected | 39 |

# ARTICLE 1

# Objective of the provisions and associated Plan

MOD COM5/385/1 (B18/405/3)

1.2 The procedures prescribed in this Appendix shall in no way prevent the implementation of assignments in conformity with the national allotments of the Plan. (WRC-07)

# ARTICLE 2

## Definitions

MOD COM5/385/2 (B18/405/4)

2.2 *Plan:* The Plan for the fixed-satellite service in the frequency bands contained in this Appendix, consisting of national allotments. (WRC-07)

ADD COM5/385/3 (B18/405/5)

2.2bis List of assignments (hereinafter, called the "List"): The List associated with the Plan containing assignments resulting from the successful application of the provisions of Article 6 of Appendix **30B** or the application of Resolution **148 (WRC-07)**. (WRC-07)

MOD COM5/385/4 (B18/405/6)

2.3 *Allotment:* For the purpose of this Appendix, an allotment comprises:

– a nominal orbital position;

 a bandwidth of 800 MHz (up-link and down-link) in the frequency bands listed in Article 3 of this Appendix;

a service area for national coverage. (WRC-07)

MOD COM5/385/5 (B18/405/7)

2.4 *Existing systems:* Those satellite systems in the frequency bands covered by this Appendix which are identified in Resolution **148 (WRC-07)**. (WRC-07)

SUP COM5/385/6 (B18/405/8)

2.5

MOD COM5/385/7 (B18/405/9)

2.6 *Additional system:* For the application of the provisions of this Appendix, an additional system is a system for which the assignments submitted by an administration are not the result of conversion of an allotment into assignments. When submitting an additional system, the national allotment in the Plan of the submitting administration shall be retained. An additional system may also be submitted on behalf of a group of named administrations, with one administration designated to act as the notifying administration in respect of that additional system. (WRC-07)

ADD COM5/385/8 (B18/405/10)

2.6*bis* When submitting additional system(s), administrations shall fully comply with the requirements stipulated in Article 44 of the ITU Constitution. In particular, these administrations shall limit the number of orbital positions and associated spectrum so that:

a) the orbital/spectrum natural resources are used rationally, efficiently and economically; and

b) the use of multiple orbital locations to cover the same service area is avoided. (WRC-07)

SUP COM5/385/9 (B18/405/11)

## ARTICLE 5 (WRC-03)

# The Plan and the associated List of assignments

MOD COM5/385/10 (B18/405/12)

## ARTICLE 6 (Rev.WRC-07)

MOD COM5/385/11 (B18/405/13)

# Procedures for the conversion of an allotment into an assignment, for the introduction of an additional system or for the modification of an assignment in the List<sup>1, 1A</sup> (WRC-07)

MOD COM5/385/12 (B18/405/14)

ADD COM5/385/13 (B18/405/15)

<sup>&</sup>lt;sup>1</sup> If the payments are not received in accordance with the provisions of Council Decision 482, as amended, on the implementation of cost recovery for satellite network filings, the Bureau shall cancel the publication specified in § 6.7 and/or 6.23 and the corresponding entries in the List under § 6.23 and/or 6.25, as appropriate, and reinstate any allotments back into the Plan after informing the administration concerned. The Bureau shall inform all administrations of such action and that the network specified in the publication in question no longer has to be taken into consideration by the Bureau and other administrations. The Bureau shall send a reminder to the notifying administration not later than two months prior to the deadline for the payment in accordance with the above-mentioned Council Decision 482, unless the payment has already been received. See also Resolution **905 (WRC-07)**. (WRC-07)

<sup>&</sup>lt;sup>1A</sup> Resolution **49** (**Rev.WRC-07**) applies.

| 270 | AP 30B                                                                                                                                                                 |
|-----|------------------------------------------------------------------------------------------------------------------------------------------------------------------------|
| SUP | COM5/385/14 (B18/405/16)                                                                                                                                               |
|     | Section I – Procedure for conversion of an allotment into an assignment                                                                                                |
| SUP | COM5/385/15 (B18/405/17)                                                                                                                                               |
|     | Section IA – Procedure for conversion of an allotment into an assignment<br>that is not in conformity with Part A of the Plan<br>or that does not comply with Annex 3B |
| SUP | COM5/385/16 (B18/405/18)                                                                                                                                               |
|     | Section IB – Procedure for recording in the List of the existing systems contained in Part B of the Plan                                                               |
| SUP | COM5/385/17 (B18/405/19)                                                                                                                                               |
|     | Section II – Procedure for the introduction of a subregional system                                                                                                    |

A D30P

MOD COM5/385/18 (B18/405/20)

276

6.1 When an administration intends to convert an allotment into an assignment or when an administration, or one acting on behalf of a group of named administrations<sup>1B</sup>, intends to introduce an additional system or modify the characteristics of assignments in the List that have been brought into use, it shall, not earlier than eight years and not later than two years before the planned date of bringing the assignment into use, send to the Bureau the information specified in Appendix **4**<sup>1C, 1D</sup>. (WRC-07)

ADD COM5/385/19 (B18/405/21)

<sup>1D</sup> Submissions for additional systems may include use of only space-to-Earth or only Earth-to-space links.

ADD COM5/385/20 (B18/405/22)

6.2 If the information received by the Bureau under § 6.1 is found to be incomplete, the Bureau shall immediately seek any clarification required and information not provided from the administration concerned.

SUP COM5/385/21 (B18/405/23)

6.39 to 6.42

<sup>&</sup>lt;sup>1B</sup> Whenever, under § 6.1, an administration acts on behalf of a group of named administrations, all members of that group retain the right to respond in respect of their own allotments or assignments.

<sup>&</sup>lt;sup>1C</sup> Submissions may include conversion of the 6/4 GHz or the 13/10-11 GHz portion (both uplink and downlink) of an allotment into an assignment provided that the orbital location of the assignment is the same as the unconverted portion of the allotment.

MOD COM5/385/22 (B18/405/24)

6.3 Upon receipt of a complete notice under § 6.1, the Bureau shall examine it with respect to its conformity with:

- *a)* the Table of Frequency Allocations and the other provisions<sup>1E</sup> of the Radio Regulations, except those provisions relating to conformity with the fixed-satellite service Plan; *and*
- b) Annex 3 to this Appendix.

ADD COM5/385/23 (B18/405/25)

<sup>1E</sup> The "other provisions" shall be identified and included in the Rules of Procedure.

### ADD COM5/385/24 (B18/405/26)

6.4 When the examination with respect to § 6.3 leads to an unfavourable finding, the relevant part of the notice shall be returned to the notifying administration with an indication of the appropriate action.

6.5 When the examination of each assignment in a notice received under § 6.1 with respect to § 6.3 leads to a favourable finding, the Bureau shall use the method of Annex 4 to determine administrations whose:

- *a*) allotments in the Plan; or
- b) assignments which appear in the List; or
- c) assignments which the Bureau has previously examined under this paragraph after receiving complete information in accordance with § 6.1 of this Article,

are considered as being affected by any assignment in that notice.

6.6 The Bureau shall then identify those administrations whose territories have been included in the service area of the assignment under examination. The notifying administration shall seek the agreement of any administration whose territory is partially or wholly included in the intended service area of the assignment.

6.7 The Bureau shall publish, in a Special Section of its International Frequency Information Circular (BR IFIC), the complete information received under § 6.1 and examined under § 6.5, together with:

- *a)* the names of the administrations identified under § 6.5 and the corresponding allotments in the Plan, assignments in the List and assignments for which the Bureau has previously received complete information in accordance with § 6.1 and which it has examined under § 6.5 of this Article;
- b) the names of the administrations identified under 6.6.

6.8 Following the examination under § 6.5 and 6.6, the Bureau shall immediately send a telegram or fax to the administration that has submitted the notice under § 6.1, drawing attention to the requirement to seek and obtain the agreement of those administrations identified in the Special Section of the BR IFIC published under § 6.7.

6.9 The Bureau shall also send a telegram or fax to each administration listed in the Special Section of the BR IFIC published under § 6.7, drawing its attention to the information it contains.

6.10 Comments from administrations identified as affected under § 6.5 in the Special Section of the BR IFIC published under § 6.7 shall be sent to the Bureau and to the administration that has submitted the notice under § 6.1, either directly or through the Bureau, within a period of four months following the date of the publication in the BR IFIC. When an administration has not replied within this four-month period, it is deemed that this administration has not agreed to the proposed assignment, unless the provisions of § 6.13 to 6.15 are applied.

The above-mentioned four-month period shall be extended for an administration that has requested the assistance of the Bureau by up to thirty days following the date on which the Bureau communicated the result of its action.

6.11 Thirty days prior to the expiry of the same four month period, the Bureau shall dispatch a reminder telegram or fax to each administration listed in the Special Section published under § 6.7 which has not made its comments under § 6.10, bringing the matter to its attention.

6.12 An administration which considers that it should have been identified as affected in the publication referred to under § 6.7 above shall, within four months of the date of publication of the relevant BR IFIC, request the Bureau to include its name in the publication while providing the reasons therefor. The Bureau shall study this information on the basis of Annex 4 and shall inform both the affected administration and the administration that submitted the notice of its conclusions. Should the Bureau agree to the administration's request, it shall publish an addendum to the publication under § 6.7.

6.13 After the same time period as specified in § 6.10, the notifying administration may request the Bureau to assist in respect of an administration which has not replied within this time period.

6.14 The Bureau, acting on a request for assistance under § 6.13, shall send a reminder to the administration which has not replied, requesting a decision.

6.14*bis* Fifteen days before the expiry of the 30-day period referred to in § 6.15, the Bureau shall send a reminder to the above-mentioned administration drawing its attention to the consequence of no reply.

6.15 If no decision is communicated to the Bureau within thirty days after the date of dispatch of the reminder under § 6.14, it shall be deemed that the administration which has not given a decision has agreed to the proposed assignment.

6.16 An administration may at any time during or after the above-mentioned four-month period inform the Bureau about its objection to being included in the service area of any assignment, even if this assignment has been entered in the List. The Bureau shall then inform the administration responsible for the assignment and exclude the territory and test points that are within the territory of the objecting administration from the service area. The Bureau shall update the reference situation without reviewing the previous examinations.

6.17 If agreements have been reached with administrations published in accordance with § 6.7, the administration proposing the new or modified assignment may request the Bureau to have the assignment entered into the List, indicating the final characteristics of the assignment together with the names of the administrations with which agreement has been reached. For this purpose, it shall send to the Bureau the information specified in Appendix **4**. In submitting the notice, the administration may request the Bureau to examine the notice under § 6.19, 6.21 and 6.22 (entry into the List) and Article 8 of this Appendix (notification).

6.18 If the information received by the Bureau under § 6.17 is found to be incomplete, the Bureau shall immediately seek any clarification required and information not provided from the administration concerned.

6.19 Upon receipt of a complete notice under § 6.17, the Bureau shall examine each assignment in the notice:

- *a)* with respect to the requirement for the notifying administration to seek the agreement of those administrations identified in § 6.6;
- *b)* with respect to its conformity with respect to the Table of Frequency Allocations and the other provisions<sup>1F</sup> of the Radio Regulations, except those provisions relating to conformity with the fixed-satellite service Plan; and
- *c)* with respect to its conformity with Annex 3 to this Appendix.

ADD COM5/385/25 (B18/405/27)

#### ADD COM5/385/26 (B18/405/28)

6.20 When the examination with respect to § 6.19 of an assignment received under § 6.17 leads to an unfavourable finding, the notice shall be returned to the notifying administration with an indication that subsequent resubmission under § 6.17 will be considered with a new date of receipt.

<sup>&</sup>lt;sup>1F</sup> The "other provisions" shall be identified and included in the Rules of Procedure.

6.21 When the examination with respect to § 6.19 of an assignment received under § 6.17 leads to a favourable finding, the Bureau shall use the method of Annex 4 to examine if the affected administrations and the corresponding:

- a) allotments in the Plan;
- b) assignments which appear in the List at the date of receipt of the examined notice submitted under § 6.1;
- c) assignments for which the Bureau has previously received complete information in accordance with § 6.1 and has conducted the examination under § 6.5 of this Article at the date of receipt of the examined notice submitted under § 6.1;

indicated in the Special Section published under § 6.7 and whose agreement has not been provided under § 6.17 are still considered as being affected by that assignment.

6.22 The Bureau shall determine if the final characteristics of an assignment received under § 6.17 cause more interference by checking if they decrease the uplink and/or downlink single-entry C/I value of an allotment in the Plan or an assignment in the List or an assignment for which the Bureau has received complete information in accordance with this Article before the date of receipt of the complete notice under § 6.17. If the final characteristics cause more interference than was produced by the characteristics previously submitted under § 6.1 to an allotment in the Plan or assignment in the List or assignment for which the Bureau has received complete information in accordance with this Article, the Bureau shall use the method of Annex 4 to determine whether that allotment or assignment is considered as being affected by the proposed assignment without the explicit agreement of the identified administrations.

SUP COM5/385/27 (B18/405/29)

6.43 bis

ADD COM5/385/28 (B18/405/30)

6.23 In the event of a favourable finding under § 6.21 and 6.22, the Bureau shall enter the proposed assignment in the List<sup>1G</sup> and publish in a Special Section of its BR IFIC the characteristics of the assignment received under § 6.17, together with the names of administrations with which the provisions of this Article have been successfully applied. The administration may then notify the assignment in accordance with Article 8 of this Appendix.

ADD COM5/385/29 (B18/405/31)

### ADD COM5/385/30 (B18/405/32)

6.24 When the examination under § 6.21 or 6.22 leads to an unfavourable finding, the Bureau shall return the notice received under § 6.17 to the notifying administration together with the names of the administrations with which necessary agreements under § 6.21 or 6.22 have not been provided and with an indication that subsequent resubmission under § 6.17 will be considered with a new date of receipt.

<sup>&</sup>lt;sup>1G</sup> In the case of a conversion of an allotment into an assignment, the part of the allotment that has been converted shall be removed from the Plan and the reference situation shall be updated.

6.25 After a notice is returned under § 6.24, should the notifying administration resubmit the notice and insist upon its reconsideration, the Bureau, on the condition of a favourable finding under § 6.21 and 6.22 with respect to allotments in the Plan, shall enter the assignment provisionally in the List, with an indication of those administrations whose assignments were the basis of the unfavourable finding. The entry in the List shall be changed from provisional to definitive only if the Bureau is informed that all required agreements have been obtained.

6.26 Notices submitted under § 6.25 shall also include a signed commitment by the notifying administration, indicating that use of an assignment recorded in the List under § 6.25 shall not cause unacceptable interference to, nor claim protection from, those assignments for which agreement still needs to be obtained.

6.27 When an assignment is entered provisionally in the List under the provisions of § 6.25, that assignment shall not be taken into account in updating the reference situation of those assignments which were the basis for the unfavourable finding. If the Bureau is informed that an agreement has been reached with respect to a given assignment, the reference situation of this assignment shall be updated.

6.28 Should the assignments that were the basis of the unfavourable finding not be brought into use within the period specified in § 6.1, then the status of the assignment in the List shall be reviewed accordingly.

6.29 Should unacceptable interference be caused by an assignment entered in the List under § 6.25 to any assignment in the List which was the basis of the disagreement, the notifying administration of the assignment entered in the List under § 6.25 shall, upon receipt of advice thereof, immediately eliminate this unacceptable interference.

SUP COM5/385/31 (B18/405/33)

6.44 to 6.53

MOD COM5/385/32 (B18/405/34)

6.30 When an assignment included in the List is no longer required, the notifying administration shall so inform the Bureau.

ADD COM5/385/33 (B18/405/35)

6.31 The date of bringing into use may be extended by the notifying administration up to no more than eight years from the date of receipt by the Bureau of the complete notice under § 6.1.

6.32 Thirty days prior to the date of bringing into use under § 6.31, the Bureau shall dispatch a reminder telegram or fax to the notifying administration which has not brought its assignment into use, bringing the matter to its attention.

6.33

When:

- i) an assignment is no longer required; or
- ii) an assignment recorded in the List and brought into use has been suspended for a period exceeding two years and ending after the expiry date specified in § 6.31; or
- iii) an assignment recorded in the List has not been brought into use within the eight-year period following the receipt by the Bureau of the relevant complete information under § 6.1, with the exception of assignments submitted by new Member States where § 6.35 and 7.7 apply,

the Bureau shall:

- *a)* publish in a Special Section of its BR IFIC the cancellation of the related Special Sections and the assignments recorded in the Appendix **30B** List;
- *b)* if the cancelled assignment is the result of a conversion of an allotment without modification, reinstate the allotment in the Appendix **30B** Plan;
- *c)* if the cancelled assignment is the result of the conversion of an allotment with modifications, reinstate the allotment with the same orbital location and technical parameters of the cancelled assignment except for its service area, which shall be the national territory of the administration whose allotment is being reinstated; *and*
- *d*) update the reference situation for the allotments of the Plan and the assignments of the List.

6.34 When a proposed new or modified frequency assignment has not fulfilled all the requirements for entering the List, in accordance with § 6.23 or 6.25, by the expiry date specified in § 6.31, the Bureau shall publish in a Special Section of the BR IFIC the cancellation of the related Special Sections.

6.35 The procedure of this Article may be applied by the administration of a country<sup>\*</sup> which has joined the Union as an ITU Member State and does not have a national allotment in the Plan or an assignment in the List stemming from the conversion of an allotment in order to include new assignments in the List. Upon completion of the procedure, the next world radiocommunication conference may be requested to consider, among the assignments included in the List after the successful completion of this procedure, the inclusion in the Plan of a new allotment over the national territory of the new Member State.

6.36 Should the assignments mentioned in § 6.35 over the national territory of the administration not be brought into use within the eight years following the receipt by the Bureau of the relevant complete information under § 6.1, they would be retained in the List until the end of the World Radiocommunication Conference immediately following the successful completion of the procedure referred to in § 6.35.

<sup>\*</sup> This procedure may be applied by Palestine to obtain assignments in the Appendix **30B** Plan. Such assignments are for exclusive use by Palestine, in accordance with the Israeli-Palestinian Interim Agreement of 28 September 1995, Resolution 741 of the Council notwithstanding, and Resolution 99 (Rev. Antalya, 2006) of the Plenipotentiary Conference. This is without prejudice of future agreements between the State of Israel and Palestine.

SUP COM5/385/34 (B18/405/36)

#### Section III – Supplementary provisions applicable to additional uses in the planned bands

MOD COM5/385/35 (B18/405/37)

### ARTICLE 7 (Rev.WRC-07)

# Procedure for the addition of a new allotment to the Plan for a new Member State of the Union

MOD COM5/385/36 (B18/405/38)

7.1 The administration of a country<sup>\*\*</sup> which has joined the Union as a Member State and does not have a national allotment in the Plan<sup>1H</sup> or an assignment stemming from the conversion of an allotment shall obtain a national allotment by the following procedure.

ADD COM5/385/37 (B18/405/39)

MOD COM5/385/38 (B18/405/40)

7.2 The administration shall submit its request for an allotment to the Bureau, with the following information:

- *a)* the geographical coordinates of not more than 20 test points for determining the minimal ellipse to cover its national territory;
- b) the height above sea level of each of its test points;

c) any special requirement which is to be taken into account to the extent practicable.

MOD COM5/385/39 (B18/405/41)

7.3 Upon receipt of the complete information (mentioned in § 7.2 above), the Bureau shall expeditiously and ahead of submissions for which the examination under § 6.5 has not yet started, identify appropriate technical characteristics and associated orbital locations for a prospective national allotment. The Bureau shall send this information to the requesting administration.

<sup>&</sup>lt;sup>1H</sup> Following WRC-07, the Administration of Ukraine may, on an exceptional basis, submit a request for an allotment in replacement of its existing allotment.

<sup>&</sup>lt;sup>\*\*</sup> This procedure may be applied by Palestine to obtain an allotment in the Appendix **30B** Plan. Such allotment is for exclusive use by Palestine, in accordance with the Israeli-Palestinian Interim Agreement of 28 September 1995, Resolution 741 of the Council notwithstanding, and Resolution 99 (Rev. Antalya, 2006) of the Plenipotentiary Conference. This is without prejudice of future agreements between the State of Israel and Palestine.

SUP COM5/385/40 (B18/405/42)

7.4

ADD COM5/385/41 (B18/405/43)

7.4 Upon receipt of the Bureau's response under § 7.3, the requesting administration shall, within thirty days, indicate which of the proposed orbital locations with the associated technical parameters as identified by the Bureau it has selected. During this period, the requesting administration may at any time seek the assistance of the Bureau.

7.4*bis* If a selection for an allotment under § 7.4 has not been received by the Bureau within the specified time-limit, the Bureau will resume examination of submissions under § 6.5, or subsequent submission under Article 7, as appropriate, and inform the requesting administration that its request will be processed under § 7.5 when the Bureau is informed about the selected orbit location.

7.5 Upon receipt of a request under § 7.4, the Bureau shall process the request ahead of submissions for which the examination under § 6.5 has not yet started and, using Annexes 3 and 4, with respect to its conformity with:

- *a)* the Table of Frequency Allocations and the other provisions<sup>11</sup> of the Radio Regulations, except those provisions relating to conformity with the fixed-satellite service Plan which are the subject of the following subparagraph;
- b) allotments in the Plan;
- c) assignments which appear in the List;
- *d*) assignments for which the Bureau has previously received complete information and which have been examined, or are at the stage of examination under § 6.5.

ADD COM5/385/42 (B18/405/44)

<sup>11</sup> The "other provisions" shall be identified and included in the Rules of Procedure.

ADD COM5/385/43 (B18/405/45)

7.6 When the examination under § 7.5 leads to a favorable finding, the Bureau shall enter the national allotment of the new Member State of the Union in the Plan and publish the characteristics of the allotment concerned and the result of its examination in a Special Section of the BR IFIC with the updated reference situation.

7.7 In the event that the Bureau's findings under § 7.5 are unfavourable, the proposed allotment of the Member State shall be treated as a submission under § 6.1 and shall be treated by the Bureau ahead of any other submissions received under Article 6, except for submissions which were already under examination under § 6.5 by the Bureau at the time of completion of the examination of the request of the new Member State under § 7.5.

MOD COM5/385/44 (B18/405/46)

### ARTICLE 8 (Rev.WRC-07)

MOD COM5/385/45 (B18/405/47)

# Procedure for notification and recording in the Master Register of assignments in the planned bands for the fixed-satellite service<sup>1J, 1K</sup> (WRC-07)

ADD COM5/385/46 (B18/405/48)

<sup>1J</sup> If the payments are not received in accordance with the provisions of Council Decision 482, as amended, on the implementation of cost recovery for satellite network filings, the Bureau shall cancel the publication specified in § 8.5 and 8.12 and the corresponding entries in the Master Register under § 8.11, after informing the administration concerned. The Bureau shall inform all administrations of such action and that any resubmitted notice shall be considered to be a new notice. The Bureau shall send a reminder to the notifying administration not later than two months prior to the deadline for the payment in accordance with the above-mentioned Council Decision 482, unless the payment has already been received. See also Resolution **905 (WRC-07)**. (WRC-07)

<sup>1K</sup> Resolution 49 (Rev.WRC-07) applies. (WRC-07)

MOD COM5/385/47 (B18/405/49)

8.2 If the first notice referred to in § 8.1 has not been received by the Bureau within the eight-year period mentioned in § 6.1 of Article 6, the assignments in the List shall no longer be taken into account by the Bureau and administrations. The Bureau shall then act as if the assignment in the List has not been brought into use in conformity with § 6.1 of Article 6. The Bureau shall inform the notifying administration, three months in advance of the end of the eight-year period, of the actions it intends to take. (WRC-07)

SUP COM5/385/48 (B18/405/50)

8.4

MOD COM5/385/49 (B18/405/51)

8.5 Complete notices shall be marked by the Bureau with their date of receipt and shall be examined in the date order of their receipt. Following receipt of a complete notice the Bureau shall, within not more than two months, publish its contents, with any diagrams and maps and the date of receipt, in the BR IFIC, which shall constitute the acknowledgement to the notifying administration of receipt of its notice. When the Bureau is not in a position to comply with the time-limit referred to above, it shall periodically so inform the administrations, giving the reasons thereof. (WRC-07)

| MOD            | COM5/385/50                             | (B18/405/52)                                                                       |   |
|----------------|-----------------------------------------|------------------------------------------------------------------------------------|---|
| 8.9 <i>b</i> ) | with respect provisions <sup>1L</sup> . | o its conformity with the fixed-satellite service Plan and the associated (WRC-07) | 1 |

COM5/385/51

ADD

(B18/405/53)

<sup>1L</sup> When an administration notifies any assignment with characteristics different from those entered in the List through successful application of Article 6 of Appendix 30B, the Bureau shall undertake calculation to determine if the proposed new characteristics increase the interference level caused to other allotments and assignments in the Plan and List. The increase of the interference due to characteristics different from those entered in the List will be checked by comparing the C/I ratios of these other allotments and assignments, which result from the use of the proposed new characteristics of the subject assignment on the one hand, and those obtained with the characteristics of the subject assignment in the List, on the other hand. This C/I calculation is performed under the same technical assumptions and conditions. (WRC-07)

MOD COM5/385/52 (B18/405/54)

8.13 A notice of a change in the characteristics of an assignment already recorded, as specified in Appendix 4, shall be examined by the Bureau under § 8.8 and 8.9 as appropriate. Any changes to the characteristics of an assignment, that has been notified and confirmed as having been brought into use, shall be brought into use within eight years from the date of the notification of the modification. Any changes to the characteristics of an assignment that has been notified but not yet brought into use shall be brought into use within the period provided for in  $\S 6.1$  or 6.31 of Article 6. (WRC-07)

SUP COM5/385/53 (B18/405/55)

8.14

MOD COM5/385/54 (B18/405/56)

8.16 All frequency assignments notified in advance of their being brought into use shall be entered provisionally in the Master Register. Any frequency assignment provisionally recorded under this provision shall be brought into use no later than the end of the period provided for in § 6.1. Unless the Bureau has been informed by the notifying administration of the bringing into use of the assignment, it shall, no later than 15 days before the end of the regulatory period established under  $\S$  6.1, send a reminder requesting confirmation that the assignment has been brought into use within the regulatory period. If the Bureau does not receive that confirmation within 30 days following the period provided under  $\S$  6.1, it shall cancel the entry in the Master Register. (WRC-07)

MOD COM5/385/55 (B18/405/57)

8.17 Where the use of a recorded assignment to a space station is suspended for a period not exceeding eighteen months, the notifying administration shall, as soon as possible, inform the Bureau of the date on which such use was suspended and the date on which the assignment is to be brought back into regular use. This latter date shall not exceed two years from the date of suspension. If the assignment is not brought back into use within two years from the date of suspension, the Bureau shall cancel the assignment from the Master Register and apply the provisions of § 6.33. (WRC-07)

MOD COM5/385/56 (B18/405/58)

### ARTICLE 9 (Rev.WRC-07)

### **General provisions**

MOD COM5/385/57 (B18/405/59)

9.1 The Plan is limited to national systems providing a domestic service. Administrations may, however, in accordance with the provisions of Article 6, convert their allotments or propose additional systems to provide national or multinational services.

SUP COM5/385/57B (B18/405/60)

9.2

MOD COM5/385/58 (B18/405/61)

#### ARTICLE 10 (Rev.WRC-07)

MOD COM5/385/59 (B18/405/62)

## Plan for the fixed-satellite service in the frequency bands 4500-4800 MHz, 6725-7025 MHz, 10.70-10.95 GHz, 11.20-11.45 GHz and 12.75-13.25 GHz

MOD COM5/385/60 (B18/405/63)

A.1 COLUMN HEADINGS OF THE PLAN

MOD COM5/385/61 (B18/405/64)

- Col. 2 Nominal orbital position, in degrees
- SUP COM5/385/62 (B18/405/65)
- Col. 3
- SUP COM5/385/63 (B18/405/66)

Col. 4

- MOD COM5/385/64 (B18/405/67)
- Col. 3 Longitude of the boresight, in degrees

| 288     |                  | AP30B                                                                                                                                                                                                                                             |
|---------|------------------|---------------------------------------------------------------------------------------------------------------------------------------------------------------------------------------------------------------------------------------------------|
| MOD     | COM5/385/65      | (B18/405/68)                                                                                                                                                                                                                                      |
| Col. 4  | Latitude of th   | he boresight, in degrees                                                                                                                                                                                                                          |
| MOD     | COM5/385/66      | (B18/405/69)                                                                                                                                                                                                                                      |
| Col. 5  | Major axis oj    | f the elliptical cross-section half-power beam, in degrees                                                                                                                                                                                        |
| MOD     | COM5/385/67      | (B18/405/70)                                                                                                                                                                                                                                      |
| Col. 6  | Minor axis oj    | f the elliptical cross-section half-power beam, in degrees                                                                                                                                                                                        |
| MOD     | COM5/385/68      | (B18/405/71)                                                                                                                                                                                                                                      |
| Col. 7  | direction of t   | <i>of the ellipse</i> determined as follows: in a plane normal to the beam axis, the he major axis of the ellipse is defined by the angle measured anticlockwise arallel to the equatorial plane to the major axis of the ellipse, to the nearest |
| MOD     | COM5/385/69      | (B18/405/72)                                                                                                                                                                                                                                      |
| Col. 8  | Earth station    | e.i.r.p. density (dB(W/Hz))                                                                                                                                                                                                                       |
| MOD     | COM5/385/70      | (B18/405/73)                                                                                                                                                                                                                                      |
| Col. 9  | Satellite e.i.r. | p. density (dB(W/Hz))                                                                                                                                                                                                                             |
| MOD     | COM5/385/71      | (B18/405/74)                                                                                                                                                                                                                                      |
| Col. 10 | Remarks          |                                                                                                                                                                                                                                                   |
| SUP     | COM5/385/72      | (B18/405/75)                                                                                                                                                                                                                                      |
| 1       |                  |                                                                                                                                                                                                                                                   |
| ADD     | COM5/385/73      | (B18/405/76)                                                                                                                                                                                                                                      |
| 1       | Assignment of    | converted from allotment.                                                                                                                                                                                                                         |
| SUP     | COM5/385/74      | (B18/405/77)                                                                                                                                                                                                                                      |
| 2       |                  |                                                                                                                                                                                                                                                   |
| ADD     | COM5/385/75      | (B18/405/78)                                                                                                                                                                                                                                      |

2 The Administration of Luxembourg (LUX) agreed to operate the LUX-30B-6 satellite network within the characteristics included in the Appendix **30B** List, as modified during WRC-07, and to immediately eliminate interference that could be caused by LUX-30B-6 to the national allotment of the Islamic Republic of Iran (IRN00000) (IRN).

| SUP            | COM5/385/76  | (B18/405/79)                                                             |
|----------------|--------------|--------------------------------------------------------------------------|
| 3              |              |                                                                          |
| ADD            | COM5/385/77  | (B18/405/80)                                                             |
| 3<br>the Plan. | Allotment co | nverted into assignment with a shaped beam and then reinstated back into |
| SUP            | COM5/385/78  | (B18/405/81)                                                             |
| 4              |              |                                                                          |
| SUP            | COM5/385/79  | (B18/405/82)                                                             |
| 5              |              |                                                                          |
| MOD            | COM5/385/80  | (B18/405/83)                                                             |

Note by the Secretariat (applicable when an asterisk (\*) appears in column 10): It is to be noted that this beam is intended to be implemented as part of a multi-beam network, operating from a single orbital location. Within any multi-beam network, the beams are the responsibility of a single administration, hence interference between them has not been taken into account during the Conference. The number which appears in the alphanumeric code that follows the asterisk serves to identify the multi-beam network concerned.

SUP COM5/385/81 (B18/405/84)

B COLUMN HEADINGS OF PART B OF THE PLAN

#### A.2 TEXT FOR SYMBOLS IN REMARKS COLUMN OF THE PLAN

SUP COM5/403/1 (B20/414/11)

Table with Appendix 30B Plan (pages from AP30B-20 to AP30B-26)

```
ADD COM5/403/2 (B20/414/12)
```

| 1                    | 2                | 3               | 4             | 5    | 6    | 7               | 8    | 9     | 10       |
|----------------------|------------------|-----------------|---------------|------|------|-----------------|------|-------|----------|
| ABW00000             | -98.20           | -69.10          | 12.40         | 1.60 | 1.60 | 90.00           | -9.6 | -41.4 |          |
| ADL00000             | 113.00           | 140.00          | -66.70        | 1.60 | 1.60 | 90.00           | -9.6 | -41.3 | */MB1    |
| AFG00000             | 50.00            | 66.40           | 33.90         | 2.20 | 1.60 | 15.00           | -9.6 | -39.4 |          |
| AFS00000             | 71.00            | 27.20           | -30.10        | 5.30 | 1.60 | 128.00          | -7.8 | -38.6 |          |
| AGL00000             | -36.10           | 15.90           | -12.40        | 2.40 | 1.60 | 78.00           | -9.6 | -39.1 |          |
| ALB00000             | 4.13             | 20.00           | 41.10         | 1.60 | 1.60 | 90.00           | -9.6 | -41.4 |          |
| ALG00000             | -33.50           | 1.60            | 27.80         | 3.30 | 2.20 | 133.00          | -8.6 | -38.9 |          |
| ALS00000             | -159.00          | -158.60         | 57.50         | 6.30 | 1.60 | 1.00            | -7.9 | -38.8 | */MB2    |
| AND00000             | -41.00           | 1.50            | 42.50         | 1.60 | 1.60 | 90.00           | -9.6 | -41.4 |          |
| ARG00000             | -51.00           | -62.00          | -33.60        | 4.80 | 2.90 | 93.00           | -2.5 | -38.1 | */MB3    |
| ARGINSUL             | -51.00           | -60.00          | -57.50        | 3.60 | 1.60 | 154.00          | -9.6 | -38.5 | */MB3    |
| ARM00000             | 71.40            | 45.13           | 40.12         | 1.60 | 1.60 | 90.00           | -9.6 | -40.4 |          |
| ARS00000             | 51.90            | 45.70           | 23.10         | 3.70 | 2.60 | 153.00          | -8.7 | -39.3 |          |
| ASCSTHTC             | -37.10           | -11.80          | -19.60        | 5.60 | 1.80 | 77.00           | -8.0 | -39.0 | */MB4    |
| ATG00000             | -77.70           | -61.80          | 17.00         | 1.60 | 1.60 | 90.00           | -9.6 | -41.8 |          |
| ATN00000             | -5.00            | -65.60          | 15.10         | 1.60 | 1.60 | 90.00           | -9.6 | -38.9 | */MB5    |
| AUS00001             | 144.10           | 134.30          | -24.50        | 6.60 | 5.30 | 146.00          | 1.9  | -38.2 | */MB6    |
| AUS00002             | 144.10           | 163.60          | -30.50        | 1.60 | 1.60 | 90.00           | -9.6 | -39.5 | */MB6    |
| AUS00003             | 144.10           | 101.50          | -11.10        | 1.60 | 1.60 | 90.00           | -9.6 | -40.5 | */MB6    |
| AUS00004             | 144.10           | 159.00          | -54.50        | 1.60 | 1.60 | 90.00           | -9.6 | -41.6 | */MB6    |
| AUS00005             | 144.10           | 110.40          | -66.30        | 1.60 | 1.60 | 90.00           | -9.6 | -41.3 | */MB6    |
| AUT00000             | -11.40           | 13.20           | 47.50         | 1.60 | 1.60 | 90.00           | -9.6 | -40.8 | * / 1077 |
| AZR00000             | -10.60           | -28.00          | 38.70         | 1.60 | 1.60 | 90.00           | -9.6 | -41.1 | */MB7    |
| B 00001<br>B 00002   | -66.25           | -62.60          | -6.00         | 4.10 | 4.00 | 43.00           | -2.5 | -38.7 |          |
| B 00002              | -69.45           | -45.40          | -20.90        | 4.80 | 3.00 | 60.00           | -1.9 | -38.5 |          |
| BAH00000             | -74.30           | -75.80          | 24.00         | 1.60 | 1.60 | 133.00          | -3.4 | -39.4 |          |
| BDI00000             | -74.30           | 29.90           | -3.40         | 1.60 | 1.60 | 90.00           | -9.6 | -41.6 |          |
| BEL00000             | 54.55            | 5.20            | 50.60         | 1.60 | 1.60 | 90.00           | -9.6 | -41.2 |          |
| BEN00000             | -30.60           | 2.30            | 9.30          | 1.60 | 1.60 | 90.00           | -9.6 | -39.9 |          |
| BERCAYMS             | -37.10           | -68.60          | 22.50         | 3.70 | 2.30 | 41.00           | -5.6 | -38.2 | */MB4    |
| BFA00000             | 10.79            | -1.40           | 12.20         | 1.70 | 1.60 | 24.00           | -9.6 | -39.5 | ,        |
| BGD00000             | 133.00           | 90.20           | 24.00         | 1.60 | 1.60 | 90.00           | -9.6 | -40.3 |          |
| BHR00000             | 13.60            | 50.60           | 26.10         | 1.60 | 1.60 | 90.00           | -9.6 | -41.9 |          |
| BLZ00000             | -90.80           | -88.60          | 17.20         | 1.60 | 1.60 | 90.00           | -9.6 | -41.6 |          |
| BOL00000             | -34.80           | -64.40          | -17.10        | 2.70 | 1.70 | 129.00          | -7.5 | -38.6 |          |
| BOT00000             | 21.20            | 24.00           | -21.80        | 1.60 | 1.60 | 90.00           | -9.6 | -40.0 |          |
| BRB00000             | -29.60           | -59.60          | 13.20         | 1.60 | 1.60 | 90.00           | -9.6 | -41.6 |          |
| BRM00000             | 111.50           | 97.00           | 18.90         | 3.20 | 1.60 | 88.00           | -7.2 | -38.8 |          |
| BRU00000             | 157.30           | 114.60          | 4.50          | 1.60 | 1.60 | 90.00           | -9.6 | -40.9 |          |
| BTN00000             | 59.10            | 90.40           | 27.00         | 1.60 | 1.60 | 90.00           | -9.6 | -41.5 |          |
| BUL00000             | 56.02            | 25.60           | 42.80         | 1.60 | 1.60 | 90.00           | -9.6 | -40.8 |          |
| CAF00000             | 14.40            | 21.50           | 6.50          | 2.70 | 1.70 | 14.00           | -8.4 | -39.1 |          |
| CANOCENT             | -111.10          | -96.10          | 51.40         | 4.30 | 2.00 | 155.00          | -7.6 | -38.4 |          |
| CANOEAST             | -107.30          | -76.60          | 50.10         | 5.00 | 1.70 | 154.00          | -7.0 | -38.3 |          |
| CANOWEST             | -114.90          | -120.10         | 57.40         | 3.10 | 1.90 | 173.00          | -9.6 | -38.7 |          |
| CBG00000             | 96.10            | 105.10          | 12.90         | 1.60 | 1.60 | 90.00           | -9.6 | -40.4 |          |
| CHL00000             | -74.90           | -82.60          | -32.80        | 8.10 | 6.10 | 155.00          | -0.7 | -38.4 |          |
| CHN00001             | 101.40           | 103.70          | 35.00         | 8.10 | 4.30 | 2.00            | -0.1 | -38.3 |          |
| CHN00002             | 135.50           | 114.80          | 16.40         | 4.90 | 2.40 | 65.00           | -3.6 | -38.7 |          |
| CLM00000<br>CLN00000 | -70.90<br>121.50 | -74.00<br>80.10 | 5.70          | 4.00 | 2.30 | 121.00<br>90.00 | -5.1 | -38.9 | -        |
|                      | 7.98             | 12.90           |               | 2.50 | 1.60 | 90.00           |      | -41.2 |          |
| CME00000<br>CNR00000 | -30.00           | -15.90          | 6.30<br>28.50 | 2.50 | 1.90 | 90.00           | -8.4 | -39.5 | */MB8    |
| COD00000             | -30.00           | -15.90          | -4.60         | 3.90 | 3.50 | 90.00           | -9.6 | -41.3 | "/MB8    |
| COG00000             | -16.35           | 14.80           | -4.60         | 2.00 | 1.60 | 63.00           | -7.4 | -38.5 |          |
| COG00000             | 94.50            | 44.10           | -12.20        | 1.60 | 1.60 | 90.00           | -9.1 | -38.8 |          |
| CPV00000             | -85.70           | -24.10          | 16.00         | 1.60 | 1.60 | 90.00           | -9.6 | -41.0 | 1        |
| CTI00000             | -15.76           | -5.90           | 7.80          | 1.60 | 1.60 | 90.00           | -9.6 | -41.3 | 1        |
| CIT00000             | -12.10           | -5.90           | /.00          | 1.00 | 1.00 | 50.00           | -2.0 | -40.0 | 1        |

|                      |                   |                |                |      |      |        |              | 1     |                                               |
|----------------------|-------------------|----------------|----------------|------|------|--------|--------------|-------|-----------------------------------------------|
| 1                    | 2                 | 3              | 4              | 5    | 6    | 7      | 8            | 9     | 10                                            |
| CTR00000             | -96.00            | -85.30         | 8.20           | 1.60 | 1.60 | 90.00  | -9.6         | -40.2 |                                               |
| CUB00000             | -80.60            | -79.50         | 21.00          | 2.00 | 1.60 | 172.00 | -9.6         | -39.3 |                                               |
| CVA00000             | 59.00             | 12.50          | 41.90          | 1.60 | 1.60 | 90.00  | -9.6         | -41.3 |                                               |
| CYP00000             | 0.50              | 33.20          | 35.10          | 1.60 | 1.60 | 90.00  | -9.6         | -41.6 |                                               |
| CYPSBA00             | 57.50             | 32.90          | 34.60          | 1.60 | 1.60 | 90.00  | -9.6         | -41.7 | */MB9                                         |
| D 00001              | 26.40             | 9.70           | 50.70          | 1.60 | 1.60 | 90.00  | -9.6         | -40.5 |                                               |
| D 00002              | 37.20             | 12.60          | 51.40          | 1.60 | 1.60 | 90.00  | -9.6         | -40.8 |                                               |
| DJI00000             | -17.46            | 42.60          | 11.70          | 1.60 | 1.60 | 90.00  | -9.6         | -41.3 |                                               |
| DMA00000             | -70.00            | -61.30         | 15.30          | 1.60 | 1.60 | 90.00  | -9.6         | -41.8 | +                                             |
| DNK00001             | 32.28             | 11.60<br>12.50 | 56.00          | 1.60 | 1.60 | 90.00  | -9.6<br>-9.6 | -40.9 | + (10010                                      |
| DNK00002<br>DNK00FAR | -49.00            | -7.20          | 56.30<br>61.70 | 1.60 | 1.60 | 90.00  | -9.6         | -40.6 | */MB10<br>*/MB10                              |
| DOM00000             | -49.00            | -70.40         | 18.70          | 1.60 | 1.60 | 90.00  | -9.6         | -41.1 | "/MBIU                                        |
| E 00002              | -30.00            | -3.00          | 39.90          | 2.10 | 1.60 | 8.00   | -9.6         | -39.5 | */MB8                                         |
| E 00002<br>EGY00000  | 67.11             | 30.30          | 26.20          | 2.10 | 1.60 | 54.00  | -9.6         | -39.5 | - / MB0                                       |
| E0100000             | -104.00           | -83.10         | -1.40          | 3.10 | 1.60 | 174.00 | -7.8         | -39.2 | +                                             |
| ETH00000             | 58.30             | 40.60          | 10.30          | 2.80 | 2.80 | 64.00  | -9.4         | -39.4 | +                                             |
| F 00000              | -8.00             | 10.00          | 10.50          | 2.00 | 2.00 | 01.00  |              |       | 1                                             |
| FIN00000             | 46.80             | 23.80          | 64.30          | 1.60 | 1.60 | 90.00  | -9.6         | -39.3 | -                                             |
| FJI00000             | 148.80            | 178.50         | -17.20         | 1.60 | 1.60 | 90.00  | -9.6         | -41.5 | <u>+                                     </u> |
| FLKSTGGL             | -37.10            | -46.80         | -59.60         | 3.70 | 1.60 | 170.00 | -9.6         | -38.8 | */MB4                                         |
| G 00000              | -37.10            | -4.10          | 53.90          | 1.60 | 1.60 | 151.00 | -9.6         | -39.0 | */MB4                                         |
| GAB00000             | 39.00             | 11.70          | -0.70          | 1.60 | 1.60 | 90.00  | -9.6         | -39.8 |                                               |
| GDL00000             | -8.00             |                |                |      |      |        |              |       | 1                                             |
| GDL00002             | -115.90           | -61.80         | 16.40          | 1.60 | 1.60 | 90.00  | -9.6         | -40.3 | */MB13                                        |
| GHA00000             | 15.90             | -1.30          | 7.70           | 1.60 | 1.60 | 90.00  | -9.6         | -39.7 |                                               |
| GIB00000             | 57.50             | -5.40          | 36.10          | 1.60 | 1.60 | 90.00  | -9.6         | -40.9 | */MB9                                         |
| GMB00000             | -34.00            | -16.40         | 13.40          | 1.60 | 1.60 | 90.00  | -9.6         | -42.1 |                                               |
| GNB00000             | 40.00             | -15.40         | 12.00          | 1.60 | 1.60 | 90.00  | -9.6         | -41.3 |                                               |
| GNE00000             | -32.30            | 10.50          | 1.70           | 1.60 | 1.60 | 90.00  | -9.6         | -40.9 |                                               |
| GRC00000             | 22.05             | 24.70          | 38.30          | 1.70 | 1.60 | 160.00 | -9.6         | -39.3 |                                               |
| GRD00000             | -32.80            | -61.60         | 12.00          | 1.60 | 1.60 | 90.00  | -9.6         | -41.6 |                                               |
| GRL00000             | -49.00            | -42.90         | 68.60          | 2.30 | 1.60 | 174.00 | -9.6         | -38.6 | */MB10                                        |
| GTM00000             | -135.70           | -90.50         | 15.50          | 1.60 | 1.60 | 90.00  | -9.6         | -40.5 |                                               |
| GUF00000<br>GUF00002 | -8.00             | -53.30         | 4.30           | 1.60 | 1.60 | 90.00  | -8.6         | -39.4 | 1<br>*/MB13                                   |
| GUI00002             | 27.50             | -10.90         | 10.20          | 1.60 | 1.60 | 90.00  | -8.6         | -39.4 | "/MB13                                        |
| GUMMRA00             | -159.00           | 145.40         | 16.70          | 1.70 | 1.60 | 79.00  | -9.6         | -39.2 | */MB2                                         |
| GUY00000             | -23.80            | -59.20         | 4.70           | 1.60 | 1.60 | 90.00  | -9.6         | -39.4 | / 1152                                        |
| HKG00000             | 57.50             | 114.50         | 22.40          | 1.60 | 1.60 | 90.00  | -9.6         | -40.6 |                                               |
| HND00000             | -76.20            | -86.10         | 15.40          | 1.60 | 1.60 | 90.00  | -9.6         | -40.0 |                                               |
| HNG00000             | -7.50             | 19.40          | 47.40          | 1.60 | 1.60 | 90.00  | -9.6         | -41.0 | 1                                             |
| HOL00000             | -5.00             | 5.40           | 52.40          | 1.60 | 1.60 | 90.00  | -9.6         | -41.4 | */MB5                                         |
| HTI00000             | -92.00            | -73.00         | 18.80          | 1.60 | 1.60 | 90.00  | -9.6         | -41.7 |                                               |
| HWA00000             | -159.00           | -157.60        | 20.70          | 1.60 | 1.60 | 90.00  | -9.6         | -40.2 | */MB2                                         |
| HWL00000             | -159.00           | -176.60        | 0.10           | 1.60 | 1.60 | 90.00  | -9.6         | -41.8 | */MB2                                         |
| I 00000              | -23.40            | 11.30          | 40.90          | 2.10 | 1.60 | 141.00 | -9.6         | -38.9 |                                               |
| IND00000             | 74.00             | 82.70          | 18.90          | 6.20 | 4.90 | 120.00 | 0.3          | -38.5 |                                               |
| INS00000             | 115.40            | 117.60         | -1.80          | 9.40 | 4.30 | 170.00 | 1.8          | -38.6 |                                               |
| IRL00000             | -21.80            | -8.20          | 53.20          | 1.60 | 1.60 | 90.00  | -9.6         | -41.1 | ļ                                             |
| IRN00000             | 24.19             | 54.30          | 33.00          | 3.70 | 1.60 | 143.00 | -9.6         | -39.0 |                                               |
| IRQ00000             | 65.45             | 44.30          | 33.10          | 1.60 | 1.60 | 90.00  | -9.6         | -39.4 |                                               |
| ISL00000             | -35.20            | -18.20         | 64.90          | 1.60 | 1.60 | 90.00  | -9.6         | -40.5 | 1                                             |
| ISR00000<br>J 00000  | -4.00             | 140.40         | 30.40          | E 70 | 3.70 | 15.00  | 2 2 2        | -38.5 | 1                                             |
| J 00000<br>JAR00000  | 152.50<br>-159.00 | -160.00        | -0.40          | 5.70 | 3.70 | 90.00  | -2.3         | -38.5 | */MB2                                         |
| JMC00000             | -159.00           | -160.00        | -0.40          | 1.60 | 1.60 | 90.00  | -9.6         | -41.9 | " / PIBZ                                      |
| JON00000             | -108.60           | -168.50        | 18.20          | 1.60 | 1.60 | 90.00  | -9.6         | -41.5 | */MB2                                         |
| JOR00000             | 81.76             | 36.70          | 31.30          | 1.60 | 1.60 | 90.00  | -9.6         | -42.2 | / 11DZ                                        |
| KEN00000             | 78.20             | 38.40          | 0.80           | 2.10 | 1.60 | 95.00  | -9.6         | -39.3 | +                                             |
|                      | 70.20             | 55.20          | 0.00           | 2.10 | 1.00 | 22.00  |              |       |                                               |

| 1                                | 2                                          | 3                                  | 4                        | 5                    | 6                    | 7                       | 8                    | 9                       | 10               |
|----------------------------------|--------------------------------------------|------------------------------------|--------------------------|----------------------|----------------------|-------------------------|----------------------|-------------------------|------------------|
| KER00000                         | 113.00                                     | 69.30                              | -43.90                   | 1.90                 | 1.60                 | 169.00                  | -9.6                 | -38.7                   | */MB1            |
| KGZ00000                         | 64.60                                      | 74.54                              | 41.15                    | 1.60                 | 1.60                 | 90.00                   | -9.6                 | -38.8                   |                  |
| KIR00000                         | 150.00                                     | 173.00                             | 1.00                     | 1.60                 | 1.60                 | 90.00                   | -9.6                 | -41.8                   |                  |
| KNA00000                         | -88.80                                     | -62.90                             | 17.30                    | 1.60                 | 1.60                 | 90.00                   | -9.6                 | -41.6                   |                  |
| KOR00000                         | 116.20                                     | 127.70                             | 36.20                    | 1.60                 | 1.60                 | 90.00                   | -9.6                 | -40.5                   |                  |
| KRE00000                         | 145.00                                     | 127.80                             | 39.80                    | 1.60                 | 1.60                 | 90.00                   | -9.6                 | -39.6                   |                  |
| KWT00000                         | 30.90                                      | 47.70                              | 29.10                    | 1.60                 | 1.60                 | 90.00                   | -9.6                 | -41.9                   |                  |
| LAO00000                         | 142.00                                     | 104.10                             | 18.10                    | 1.60                 | 1.60                 | 90.00                   | -9.6                 | -39.1                   |                  |
| LBN00000                         | 97.50                                      | 35.80                              | 33.80                    | 1.60                 | 1.60                 | 90.00                   | -9.6                 | -41.3                   |                  |
| LBR00000                         | -41.80                                     | -8.90                              | 6.50                     | 1.60                 | 1.60                 | 90.00                   | -9.6                 | -40.4                   |                  |
| LBY00000                         | 28.90                                      |                                    |                          |                      |                      |                         |                      |                         | 1                |
| LIE00000                         | -17.10                                     | 9.50                               | 47.20                    | 1.60                 | 1.60                 | 90.00                   | -9.6                 | -41.7                   |                  |
| LS000000                         | -19.30                                     | 28.40                              | -29.50                   | 1.60                 | 1.60                 | 90.00                   | -9.6                 | -41.5                   |                  |
| LUX00000                         | 19.20                                      | 6.20                               | 49.70                    | 1.60                 | 1.60                 | 90.00                   | -9.6                 | -41.6                   |                  |
| MAC00000                         | 117.00                                     | 113.60                             | 22.20                    | 1.60                 | 1.60                 | 90.00                   | -9.6                 | -41.8                   |                  |
| MAU00000                         | 92.20                                      | 57.50                              | -20.20                   | 1.60                 | 1.60                 | 90.00                   | -9.6                 | -41.4                   |                  |
| MC000000                         | 41.00                                      | 7.40                               | 43.70                    | 1.60                 | 1.60                 | 90.00                   | -9.6                 | -41.3                   |                  |
| MDG00000                         | 16.90                                      | 46.60                              | -18.70                   | 2.60                 | 1.60                 | 66.00                   | -7.5                 | -38.6                   | + /MD7           |
| MDR00000<br>MDW00000             | -10.60                                     | -16.20                             | 31.60<br>28.20           | 1.60                 | 1.60                 | 90.00                   | -9.6                 | -41.7                   | */MB7<br>*/MB2   |
| MEX00000                         | -113.00                                    | -103.60                            | 28.20                    | 5.80                 | 2.40                 | 161.00                  | -9.6                 | -42.0                   | · / MBZ          |
| MHL00000                         | -159.00                                    | 175.30                             | 8.70                     | 2.30                 | 1.60                 | 94.00                   | -4.7                 | -38.8                   | */MB2            |
| MLA00000                         | 78.50                                      | 108.20                             | 4.70                     | 3.20                 | 1.60                 | 0.00                    | -6.3                 | -38.5                   | · / MDZ          |
| MLD00000                         | 117.60                                     | 73.40                              | 2.50                     | 2.20                 | 1.60                 | 88.00                   | -9.6                 | -38.7                   |                  |
| MLI00000                         | -6.00                                      | -3.90                              | 17.60                    | 3.30                 | 2.50                 | 21.00                   | -7.6                 | -39.2                   |                  |
| MLT00000                         | -3.00                                      | 14.40                              | 35.90                    | 1.60                 | 1.60                 | 90.00                   | -9.6                 | -41.8                   |                  |
| MNG00000                         | 113.60                                     | 103.80                             | 46.80                    | 3.60                 | 1.60                 | 3.00                    | -9.6                 | -38.9                   |                  |
| MOZ00000                         | 90.60                                      | 35.60                              | -17.20                   | 3.10                 | 1.60                 | 98.00                   | -7.7                 | -38.3                   |                  |
| MRC00000                         | 32.86                                      | -8.90                              | 27.90                    | 3.40                 | 1.60                 | 45.00                   | -9.6                 | -38.8                   |                  |
| MTN00000                         | -21.10                                     | -10.30                             | 19.80                    | 2.50                 | 2.40                 | 76.00                   | -9.6                 | -39.4                   |                  |
| MWI00000                         | 28.00                                      | 34.10                              | -13.30                   | 1.60                 | 1.60                 | 90.00                   | -9.6                 | -40.0                   |                  |
| MYT00000                         | -8.00                                      |                                    |                          |                      |                      |                         |                      |                         | 1                |
| NCG00000                         | -84.40                                     | -84.90                             | 12.90                    | 1.60                 | 1.60                 | 90.00                   | -9.6                 | -40.6                   |                  |
| NCL00000                         | 113.00                                     | 165.80                             | -21.40                   | 1.60                 | 1.60                 | 90.00                   | -9.6                 | -40.6                   | */MB1            |
| NGR00000                         | -38.50                                     | 7.50                               | 17.20                    | 2.10                 | 1.70                 | 100.00                  | -9.6                 | -38.9                   |                  |
| NIG00000                         | 41.82                                      | 8.00                               | 9.90                     | 2.50                 | 1.60                 | 47.00                   | -7.7                 | -38.5                   |                  |
| NMB00000                         | 12.20                                      | 18.50                              | -21.00                   | 2.70                 | 2.60                 | 155.00                  | -9.6                 | -39.5                   |                  |
| NOR00000                         | -0.80                                      | 11.70                              | 64.60                    | 2.00                 | 1.60                 | 17.00                   | -9.6                 | -38.7                   |                  |
| NPL00000                         | 123.30                                     | 84.40                              | 28.00                    | 1.60                 | 1.60                 | 90.00                   | -9.6                 | -40.8                   |                  |
| NRU00000                         | 146.00                                     | 166.90                             | -0.50                    | 1.60                 | 1.60                 | 90.00                   | -9.6                 | -41.8                   |                  |
| NZL00001                         | 152.00                                     | 170.90                             | -44.80                   | 5.40                 | 1.60                 | 49.00                   | -7.4                 | -38.1                   | */MB14           |
| NZL00002<br>OCE00000             | 152.00<br>-115.90                          | -165.40                            | -13.20                   | 2.70                 | 2.00                 | 82.00<br>139.00         | -7.3                 | -38.3                   | */MB14<br>*/MB13 |
| OCE00000                         | 104.00                                     | 55.10                              | -16.10 21.60             | 1.90                 | 1.60                 | 61.00                   | -9.6                 | -39.2                   | "/MB13           |
| PAK00000                         | 56.50                                      | 69.90                              | 21.00                    | 3.00                 | 2.00                 | 22.00                   | -9.3                 | -39.0                   |                  |
| PHL00000                         | 161.00                                     | 122.23                             | 11.37                    | 3.33                 | 1.60                 | 79.65                   | -6.3                 | -38.4                   |                  |
| PLM00000                         | -159.00                                    | -161.40                            | 7.00                     | 1.60                 | 1.60                 | 90.00                   | -9.6                 | -41.9                   | */MB2            |
| PNG00000                         | 154.10                                     | 148.40                             | -6.60                    | 3.30                 | 2.30                 | 167.00                  | -6.2                 | -39.0                   | ,                |
| PNR00000                         | -79.20                                     | -80.20                             | 8.50                     | 1.60                 | 1.60                 | 90.00                   | -9.6                 | -40.4                   |                  |
| POL00000                         | 15.20                                      | 19.30                              | 52.00                    | 1.60                 | 1.60                 | 90.00                   | -9.6                 | -40.0                   |                  |
| POR00000                         | -10.60                                     | -8.00                              | 39.70                    | 1.60                 | 1.60                 | 90.00                   | -9.6                 | -41.2                   | */MB7            |
| PRG00000                         | -81.50                                     | -58.70                             | -23.10                   | 1.60                 | 1.60                 | 90.00                   | -9.6                 | -39.1                   |                  |
| PRU00000                         |                                            | -74.20                             | -8.40                    | 3.60                 | 2.40                 | 111.00                  | -5.4                 | -38.7                   |                  |
| PTC00000                         | -89.90                                     | 11.20                              |                          | 1 60                 | 1.60                 | 90.00                   | -9.6                 | -41.2                   |                  |
|                                  | -89.90                                     | -130.10                            | -25.10                   | 1.60                 |                      |                         |                      |                         |                  |
| QAT00000                         | -62.30<br>0.90                             |                                    | -25.10<br>25.40          | 1.60                 | 1.60                 | 90.00                   | -9.6                 | -41.6                   |                  |
| REU00000                         | -62.30<br>0.90<br>-8.00                    | -130.10<br>51.60                   | 25.40                    | 1.60                 | 1.60                 | 90.00                   | -9.6                 | -41.6                   | 1                |
| REU00000<br>REU00002             | -62.30<br>0.90                             | -130.10<br>51.60<br>55.60          | 25.40                    |                      |                      | 90.00                   | -9.6<br>-9.6         | -41.6                   | 1<br>*/MB1       |
| REU00000<br>REU00002<br>ROU00000 | -62.30<br>0.90<br>-8.00<br>113.00<br>30.45 | -130.10<br>51.60<br>55.60<br>25.00 | 25.40<br>-21.10<br>46.30 | 1.60<br>1.60<br>1.60 | 1.60<br>1.60<br>1.60 | 90.00<br>90.00<br>90.00 | -9.6<br>-9.6<br>-9.6 | -41.6<br>-40.6<br>-39.6 | -                |
| REU00000<br>REU00002             | -62.30<br>0.90<br>-8.00<br>113.00          | -130.10<br>51.60<br>55.60          | 25.40                    | 1.60                 | 1.60                 | 90.00                   | -9.6<br>-9.6         | -41.6                   | -                |

|          |         | -       |        | _     |      | _      |      |       |        |
|----------|---------|---------|--------|-------|------|--------|------|-------|--------|
| 1        | 2       | 3       | 4      | 5     | 6    | 7      | 8    | 9     | 10     |
| RUS00003 | 138.50  | 138.14  | 53.83  | 5.86  | 2.09 | 8.41   | -6.7 | -38.2 |        |
| RUSLA201 | 88.10   | 94.80   | 48.60  | 7.50  | 3.50 | 175.00 | -1.4 | -38.3 |        |
| S 00000  | 5.00    | 16.70   | 60.90  | 1.60  | 1.60 | 90.00  | -9.6 | -40.2 |        |
| SDN00001 | 23.55   | 29.30   | 10.30  | 3.00  | 1.90 | 131.00 | -9.3 | -39.0 | */MB15 |
| SDN00002 | 23.55   | 29.40   | 16.70  | 2.60  | 2.40 | 171.00 | -9.6 | -39.3 | */MB15 |
| SEN00000 | -48.40  | -14.00  | 14.10  | 1.60  | 1.60 | 90.00  | -9.6 | -40.3 |        |
| SEY00000 | 42.25   |         |        |       |      |        |      |       | 1      |
| SLM00000 | 147.50  | 159.00  | -9.10  | 1.60  | 1.60 | 90.00  | -9.6 | -39.5 |        |
| SLV00000 | -130.50 | -89.00  | 13.70  | 1.60  | 1.60 | 90.00  | -9.6 | -40.9 |        |
| SMA00000 | -159.00 | -170.70 | -14.20 | 1.60  | 1.60 | 90.00  | -9.6 | -42.2 | */MB2  |
| SMO00000 | -125.50 | -172.10 | -13.70 | 1.60  | 1.60 | 90.00  | -9.6 | -41.1 |        |
| SMR00000 | 16.50   | 12.50   | 43.90  | 1.60  | 1.60 | 90.00  | -9.6 | -42.0 |        |
| SNG00000 | 98.10   | 103.90  | 1.30   | 1.60  | 1.60 | 90.00  | -9.6 | -41.6 |        |
| SOM00000 | 98.40   | 46.00   | 6.30   | 3.10  | 1.60 | 72.00  | -9.6 | -38.8 |        |
| SPM00000 | -8.00   |         |        |       |      |        |      |       | 1      |
| SRL00000 | -51.80  | -11.90  | 8.50   | 1.60  | 1.60 | 90.00  | -9.6 | -41.4 |        |
| STP00000 | 30.25   | 7.00    | 1.00   | 1.60  | 1.60 | 90.00  | -9.6 | -41.7 |        |
| SUI00000 | 9.45    | 8.20    | 46.50  | 1.60  | 1.60 | 90.00  | -9.6 | -41.3 |        |
| SUR00000 | -77.00  | -55.60  | 3.90   | 1.60  | 1.60 | 90.00  | -9.6 | -40.7 |        |
| SWZ00000 | 30.10   | 31.30   | -26.40 | 1.60  | 1.60 | 90.00  | -9.6 | -42.0 |        |
| SYR00000 | 18.00   | 38.60   | 35.30  | 1.60  | 1.60 | 90.00  | -9.6 | -40.8 |        |
| TCD00000 | -9.90   | 18.40   | 15.60  | 3.50  | 1.60 | 97.00  | -8.9 | -39.0 |        |
| TG000000 | -23.15  | 0.80    | 8.60   | 1.60  | 1.60 | 90.00  | -9.6 | -40.4 |        |
| THA00000 | 120.60  | 100.90  | 12.80  | 2.80  | 1.60 | 83.00  | -7.7 | -38.8 |        |
| TON00000 | -128.00 | -175.20 | -21.20 | 1.60  | 1.60 | 90.00  | -9.6 | -41.0 |        |
| TRD00000 | -73.40  | -61.10  | 10.80  | 1.60  | 1.60 | 90.00  | -9.6 | -41.8 |        |
| TUN00000 | 5.74    | 9.40    | 33.50  | 1.60  | 1.60 | 90.00  | -9.6 | -40.3 |        |
| TUR00000 | 8.50    | 34.10   | 38.90  | 2.80  | 1.60 | 171.00 | -6.4 | -38.6 |        |
| TUV00000 | 158.00  | 179.20  | -8.50  | 1.60  | 1.60 | 90.00  | -9.6 | -41.8 |        |
| TZA00000 | 67.50   | 35.40   | -5.90  | 2.40  | 1.60 | 117.00 | -9.6 | -39.3 |        |
| UAE00000 | 63.50   | 53.80   | 24.90  | 1.60  | 1.60 | 90.00  | -9.6 | -41.1 |        |
| UGA00000 | 31.50   | 32.20   | 0.90   | 1.60  | 1.60 | 90.00  | -9.6 | -40.3 |        |
| UKR00000 | 50.50   | 34.42   | 49.50  | 1.60  | 1.60 | 0.00   | -8.4 | -38.2 |        |
| URG00000 | -86.10  | -56.30  | -33.70 | 1.60  | 1.60 | 90.00  | -9.6 | -40.7 |        |
| USA00000 | -101.00 | -93.90  | 36.80  | 8.20  | 3.60 | 172.00 | -0.9 | -38.3 | */MB16 |
| USAVIPRT | -101.00 | -64.50  | 17.80  | 1.60  | 1.60 | 90.00  | -9.6 | -41.4 | */MB16 |
| VCT00000 | -93.10  | -61.10  | 13.20  | 1.60  | 1.60 | 90.00  | -9.6 | -41.5 |        |
| VEN00001 | -82.70  | -66.40  | 6.80   | 2.80  | 2.10 | 142.00 | -7.0 | -38.9 | */MB17 |
| VEN00002 | -82.70  | -63.60  | 15.70  | 1.60  | 1.60 | 90.00  | -9.6 | -41.7 | */MB17 |
| VTN00000 | 107.00  |         |        |       |      |        |      |       | 1      |
| VUT00000 | 150.70  | 168.40  | -17.20 | 1.60  | 1.60 | 90.00  | -9.6 | -40.3 |        |
| WAK00000 | -159.00 | 166.50  | 19.20  | 1.60  | 1.60 | 90.00  | -9.6 | -41.9 | */MB2  |
| WAL00000 | 113.00  | -177.10 | -13.80 | 1.60  | 1.60 | 90.00  | -9.0 | -39.8 | */MB1  |
| XCO00000 | -159.00 | 173.40  | 4.60   | 10.20 | 2.40 | 175.00 | 4.5  | -35.6 | */MB2  |
| XCS00000 | -19.82  | 17.30   | 49.60  | 1.60  | 1.60 | 90.00  | -9.6 | -40.0 |        |
| XYU00000 | 43.04   | 18.70   | 44.40  | 1.60  | 1.60 | 90.00  | -9.6 | -40.5 |        |
| YEM00001 | 27.00   | 44.20   | 15.10  | 1.60  | 1.60 | 90.00  | -9.6 | -41.4 |        |
| YEM00002 | 108.00  | 49.90   | 14.80  | 1.60  | 1.60 | 90.00  | -9.6 | -39.7 |        |
| ZMB00000 | 39.55   | 27.90   | -12.80 | 2.40  | 1.60 | 26.00  | -9.6 | -39.6 |        |
| ZWE00000 | 65.60   | 30.00   | -18.90 | 1.60  | 1.60 | 90.00  | -9.6 | -39.9 | 1      |

| -                    | •              |                  |                | -    |      | _                | 0     |       | 10    |
|----------------------|----------------|------------------|----------------|------|------|------------------|-------|-------|-------|
| 1                    | 2              | 3                | 4              | 5    | 6    | 7                | 8     | 9     | 10    |
| ABW00000             | -98.20         | -69.10           | 12.40          | 0.80 | 0.80 | 90.00            | -6.4  | -25.8 |       |
| ADL00000             | 113.00         | 140.00           | -66.70         | 0.80 | 0.80 | 90.00            | -10.2 | -31.9 | */MB1 |
| AFG00000             | 50.00          | 66.40            | 33.90          | 2.20 | 1.30 | 15.00            | -4.1  | -29.2 |       |
| AFS00000             | 71.00          | 27.20            | -30.10         | 5.30 | 1.40 | 128.00           | 3.3   | -26.7 |       |
| AGL00000             | -36.10         | 15.90            | -12.40         | 2.40 | 1.40 | 78.00            | 1.1   | -25.8 |       |
| ALB00000             | 4.13           | 20.00            | 41.10          | 0.80 | 0.80 | 90.00            | -8.6  | -28.2 |       |
| ALG00000<br>ALS00000 | -33.50         | 1.60             | 27.80          | 3.30 | 2.20 | 133.00           | 3.4   | -26.6 | */MB2 |
| ALS00000<br>AND00000 | -41.00         | 1.50             | 42.50          | 0.80 | 0.80 | 90.00            | -10.2 | -30.0 | "/MBZ |
| ARG00000             | -51.00         | -62.00           | -33.60         | 4.80 | 2.90 | 93.00            | 9.4   | -21.9 | */MB3 |
| ARGINSUL             | -51.00         | -60.00           | -57.50         | 3.60 | 1.30 | 154.00           | -1.4  | -28.6 | */MB3 |
| ARM00000             | 71.40          | 45.13            | 40.12          | 0.80 | 0.80 | 90.00            | -10.2 | -30.1 | 71105 |
| ARS00000             | 51.90          | 45.70            | 23.10          | 3.70 | 2.60 | 153.00           | 0.8   | -29.4 |       |
| ASCSTHTC             | -37.10         | -11.80           | -19.60         | 5.60 | 1.80 | 77.00            | 2.1   | -28.6 | */MB4 |
| ATG00000             | -77.70         | -61.80           | 17.00          | 0.80 | 0.80 | 90.00            | -7.2  | -27.1 | ,     |
| ATN00000             | -5.00          | -65.60           | 15.10          | 1.30 | 1.00 | 58.00            | -1.1  | -22.3 | */MB5 |
| AUS00001             | 144.10         | 134.30           | -24.50         | 6.60 | 5.30 | 146.00           | 13.4  | -22.1 | */MB6 |
| AUS00002             | 144.10         | 163.60           | -30.50         | 1.60 | 1.00 | 15.00            | -2.9  | -26.5 | */MB6 |
| AUS00003             | 144.10         | 101.50           | -11.10         | 1.10 | 1.00 | 15.00            | -6.9  | -28.5 | */MB6 |
| AUS00004             | 144.10         | 159.00           | -54.50         | 0.80 | 0.80 | 90.00            | -10.2 | -32.3 | */MB6 |
| AUS00005             | 144.10         | 110.40           | -66.30         | 0.80 | 0.80 | 90.00            | -10.2 | -31.8 | */MB6 |
| AUT00000             | -11.40         | 13.20            | 47.50          | 0.80 | 0.80 | 90.00            | -8.1  | -27.2 |       |
| AZR00000             | -10.60         | -28.00           | 38.70          | 0.80 | 0.80 | 90.00            | -8.7  | -27.9 | */MB7 |
| B 00001              | -66.25         | -62.60           | -6.00          | 4.10 | 4.00 | 43.00            | 9.8   | -22.4 |       |
| B 00002              | -63.60         | -45.40           | -6.30          | 4.60 | 4.10 | 152.00           | 10.4  | -22.4 |       |
| B 00003              | -69.45         | -50.00           | -20.90         | 4.30 | 3.00 | 60.00            | 8.9   | -22.2 |       |
| BAH00000             | -74.30         | -75.80<br>29.90  | 24.00          | 1.60 | 1.00 | 133.00           | -0.8  | -24.5 |       |
| BDI00000<br>BEL00000 | -3.50<br>54.55 | 29.90            | -3.40          | 0.80 | 0.80 | 90.00            | -10.2 | -29.9 |       |
| BEN00000             | -30.60         | 2.30             | 9.30           | 1.20 | 1.00 | 89.00            | -10.2 | -30.2 |       |
| BERCAYMS             | -37.10         | -68.60           | 22.50          | 3.70 | 2.30 | 41.00            | 7.4   | -23.0 | */MB4 |
| BFA00000             | 10.79          | -1.40            | 12.20          | 1.70 | 1.00 | 24.00            | -0.6  | -25.0 | 71101 |
| BGD00000             | 133.00         | 90.20            | 24.00          | 0.80 | 0.80 | 90.00            | -3.9  | -21.9 |       |
| BHR00000             | 13.60          | 50.60            | 26.10          | 0.80 | 0.80 | 90.00            | -10.2 | -32.2 |       |
| BLZ00000             | -90.80         | -88.60           | 17.20          | 0.80 | 0.80 | 90.00            | -6.5  | -26.6 |       |
| BOL00000             | -34.80         | -64.40           | -17.10         | 2.70 | 1.70 | 129.00           | 4.3   | -22.5 |       |
| BOT00000             | 21.20          | 24.00            | -21.80         | 1.50 | 1.50 | 94.00            | -6.0  | -30.0 |       |
| BRB00000             | -29.60         | -59.60           | 13.20          | 0.80 | 0.80 | 90.00            | -7.0  | -26.4 |       |
| BRM00000             | 111.50         | 97.00            | 18.90          | 3.20 | 1.60 | 88.00            | 4.6   | -22.6 |       |
| BRU00000             | 157.30         | 114.60           | 4.50           | 0.80 | 0.80 | 90.00            | -6.9  | -24.9 |       |
| BTN00000             | 59.10          | 90.40            | 27.00          | 0.80 | 0.80 | 90.00            | -10.2 | -29.3 |       |
| BUL00000             | 56.02          | 25.60            | 42.80          | 0.80 | 0.80 | 90.00            | -7.8  | -27.0 |       |
| CAF00000             | 14.40          | 21.50            | 6.50           | 2.70 | 1.70 | 14.00            | 3.8   | -22.8 |       |
| CANOCENT             | -111.10        | -96.10<br>-76.60 | 51.40<br>50.10 | 4.30 | 2.00 | 155.00<br>154.00 | 3.9   | -26.7 |       |
| CAN0EAST<br>CAN0WEST | -107.30        | -120.10          | 50.10          | 3.10 | 1.90 | 173.00           | -0.6  | -25.0 |       |
| CANOWEST             | 96.10          | 105.10           | 12.90          | 1.20 | 1.90 | 35.00            | -0.6  | -28.7 |       |
| CHL00000             | -74.90         | -82.60           | -32.80         | 8.10 | 6.10 | 155.00           | 9.0   | -23.2 |       |
| CHE00000             | 101.40         | 103.70           | 35.00          | 8.10 | 4.30 | 2.00             | 13.6  | -23.2 |       |
| CHN00001             | 135.50         | 114.80           | 16.40          | 4.90 | 2.40 | 65.00            | 8.2   | -22.5 |       |
| CLM00000             | -70.90         | -74.00           | 5.70           | 4.00 | 2.30 | 121.00           | 7.1   | -22.6 |       |
| CLN00000             | 121.50         | 80.10            | 7.70           | 0.80 | 0.80 | 90.00            | -6.5  | -24.8 | 1     |
| CME00000             | 7.98           | 12.90            | 6.30           | 2.50 | 1.90 | 84.00            | 3.9   | -22.7 |       |
| CNR00000             | -30.00         |                  |                |      |      |                  |       |       | 1     |
| COD00000             | 50.95          | 24.40            | -4.60          | 3.90 | 3.50 | 92.00            | 6.5   | -24.4 |       |
| COG00000             | -16.35         | 14.80            | -0.60          | 2.00 | 1.10 | 63.00            | 0.7   | -22.7 |       |
| COM00000             | 94.50          | 44.10            | -12.20         | 0.80 | 0.80 | 90.00            | -6.7  | -24.7 |       |
| CPV00000             | -85.70         | -24.10           | 16.00          | 0.80 | 0.80 | 90.00            | -10.2 | -30.4 |       |
| CTI00000             | -15.76         | -5.90            | 7.80           | 1.40 | 1.20 | 66.00            | -0.9  | -23.1 |       |
| CTR00000             | -96.00         | -85.30           | 8.20           | 1.30 | 1.00 | 64.00            | -2.1  | -23.2 |       |

| 1                    | 2                | 3                | 4      | 5    | 6    | 7              | 8     | 9     | 10      |
|----------------------|------------------|------------------|--------|------|------|----------------|-------|-------|---------|
| CUB00000             | -80.60           | -79.50           | 21.00  | 2.00 | 1.00 | 172.00         | 0.1   | -24.6 |         |
| CVA00000             | 59.00            | 12.50            | 41.90  | 0.80 | 0.80 | 90.00          | -9.3  | -28.8 |         |
| CYP00000             | 0.50             | 33.20            | 35.10  | 0.80 | 0.80 | 90.00          | -10.2 | -29.8 |         |
| CYPSBA00             | 57.50            | 32.90            | 34.60  | 0.80 | 0.80 | 90.00          | -10.2 | -30.2 | */MB9   |
| D 00001              | 26.40            | 9.70             | 50.70  | 1.10 | 1.00 | 41.00          | -7.7  | -28.7 |         |
| D 00002              | 37.20            | 12.60            | 51.40  | 0.80 | 0.80 | 90.00          | -9.3  | -28.2 |         |
| DJI00000             | -17.46           | 42.60            | 11.70  | 0.80 | 0.80 | 90.00          | -10.2 | -30.1 |         |
| DMA00000             | -70.00           | -61.30           | 15.30  | 0.80 | 0.80 | 90.00          | -7.3  | -27.3 |         |
| DNK00001             | 32.28            | 11.60            | 56.00  | 0.80 | 0.80 | 90.00          | -10.2 | -29.0 |         |
| DNK00002             | -49.00           | 12.50            | 56.30  | 0.80 | 0.80 | 90.00          | -8.2  | -27.7 | */MB10  |
| DNK00FAR             | -49.00           | -7.20            | 61.70  | 0.80 | 0.80 | 90.00          | -10.2 | -29.5 | */MB10  |
| DOM00000             | -85.40           | -70.40           | 18.70  | 0.80 | 0.80 | 90.00          | -7.2  | -27.1 |         |
| E 00002              | -30.00           |                  |        |      |      |                |       |       | 1       |
| EGY00000             | 67.11            | 30.30            | 26.20  | 2.30 | 1.50 | 54.00          | -2.7  | -28.8 |         |
| EQA00000             | -104.00          | -83.10           | -1.40  | 3.10 | 1.40 | 174.00         | 3.8   | -22.7 |         |
| ETH00000             | 58.30            | 40.60            | 10.30  | 2.80 | 2.80 | 64.00          | 1.1   | -28.6 |         |
| F 00000              | -8.00            |                  |        |      |      |                |       |       | 1       |
| FIN00000             | 46.80            | 23.80            | 64.30  | 1.50 | 1.00 | 23.00          | -6.2  | -28.6 |         |
| FJI00000             | 148.80           | 178.50           | -17.20 | 0.80 | 0.80 | 90.00          | -7.0  | -26.2 |         |
| FLKSTGGL             | -37.10           | -46.80           | -59.60 | 3.70 | 1.40 | 170.00         | -0.9  | -28.7 | */MB4   |
| G 00000              | -37.10           | -4.10            | 53.90  | 1.60 | 1.00 | 151.00         | -4.7  | -27.8 | */MB4   |
| GAB00000             | 39.00            | 11.70            | -0.70  | 1.40 | 1.10 | 79.00          | -1.5  | -23.0 |         |
| GDL00000             | -8.00            |                  |        |      |      |                |       |       | 1       |
| GDL00002             | -115.90          | -61.80           | 16.40  | 0.80 | 0.80 | 90.00          | -4.6  | -22.7 | */MB13  |
| GHA00000             | 15.90            | -1.30            | 7.70   | 1.50 | 1.10 | 90.00          | -1.0  | -23.0 |         |
| GIB00000             | 57.50            | -5.40            | 36.10  | 0.80 | 0.80 | 90.00          | -6.8  | -27.0 | */MB9   |
| GMB00000             | -34.00           | -16.40           | 13.40  | 0.80 | 0.80 | 90.00          | -10.2 | -31.0 |         |
| GNB00000             | 40.00            | -15.40           | 12.00  | 0.80 | 0.80 | 90.00          | -9.2  | -28.8 |         |
| GNE00000             | -32.30           | 10.50            | 1.70   | 0.80 | 0.80 | 90.00          | -6.8  | -24.9 |         |
| GRC00000             | 22.05            | 24.70            | 38.30  | 1.70 | 1.00 | 160.00         | -2.7  | -26.6 |         |
| GRD00000             | -32.80           | -61.60           | 12.00  | 0.80 | 0.80 | 90.00          | -7.1  | -26.5 |         |
| GRL00000             | -49.00           | -42.90           | 68.60  | 2.30 | 1.00 | 174.00         | -3.3  | -27.8 | */MB10  |
| GTM00000             | -135.70          | -90.50           | 15.50  | 0.80 | 0.80 | 90.00          | -4.2  | -22.2 |         |
| GUF00000             | -8.00            |                  |        |      |      |                |       |       | 1       |
| GUF00002             | -115.90          | -53.30           | 4.30   | 0.80 | 0.80 | 90.00          | -5.3  | -23.4 | */MB13  |
| GUI00000             | 27.50            | -10.90           | 10.20  | 1.30 | 1.10 | 104.00         | -1.5  | -22.9 |         |
| GUMMRA00             | -159.00          | 145.40           | 16.70  | 1.70 | 1.00 | 79.00          | 0.0   | -22.2 | */MB2   |
| GUY00000             | -23.80           | -59.20           | 4.70   | 1.40 | 1.00 | 94.00          | -1.4  | -22.8 |         |
| HKG00000             | 57.50            | 114.50           | 22.40  | 0.80 | 0.80 | 90.00          | -6.5  | -24.5 |         |
| HND00000             | -76.20           | -86.10           | 15.40  | 1.40 | 1.00 | 26.00          | -1.8  | -23.1 |         |
| HNG00000             | -7.50            | 19.40            | 47.40  | 0.80 | 0.80 | 90.00          | -8.8  | -28.1 |         |
| HOL00000             | -5.00            | 5.40             | 52.40  | 0.80 | 0.80 | 90.00          | -10.2 | -30.8 | */MB5   |
| HT100000             | -92.00           | -73.00           | 18.80  | 0.80 | 0.80 | 90.00          | -7.1  | -26.9 | + /2000 |
| HWA00000             | -159.00          | -157.60          | 20.70  | 1.20 | 1.00 | 157.00         | -2.2  | -23.1 | */MB2   |
| HWL00000             | -159.00          | -176.60          | 0.10   | 0.80 | 0.80 | 90.00          | -7.3  | -27.4 | */MB2   |
| I 00000              | -23.40           | 11.30            | 40.90  | 2.10 | 1.00 | 141.00         | -1.6  | -26.4 |         |
| IND00000             | 74.00            | 82.70            | 18.90  | 6.20 | 4.90 | 120.00         | 12.6  | -22.2 |         |
| INS00000             | 115.40           | 117.60           | -1.80  | 9.40 | 4.30 | 170.00         | 13.7  | -22.4 |         |
| IRL00000             | -21.80           | -8.20            | 53.20  | 0.80 | 0.80 | 90.00          | -10.2 | -29.3 | -       |
| IRN00000             | 24.19            | 54.30            | 33.00  | 3.70 | 1.50 | 143.00         | 1.1   | -27.5 | 2       |
| IRQ00000             | 65.45            | 44.30            | 33.10  | 1.60 | 1.30 | 178.00         | -4.0  | -28.0 |         |
| ISL00000             | -35.20           | -18.20           | 64.90  | 0.80 | 0.80 | 90.00          | -8.5  | -27.4 | 1       |
| ISR00000             | -4.00            | 140.40           | 20 40  | F 70 | 3.70 | 15.00          | 11 1  | 22.0  | 1       |
| J 00000<br>JAR00000  | -152.50          | 140.40           | 30.40  | 5.70 | 3.70 | 15.00<br>90.00 | 11.1  | -22.8 | */MB2   |
| JAR00000<br>JMC00000 |                  | -160.00          |        | 0.80 | 0.80 | 90.00          | -7.5  | -27.5 | "/MBZ   |
|                      | -108.60          |                  | 18.20  |      |      |                |       |       | + /MD 0 |
| JON00000<br>JOR00000 | -159.00<br>81.76 | -168.50<br>36.70 | 17.00  | 0.80 | 0.80 | 90.00          | -10.2 | -32.5 | */MB2   |
| JOR00000<br>KEN00000 | 78.20            | 36.70            |        | 2.10 |      | 90.00          | -9.7  | -28.5 | -       |
| KER00000             | 78.20            | 38.40            | 0.80   | 1.90 | 1.30 | 95.00          | -2.1  | -27.6 | */MB1   |
| VERODODO             | 1 113.00         | 09.30            | -43.90 | 1.90 | 1.00 | 102.00         | -2.2  | /.0   | MBT     |

|                      |             |                   |                | [     |      |        |       |       | 1              |
|----------------------|-------------|-------------------|----------------|-------|------|--------|-------|-------|----------------|
| 1                    | 2           | 3                 | 4              | 5     | 6    | 7      | 8     | 9     | 10             |
| KGZ00000             | 64.60       | 74.54             | 41.15          | 1.56  | 0.80 | 10.12  | -8.3  | -29.7 |                |
| KIR00000             | 150.00      | 173.00            | 1.00           | 0.80  | 0.80 | 90.00  | -7.2  | -27.1 |                |
| KNA00000             | -88.80      | -62.90            | 17.30          | 0.80  | 0.80 | 90.00  | -7.1  | -26.5 |                |
| KOR00000             | 116.20      | 127.70            | 36.20          | 1.30  | 1.00 | 4.00   | -4.3  | -26.7 |                |
| KRE00000             | 145.00      | 127.80            | 39.80          | 1.40  | 1.00 | 14.00  | -1.2  | -23.3 |                |
| KWT00000             | 30.90       | 47.70             | 29.10          | 0.80  | 0.80 | 90.00  | -10.2 | -31.6 |                |
| LAO00000             | 142.00      | 104.10            | 18.10          | 1.50  | 1.00 | 101.00 | -0.7  | -22.6 |                |
| LBN00000             | 97.50       | 35.80             | 33.80          | 0.80  | 0.80 | 90.00  | -10.2 | -30.5 |                |
| LBR00000             | -41.80      | -8.90             | 6.50           | 0.80  | 0.80 | 90.00  | -4.0  | -22.1 |                |
| LBY00000             | 28.90       |                   |                |       |      |        |       |       | 1              |
| LIE00000             | -17.10      | 9.50              | 47.20          | 0.80  | 0.80 | 90.00  | -10.2 | -31.2 |                |
| LS000000             | -19.30      | 28.40             | -29.50         | 0.80  | 0.80 | 90.00  | -10.2 | -31.1 |                |
| LUX00000             | 19.20       | 6.20              | 49.70          | 0.80  | 0.80 | 90.00  | -10.2 | -31.6 |                |
| MAC00000             | 117.00      | 113.60            | 22.20          | 0.80  | 0.80 | 90.00  | -7.2  | -27.1 |                |
| MAU00000             | 92.20       | 57.50             | -20.20         | 0.80  | 0.80 | 90.00  | -6.9  | -25.6 |                |
| MC000000             | 41.00       | 7.40              | 43.70          | 0.80  | 0.80 | 90.00  | -8.0  | -27.8 |                |
| MDG00000             | 16.90       | 46.60             | -18.70         | 2.60  | 1.00 | 66.00  | 1.6   | -22.5 | + / MD 7       |
| MDR00000<br>MDW00000 | -10.60      | -16.20            | 31.60<br>28.20 | 0.80  | 0.80 | 90.00  | -10.2 | -30.5 | */MB7<br>*/MB2 |
| MDW00000<br>MEX00000 | -159.00     | -177.40           | 28.20          | 0.80  | 0.80 | 90.00  | 9.1   | -32.2 | . / MBZ        |
| MEX00000<br>MHL00000 | -113.00     | -103.60<br>175.30 | 23.30          | 2.30  | 2.40 | 94.00  | 9.1   | -23.7 | */MB2          |
| MHL00000<br>MLA00000 | 78.50       | 1/5.30            | 4.70           | 3.20  | 1.40 | 0.00   | 4.1   | -22.6 | "/ PIBZ        |
| MLA00000<br>MLD00000 | 117.60      | 73.40             | 2.50           | 2.20  | 0.80 | 88.00  | 4.1   | -22.3 |                |
| MLI00000             | -6.00       | -3.90             | 17.60          | 3.30  | 2.50 | 21.00  | 6.3   | -24.8 |                |
| MLT00000             | -3.00       | 14.40             | 35.90          | 0.80  | 0.80 | 90.00  | -10.2 | -30.4 | -              |
| MNG00000             | 113.60      | 103.80            | 46.80          | 3.60  | 1.10 | 3.00   | -0.3  | -27.6 |                |
| MOZ00000             | 90.60       | 35.60             | -17.20         | 3.10  | 1.10 | 98.00  | 3.2   | -22.0 |                |
| MRC00000             | 32.86       | -8.90             | 27.90          | 3.40  | 1.00 | 45.00  | -0.5  | -27.0 |                |
| MTN00000             | -21.10      | -10.30            | 19.80          | 2.50  | 2.40 | 76.00  | 0.1   | -28.4 |                |
| MWI00000             | 28.00       | 34.10             | -13.30         | 1.60  | 1.00 | 101.00 | -6.7  | -29.3 |                |
| MYT00000             | -8.00       | 51.10             | 10.00          | 1.00  | 1.00 | 101.00 | 0.7   | 2515  | 1              |
| NCG00000             | -84.40      | -84.90            | 12.90          | 1.10  | 1.00 | 16.00  | -2.8  | -23.1 | -              |
| NCL00000             | 113.00      | 165.80            | -21.40         | 0.80  | 0.80 | 90.00  | -5.9  | -23.9 | */MB1          |
| NGR00000             | -38.50      | 7.50              | 17.20          | 2.10  | 1.70 | 100.00 | -0.6  | -27.3 |                |
| NIG00000             | 41.82       | 8.00              | 9.90           | 2.50  | 1.60 | 47.00  | 3.4   | -22.4 |                |
| NMB00000             | 12.20       | 18.50             | -21.00         | 2.70  | 2.60 | 155.00 | -0.7  | -29.6 |                |
| NOR00000             | -0.80       |                   |                |       |      |        |       |       | 1              |
| NPL00000             | 123.30      | 84.40             | 28.00          | 0.80  | 0.80 | 90.00  | -7.2  | -26.6 |                |
| NRU00000             | 146.00      | 166.90            | -0.50          | 0.80  | 0.80 | 90.00  | -7.2  | -27.2 |                |
| NZL00001             | 152.00      | 170.90            | -44.80         | 5.40  | 1.00 | 49.00  | 2.0   | -26.5 | */MB14         |
| NZL00002             | 152.00      | -165.40           | -13.20         | 2.70  | 2.00 | 82.00  | 5.4   | -22.0 | */MB14         |
| OCE00000             | -115.90     | -141.90           | -16.10         | 3.50  | 2.40 | 139.00 | 6.8   | -24.2 | */MB13         |
| OMA00000             | 104.00      | 55.10             | 21.60          | 1.90  | 1.00 | 61.00  | -6.0  | -29.3 |                |
| PAK00000             | 56.50       | 69.90             | 29.80          | 3.00  | 2.00 | 22.00  | 3.7   | -25.7 |                |
| PHL00000             | 161.00      | 122.23            | 11.37          | 3.33  | 1.41 | 79.65  | 4.8   | -22.3 |                |
| PLM00000             | -159.00     | -161.40           | 7.00           | 0.80  | 0.80 | 90.00  | -7.6  | -27.6 | */MB2          |
| PNG00000             | 154.10      | 148.40            | -6.60          | 3.30  | 2.30 | 167.00 | 6.0   | -22.7 |                |
| PNR00000             | -79.20      | -80.20            | 8.50           | 1.20  | 1.00 | 177.00 | -2.4  | -23.2 |                |
| POL00000             | 15.20       | 19.30             | 52.00          | 1.30  | 1.00 | 166.00 | -7.0  | -28.7 |                |
| POR00000             | -10.60      | -8.00             | 39.70          | 0.80  | 0.80 | 90.00  | -9.0  | -28.1 | */MB7          |
| PRG00000             | -81.50      | -58.70            | -23.10         | 1.50  | 1.30 | 116.00 | 0.1   | -22.8 |                |
| PRU00000             | -89.90      | -74.20            | -8.40          | 3.60  | 2.40 | 111.00 | 6.9   | -22.5 |                |
| PTC00000             | -62.30      | -130.10           | -25.10         | 0.80  | 0.80 | 90.00  | -10.2 | -27.3 |                |
| QAT00000             | 0.90        | 51.60             | 25.40          | 0.80  | 0.80 | 90.00  | -10.2 | -31.5 | 1              |
| REU00000             | -8.00       | EE CO             | 01 10          | 0 00  | 0.00 | 00.00  | 6.0   | 24 5  | 1<br>* /MD1    |
| REU00002             | 113.00      | 55.60             | -21.10         | 0.80  | 0.80 | 90.00  | -6.4  | -24.5 | */MB1          |
| ROU00000             | 30.45       | 25.00             | 46.30          | 1.50  | 1.00 | 178.00 | -5.2  | -28.0 |                |
| RRW00000<br>RUS00001 | 17.60 61.00 | 29.70<br>51.50    | -1.90<br>52.99 | 0.80  | 0.80 | 90.00  | -10.2 | -30.8 |                |
| RUS00001<br>RUS00003 | 138.50      | 138.14            | 52.99          | 5.86  | 2.01 | 8.41   | 3.1   | -28.2 |                |
| 10000002             | 130.50      | 100.14            | 55.65          | 00.00 | 2.09 | 0.41   | 1 3.3 | 0.4   | 1              |

|                      |          |                  |               |      | 1    |        |       |       |                                              |
|----------------------|----------|------------------|---------------|------|------|--------|-------|-------|----------------------------------------------|
| 1                    | 2        | 3                | 4             | 5    | 6    | 7      | 8     | 9     | 10                                           |
| RUS0BF1A             | 87.70    | 38.50            | 52.00         | 1.00 | 1.00 | 0.00   | -8.0  | -29.6 | */MB18                                       |
| RUS0BF1B             | 87.70    | 38.50            | 52.00         | 1.00 | 1.00 | 0.00   | -4.0  | -29.6 | */MB18                                       |
| RUS0BF2A             | 87.70    | 46.00            | 55.00         | 1.00 | 1.00 | 0.00   | -8.0  | -29.6 | */MB18                                       |
| RUS0BF2B             | 87.70    | 46.00            | 55.00         | 1.00 | 1.00 | 0.00   | -4.0  | -29.6 | */MB18                                       |
| RUS0BF3A             | 87.70    | 57.00            | 57.00         | 1.00 | 1.00 | 0.00   | -8.0  | -29.6 | */MB18                                       |
| RUS0BF3B             | 87.70    | 57.00            | 57.00         | 1.00 | 1.00 | 0.00   | -4.0  | -29.6 | */MB18                                       |
| RUS0BF4A             | 87.70    | 71.00            | 57.00         | 1.00 | 1.00 | 0.00   | -8.0  | -29.6 | */MB18                                       |
| RUS0BF4B             | 87.70    | 71.00            | 57.00         | 1.00 | 1.00 | 0.00   | -4.0  | -29.6 | */MB18                                       |
| RUS0BF5A             | 87.70    | 87.50            | 58.00         | 1.00 | 1.00 | 0.00   | -8.0  | -29.6 | */MB18                                       |
| RUS0BF5B             | 87.70    | 87.50            | 58.00         | 1.00 | 1.00 | 0.00   | -4.0  | -29.6 | */MB18                                       |
| RUS0BF6A             | 87.70    | 106.50           | 56.00         | 1.00 | 1.00 | 0.00   | -8.0  | -29.6 | */MB18                                       |
| RUS0BF6B             | 87.70    | 106.50           | 56.00         | 1.00 | 1.00 | 0.00   | -4.0  | -29.6 | */MB18                                       |
| RUSOBF7A             | 87.70    | 120.00           | 55.00         | 1.00 | 1.00 | 0.00   | -8.0  | -29.6 | */MB18                                       |
| RUS0BF7B             | 87.70    | 120.00           | 55.00         | 1.00 | 1.00 | 0.00   | -4.0  | -29.6 | */MB18                                       |
| RUSOBF8A             | 87.70    | 135.00           | 47.00         | 1.00 | 1.00 | 0.00   | -8.0  | -29.6 | */MB18                                       |
| RUS0BF8B             | 87.70    | 135.00           | 47.00         | 1.00 | 1.00 | 0.00   | -4.0  | -29.6 | */MB18                                       |
| RUS0BF9A             | 87.70    | 42.00            | 44.50         | 1.00 | 1.00 | 0.00   | -8.0  | -29.6 | */MB18                                       |
| RUS0BF9B             | 87.70    | 42.00            | 44.50         | 1.00 | 1.00 | 0.00   | -4.0  | -29.6 | */MB18                                       |
| RUSOBR1A             | 87.70    | 38.50<br>38.50   | 52.00         | 1.00 | 1.00 | 0.00   | -8.0  | -28.1 | */MB18<br>*/MB18                             |
| RUSOBR1B             |          |                  |               |      |      |        |       |       | , .                                          |
| RUSOBR2A<br>RUSOBR2B | 87.70    | 135.00<br>135.00 | 47.00         | 1.00 | 1.00 | 0.00   | -8.0  | -28.1 | */MB18<br>*/MB18                             |
| S 00000              | -5.00    | 135.00           | 47.00         | 1.00 | 1.00 | 0.00   | -4.0  | -28.1 | 1 ×/MB18                                     |
| SDN00001             | 23.55    | 29.30            | 10.30         | 3.00 | 1.90 | 131.00 | 5.3   | -24.0 | */MB15                                       |
| SDN00001<br>SDN00002 | 23.55    | 29.30            | 16.70         | 2.60 | 2.40 | 171.00 | 1.1   | -24.0 | */MB15                                       |
| SEN000002            | -48.40   | -14.00           | 14.10         | 1.10 | 1.00 | 148.00 | -2.3  | -27.4 | "/MBIJ                                       |
| SEY00000             | 42.25    | -14.00           | 14.10         | 1.10 | 1.00 | 140.00 | -2.3  | -23.0 | 1                                            |
| SLM00000             | 147.50   | 159.00           | -9.10         | 1.50 | 1.00 | 147.00 | -1.2  | -23.0 | -                                            |
| SLV00000             | -130.50  | -89.00           | 13.70         | 0.80 | 0.80 | 90.00  | -6.8  | -24.9 |                                              |
| SMA00000             | -159.00  | -170.70          | -14.20        | 0.80 | 0.80 | 90.00  | -10.2 | -31.1 | */MB2                                        |
| SM000000             | -125.50  | -172.10          | -13.70        | 0.80 | 0.80 | 90.00  | -6.6  | -24.6 | /1.22                                        |
| SMR00000             | 16.50    | 12.50            | 43.90         | 0.80 | 0.80 | 90.00  | -10.2 | -30.3 |                                              |
| SNG00000             | 98.10    | 103.90           | 1.30          | 0.80 | 0.80 | 90.00  | -7.3  | -25.4 |                                              |
| SOM00000             | 98.40    | 46.00            | 6.30          | 3.10 | 1.00 | 72.00  | -0.8  | -25.5 |                                              |
| SPM00000             | -8.00    |                  |               |      |      |        |       |       | 1                                            |
| SRL00000             | -51.80   | -11.90           | 8.50          | 0.80 | 0.80 | 90.00  | -6.9  | -25.4 |                                              |
| STP00000             | 30.25    | 7.00             | 1.00          | 0.80 | 0.80 | 90.00  | -7.1  | -27.0 |                                              |
| SUI00000             | 9.45     | 8.20             | 46.50         | 0.80 | 0.80 | 90.00  | -10.2 | -29.4 |                                              |
| SUR00000             | -77.00   | -55.60           | 3.90          | 1.00 | 0.90 | 37.00  | -3.6  | -23.2 |                                              |
| SWZ00000             | 30.10    | 31.30            | -26.40        | 0.80 | 0.80 | 90.00  | -10.2 | -30.9 |                                              |
| SYR00000             | 18.00    | 38.60            | 35.30         | 1.10 | 1.00 | 32.00  | -7.1  | -28.3 |                                              |
| TCD00000             | -9.90    | 18.40            | 15.60         | 3.50 | 1.60 | 97.00  | 5.0   | -24.1 |                                              |
| TG000000             | -23.15   | 0.80             | 8.60          | 1.10 | 1.00 | 116.00 | -2.7  | -23.2 |                                              |
| THA00000             | 120.60   | 100.90           | 12.80         | 2.80 | 1.60 | 83.00  | 4.0   | -22.6 |                                              |
| TON00000             | -128.00  | -175.20          | -21.20        | 0.80 | 0.80 | 90.00  | -6.7  | -24.7 |                                              |
| TRD00000             | -73.40   | -61.10           | 10.80         | 0.80 | 0.80 | 90.00  | -7.2  | -27.3 |                                              |
| TUN00000             | 5.74     | 9.40             | 33.50         | 1.30 | 1.00 | 104.00 | -5.9  | -28.2 |                                              |
| TUR00000             | 8.50     | 34.10            | 38.90         | 2.80 | 1.00 | 171.00 | 0.0   | -26.0 |                                              |
| TUV00000             | 158.00   | 179.20           | -8.50         | 0.80 | 0.80 | 90.00  | -7.1  | -27.1 |                                              |
| TZA00000             | 67.50    | 35.40            | -5.90         | 2.40 | 1.40 | 117.00 | -1.3  | -27.8 |                                              |
| UAE00000             | 63.50    | 53.80            | 24.90         | 1.10 | 1.00 | 12.00  | -9.7  | -30.4 |                                              |
| UGA00000             | 31.50    | 32.20            | 0.90          | 1.50 | 1.00 | 70.00  | -6.3  | -28.9 |                                              |
| UKR00000             | 50.50    | 35.43            | 49.71         | 1.14 | 0.80 | 174.61 | -7.0  | -28.1 | <u>                                     </u> |
| URG00000             | -86.10   | -56.30           | -33.70        | 1.10 | 1.00 | 58.00  | -6.5  | -27.7 | 2 + /2001 6                                  |
| USA00000<br>USAVIPRT | -101.00  | -64.50           | 17.80         | 0.80 | 0.80 | 90.00  | -6.9  | -23.9 | 3,*/MB16<br>*/MB16                           |
|                      |          |                  |               |      |      |        |       |       |                                              |
| VCT00000             | -93.10   | -61.10           | 13.20         | 0.80 | 0.80 | 90.00  | -7.0  | -26.2 | */MB17                                       |
| VEN00001<br>VEN00002 | -82.70   | -66.40           | 6.80<br>15.70 | 2.80 | 0.80 | 90.00  | 4.9   | -22.8 | */MB17<br>*/MB17                             |
| VEN00002<br>VTN00000 | -82.70   | -03.00           | 10.10         | 0.00 | 0.00 | 50.00  | -/.1  | -27.0 | 1 1                                          |
| * 11/00000           | 1 10/.00 |                  |               |      | 1    | I      |       | I     | 1 ±                                          |

| 1        | 2       | 3       | 4      | 5     | 6    | 7      | 8     | 9     | 10    |
|----------|---------|---------|--------|-------|------|--------|-------|-------|-------|
| VUT00000 | 150.70  | 168.40  | -17.20 | 1.20  | 1.00 | 122.00 | -2.4  | -23.1 |       |
| WAK00000 | -159.00 | 166.50  | 19.20  | 0.80  | 0.80 | 90.00  | -10.2 | -31.9 | */MB2 |
| WAL00000 | 113.00  | -177.10 | -13.80 | 0.80  | 0.80 | 90.00  | -6.0  | -24.1 | */MB1 |
| XCQ00000 | -159.00 | 173.40  | 4.60   | 10.20 | 2.40 | 175.00 | 16.0  | -16.0 | */MB2 |
| XCS00000 | -19.82  | 17.30   | 49.60  | 1.30  | 1.00 | 166.00 | -5.1  | -27.4 |       |
| XYU00000 | 43.04   | 18.70   | 44.40  | 1.10  | 1.00 | 161.00 | -5.6  | -27.3 |       |
| YEM00001 | 27.00   | 44.20   | 15.10  | 1.00  | 1.00 | 103.00 | -9.8  | -30.1 |       |
| YEM00002 | 108.00  | 49.90   | 14.80  | 1.40  | 1.00 | 53.00  | -5.7  | -26.9 |       |
| ZMB00000 | 39.55   | 27.90   | -12.80 | 2.40  | 1.60 | 26.00  | -3.0  | -29.2 |       |
| ZWE00000 | 65.60   | 30.00   | -18.90 | 1.50  | 1.10 | 140.00 | -6.0  | -28.9 |       |

MOD COM5/385/82 (B18/405/85)

# ARTICLE 11

# Period of validity of the provisions and associated Plan

MOD COM5/385/83 (B18/405/86)

11.2 These provisions and associated Plan shall, in any event, remain in force until their revision by a competent world radiocommunication conference, convened in accordance with the relevant provisions of the ITU Constitution and Convention in force. (WRC-07)

MOD COM5/385/84 (B18/405/87)

### ANNEX 1 (WRC-03)

MOD COM5/385/85 (B18/405/88)

# Parameters used in characterizing the fixed-satellite service allotment Plan (WRC-07)

SUP COM5/385/86 (B18/405/89)

#### Section A – Technical data used in establishing the Allotment Plan and the associated provisions

MOD COM5/385/87 (B18/405/90)

# **1.2** Parameters used for calculating the earth station and space station power densities

The carrier-to-noise ratio (C/N) is as follows:

- a) the uplink C/N ratio exceeds 21 dB under rain-faded conditions with a minimum earth station transmitter power density of -60 dB(W/Hz) averaged over the necessary bandwidth of the modulated carrier;
- b) the downlink C/N ratio exceeds 15 dB under rain-faded conditions;
- c) for the 6/4 GHz bands, the above C/Ns are exceeded for 99.95% of the year (NOTE – The rain attenuation margin is limited to a maximum of 8 dB);
- d) for the 13/10-11 GHz bands, the above C/Ns are exceeded for 99.9% of the year (NOTE – The rain attenuation margin is limited to a maximum of 8 dB);
- *e)* the gaseous atmospheric attenuation and rain attenuation models used are those described in Recommendations ITU-R P.676-7 and ITU-R P.618-9. (WRC-07)

MOD COM5/385/88 (B18/405/91)

### **1.3** Earth station antenna elevation angle

The minimum elevation angle for each test point included in the service area is based on the following:

 10° for
  $Rp \le 40$  mm/h;

 20° for  $40 < Rp \le 70$  mm/h;

 30° for  $70 < Rp \le 100$  mm/h;

 40° for
 Rp > 100 mm/h.

Where Rp is the rainfall rate exceeded for any given percentage p of the average year, calculated in accordance with Recommendation ITU-R P.837-5. Administrations may select lower elevation angles for their service areas. For countries at high latitudes or with dispersed territories, in the absence of such a request, if the above values for minimum elevation angle are unobtainable, then the highest elevation angle leading to a non-zero range of possible orbital positions applies. In mountainous areas, the elevation angles are specified by the administrations concerned. (WRC-07)

MOD COM5/385/89 (B18/405/92)

#### 1.4 Interference criteria

The Plan has been prepared with a view to assuring for each allotment an overall aggregate carrierto-interference value under free-space conditions of 21 dB or higher, and an overall single entry carrier-to-interference value under free-space conditions of 25 dB. (WRC-07)

MOD COM5/385/90 (B18/405/93)

#### **1.6** Earth station characteristics

1.6.1 The diameters of the earth station antennas are:

5.5 m for the 6/4 GHz band;

2.7 m for the 13/10-11 GHz band. (WRC-07)

1.6.2 The earth station receiving system noise temperature referred to the output of the receiving antenna is:

95 K for the 4 GHz band;


125 K for the 10-11 GHz band. (WRC-07)

1.6.3 The earth station antenna efficiency is 70%.

1.6.3*bis* The gains of the earth station antennas for the diameters and the efficiency specified above at the indicated evaluation frequencies are as follows:

50.4 dBi at 6 875 MHz; 47.0 dBi at 4 650 MHz; 49.8 dBi at 13.0 GHz; 48.4 dBi at 11.075 GHz. (wrc-07)

1.6.4 The applicable earth station reference antenna pattern is shown in Table 1 below. (WRC-07)



#### TABLE 1 (WRC-07)

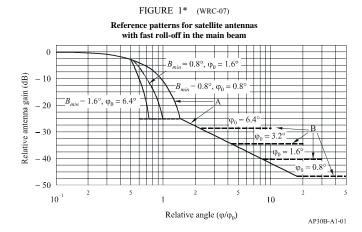
MOD COM5/385/91 (B18/405/94)

#### **1.7** Space station characteristics (WRC-07)

1.7.1 The allotment Plan is based on the use of space station antennas with beams of elliptical cross-section.

1.7.2 The antenna radiation characteristics are as shown in Fig. 1.





 $G_{max} = 44.45 - 10 \log (\varphi_{01} \cdot \varphi_{02}) \qquad \text{dBi} \quad (\text{WRC-07})$ Curve A: dB relative to main beam gain  $-12 (\varphi/\varphi_0)^2 \qquad \qquad \text{for } 0 \le (\varphi/\varphi_0) \le 0.5$ 

$$-12 \left[ \frac{(\phi/\phi_0) - x}{B_{min}/\phi_0} \right]^2 \qquad \text{for } 0.5 < (\phi/\phi_0) \le \left( \frac{1.45B_{min}}{\phi_0} + x \right)$$
$$-25.23 \qquad \text{for } \left( \frac{1.45B_{min}}{\phi_0} + x \right) < (\phi/\phi_0) \le 1.45$$
$$-(22 + 20 \log (\phi/\phi_0)) \qquad \text{for } (\phi/\phi_0) > 1.45$$

after intersection with Curve B: Curve B.

Curve B: Minus the on-axis gain (Curve B represents examples of four antennas having different values of φ<sub>0</sub> as labelled in Fig. 1. The on-axis gains of these antennas are approximately 28.3, 34.3, 40.4 and 46.4 dBi, respectively) (WRC-07)

where:

- φ: off-axis angle (degrees)
- $\phi_0$ : cross-sectional half-power beamwidth in the direction of interest (degrees)
- $\varphi_{01}, \varphi_{02}$ : major and minor axis half-power beamwidth, respectively, of elliptical beam (degrees) (WRC-07)

$$x = 0.5 \left( 1 - \frac{B_{min}}{\varphi_0} \right)$$
  
where:  
$$B_{min} = \begin{cases} 0.8^{\circ} \text{ for } 13/10 - 11 \text{ GHz} \\ 1.6^{\circ} \text{ for } 6/4 \text{ GHz} \end{cases}$$

Figure 1 represents patterns for some combinations of B<sub>min</sub> and φ<sub>0</sub>. (WRC-07)

1.7.3 The space station receiving system noise temperature referred to the output of the receiving antenna is:

500 K for the 6 GHz band;

550 K for the 13 GHz band.

1.7.4 The minimum beamwidth size, in terms of the half-power beamwidth, is  $1.6^{\circ}$  for the 6/4 GHz band and  $0.8^{\circ}$  for the 13/10-11 GHz band.

1.7.5 The space station antenna efficiency is 55%.

1.7.6 The deviation of the space station antenna beam from its nominal pointing direction is limited to  $0.1^{\circ}$  in any direction. The rotation accuracy of elliptical beams is  $\pm 1.0^{\circ}$ .

SUP COM5/385/93 (B18/405/96)

# Section B – Generalized parameters used for determining when the assignments of a proposed satellite network are in conformity with the Plan

SUP COM5/385/94 (B18/405/97)

# ANNEX 2 (WRC-03)

# Basic data to be furnished in notices relating to stations in the fixed-satellite service entering the design stage using frequency bands of the Plan

SUP COM5/385/95 (B18/405/98)

# ANNEX 3A

# Criteria for determining when proposed assignments are considered as being in conformity with the Plan

SUP COM5/385/96 (B18/405/99)

# ANNEX 3B

**Macrosegmentation concept** 

ADD COM5/385/97 (B18/405/100)

### ANNEX 3 (WRC-07)

# Limits applicable to submissions received under Article 6 or Article 7<sup>1M</sup>

Under assumed free-space propagation conditions, the power flux-density (space-to-Earth) of a proposed new allotment or assignment produced on any portion of the surface of the Earth shall not exceed:

- -127.5 dB(W/(m<sup>2</sup> · MHz)) in the 4500-4800 MHz band; and
- -114.0 dB(W/(m<sup>2</sup> · MHz)) in the 10.70-10.95 GHz and 11.20-11.45 GHz bands.

Under assumed free-space propagation conditions, the power flux-density (Earth-to-space) of a proposed new allotment or assignment shall not exceed:

- -140.0 dB(W/(m<sup>2</sup> · MHz)) towards any location in the geostationary-satellite orbit located more than 10° from the proposed orbital position in the 6725-7025 MHz band, and
- -133.0 dB(W/(m<sup>2</sup> · MHz)) towards any location in the geostationary-satellite orbit located more than 9° from the proposed orbital position in the 12.75-13.25 GHz band.

MOD COM5/385/98 (B18/405/101)

# ANNEX 4 (Rev.WRC-07)

# Criteria for determining whether an allotment or an assignment is considered to be affected

An allotment or an assignment is considered as being affected by a proposed new allotment or assignment:

1 if the orbital spacing between its orbital position and the orbital position of the proposed new allotment or assignment is equal to or less than:

1.1 10° in the 4500-4800 MHz (space-to-Earth) and 6725-7025 MHz (Earth-to-space) bands;

<sup>&</sup>lt;sup>1M</sup> These limits shall not apply to assignments recorded in the List before 17 November 2007.

1.2 9° in the 10.70-10.95 GHz (space-to-Earth), 11.20-11.45 GHz (space-to-Earth) and 12.75-13.25 GHz (Earth-to-space) bands;

and

- 2 if at least one of the following three conditions is not satisfied:
- 2.1 the calculated<sup>1</sup> Earth-to-space single-entry carrier-to-interference  $(C/I)_u$  value at each test point associated with the allotment or assignment under consideration is greater than or equal to a reference value that is 30 dB, or  $(C/N)_u + 9$  dB<sup>2</sup>, or any already accepted Earth-to-space single-entry  $(C/I)_u^3$ , whichever is the lowest;
- 2.2 the calculated<sup>1</sup> space-to-Earth single-entry  $(C/I)_d$  value everywhere within the service area of the allotment or assignment under consideration is greater than or equal to a reference value<sup>4</sup> that is 26.65 dB, or  $(C/N)_d + 11.65$  dB<sup>5</sup>, or any already accepted spaceto-Earth single-entry  $(C/I)_d$  value, whichever is the lowest;
- 2.3 the calculated<sup>1</sup> overall aggregate  $(C/I)_{agg}$  value at each test point associated with the allotment or assignment under consideration, is greater than or equal to a reference value that is 21 dB, or  $(C/N)_t + 7 \text{ dB}^6$ , or any already accepted overall aggregate  $(C/I)_{agg}$  value, whichever is the lowest, with a tolerance of 0.25 dB<sup>7</sup> in the case of assignments not stemming from the conversion of an allotment into an assignment without modification, or when the modification is within the envelope characteristics of the initial allotment.

<sup>&</sup>lt;sup>1</sup> Including a computational precision of 0.05 dB.

<sup>&</sup>lt;sup>2</sup>  $C/N_u$  is calculated as in Appendix 2 to this Annex.

<sup>&</sup>lt;sup>3</sup> Excluding values accepted in accordance with § 6.15 of Article 6.

<sup>&</sup>lt;sup>4</sup> The reference values within the service area are interpolated from the reference values on the test points.

<sup>&</sup>lt;sup>5</sup>  $C/N_d$  is calculated as in Appendix 2 to this Annex.

<sup>&</sup>lt;sup>6</sup>  $(C/N)_t$  is calculated as in Appendix 2 of this Annex.

<sup>&</sup>lt;sup>7</sup> Inclusive of the 0.05 dB computational precision.

MOD COM5/385/99 (B18/405/102)

#### APPENDIX 1 TO ANNEX 4 (WRC-07)

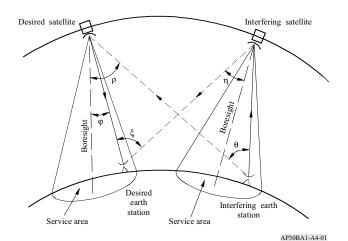
# Method for determination of the overall single-entry and aggregate carrier-to-interference value averaged over the necessary bandwidth of the modulated carrier

# 1 Single-entry *C/I*

This section describes the method for calculating the single-entry interference potential.

The method is based on the single-entry carrier-to-interference ratio (C/I) which a given allotment or assignment made in accordance with the provisions of Appendix **30B** might experience due to an emission from the proposed new assignment or modification. The single-entry uplink (C/I)<sub>u</sub> and downlink (C/I)<sub>d</sub> values due to a single interfering satellite network are given by:

$$(C/I)_{u} = 10 \log_{10} \left( \frac{p_{1}g_{1}g_{2}(\phi)l_{su'}}{p_{1}'g_{1}'(\theta)g_{2}(\phi)l_{su}} \right) \qquad \text{dB}$$
$$(C/I)_{d} = 10 \log_{10} \left( \frac{p_{3}g_{3}(\phi)g_{4}l_{sd'}}{p_{3}'g_{3}'(\eta)g_{4}(\xi)l_{sd}} \right) \qquad \text{dB}$$





 $\theta$ ,  $\phi$ ,  $\rho$ ,  $\eta$ ,  $\xi$  are angles as defined in Fig. 1 above.

FIGURE 1

In the following, all ratios are numerical power ratios:

- $p_1$ : power density, averaged over the necessary bandwidth of the modulated carrier, fed into the desired earth station transmitting antenna (W/Hz)
- $g_1$ : maximum gain of the desired transmitting earth station antenna
- $l_{su}$ : free-space path loss of the desired up-path signal
- $l_{su'}$ : free-space path loss of the interfering up-path signal
- $g_2(\phi)$ : gain of the desired space station receiving antenna in the direction of the desired earth station
- g<sub>2</sub>: maximum gain of the desired space station receiving antenna
- $p_1'$ : power density, averaged over the necessary bandwidth of the modulated carrier, fed into the interfering earth station transmitting antenna (W/Hz)
- $g_1'(\theta)$ : interfering earth station antenna gain in the direction of the desired satellite
- $l_{sd}$ : free-space path loss of the desired down-path signal
- $l_{sd'}$ : free-space path loss of the interfering down-path signal
- $g_2(\rho)$ : gain of the desired space station receiving antenna in the direction of the interfering earth station
- $p_3$ : power density, averaged over the necessary bandwidth of the modulated carrier, fed into the desired space station transmitting antenna (W/Hz)
- $g_3(\phi)$ : desired space station transmitting antenna gain in the direction of the desired earth station
- g3: maximum gain of the desired space station transmitting antenna
- g4: maximum gain of the desired receiving earth station antenna
- $p_3'$ : power density, averaged over the necessary bandwidth of the modulated carrier, fed into the interfering space station transmitting antenna (W/Hz)
- $g_{3}'(\eta)$ : interfering space station transmitting antenna gain in the direction of the desired earth station
- $g_4(\xi)$ : desired earth station receiving antenna gain in the direction of the interfering satellite.

The overall single-entry  $(C/I)_t$  at a given downlink test point due to a single interfering allotment or assignment is given by:

$$(C/I)_{t} = -10 \log_{10} \left[ 10^{-\frac{(C/I)_{u_{min}}}{10}} + 10^{-\frac{(C/I)_{d}}{10}} \right]$$
 dB

where:

 $(C/I)_{u_{min}}$ : lowest uplink C/I value among all uplink test points

 $(C/I)_d$ : downlink C/I value at the test point under consideration.

NOTE – When only one of the uplink or the downlink is implemented in the bands subject to Appendix **30B**, only the contribution from the link that is implemented in the bands subject to Appendix **30B** shall be considered in calculating  $(C/I)_t$ .

# 2 Aggregate C/I

The aggregate  $(C/I)_{agg}$  at a given downlink test point is given by:

$$(C/I)_{agg} = -10 \log_{10} \left( \sum_{j=1}^{n} 10^{-\frac{(C/I)_{i_j}}{10}} \right)$$
 dB

$$j = 1, 2, 3 \dots n,$$

where:

 $(C/I)_{ij}$ : overall carrier-to-interference ratio due to interference from the *j*-th allotment or assignment calculated using the method for overall single-entry  $(C/I)_t$  as provided in § 1 of Appendix 1 to this Annex; and

where:

*n*: total number of interfering allotments or assignments for which the orbital separation with the desired satellite is less than or equal to  $10^{\circ}$  in the case of the 6/4 GHz band and less than or equal to  $9^{\circ}$  in the case of the 13/10-11 GHz band.

ADD COM5/385/100 (B18/405/103)

#### APPENDIX 2 TO ANNEX 4 (WRC-07)

#### Method for determination of the carrier-to-noise (C/N) values

The uplink carrier-to noise value  $(C/N)_u$  and the downlink carrier-to-noise value  $(C/N)_d$  are calculated as follows:

$$(C/N)_{u} = 10 \log_{10} \left( \frac{p_1 \cdot g_1 \cdot g_2 (\varphi)}{k.Ts.l_{su}} \right) \qquad \text{dB}$$

$$(C/N)_d = 10 \log_{10} \left( \frac{p_3 \cdot g_4 \cdot g_3(\varphi)}{k.Te.l_{sd}} \right) \qquad dB$$

where:

In the following, all ratios are numerical power ratios.

- $p_1$ : power density, averaged over the necessary bandwidth of the modulated carrier, fed into the earth station transmitting antenna (W/Hz)
- *g*<sub>1</sub>: maximum gain of the transmitting earth station antenna
- $l_{su}$ : free-space path loss of the up-path signal
- $g_2(\phi)$ : gain of the space station receiving antenna in the direction of the earth station
- *Ts*: space station receiving system noise temperature referred to the output of the receiving antenna
- *p*<sub>3</sub>: power density, averaged over the necessary bandwidth of the modulated carrier, fed into the space station transmitting antenna (W/Hz)
- $g_3(\phi)$ : space station transmitting antenna gain in the direction of the earth station
- $l_{sd}$ : free-space path loss of the down-path signal
- g4: maximum gain of the receiving earth station antenna
- *Te*: earth station receiving system noise temperature, referred to the output of the receiving antenna
- k: Boltzmann's constant.

The overall carrier-to-noise value  $(C/N)_t$  is then calculated as follows:

$$(C/N)_t = -10 \log_{10} \left[ 10^{-\frac{(C/N)_{u_{min}}}{10}} + 10^{-\frac{(C/N)_d}{10}} \right]$$
 dB

where:

 $(C/N)_{u_{min}}$ : lowest uplink C/N value among all test points

 $(C/N)_d$ : downlink C/N value at the test point under consideration.

NOTE – When only one of the uplink or the downlink is implemented in the bands subject to Appendix **30B**, only the contribution from the link that is implemented in the bands subject to Appendix **30B** shall be considered in calculating  $(C/N)_{t}$ .

SUP COM5/385/101 (B18/405/104)

# ANNEX 5 (WRC-03)

# Application of the PDA (predetermined arc) concept

SUP COM5/385/102 (B18/405/105)

# ANNEX 6 (WRC-03)

# Technical means which may be used to avoid incompatibilities between systems in the fixed-satellite service at their implementation stage

AP42

MOD COM4/211/19 (B3/224/32) (R2/266/21)

# APPENDIX 42 (Rev.WRC-07)

# Table of allocation of international call sign series

(See Article 19)

SUP the following entries from the current Table:

| Call sign series | Allocated to           |
|------------------|------------------------|
| T9A-T9Z          | Bosnia and Herzegovina |
| YTA-YUZ          | Serbia and Montenegro  |
| YZA-YZZ          | Serbia and Montenegro  |
| 4NA-4OZ          | Serbia and Montenegro  |
|                  |                        |

**ADD** the following entries to the current Table:

| Call sign series | Allocated to                         |          |
|------------------|--------------------------------------|----------|
| E5A-E5Z          | New Zealand – Cook Islands           | (WRC-07) |
| E7A-E7Z          | Bosnia and Herzegovina               | (WRC-07) |
| XXA-XXZ          | China (People's Republic of) – Macao | (WRC-07) |
| YTA-YUZ          | Serbia (Republic of)                 | (WRC-07) |
| 40A-40Z          | Montenegro (Republic of)             | (WRC-07) |
|                  |                                      |          |

# PAGE LAISSEE EN BLANC INTENTIONNELLEMENT

# PAGE INTENTIONALLY LEFT BLANK

# RESOLUTIONS AND RECOMMENDATIONS

# List of Resolutions and Recommendations approved for deletion by WRC-07

|                  | RESOLUTIONS                                                                                                                                                                  |
|------------------|------------------------------------------------------------------------------------------------------------------------------------------------------------------------------|
| 21 (Rev.WRC-03)  | Implementation of changes in frequency allocations between 5900 kHz and 19020 kHz                                                                                            |
| 56 (Rev.WRC-07)  | Modification of the procedures and requirements for advance publication                                                                                                      |
| 57 (WRC-2000)    | Modification of bringing into use and administrative due diligence requirements as a consequence of allocation changes above 71 GHz                                          |
| 79 (WRC-2000)    | Development of the technical basis for coordination of radio astronomy stations with transmitting high-density fixed systems in the fixed service, in the band 42.5-43.5 GHz |
| 87 (WRC-03)      | Date of entry into force of certain provisions of the Radio Regulations relating to the non-payment of cost-recovery fees                                                    |
| 88 (WRC-03)      | Rationalization of Articles 9 and 11 of the Radio Regulations                                                                                                                |
| 89 (WRC-03)      | Backlog in satellite filings                                                                                                                                                 |
| 96 (WRC-03)      | Provisional application of certain provisions of the Radio Regulations as revised<br>by WRC-03 and abrogation of certain Resolutions and Recommendations                     |
| 105 (Orb-88)     | Improvement of the quality of certain allotments in Part A of the fixed-satellite service Plan                                                                               |
| 132 (WRC-97)     | Use of the bands 18.8-19.3 GHz and 28.6-29.1 GHz by networks operating in the fixed-satellite service                                                                        |
| 139 (WRC-2000)   | Use of fixed-satellite service systems for the provision of direct-to-home television broadcasting                                                                           |
| 141 (WRC-03)     | Sharing between certain types of non-geostationary-satellite systems in the fixed-satellite service and stations in the fixed service in the 17.7-19.7 GHz band              |
| 146 (WRC-03)     | Transitional arrangements for the application of modified provisions of Appendix $\mathbf{30B}$                                                                              |
| 228 (Rev.WRC-03) | Studies on frequency-related matters for the future development of IMT-2000 and systems beyond IMT-2000 as defined by ITU-R                                                  |
| 230 (WRC-03)     | Consideration of mobile allocations for wideband aeronautical telemetry and associated telecommand                                                                           |
| 340 (WRC-97)     | Need for additional search and rescue information in databases                                                                                                               |

| <b>RESOLUTIONS</b> (end) |                                                                                                                                                                                                                                                                                                                     |
|--------------------------|---------------------------------------------------------------------------------------------------------------------------------------------------------------------------------------------------------------------------------------------------------------------------------------------------------------------|
| 353 (WRC-03)             | Maritime mobile service identities for equipment other than shipborne mobile equipment                                                                                                                                                                                                                              |
| 414 (WRC-03)             | Consideration of the frequency range between 108 MHz and 6 GHz for new aeronautical applications                                                                                                                                                                                                                    |
| 415 (WRC-03)             | Study of current satellite frequency allocations that will support the moderni-<br>zation of civil aviation telecommunications systems                                                                                                                                                                              |
| 527 (WARC-92)            | Terrestrial VHF digital sound broadcasting                                                                                                                                                                                                                                                                          |
| 544 (WRC-03)             | Identification of additional spectrum for the broadcasting service in the HF bands                                                                                                                                                                                                                                  |
| 545 (WRC-03)             | Technical and regulatory procedures relating to the broadcasting-satellite service networks operating in the 620-790 MHz band                                                                                                                                                                                       |
| 670 (WRC-03)             | Notification and protection of earth stations in the meteorological-satellite service in the band $1670\text{-}1675~\mathrm{MHz}$                                                                                                                                                                                   |
| 728 (Rev.WRC-2000)       | Studies relating to consideration of allocations in the broadcasting band 470-<br>862 MHz to non-geostationary mobile-satellite services                                                                                                                                                                            |
| 738 (WRC-03)             | Compatibility analyses between the Earth exploration-satellite service (passive) and active services                                                                                                                                                                                                                |
| 740 (WRC-03)             | Future compatibility analyses between the radio astronomy service and active space services in certain adjacent and nearby frequency bands                                                                                                                                                                          |
| 742 (WRC-03)             | Use of the frequency band 36-37 GHz                                                                                                                                                                                                                                                                                 |
| 745 (WRC-03)             | Protection of existing services in all Regions from non-geostationary-satellite networks in the fixed-satellite service using the frequency bands around 1.4 GHz on a secondary basis                                                                                                                               |
| 746 (WRC-03)             | Issues dealing with allocations to science services                                                                                                                                                                                                                                                                 |
| 747 (WRC-03)             | Possible upgrade of the radiolocation service to primary allocation status in the frequency bands 9000-9200 MHz and 9300-9500 MHz, and possible extension of the existing primary allocations to the Earth exploration-satellite service (active) and the space research service (active) in the band 9500-9800 MHz |
| 802 (WRC-03)             | Agenda for the 2007 World Radiocommunication Conference                                                                                                                                                                                                                                                             |
| 803 (WRC-03)             | Preliminary agenda for the 2010 World Radiocommunication Conference                                                                                                                                                                                                                                                 |
| 952 (WRC-03)             | Studies regarding devices using ultra-wideband technology                                                                                                                                                                                                                                                           |

| RECOMMENDATIONS  |                                                                                                                                                          |
|------------------|----------------------------------------------------------------------------------------------------------------------------------------------------------|
| 14 (Mob-87)      | Identification and location of special vessels, such as medical transports, by means of standard maritime radar transponders                             |
| 318 (Mob-87)     | Improved efficiency in the use of the Appendix 18 VHF frequency spectrum for maritime mobile communications                                              |
| 517 (Rev.WRC-07) | Relative RF protection ratio values for single-sideband emissions in the HF bands allocated to the broadcasting service                                  |
| 604 (Rev.Mob-87) | Future use and characteristics of emergency position-indicating radiobeacons (EPIRBs)                                                                    |
| 605 (Rev.Mob-87) | Technical characteristics and frequencies for shipborne transponders                                                                                     |
| 606 (Mob-87)     | The possibility of reducing the band 4200-4400 MHz used by radio altimeters in the aeronautical radionavigation service                                  |
| 705              | Criteria to be applied for frequency sharing between the broadcasting-satellite service and the terrestrial broadcasting service in the band 620-790 MHz |
| 722 (WRC-03)     | Review of technical, operational and frequency issues for terrestrial wireless interactive multimedia applications on a global basis                     |
| 723 (WRC-03)     | Spectrum usage and operational characteristics of electronic news gathering systems                                                                      |
| 800 (WRC-03)     | Principles for establishing agendas for world radiocommunication conferences                                                                             |

# RESOLUTIONS

# PAGE LAISSEE EN BLANC INTENTIONNELLEMENT

# PAGE INTENTIONALLY LEFT BLANK

### RESOLUTION 18 (Rev.WRC-07)

# Relating to the procedure for identifying and announcing the position of ships and aircraft of States not parties to an armed conflict<sup>1</sup>

The World Radiocommunication Conference (Geneva, 2007),

#### considering

*a)* that ships and aircraft encounter considerable risk in the vicinity of an area of armed conflict;

*b)* that for the safety of life and property it is desirable for ships and aircraft of States not parties to an armed conflict to be able to identify themselves and announce their position in such circumstances;

c) that radiocommunication offers such ships and aircraft a rapid means of selfidentification and providing location information prior to their entering areas of armed conflict and during their passage through the areas;

*d)* that it is considered desirable to provide a supplementary signal and procedure for use, in accordance with customary practice, in the area of armed conflict by ships and aircraft of States representing themselves as not parties to an armed conflict,

#### resolves

1 that the frequencies for urgency signal and messages specified in the Radio Regulations may be used by ships and aircraft of States not parties to an armed conflict for self-identification and establishing communications. The transmission will consist of the urgency or safety signals, as appropriate, described in Article **33** followed by the addition of the single group "NNN" in radiotelegraphy and by the addition of the single word "NEUTRAL" pronounced as in French "neutral" in radiotelephony. As soon as practicable, communications shall be transferred to an appropriate working frequency;

2 that the use of the signal as described in the preceding paragraph indicates that the message which follows concerns a ship or aircraft of a State not party to an armed conflict. The message shall convey at least the following data:

a) call sign or other recognized means of identification of such ship or aircraft;

b) position of such ship or aircraft;

<sup>&</sup>lt;sup>1</sup> Administrations are invited to study the text of this Resolution and provide any proposals to a future competent Conference.

- c) number and type of such ships or aircraft;
- *d*) intended route;
- e) estimated time en route and of departure and arrival, as appropriate;
- *f*) any other information, such as flight altitude, radio frequencies guarded, languages and secondary surveillance radar modes and codes;

3 that the provisions of Article **33** relating to urgency and safety transmissions, and medical transports shall apply as appropriate to the use of the urgency and safety signals, respectively, by such ship or aircraft;

4 that the identification and location of ships of a State not party to an armed conflict may be effected by means of appropriate standard maritime radar transponders. The identification and location of aircraft of a State not party to an armed conflict may be effected by the use of the secondary surveillance radar (SSR) system in accordance with procedures to be recommended by the International Civil Aviation Organization (ICAO);

5 that the use of the signals described above would not confer or imply recognition of any rights or duties of a State not party to an armed conflict or a party to the conflict, except as may be recognized by common agreement between the parties to the conflict and a non-party;

6 to encourage parties to a conflict to enter into such agreements,

### requests the Secretary-General

to communicate the contents of this Resolution to the International Maritime Organization, the International Civil Aviation Organization, the International Committee of the Red Cross, and the International Federation of Red Cross and Red Crescent Societies for such action as they may consider appropriate,

#### requests ITU-R

to recommend an appropriate signal in the digital selective calling system for use in the maritime mobile service and other appropriate information as necessary, in consultation with concerned organizations.

MOD COM6/251/1 (B5/267/1) (R3/292/99)

# RESOLUTION 26 (Rev.WRC-07)

# Footnotes to the Table of Frequency Allocations in Article 5 of the Radio Regulations

The World Radiocommunication Conference (Geneva, 2007),

#### considering

*a)* that footnotes are an integral part of the Table of Frequency Allocations in the Radio Regulations and, as such, form part of an international treaty text;

*b)* that footnotes to the Table of Frequency Allocations should be clear, concise and easy to understand;

*c)* that footnotes should relate directly to matters of frequency allocation;

*d)* that, in order to ensure that footnotes allow modification of the Table of Frequency Allocations without introducing unnecessary complications, principles relating to the use of footnotes are needed;

*e)* that, currently, footnotes are adopted by competent world radiocommunication conferences and any addition, modification or deletion of a footnote is considered and adopted by the competent conference;

f) that some problems concerning country footnotes may be resolved through the application of a special agreement envisaged by Article **6**;

g) that, in certain cases, administrations are confronted with major difficulties due to inconsistencies or omissions in footnotes;

h) that, in order to keep the footnotes to the Table of Frequency Allocations up to date, there should be clear and effective guidelines for additions, modifications and deletions of footnotes,

#### resolves

1 that, wherever possible, footnotes to the Table of Frequency Allocations should be confined to altering, limiting or otherwise changing the relevant allocations rather than dealing with the operation of stations, assignment of frequencies or other matters;

#### RES26

2 that the Table of Frequency Allocations should include only those footnotes which have international implications for the use of the radio-frequency spectrum;

3 that new footnotes to the Table of Frequency Allocations should only be adopted in order to:

- *a*) achieve flexibility in the Table of Frequency Allocations;
- b) protect the relevant allocations in the body of the Table and in other footnotes in accordance with Section II of Article 5;
- c) introduce either transitional or permanent restrictions on a new service to achieve compatibility; or
- *d)* meet the specific requirements of a country or area when it is impracticable to satisfy such needs otherwise within the Table of Frequency Allocations;

4 that footnotes serving a common purpose should be in a common format, and, where possible, be grouped into a single footnote with appropriate references to the relevant frequency bands,

#### further resolves

1 that any addition of a new footnote or modification of an existing footnote should be considered by a world radiocommunication conference only when:

- *a)* the agenda of that conference explicitly includes the frequency band to which the proposed additional or modified footnote relates; or
- b) the frequency bands to which the desired additions or modifications of the footnote belong are considered during the conference and the conference decides to make a change in those bands; or
- c) the addition or modification of footnotes is specifically included in the agenda of the conference as a result of the consideration of proposals submitted by one or more interested administration(s);

2 that recommended agendas for future world radiocommunication conferences should include a standing agenda item which would allow for the consideration of proposals by administrations for deletion of country footnotes, or country names in footnotes, if no longer required;

3 that in cases not covered by *further resolves* 1 and 2, proposals for new footnotes or modification of existing footnotes could exceptionally be considered by a world radiocommunication conference if they concern corrections of obvious omissions, inconsistencies, ambiguities or editorial errors and have been submitted to ITU as stipulated in No. 40 of the General Rules of Conferences, Assemblies and Meetings of the Union (Antalya, 2006),

## urges administrations

1 to review footnotes periodically and to propose the deletion of their country footnotes or of their country names from footnotes, as appropriate;

2 to take account of the *further resolves* above in making proposals to world radiocommunication conferences. MOD COM6/206/1 (B2/213/1) (R1/221/6)

# **RESOLUTION 27 (Rev.WRC-07)**

# Use of incorporation by reference in the Radio Regulations

The World Radiocommunication Conference (Geneva, 2007),

considering

*a)* that the principles of incorporation by reference were adopted by WRC-95, revised by WRC-97 and further refined by WRC-2000 (see Annexes 1 and 2 to this Resolution);

*b)* that there are provisions in the Radio Regulations containing references which fail to distinguish adequately whether the status of the referenced text is mandatory or non-mandatory,

#### noting

that references to Resolutions or Recommendations of a world radiocommunication conference (WRC) require no special procedures, and are acceptable for consideration, since such texts will have been agreed by a WRC,

#### resolves

1 that for the purposes of the Radio Regulations, the term "incorporation by reference" shall only apply to those references intended to be mandatory;

2 that when considering the introduction of new cases of incorporation by reference, such incorporation shall be kept to a minimum and made by applying the following criteria:

- only texts which are relevant to a specific WRC agenda item may be considered;

- the correct method of reference shall be determined on the basis of the principles set out in Annex 1 to this Resolution;
- the guidance contained in Annex 2 to this Resolution shall be applied in order to ensure that the correct method of reference for the intended purpose is employed;

3 that the procedure described in Annex 3 to this Resolution shall be applied for approving the incorporation by reference of ITU-R Recommendations or parts thereof;

4 that existing references to ITU-R Recommendations shall be reviewed to clarify whether the reference is mandatory or non-mandatory in accordance with Annex 2 to this Resolution;

#### RES27

5 that ITU-R Recommendations, or parts thereof, incorporated by reference at the conclusion of each WRC shall be collated and published in a volume of the Radio Regulations (see Annex 3 to this Resolution),

#### instructs the Director of the Radiocommunication Bureau

1 to bring this Resolution to the attention of the Radiocommunication Assembly and the ITU-R Study Groups;

2 to identify the provisions and footnotes of the Radio Regulations containing references to ITU-R Recommendations and make suggestions on any further action to the second session of the Conference Preparatory Meeting (CPM) for its consideration, as well as for inclusion in the Director's Report to the next WRC;

3 to identify the provisions and footnotes of the Radio Regulations containing references to WRC Resolutions that contain references to ITU-R Recommendations, and make suggestions on any further action to the second session of the Conference Preparatory Meeting (CPM) for its consideration, as well as for inclusion in the Director's Report to the next WRC,

#### invites administrations

to submit proposals to future conferences, taking into account the CPM Report, in order to clarify the status of references, where ambiguities remain regarding the mandatory or non-mandatory status of the references in question, with a view to amending those references:

- i) that appear to be of a mandatory nature, identifying such references as being incorporated by reference by using clear linking language in accordance with Annex 2;
- ii) that are of a non-mandatory character, so as to refer to "the most recent version" of the Recommendations.

# ANNEX 1 TO RESOLUTION 27 (Rev.WRC-07)

# **Principles of incorporation by reference**

1 For the purposes of the Radio Regulations, the term "incorporation by reference" shall apply only to those references intended to be mandatory.

2 Where the relevant texts are brief, the referenced material should be placed in the body of the Radio Regulations rather than using incorporation by reference.

2bis Where a mandatory reference to an ITU-R Recommendation, or parts thereof, is included in the *resolves* of a WRC Resolution, which is itself cited in a provision or footnote of the Radio Regulations using mandatory language (i.e. "shall"), that ITU-R Recommendation or parts thereof shall also be considered as incorporated by reference.

3 Texts which are of a non-mandatory nature or which refer to other texts of a non-mandatory nature shall not be considered for incorporation by reference.

4 If, on a case-by-case basis, it is decided to incorporate material by reference on a mandatory basis, then the following provisions shall apply:

4.1 the text incorporated by reference shall have the same treaty status as the Radio Regulations themselves;

4.2 the reference must be explicit, specifying the specific part of the text (if appropriate) and the version or issue number;

4.3 the text incorporated by reference must be submitted for adoption by a competent WRC in accordance with *resolves* 3;

4.4 all texts incorporated by reference shall be published following a WRC, in accordance with *resolves* 5.

5 If, between WRCs, a text incorporated by reference (e.g. an ITU-R Recommendation) is updated, the reference in the Radio Regulations shall continue to apply to the earlier version incorporated by reference until such time as a competent WRC agrees to incorporate the new version. The mechanism for considering such a step is given in Resolution **28** (**Rev.WRC-03**).

## ANNEX 2 TO RESOLUTION 27 (Rev.WRC-07)

## Application of incorporation by reference

When introducing new cases of incorporation by reference in the provisions of the Radio Regulations or reviewing existing cases of incorporation by reference, administrations and ITU-R should address the following factors in order to ensure that the correct method of reference is employed for the intended purpose, according to whether each reference is mandatory (i.e. incorporated by reference), or non-mandatory:

## Mandatory references

1 mandatory references shall use clear linking language, i.e. "shall";

2 mandatory references shall be explicitly and specifically identified, e.g. "Recommendation ITU-R M.541-8";

3 if the intended reference material is, as a whole, unsuitable as treaty-status text, the reference shall be limited to just those portions of the material in question which are of a suitable nature, e.g. "Annex A to Recommendation ITU-R Z.123-4".

#### Non-mandatory references

4 Non-mandatory references or ambiguous references that are determined to be of a non-mandatory character (i.e. not incorporated by reference) shall use appropriate language, such as "should" or "may". This appropriate language may refer to "the most recent version" of a Recommendation. Any appropriate language may be changed at any future WRC.

## ANNEX 3 TO RESOLUTION 27 (Rev.WRC-07)

## Procedures applicable by WRC for approving the incorporation by reference of ITU-R Recommendations or parts thereof

The referenced texts shall be made available to delegations in sufficient time for all administrations to consult them in the ITU languages. A single copy of the texts shall be made available to each administration as a conference document.

During the course of each WRC, a list of the texts incorporated by reference shall be developed and maintained by the committees. This list shall be published as a conference document in line with developments during the conference.

Following the end of each WRC, the Bureau and General Secretariat will update the volume of the Radio Regulations which serves as the repository of texts incorporated by reference in line with developments at the conference as recorded in the above-mentioned document.

MOD COM5/384/1 (B16/401/8)

## RESOLUTION 49 (Rev.WRC-07)

## Administrative due diligence applicable to some satellite radiocommunication services

The World Radiocommunication Conference (Geneva, 2007),

## considering

*a)* that Resolution 18 of the Plenipotentiary Conference (Kyoto, 1994) instructed the Director of the Radiocommunication Bureau to initiate a review of some important issues concerning international satellite network coordination and to make a preliminary report to WRC-95 and a final report to WRC-97;

*b)* that the Director of the Bureau provided a comprehensive report to WRC-97, including a number of recommendations for action as soon as possible and for identifying areas requiring further study;

*c)* that one of the recommendations in the Director's report to WRC-97 was that administrative due diligence should be adopted as a means of addressing the problem of reservation of orbit and spectrum capacity without actual use;

*d)* that experience may need to be gained in the application of the administrative due diligence procedures adopted by WRC-97, and that several years may be needed to see whether administrative due diligence measures produce satisfactory results;

*e)* that new regulatory approaches may need to be carefully considered in order to avoid adverse effects on networks already going through the different phases of the procedures;

f) that Article 44 of the Constitution sets out the basic principles for the use of the radiofrequency spectrum and the geostationary-satellite and other satellite orbits, taking into account the needs of developing countries,

## considering further

g) that WRC-97 decided to reduce the regulatory time-frame for bringing a satellite network into use;

*h*) that WRC-2000 has considered the results of the implementation of the administrative due diligence procedures and prepared a report to the 2002 Plenipotentiary Conference in response to Resolution 85 (Minneapolis, 1998),

#### resolves

that the administrative due diligence procedure contained in Annex 1 to this Resolution 1 shall be applied as from 22 November 1997 for a satellite network or satellite system of the fixedsatellite service, mobile-satellite service or broadcasting-satellite service for which the advance publication information under No. 9.2B, or for which the request for modifications of the Region 2 Plan under Article 4, § 4.2.1 b) of Appendices 30 and 30A that involve the addition of new frequencies or orbit positions, or for which the request for modifications of the Region 2 Plan under Article 4, § 4.2.1 a) of Appendices 30 and 30A that extend the service area to another country or countries in addition to the existing service area, or for which the request for additional uses in Regions 1 and 3 under § 4.1 of Article 4 of Appendices 30 and 30A, or for which the submission of information under supplementary provisions applicable to additional uses in the planned bands as defined in Article 2 of Appendix 30B (Section III of Article 6) has been received by the Bureau from 22 November 1997, or for which submission under Article 6 of Appendix 30B (Rev.WRC-07) is received on or after 17 November 2007, with the exception of submissions of new Member States seeking the acquisition of their respective national allotments<sup>1</sup> for inclusion in the Appendix **30B** Plan;

2 that for a satellite network or satellite system within the scope of § 1 or 3 of Annex 1 to this Resolution not yet recorded in the Master International Frequency Register (MIFR) by 22 November 1997, for which the advance publication information under No. **1042** of the Radio Regulations (edition of 1990, revised in 1994) or for the application of Section III of Article 6 of Appendix **30B** has been received by the Bureau before 22 November 1997, the responsible administration shall submit to the Bureau the complete due diligence information in accordance with Annex 2 to this Resolution not later than 21 November 2004, or before the expiry of the notified period for bringing the satellite network into use, plus any extension period which shall not exceed three years pursuant to the application of No. **1550** of the Radio Regulations (edition of 1990, revised in 1994) or the dates specified in the relevant provisions Article 6 of Appendix **30B**, whichever date comes earlier. If the date of bringing into use, including extension specified above, is before 1 July 1998, the responsible administration shall submit to the Bureau the complete due diligence information in accordance with Annex 2 to this Resolution not later than 1 July 1998;

2bis that for a satellite network or satellite system within the scope of § 2 of Annex 1 to this Resolution not recorded in the MIFR by 22 November 1997, for which the request for a modification to the Plans of Appendices **30** and **30A** has been received by the Bureau before 22 November 1997, the responsible administration shall submit to the Bureau the complete due diligence information in accordance with Annex 2 to this Resolution as early as possible before the end of the period established as a limit to bringing into use in accordance with the relevant provisions of Article 4 of Appendix **30** and the relevant provisions of Article 4 of Appendix **30** and the relevant provisions of Article 4 of Appendix **30** and the relevant provisions of Article 4 of Appendix **30** and the relevant provisions of Article 4 of Appendix **30** and the relevant provisions of Article 4 of Appendix **30** and the relevant provisions of Article 4 of Appendix **30** and the relevant provisions of Article 4 of Appendix **30** and the relevant provisions of Article 4 of Appendix **30** and the relevant provisions of Article 4 of Appendix **30** and the relevant provisions of Article 4 of Appendix **30** and the relevant provisions of Article 4 of Appendix **30** and the relevant provisions of Article 4 of Appendix **30** and the relevant provisions of Article 4 of Appendix **30** and the relevant provisions of Article 4 of Appendix **30** and the relevant provisions of Article 4 of Appendix **30** and the relevant provisions of Article 4 of Appendix **30** and the relevant provisions of Article 4 of Appendix **30** and the relevant provisions of Article 4 of Appendix **30** and the relevant provisions of Article 4 of Appendix **30** and the relevant provisions of Article 4 of Appendix **30** and the relevant provisions of Article 4 of Appendix **30** and the relevant provisions of Article 4 of Appendix **40** and **40** and **40** and **40** and **40** and **40** and **40** and **40** and **40** and **40** and **40** and **40** and **40** and **40** and **40** and **40** and **40** and **40** and **40** and

<sup>&</sup>lt;sup>1</sup> See § 2.3 of Appendix **30B (Rev.WRC-07)**.

3 that for a satellite network or satellite system within the scope of § 1, 2 or 3 of Annex 1 to this Resolution recorded in the MIFR by 22 November 1997, the responsible administration shall submit to the Bureau the complete due diligence information in accordance with Annex 2 to this Resolution not later than 21 November 2000, or before the notified date of bringing the satellite network into use (including any extension period), whichever date comes later;

4 that six months before the expiry date specified in *resolves* 2 or 2*bis* above, if the responsible administration has not submitted the due diligence information, the Bureau shall send a reminder to that administration;

5 that if the due diligence information is found to be incomplete, the Bureau shall immediately request the administration to submit the missing information. In any case, the complete due diligence information shall be received by the Bureau before the expiry date specified in *resolves* 2 or 2*bis* above, as appropriate, and shall be published by the Bureau in the International Frequency Information Circular (BR IFIC);

6 that if the complete due diligence information is not received by the Bureau before the expiry date specified in *resolves* 2 or *2bis* above, the request for coordination or request for a modification to the Plans of Appendices **30** and **30A** or for application of Section III of Article 6 of Appendix **30B** as covered by *resolves* 1 above submitted to the Bureau shall be cancelled. Any modifications of the Plans (Appendices **30** and **30A**) shall lapse and any recording in the MIFR as well as recordings in the Appendix **30B** List shall be deleted by the Bureau after it has informed the concerned administration. The Bureau shall publish this information in the BR IFIC,

## further resolves

that the procedures in this Resolution are in addition to the provisions under Article 9 or 11 of the Radio Regulations or Appendices 30, 30A or 30B, as applicable, and, in particular, do not affect the requirement to coordinate under those provisions (Appendices 30, 30A) in respect of extending the service area to another country or countries in addition to the existing service area,

## instructs the Director of the Radiocommunication Bureau

to report to future competent world radiocommunication conferences on the results of the implementation of the administrative due diligence procedure.

## ANNEX 1 TO RESOLUTION 49 (Rev.WRC-07)

1 Any satellite network or satellite system of the fixed-satellite service, mobile-satellite service or broadcasting-satellite service with frequency assignments that are subject to coordination under Nos. 9.7, 9.11, 9.12, 9.12A and 9.13 and Resolution 33 (Rev.WRC-03) shall be subject to these procedures.

2 Any request for modifications of the Region 2 Plan under the relevant provisions of Article 4 of Appendices 30 and 30A that involve the addition of new frequencies or orbit positions or for modifications of the Region 2 Plan under the relevant provisions of Article 4 of Appendices 30 and 30A that extend the service area to another country or countries in addition to the existing service area or request for additional uses in Regions 1 and 3 under the relevant provisions of Article 4 of Appendices 30 and 30A shall be subject to these procedures.

3 Any submission of information under Article 6 of Appendix **30B** (**Rev.WRC-07**), with the exception of submissions of new Member States seeking the acquisition of their respective national allotments<sup>2</sup> for inclusion in the Appendix **30B** Plan, shall be subject to these procedures.

4 An administration requesting coordination for a satellite network under § 1 above shall send to the Bureau as early as possible before the end of the period established as a limit to bringing into use in No. **9.1**, the due diligence information relating to the identity of the satellite network and the spacecraft manufacturer specified in Annex 2 to this Resolution.

5 An administration requesting a modification of the Region 2 Plan or additional uses in Regions 1 and 3 under Appendices **30** and **30A** under § 2 above shall send to the Bureau as early as possible before the end of the period established as a limit to bringing into use in accordance with the relevant provisions of Article 4 of Appendix **30** and the relevant provisions of Article 4 of Appendix **30A**, the due diligence information relating to the identity of the satellite network and the spacecraft manufacturer specified in Annex 2 to this Resolution.

6 An administration applying Article 6 of Appendix **30B (Rev.WRC-07)** under § 3 above shall send to the Bureau as early as possible before the end of the period established as a limit to bringing into use in § 6.1 of that Article, the due diligence information relating to the identity of the satellite network and the spacecraft manufacturer specified in Annex 2 to this Resolution.

7 The information to be submitted in accordance with § 4, 5 or 6 above shall be signed by an authorized official of the notifying administration or of an administration that is acting on behalf of a group of named administrations.

8 On receipt of the due diligence information under § 4, 5 or 6 above, the Bureau shall promptly examine that information for completeness. If the information is found to be complete, the Bureau shall publish the complete information in a special section of the BR IFIC within 30 days.

9 If the information is found to be incomplete, the Bureau shall immediately request the administration to submit the missing information. In all cases, the complete due diligence information shall be received by the Bureau within the appropriate time period specified in § 4, 5 or 6 above, as the case may be, relating to the date of bringing the satellite network into use.

<sup>&</sup>lt;sup>2</sup> See § 2.3 of Appendix **30B (Rev.WRC-07)**.

10 Six months before expiry of the period specified in § 4, 5 or 6 above and if the administration responsible for the satellite network has not submitted the due diligence information under § 4, 5 or 6 above, the Bureau shall send a reminder to the responsible administration.

11 If the complete due diligence information is not received by the Bureau within the time limits specified in this Resolution, the networks covered by § 1, 2 or 3 above shall no longer be taken into account and shall not be recorded in the MIFR. The provisional recording in the MIFR shall be deleted by the Bureau after it has informed the concerned administration. The Bureau shall publish this information in the BR IFIC.

With respect to the request for modification of the Region 2 Plan or for additional uses in Regions 1 and 3 under Appendices **30** and **30A** under § 2 above, the modification shall lapse if the due diligence information is not submitted in accordance with this Resolution.

With respect to the request for application of Article 6 of Appendix **30B** (**Rev.WRC-07**) under § 3 above, the network shall also be deleted from the Appendix **30B** List. When an allotment under Appendix **30B** is converted into an assignment, the assignment shall be reinstated in the Plan in accordance with § 6.33 c) of Article 6 of Appendix **30B** (**Rev.WRC-07**).

12 An administration notifying a satellite network under § 1, 2 or 3 above for recording in the MIFR shall send to the Bureau, as early as possible before the date of bringing into use, the due diligence information relating to the identity of the satellite network and the launch services provider specified in Annex 2 to this Resolution.

13 When an administration has completely fulfilled the due diligence procedure but has not completed coordination, this does not preclude the application of No. **11.41** by that administration.

## ANNEX 2 TO RESOLUTION 49 (Rev.WRC-07)

## A Identity of the satellite network

- *a)* Identity of the satellite network
- b) Name of the administration
- c) Country symbol
- d) Reference to the advance publication information or to the request for modification of the Region 2 Plan or for additional uses in Regions 1 and 3 under Appendices 30 and 30A; or reference to the information processed under Article 6 of Appendix 30B (Rev.WRC-07)

- e) Reference to the request for coordination (not applicable for Appendices 30, 30A and 30B)
- *f*) Frequency band(s)
- g) Name of the operator
- *h*) Name of the satellite
- *i*) Orbital characteristics.

## **B** Spacecraft manufacturer\*

- a) Name of the spacecraft manufacturer
- b) Date of execution of the contract
- c) Contractual "delivery window"
- d) Number of satellites procured.

## C Launch services provider

- a) Name of the launch vehicle provider
- b) Date of execution of the contract
- c) Launch or in-orbit delivery window
- *d*) Name of the launch vehicle
- e) Name and location of the launch facility.

<sup>\*</sup> NOTE – In cases where a contract for satellite procurement covers more than one satellite, the relevant information shall be submitted for each satellite.

MOD COM5/307/31 (B11/329/38) (R6/410/69)

## RESOLUTION 55 (Rev.WRC-07)

## Electronic submission of notice forms for satellite networks, earth stations and radio astronomy stations

The World Radiocommunication Conference (Geneva, 2007),

considering

that submission of notices for all satellite networks, earth stations and radio astronomy stations in electronic format would further facilitate the tasks of the Radiocommunication Bureau and of administrations, and would accelerate the processing of these notices,

recognizing

that, should the processing delays related to the coordination and notification procedures extend beyond the periods specified in Articles 9 and 11 as well as in Appendices 30, 30A and 30B, administrations may be faced with a shortened time window in which to effect coordination,

resolves

1 that, as from 3 June 2000, all notices (AP4/II and AP4/III), radio astronomy notices (AP4/IV) and API (AP4/V and AP4/VI) and due diligence information (Resolution **49** (**Rev.WRC-07**)) for satellite networks and earth stations submitted to the Radiocommunication Bureau pursuant to Articles **9** and **11** shall be submitted in electronic format which is compatible with the BR electronic notice form capture software (SpaceCap);

2 that, as from 17 November 2007, all notices for satellite networks, earth stations and radio astronomy stations submitted to the Radiocommunication Bureau pursuant to Articles 9 and 11, as well as Appendices 30 and 30A and Resolution 49 (Rev.WRC-07), shall be submitted in electronic format which is compatible with the BR electronic notice form capture software (SpaceCap and SpaceCom);

3 that, as from 1 June 2008, all notices for satellite networks and earth stations submitted to the Radiocommunication Bureau pursuant to Appendix **30B** shall be submitted in electronic format which is compatible with the BR electronic notice form capture software (SpaceCap);

4 that, since 3 June 2000, all graphical data associated with the submissions addressed in *resolves* 1, 2 and 3 should be submitted in graphics data format which is compatible with the Bureau's data capture software (graphical interference management system (GIMS)); submission of graphics in paper form, however, continues to be accepted,

## instructs the Radiocommunication Bureau

1 to make available coordination requests and notifications referred to in *resolves* 1, "as received", on its BR International Frequency Information Circular CD-ROM, within 30 days of receipt, and also on its website;

2 to provide administrations with the latest versions of the capture and validation software and any necessary technical means, training and manuals, along with any assistance requested by administrations to enable them to comply with *resolves* 1 to 4 above;

3 to integrate the validation software with the capture software to the extent practicable,

### urges administrations

to submit, as soon as practicable, the graphical data relating to their notices in a format compatible with the Bureau's graphic data capture software.

MOD COM6/269/1 (B7/283/7) (R5/336/2)

## RESOLUTION 63 (Rev.WRC-07)

## Protection of radiocommunication services against interference caused by radiation from industrial, scientific and medical (ISM) equipment

The World Radiocommunication Conference (Geneva, 2007),

considering

*a)* that ISM applications are defined under RR 1.15 as "operation of equipment or appliances designed to generate and use locally radio frequency energy for industrial, scientific, medical, domestic or similar purposes, excluding applications in the field of *telecommunications*";

*b)* that ISM equipment may be situated in locations where outward radiation cannot always be avoided;

*c)* that there is an increasing amount of ISM equipment working on various frequencies throughout the spectrum;

*d)* that in some cases a considerable part of the energy may be radiated by ISM equipment outside its working frequency;

*e)* that Recommendation ITU-R SM.1056 recommends to administrations the use of International Special Committee on Radio Interference (CISPR) Publication 11 as a guide for ISM equipment to protect radiocommunication services, but that CISPR 11 does not yet fully specify radiation limits for all frequency bands;

f) that some radio services, especially those using low field strengths, may suffer interference caused by radiation from ISM equipment, a risk which is unacceptable particularly in the case of radionavigation or other safety services;

- g) that, in order to limit the risks of interference to specified parts of the spectrum:
- the preceding Radio Conferences of Atlantic City, 1947, and Geneva, 1959, designated some frequency bands within which the radiocommunication services must accept harmful interference produced by ISM equipment;
- WARC-79 accepted an increase in the number of bands to be designated for ISM equipment, but only on the condition that limits of radiation from such equipment be specified within the bands newly designated for worldwide use and outside all the bands designated for ISM equipment,

#### resolves

that, to ensure that radiocommunication services are adequately protected, studies are required on the limits to be imposed on the radiation from ISM equipment within the frequency bands designated in the Radio Regulations for this use and outside of those bands,

### invites ITU-R

to continue, in collaboration with CISPR, its studies relating to radiation from ISM equipment within the frequency bands designated in the Radio Regulations for this use and outside of those bands in order to ensure adequate protection of radiocommunication services, with priority being given to the completion of studies which would permit CISPR to define limits in Publication CISPR 11 on radiation from ISM equipment inside all the bands designated in the Radio Regulations for the use of such equipment,

## instructs the Director of the Radiocommunication Bureau

- 1 to bring this Resolution to the attention of CISPR;
- 2 to provide the results of these studies to WRC-11 for its consideration.

MOD COM6/208/1 (B2/213/2) (R1/221/7)

## RESOLUTION 72 (Rev.WRC-07)

## World and regional preparations for world radiocommunication conferences

The World Radiocommunication Conference (Geneva, 2007),

### considering

*a)* that many regional telecommunication organizations continue to coordinate their preparations for WRCs;

*b)* that many common proposals have been submitted to this Conference from administrations participating in the preparations of regional telecommunication organizations;

*c)* that this consolidation of views at regional level, together with the opportunity for interregional discussions prior to the Conference, has eased the task of reaching a common understanding and saved time during past WRCs;

*d*) that the burden of preparation for future conferences is likely to increase;

*e)* that there is consequently great benefit to the Member States of coordination of preparations at world level and at regional level;

*f*) that the success of future conferences will depend on greater efficiency of regional coordination and interaction at interregional level prior to future conferences, including possible face-to-face meetings between regional groups;

g) that there is a need for overall coordination of the interregional consultations,

### recognizing

a) resolves 2 of Resolution 80 (Rev. Marrakesh, 2002) of the Plenipotentiary Conference:

"to support the regional harmonization of common proposals, as stated in Resolution 72 (WRC-97), for submission to world radiocommunication conferences";

b) resolves 3 of Resolution 80 (Rev. Marrakesh, 2002) of the Plenipotentiary Conference:

"to encourage both formal and informal collaboration in the interval between conferences with a view to resolving differences on items already on the agenda of a conference or new items",

#### noting

that the plenipotentiary conferences have resolved that the Union should continue to develop stronger relations with regional telecommunication organizations,

#### resolves

to invite the regional groups to continue their preparations for WRCs, including the possible convening of joint meetings of regional groups formally and informally,

## further resolves to instruct the Director of the Radiocommunication Bureau

1 to continue consulting the regional telecommunication organizations on the means by which assistance can be given to their preparations for future world radiocommunication conferences in the following areas:

- organization of regional preparatory meetings;
- organization of information sessions, preferably before and after the second session of the Conference Preparatory Meeting (CPM);
- identification of major issues to be resolved by the future world radiocommunication conference;
- facilitation of regional and interregional formal and informal meetings, with the objective of reaching a possible convergence of interregional views on major issues;

2 pursuant to Resolution ITU-R 2-5 of the Radiocommunication Assembly on the CPM, to assist in ensuring that overview presentations of the chapters of the CPM Report will be made by the CPM management at an early stage in the CPM session, as part of the regularly scheduled meetings, in order to help all participants understand the contents of the CPM Report;

3 to submit a report on the results of such consultations to the next WRC,

### invites the Director of the Telecommunication Development Bureau

to collaborate with the Director of the Radiocommunication Bureau in implementing this Resolution.

MOD COM6/301/1 (B10/326/17) (R6/410/70)

## RESOLUTION 80 (Rev.WRC-07)

## Due diligence in applying the principles embodied in the Constitution

The World Radiocommunication Conference (Geneva, 2007),

## considering

*a)* that Articles 12 and 44 of the Constitution lay down the basic principles for the use of the radio-frequency spectrum and the geostationary-satellite and other satellite orbits;

b) that those principles have been included in the Radio Regulations;

*c)* that Article I of the Agreement between the United Nations and the International Telecommunication Union provides that "the United Nations recognizes the International Telecommunication Union (hereinafter called "the Union") as the specialized agency responsible for taking such action as may be appropriate under its basic instrument for the accomplishment of the purposes set forth therein";

*d)* that, in accordance with Nos. **11.30**, **11.31** and **11.31.2**, notices shall be examined with respect to the provisions of the Radio Regulations, including the provision relating to the basic principles, appropriate rules of procedure being developed for the purpose;

*e)* that WRC-97 instructed the Radio Regulations Board (RRB) to develop, within the framework of Nos. **11.30**, **11.31** and **11.31.2**, rules of procedure to be followed in order to be in compliance with the principles in No. **0.3** of the Preamble to the Radio Regulations;

*f*) that the Board, in accordance with Resolution **80** (WRC-97), submitted a report to WRC-2000 suggesting possible solutions and stating that, after examining the Radio Regulations, it had concluded that there are no provisions currently in the Radio Regulations that link the formal notification or coordination procedures with the principles stated in No. **0.3** of the Preamble to the Radio Regulations;

*g)* that the Legal Subcommittee of the Committee on the Peaceful Uses of Outer Space of the United Nations General Assembly has drawn up recommendations in this respect,

### noting

*a)* that, in accordance with the provisions of No. 127 of the Convention, the Conference may give instructions to the Sectors of the Union;

*b)* that, according to No. 160C of the Convention, the Radiocommunication Advisory Group (RAG) shall review any matter as directed by a conference;

- c) the RRB report to WRC-2000 (see Annex 1);
- *d*) the RRB report to WRC-03 (see Annex 2);

*e)* that some of the issues identified in the report referred to in *noting c)* have been resolved before WRC-07,

## resolves

1 to instruct the Radiocommunication Sector, in accordance with No. 1 of Article 12 of the Constitution, to carry out studies on procedures for measurement and analysis of the application of the basic principles contained in Article 44 of the Constitution;

2 to instruct the RRB to consider and review possible draft recommendations and draft provisions linking the formal notification, coordination and registration procedures with the principles contained in Article 44 of the Constitution and No. **0.3** of the Preamble to the Radio Regulations, and to report to each future World Radiocommunication Conference with regard to this Resolution;

3 to instruct the Director of the Radiocommunication Bureau to submit to each future World Radiocommunication Conference a detailed progress report on the action taken on this Resolution,

## invites

1 the other organs of the Radiocommunication Sector, in particular the RAG, to make relevant contributions to the Director of the Radiocommunication Bureau for inclusion in his report to each future World Radiocommunication Conference;

2 administrations to contribute to the studies referred to in *resolves* 1 and to the work of the RRB as detailed in *resolves* 2.

## ANNEX 1 TO RESOLUTION 80 (Rev.WRC-07)

## **RRB Report to WRC-2000**

In the RRB Report to WRC-2000<sup>1</sup>, several members of the Board noted some difficulties likely to be experienced by administrations, particularly administrations of developing countries, as follows:

- the "first-come first-served" concept restricts and sometimes prevents access to and use of certain frequency bands and orbit positions;
- a relative disadvantage for developing countries in coordination negotiations due to various reasons such as a lack of resources and expertise;

<sup>&</sup>lt;sup>1</sup> This Report can be found in Document 29 to WRC-2000.

- perceived differences in consistency of application of the Radio Regulations;
- the submitting of "paper" satellites that restricts access options;
- the growing use of the bands of the Plans of Appendices 30 and 30A by regional, multichannel systems, which may modify the main purpose of these Plans to provide equitable access to all countries;
- the considerable processing delays in the Radiocommunication Bureau are due to the very complex procedures required and the large number of filings submitted; these delays contribute to a coordination backlog of 18 months which could extend to three years and creates uncertain regulatory situations, additional delay in the coordination process that cannot be overcome by administrations, and the possible loss of the assignment because the allotted time is exceeded;
- satellite systems may already be in orbit before completion of coordination;
- statutory time-frames, such as those in No. 11.48, may often be insufficient for developing countries to be able to complete the regulatory requirements as well as the design, construction and launch of satellite systems;
- no provisions for international monitoring to confirm the bringing into use of satellite networks (assignments and orbits).

## ANNEX 2 TO RESOLUTION 80 (Rev.WRC-07)

## **RRB Report to WRC-03**

In the RRB Report to WRC-03<sup>2</sup>, concepts to satisfy *resolves* 2 of Resolution **80 (WRC-2000)** were provided, as follows:

- special measures for countries submitting their first satellite filing:
  - on an exceptional basis, special consideration could be given to countries submitting their first filing for a satellite system, taking into account the special needs of developing countries;
  - such consideration should take into account the following:
    - impact on other administrations;
    - satellite service of the system (i.e. FSS, MSS, BSS);
    - frequency band covered by the filing;
    - system is intended to meet the direct needs of the country(s) concerned;

<sup>&</sup>lt;sup>2</sup> This Report can be found in Addendum 5 to Document 4 to WRC-03.

- extension of the regulatory time-limit for bringing into use:
  - conditions could be specified under which extensions might be granted on an exceptional basis to developing countries when they are not able to complete the regulatory date requirements, so that sufficient time for design, construction and launch of satellite systems is made available;
  - the conditions created under the previous paragraph should be included in the Radio Regulations as provisions that would allow the Radiocommunication Bureau to grant the extension.

MOD PLEN/422/1

## RESOLUTION 86 (Rev.WRC-07)

## Implementation of Resolution 86 (Rev. Marrakesh, 2002) of the Plenipotentiary Conference

The World Radiocommunication Conference (Geneva, 2007),

## considering

*a)* that the Plenipotentiary Conference (Marrakesh, 2002) discussed the application of Resolution 86 (Minneapolis, 1998) and decided to request WRC-03 to determine the scope and criteria to be used by future world radiocommunication conferences (WRCs) in the application of Resolution 86 (Rev. Marrakesh, 2002);

*b)* that the Plenipotentiary Conference (Antalya, 2006) invited WRC-07 to consider Resolution 86 (Marrakesh, 2002) and to report the results to the 2010 Plenipotentiary Conference,

## recognizing

that the Radio Regulations Board makes suggestions to transform the content of the Rules of Procedure into a regulatory text in accordance with Nos. 13.0.1 and 13.0.2 of Article 13 of the Radio Regulations,

noting

that administrations may also wish to make proposals to transform the content of the Rules of Procedure into a regulatory text for possible inclusion in the Radio Regulations,

## resolves to invite future world radiocommunication conferences

1 to consider any proposals which deal with deficiencies and improvements in the advance publication, coordination, notification and recording procedures of the Radio Regulations for frequency assignments pertaining to space services which have either been identified by the Board and included in the Rules of Procedure or which have been identified by administrations or by the Radiocommunication Bureau, as appropriate;

2 to ensure that these procedures, and the related appendices of the Radio Regulations reflect the latest technologies, as far as possible,

## invites administrations

to consider, in preparing for PP-10, appropriate action with regard to Resolution 86 (Rev. Marrakesh, 2002).

## **RESOLUTION 95 (Rev.WRC-07)**

## General review of the Resolutions and Recommendations of world administrative radio conferences and world radiocommunication conferences

The World Radiocommunication Conference (Geneva, 2007),

## considering

*a)* that it is important to keep the Resolutions and Recommendations of past world administrative radio conferences and world radiocommunication conferences under constant review, in order to keep them up to date;

*b)* that the reports of the Director of the Radiocommunication Bureau submitted to previous conferences provided a useful basis for a general review of the Resolutions and Recommendations of past conferences;

*c)* that some principles and guidelines are necessary for future conferences to treat the Resolutions and Recommendations of previous conferences which are not related to the agenda of the Conference,

resolves to invite future competent world radiocommunication conferences

1 to review the Resolutions and Recommendations of previous conferences that are related to the agenda of the Conference with a view to their possible revision, replacement or abrogation and to take appropriate action;

2 to review the Resolutions and Recommendations of previous conferences that are not related to any agenda item of the Conference with a view to:

- abrogating those Resolutions and Recommendations that have served their purpose or have become no longer necessary;
- reviewing the need for those Resolutions and Recommendations, or parts thereof, requesting ITU-R studies on which no progress has been made during the last two periods between conferences;
- updating and modifying Resolutions and Recommendations, or parts thereof that have become out of date, and to correct obvious omissions, inconsistencies, ambiguities or editorial errors and effect any necessary alignment;

3 at the beginning of the conference, to determine which committee within the conference has the primary responsibility to review each of the Resolutions and Recommendations referred to in *resolves* 1 and 2 above,

## instructs the Director of the Radiocommunication Bureau

1 to conduct a general review of the Resolutions and Recommendations of previous conferences and, after consultation with the Radiocommunication Advisory Group and the Chairmen and Vice-Chairmen of the Radiocommunication Study Groups, submit a report to the second session of the Conference Preparatory Meeting (CPM) in respect of *resolves* 1 and *resolves* 2, including an indication of any associated agenda items;

2 to include in the above report, with the cooperation of the chairmen of the Radiocommunication Study Groups, the progress reports of ITU-R studies on the issues which have been requested by the Resolutions and Recommendations of previous conferences, but which are not placed on the agendas of the forthcoming two conferences,

### invites administrations

to submit contributions on the implementation of this Resolution to CPM,

## invites the Conference Preparatory Meeting

to include, in its Report, the results of the general review of the Resolutions and Recommendations of previous conferences, based on the contributions by administrations to CPM, in order to facilitate the follow-up by future WRCs.

## RESOLUTION 97 (WRC-07)

## Provisional application of certain provisions of the Radio Regulations as revised by WRC-07 and abrogation of certain Resolutions and Recommendations

The World Radiocommunication Conference (Geneva, 2007),

#### considering

*a)* that this conference has adopted a partial revision to the Radio Regulations (RR) in accordance with its terms of reference which will enter into force on 1 January 2009;

*b*) that some of the provisions, as amended by this conference, need to apply provisionally as of an earlier date;

*c)* that as a general rule, new and revised Resolutions and Recommendations enter into force at the time of signing of the Final Acts of a conference;

*d)* that as a general rule, Resolutions and Recommendations which a WRC has decided to suppress are abrogated at the time of the signing of the Final Acts of the conference,

#### resolves

1 that, as of 17 November 2007, the following provisions of the RR, as revised or established by this conference, shall provisionally apply: No. 5.327A and the associated allocation in the Table of Article 5 to the aeronautical mobile (R) service in the band 960-1 164 MHz, Nos. 5.328B and 5.329A and the associated allocations in the Table of Article 5 to the radionavigation-satellite service, No. 5.338A and the associated allocations in the Table of Article 5 to the fixed and to the fixed-satellite services, No. 5.379B and the associated allocations in the Table of Article 5 to the mobile-satellite service, No. 5.403 and the associated allocations in the Table of Article 5 to the mobile-satellite, except aeronautical mobile-satellite service, No. 5.414 and the associated allocations in the Table of Article 5 to the mobile-satellite service, No. 5.414A and the associated allocations in the Table of Article 5. No. 5.415 and the associated allocations in the Table of Article 5 to the fixed-satellite service. No. 5.416 and the associated allocations in the Table of Article 5 to the broadcasting-satellite service, No. 5.418 and the associated allocations in the Table of Article 5 to the broadcasting-satellite and the broadcasting services, No. 5.419 and the associated allocations in the Table of Article 5 to the mobile-satellite service, No. 5.420 and the associated allocations in the Table of Article 5 to the mobile-satellite service except aeronautical mobile-satellite service, No. 5.482A and the associated allocations in the Table of Article 5 to the Earth exploration-satellite (passive), fixed and mobile services, No. 5.517 and the associated allocations in the Table of Article 5 to the broadcasting-satellite and to the fixed-satellite services,

No. 5.538 and the associated allocations in the Table of Article 5 to the fixed-satellite service, No. 5.550A and the associated allocations in the Table of Article 5 to the Earth exploration-satellite (passive), fixed and mobile services, Nos. 9.2B.1, 9.14, 9.38.1, 9.41, Nos. A.11.6, 11.15, 11.43A, 11.46, 11.47, Nos. 21.16.3A, 21.16.6B, 21.16.6C, Table 21-2, Table 21-4, No. 22.2, Annex 2 to Appendix 4, Tables 5-1 and 5-2 of Appendix 5, Table 10 of Appendix 7, Appendix 30, Appendix 30B and Appendix 42;

2 that, as of 17 November 2007, the following provisions, which are suppressed by this Conference, shall be abrogated: No. **5.420A** and No. **5.518**;

3 that, as of 1 February 2009, No. **5.199**, which is suppressed by this conference, shall be abrogated;

further resolves

1 to abrogate the following Resolutions as of 17 November 2007:

Resolution 21 (Rev.WRC-03), Resolution 56 (Rev.WRC-03), Resolution 57 (WRC-2000), Resolution 79 (WRC-2000), Resolution 87 (WRC-03), Resolution 88 (WRC-03), Resolution 89 (WRC-03), Resolution 96 (WRC-03), Resolution 105 (Orb-88), Resolution 132 (WRC-97), Resolution 139 (WRC-2000), Resolution 141 (WRC-03), Resolution 146 (WRC-03), Resolution 228 (Rev.WRC-03), Resolution 230 (WRC-03), Resolution 340 (WRC-97), Resolution 353 (WRC-03),

Resolution 414 (WRC-03), Resolution 415 (WRC-03), Resolution 527 (WARC-92), Resolution 544 (WRC-03), Resolution 545 (WRC-03), Resolution 670 (WRC-03), Resolution 728 (Rev.WRC-2000), Resolution 738 (WRC-03), Resolution 740 (WRC-03), Resolution 742 (WRC-03), Resolution 745 (WRC-03), Resolution 746 (WRC-03), Resolution 747 (WRC-03), Resolution 802 (WRC-03), Resolution 803 (WRC-03), Resolution 952 (WRC-03)

2

3

to abrogate the following Recommendations as of 17 November 2007:

Recommendation 14 (Mob-87), Recommendation 318 (Mob-87), Recommendation 517 (Rev.WRC-03), Recommendation 604 (Rev.Mob-87), Recommendation 605 (Rev.Mob-87), Recommendation 606 (Mob-87), Recommendation 705, Recommendation 722 (WRC-03), Recommendation 723 (WRC-03), Recommendation 800 (WRC-03);

to abrogate Resolution 51 (Rev.WRC-2000) as of 1 January 2010.

348

## RESOLUTION 122 (Rev.WRC-07)

## Use of the bands 47.2-47.5 GHz and 47.9-48.2 GHz by high altitude platform stations in the fixed service and by other services

The World Radiocommunication Conference (Geneva, 2007),

### considering

*a)* that the band 47.2-50.2 GHz is allocated to the fixed, mobile and fixed-satellite services on a co-primary basis;

*b)* that WRC-97 made provision for operation of high altitude platform stations (HAPS), also known as stratospheric repeaters, within the fixed service in the bands 47.2-47.5 GHz and 47.9-48.2 GHz;

*c)* that establishing a stable technical and regulatory environment will promote the use of all co-primary services in the band 47.2-47.5 GHz and 47.9-48.2 GHz;

*d)* that systems using HAPS are in an advanced stage of development and some countries have notified such systems to ITU in the bands 47.2-47.5 GHz and 47.9-48.2 GHz;

*e)* that Recommendation ITU-R F.1500 contains the characteristics of systems in the fixed service using HAPS in the bands 47.2-47.5 GHz and 47.9-48.2 GHz;

*f*) that while the decision to deploy HAPS can be taken on a national basis, such deployment may affect neighbouring administrations and operators of co-primary services;

*g*) that ITU-R has completed studies dealing with sharing between systems using HAPS in the fixed service and other types of systems in the fixed service in the bands 47.2-47.5 GHz and 47.9-48.2 GHz;

*h*) that ITU-R has completed studies on compatibility between HAPS systems in the 47.2-47.5 GHz and 47.9-48.2 GHz bands and the radio astronomy service in the 48.94-49.04 GHz band;

*i)* that No. **5.552** urges administrations to take all practicable steps to reserve fixedsatellite service (FSS) use of the band 47.2-49.2 GHz for feeder links for the broadcasting-satellite service (BSS) operating in the band 40.5-42.5 GHz, and that ITU-R studies indicate that HAPS in the fixed service may share with such feeder links;

*j*) that the technical characteristics of expected BSS feeder links and FSS gateway-type stations are similar;

*k)* that ITU-R has completed studies dealing with sharing between systems using HAPS in the fixed service and the fixed-satellite service,

## recognizing

*a)* that, in the long term, the bands 47.2-47.5 GHz and 47.9-48.2 GHz are expected to be required for HAPS operations for both gateway and ubiquitous terminal applications, for which several administrations have already notified systems to the Radiocommunication Bureau;

*b)* that identification of common sub-bands for ubiquitous ground terminal applications in the use of the fixed service could facilitate HAPS deployment and sharing with other primary services in the 47.2-47.5 GHz and 47.9-48.2 GHz bands;

*c)* that Recommendation ITU-R SF.1481-1 and Recommendation ITU-R SF.1843 provide information on the feasibility of HAPS systems in the fixed service sharing with the FSS;

*d)* that ITU-R studies on HAPS operation in the bands 47.2-47.5 GHz and 47.9-48.2 GHz allocated to the fixed service have concluded that, in order to share with FSS (Earth-to-space), the maximum uplink transmit e.i.r.p. density of HAPS ground terminals in the bands should, in clear-sky conditions, be 6.4 dB(W/MHz) for Urban Area Coverage (UAC), 22.57 dB(W/MHz) for Suburban Area Coverage (SAC) and 28 dB(W/MHz) for Rural Area Coverage (RAC), and that these values can be increased by up to 5 dB during periods of rain;

*e)* that ITU-R studies have established specific power flux-density values to be met at international borders to facilitate bilateral agreement on sharing conditions for HAPS with other types of fixed service systems in a neighbouring country;

f) that FSS satellite networks and systems with earth station antenna diameters of 2.5 metres or larger operating as a gateway-type station are capable of sharing with ubiquitous HAPS terminals,

### resolves

1 that to facilitate sharing with the FSS (Earth-to-space), the maximum transmit e.i.r.p. density of a ubiquitous HAPS ground terminal shall not exceed the following levels under clear-sky conditions:

| 6.4   | dB(W/MHz) | for UAC | $(30^\circ < \theta \le 90^\circ)$ |
|-------|-----------|---------|------------------------------------|
| 22.57 | dB(W/MHz) | for SAC | $(15^\circ < \theta \le 30^\circ)$ |
| 28    | dB(W/MHz) | for RAC | $(5^\circ < \theta \le 15^\circ)$  |

where  $\theta$  is the ground terminal elevation angle in degrees;

2 that the maximum transmit e.i.r.p. density levels specified in *resolves* 1 may be increased, using fading compensation techniques, by up to 5 dB during periods of rain;

3 that the ground terminal antenna patterns of HAPS operating in the bands 47.2-47.5 GHz and 47.9-48.2 GHz shall meet the following antenna beam patterns:

| $G(\varphi) = G_{max} - 2.5 \times 10^{-3} \left(\frac{D}{\lambda}\varphi\right)^2$ | for | 0°             | <      | φ | <      | φ <sub>m</sub> |
|-------------------------------------------------------------------------------------|-----|----------------|--------|---|--------|----------------|
| $G(\varphi) = 39 - 5 \log (D/\lambda) - 25 \log \varphi$                            | for | φ <sub>m</sub> | ≤      | φ | <      | 48°            |
| $G(\varphi) = -3 - 5 \log (D/\lambda)$                                              | for | 48°            | $\leq$ | φ | $\leq$ | 180°           |

where:

 $G_{max}: \text{ maximum antenna gain (dBi)}$   $G(\phi): \text{ gain (dBi) relative to an isotropic antenna}$   $\phi: \text{ off-axis angle (degrees)}$   $D: \text{ antenna diameter} \\ \lambda: \text{ wavelength}$  expressed in the same units  $\phi_m = \frac{20 \lambda}{D} \sqrt{G_{max} - G_1} \text{ degrees}$   $G_1: \text{ gain of the first side lobe} = 2 + 15 \log (D/\lambda) \text{ (dBi)};$ 

4 that for the purpose of protecting fixed wireless systems in neighbouring administrations from co-channel interference, a HAPS system operating in the frequency bands 47.2-47.5 GHz and 47.9-48.2 GHz shall not exceed the following power flux-density values at the Earth's surface at an administration's border, unless explicit agreement of the affected administration is provided at the time of the notification of HAPS:

| -141                   | $dB(W/(m^2 \cdot MHz))$ | for | $0^\circ \leq \delta < 3^\circ$       |
|------------------------|-------------------------|-----|---------------------------------------|
| $-141 + 2(\delta - 3)$ | $dB(W/(m^2\cdot MHz))$  | for | $3^\circ \leq \delta \leq 13^\circ$   |
| -121                   | $dB(W/(m^2 \cdot MHz))$ | for | $13^{\circ} < \delta \leq 90^{\circ}$ |

where  $\delta$  is the angle of the arrival above the horizontal plane in degrees;

5 that, to protect radio astronomy stations operating in the band 48.94-49.04 GHz from unwanted emissions of HAPS operating in the 47.2-47.5 GHz and 47.9-48.2 GHz bands, the separation distance between the radio astronomy station and the nadir of a HAPS platform shall exceed 50 km;

6 that administrations planning to implement a HAPS system in the 47.2-47.5 GHz and 47.9-48.2 GHz bands shall notify the frequency assignments by submitting all mandatory elements of Appendix **4** to the Bureau for the examination of compliance with respect to *resolves* 1, 2, 3, 4 and 5 above with a view to their registration in the Master International Frequency Register;

7 that administrations shall notify the new data elements for the notices referred to in *instructs the Director of the Radiocommunication Bureau* 1 in order to enable the Bureau to perform the examinations,

### invites administrations

that intend to deploy HAPS systems in the fixed service in the bands 47.2-47.5 GHz and 47.9-48.2 GHz to consider specifying the use of the bands 47.2-47.35 GHz and 47.9-48.05 GHz for ubiquitous HAPS terminals,

### instructs the Director of the Radiocommunication Bureau

1 to maintain and process notices concerning HAPS that were received by the Bureau prior to 20 October 2007 and provisionally recorded in the Master International Frequency Register, only until 1 January 2012, unless the notifying administration informs the Bureau before that date that a particular assignment has been brought into use and provides the complete set of data elements of Appendix **4**;

2 to examine all assignments to HAPS in the fixed service notified prior to 20 October 2007 and apply the provisions of *resolves* 1, 2, 3, 4 and 5 and the respective calculation methodologies included in Recommendation ITU-R F.1820 and Recommendation ITU-R SF.1843.

## RESOLUTION 143 (Rev.WRC-07)

## Guidelines for the implementation of high-density applications in the fixed-satellite service in frequency bands identified for these applications

The World Radiocommunication Conference (Geneva, 2007),

### considering

*a)* that demand has been increasing steadily for global broadband communication services throughout the world, such as those provided by high-density applications in the fixed-satellite service (HDFSS);

*b)* that HDFSS systems are characterized by flexible, rapid and ubiquitous deployment of large numbers of cost-optimized earth stations employing small antennas and having common technical characteristics;

c) that HDFSS is an advanced broadband communication application concept that will provide access to a wide range of broadband telecommunication applications supported by fixed telecommunication networks (including the Internet), and thus will complement other telecommunication systems;

*d)* that, as with other FSS systems, HDFSS offers great potential to establish telecommunication infrastructure rapidly;

*e)* that HDFSS applications can be provided by satellites of any orbital type;

*f*) that interference mitigation techniques have been and continue to be studied in ITU-R to facilitate sharing between HDFSS earth stations and terrestrial services;

g) that to date, studies have not concluded on the practicability of implementation of interference mitigation techniques for all HDFSS earth stations,

### noting

*a*) that No. **5.516B** identifies bands for HDFSS;

*b)* that, in some of these bands, the FSS allocations are co-primary with fixed and mobile service allocations as well as other services;

*c)* that this identification does not preclude the use of these bands by other services or by other FSS applications, and does not establish priority in these Radio Regulations among users of the bands;

*d)* that, in the band 18.6-18.8 GHz, the FSS allocation is co-primary with the Earth exploration-satellite service (EESS) (passive) with the restrictions of Nos. **5.522A** and **5.522B**;

*e)* that radio astronomy observations are carried out in the 48.94-49.04 GHz band, and that such observations require protection at notified radio astronomy stations;

*f*) that co-frequency sharing between transmitting HDFSS earth stations and terrestrial services is difficult in the same geographical area;

*g)* that co-frequency sharing between receiving HDFSS earth stations and terrestrial stations in the same geographical area may be facilitated through the implementation of interference mitigation techniques, if practicable;

h) that many FSS systems with other types of earth stations and characteristics have already been brought into use or are planned to be brought into use in some of the frequency bands identified for HDFSS in No. **5.516B**;

*i)* that HDFSS stations in these bands are expected to be deployed in large numbers over urban, suburban and rural areas of large geographical extent;

*j*) that the 50.2-50.4 GHz band, adjacent to the band 48.2-50.2 GHz (Earth-to-space) identified for HDFSS in Region 2, is allocated to the EESS (passive),

## recognizing

*a)* that in cases where FSS earth stations use bands that are shared on a co-primary basis with terrestrial services, the Radio Regulations stipulate that earth stations of the FSS shall be individually notified to the Bureau when their coordination contours extend into the territory of another administration;

*b)* that, as a consequence of their general characteristics, it is expected that the coordination of HDFSS earth stations with fixed service stations on an individual site-by-site basis between administrations will be a difficult and long process;

*c)* that, to minimize the burden for administrations, simplified coordination procedures and provisions can be agreed by administrations for large numbers of similar HDFSS earth stations associated with a given satellite system;

*d)* that harmonized worldwide bands for HDFSS would facilitate the implementation of HDFSS, thereby helping to maximize global access and economies of scale,

## recognizing further

that HDFSS applications implemented on FSS networks and systems are subject to all provisions of the Radio Regulations applicable to the FSS, such as coordination and notification pursuant to Articles 9 and 11, including any requirements to coordinate with terrestrial services of other countries, and the provisions of Articles 21 and 22,

## 354

## resolves

that administrations which implement HDFSS should consider the following guidelines:

- a) making some or all of the frequency bands identified in No. **5.516B** available for HDFSS applications;
- b) in making frequency bands available under resolves a), take into account:
  - that HDFSS deployment will be simplified in bands that are not shared with terrestrial services;
  - in bands shared with terrestrial services, the impact that the further deployment of terrestrial stations would have on the existing and future development of HDFSS, and the further deployment of HDFSS earth stations would have on the existing and future development of terrestrial services;
- c) take into account the relevant technical characteristics applicable to HDFSS, as identified by ITU-R Recommendations (e.g. Recommendations ITU-R S.524-9, ITU-R S.1594 and ITU-R S.1783);
- *d)* take into account other existing and planned FSS systems, having different characteristics, in frequency bands where HDFSS is implemented in accordance with *resolves a*) above and the conditions specified in No. **5.516B**,

## invites administrations

1 to give due consideration to the benefits of harmonized utilization of the spectrum for HDFSS on a global basis, taking into account the use and planned use of these bands by all other services to which these bands are allocated, as well as other types of FSS applications;

2 to consider implementing simplified procedures and provisions that facilitate the deployment of HDFSS systems in some or all of the bands identified in No. **5.516B**;

3 when considering the deployment of HDFSS systems in the upper portion of the band 48.2-50.2 GHz, to take into account as appropriate the potential impact such deployment may have on the satellite passive services in the adjacent band 50.2-50.4 GHz, and to participate in ITU-R studies on the compatibility between these services, taking into account No. **5.340**;

4 to consider, given *invites administrations* 3 above, and where practicable, starting the deployment of HDFSS earth stations in the lower part of the band 48.2-50.2 GHz.

MOD COM6/251/2 (B5/267/2) (R3/292/100)

## RESOLUTION 144 (Rev.WRC-07)

## Special requirements of geographically small or narrow countries operating earth stations in the fixed-satellite service in the band 13.75-14 GHz

The World Radiocommunication Conference (Geneva, 2007),

considering

*a)* that WARC-92 made an additional allocation to the fixed-satellite service (FSS) (Earth-to-space) in the band 13.75-14 GHz;

b) that this band is shared with the radiolocation and radionavigation services;

*c)* that, following a decision by WRC-2000 and the completion of ITU-R studies, WRC-03 reviewed and revised the sharing conditions for the services in this band and adopted new regulations which govern sharing between the FSS, radiolocation and radionavigation services (see No. **5.502**);

*d)* that these revised sharing conditions additionally permit the operation of geostationary FSS earth stations in the band 13.75-14 GHz with antennas having diameters between 1.2 m and 4.5 m,

### recognizing

a) that these sharing conditions of No. **5.502** will mean that countries which are geographically small or narrow will have significant difficulties deploying geostationary FSS earth stations in this band with antennas having diameters between 1.2 m and 4.5 m;

*b)* that in order to further facilitate sharing between the FSS and the maritime radiolocation systems operating in the radiolocation service, there may be a need to develop technical and operational methods;

c) that these technical and operational methods may be used to allow a greater deployment of FSS earth stations in the band 13.75-14 GHz in conformity with No. **5.502** while protecting the radiolocation service,

## resolves

1 to continue inviting ITU-R, to pursue its studies as a matter of urgency, with a view to developing ITU-R Recommendations, which will establish technical or operational methods which will further facilitate sharing and may allow greater flexibility in the deployment of FSS earth stations in the band 13.75-14 GHz, having regard to No. **5.502**, and which may also be used as a basis for the establishment of bilateral agreements between concerned administrations;

2 that the administrations of geographically small or narrow countries may exceed the limitations on FSS earth station power flux-density at the low-water mark in No. **5.502** if such operation is in conformance with bilateral agreements with administrations deploying maritime radiolocation systems in the band 13.75-14 GHz, this being in order to provide due consideration to administrations of geographically small or narrow countries,

## encourages

administrations deploying maritime and land mobile radiolocation systems in the band 13.75-14 GHz to rapidly reach bilateral agreements relating to the operation of FSS earth stations in this band with administrations of those geographically small or narrow countries deploying these FSS earth stations, this being in order to provide due consideration to administrations of geographically small or narrow countries,

## invites

1 administrations deploying maritime radiolocation systems in the band 13.75 to 14 GHz to participate actively in the ITU-R studies referred to in *resolves* 1;

2 administrations of geographically small or narrow countries to also contribute to the above studies.

MOD COM5/284/5 (B8/293/14) (R5/336/5)

## RESOLUTION 145 (Rev.WRC-07)

## Use of the bands 27.9-28.2 GHz and 31-31.3 GHz by high altitude platform stations in the fixed service

The World Radiocommunication Conference (Geneva, 2007),

## considering

*a)* that WRC-97 made provision for the operation of high altitude platform stations (HAPS), also known as stratospheric repeaters, within a  $2 \times 300$  MHz portion of the fixed-service allocation in the bands 47.2-47.5 GHz and 47.9-48.2 GHz;

*b)* that WRC-97 adopted No. **4.15A** specifying that transmissions to or from HAPS shall be limited to the bands specifically identified in Article **5**;

*c)* that at WRC-2000, several countries in Region 3 and one country in Region 1 expressed a need for a lower frequency band for HAPS due to the excessive rain attenuation that occurs at 47 GHz in these countries;

*d)* that some countries in Region 2 have also expressed an interest in using a frequency range lower than those referred to in *considering a*);

*e)* that, in order to accommodate the need expressed by the countries referred to in *considering c)*, WRC-2000 adopted Nos. **5.537A** and **5.543A**, which were modified at WRC-03 and then again at WRC-07 to permit the use of HAPS in the fixed service in the band 27.9-28.2 GHz and in the band 31-31.3 GHz in certain Region 1 and 3 countries on a non-harmful interference, non-protection basis;

*f*) that the bands 27.9-28.2 GHz and 31-31.3 GHz are already heavily used or planned to be used by a number of different services and a number of other types of applications in the fixed service;

*g)* that while the decision to deploy HAPS can be taken on a national basis, such deployment may affect neighbouring administrations, particularly in small countries;

*h)* that the 31.3-31.8 GHz band is allocated to the radio astronomy, Earth explorationsatellite (passive) and space research (passive) services, and that WRC-03 amended No. **5.543A** to specify signal levels that would protect satellite passive services and radio astronomy stations;

*i)* that ITU-R has conducted studies dealing with sharing between systems using HAPS in the fixed service and other types of systems in the fixed service in the bands 27.9-28.2 GHz and 31-31.3 GHz leading to Recommendation ITU-R F.1609;

*j)* that results of some ITU-R studies indicate that, in the bands 27.9-28.2 GHz and 31-31.3 GHz, sharing between fixed-service systems using HAPS and other conventional fixed-service systems in the same area will require appropriate interference mitigation techniques to be developed and implemented;

k) that ITU-R has conducted studies dealing with compatibility between systems using HAPS and the passive services in the 31.3-31.8 GHz band leading to Recommendations ITU-R F.1570 and ITU-R F.1612;

*l*) that ITU-R has produced Recommendation ITU-R SF.1601 containing methodologies for evaluating interference from fixed-service systems using HAPS into GSO FSS systems in the band 27.9-28.2 GHz;

m) that HAPS technical issues could continue to be studied in order to determine appropriate measures for protecting the fixed service and other co-primary services in the band 27.9-28.2 GHz,

### resolves

1 that, notwithstanding No. **4.15A**, in Region 2 the use of HAPS within the fixed-service allocations within the 27.9-28.2 GHz and 31-31.3 GHz bands shall not cause harmful interference to, nor claim protection from, other stations of services operating in accordance with the Table of Frequency Allocations of Article **5**, and, further, that the development of these other services shall proceed without constraints by HAPS operating pursuant to this Resolution;

2 that any use by HAPS of the fixed-service allocation at 27.9-28.2 GHz pursuant to *resolves* 1 above shall be limited to operation in the HAPS-to-ground direction, and that any use by HAPS of the fixed-service allocation at 31-31.3 GHz shall be limited to operation in the ground-to-HAPS direction;

3 that systems using HAPS in the band 31-31.3 GHz, in accordance with *resolves* 1 above, shall not cause harmful interference to the radio astronomy service having a primary allocation in the band 31.3-31.8 GHz, taking into account the protection criterion given in the relevant ITU-R Recommendation in the RA series. In order to ensure the protection of satellite passive services, the level of unwanted power density into the HAPS ground station antenna in the band 31.3-31.8 GHz shall be limited to -106 dB(W/MHz) under clear-sky conditions and may be increased up to -100 dB(W/MHz) under rainy conditions to mitigate fading due to rain, provided that the effective impact on the passive satellite does not exceed the impact under clear-sky conditions;

4 that the administrations listed in Nos. **5.537A** and **5.543A** which intend to implement systems using HAPS in the fixed service in the bands 27.9-28.2 GHz and 31-31.3 GHz shall seek explicit agreement of concerned administrations with regard to their stations of primary services to ensure that the conditions in Nos **5.537A** and **5.543A** are met, and those administrations in Region 2 which intend to implement systems using HAPS in the fixed service in these bands shall seek explicit agreement of concerned administrations with regard to their stations of services operating in accordance with the Table of Frequency Allocations of Article **5** to ensure that the conditions in *resolves* 1 and *resolves* 3 are met;

5 that administrations planning to implement a HAPS system pursuant to *resolves* 1 above shall notify the frequency assignment(s) by submitting all mandatory elements of Appendix 4 to the Radiocommunication Bureau for the examination of compliance with *resolves* 3 and 4 above,

## invites ITU-R

1 to continue to carry out studies on the appropriate interference mitigation techniques for the situations referred to in *considering j*);

2 to develop protection criteria for the mobile service having primary allocations in the frequency bands 27.9-28.2 GHz and 31-31.3 GHz from HAPS in the fixed service.

ADD COM5/344/5 (B14/365/49) (R7/411/225)

## **RESOLUTION 147 (WRC-07)**

# Power flux-density limits for certain systems in the fixed-satellite service using highly-inclined orbits having an apogee altitude greater than 18000 km and an orbital inclination between 35° and 145° in the band 17.7-19.7 GHz

The World Radiocommunication Conference (Geneva, 2007),

#### considering

*a)* that the band 17.7-19.7 GHz is heavily used in many countries for fixed service (FS) applications including mobile communication network infrastructure;

*b)* that in the band 17.7-19.7 GHz, there are planned or existing non-geostationary (non-GSO) fixed-satellite service (FSS) systems using satellites with highly-inclined orbits having an apogee altitude greater than 18000 km and an orbital inclination between 35° and 145°;

*c)* that in this frequency band, ITU-R has conducted studies of the impact on FS stations of the pfd produced or to be produced by non-GSO FSS systems of the types described in *considering b*);

*d)* that one of the types of systems referred to in *considering b)* under the ITU filing name USCSID-P, was notified and brought into use under the applicable power flux-density (pfd) levels for the 17.7-19.7 GHz band in Table **21-4**:

| -115                     | $dB(W/(m^2 \cdot MHz))$ | for | $0^\circ \leq \delta < -5^\circ$  |
|--------------------------|-------------------------|-----|-----------------------------------|
| $-115 \pm 0.5(\delta-5)$ | $dB(W/(m^2 \cdot MHz))$ | for | $5^\circ \le \delta \le 25^\circ$ |
| -105                     | $dB(W/(m^2 \cdot MHz))$ | for | $25^\circ < \delta \le 90^\circ$  |

where  $\delta$  is the angle of arrival above the horizontal plane in degrees,

#### recognizing

1 that studies carried out in ITU-R of the systems described in *considering b*), demonstrated that the system described in *considering d*) did not cause harmful interference to the fixed service in the 17.7-19.7 GHz band;

2 that one FSS system of the type described in *considering d*) has been operating since 1995 at the  $-115/-105 \text{ dB}(\text{W}/(\text{m}^2 \cdot \text{MHz}))$  levels and there has been no complaint of harmful interference to any station in the fixed service of any administration,

#### resolves

that in the band 17.7-19.7 GHz, FSS space stations currently operating in a system of the type described in *considering d*) and for which advance publication information was received by the Radiocommunication Bureau before 5 July 2003, as well as space stations with the same parameters in a future notice for a replacement system, shall continue to be subject to the power flux-density limits:

| -115                       | $dB(W/(m^2 \cdot MHz))$ | for | $0^{\circ} \leq \delta < 5^{\circ}$ |
|----------------------------|-------------------------|-----|-------------------------------------|
| $-115\pm0.5(\delta\!-\!5)$ | $dB(W/(m^2 \cdot MHz))$ | for | $5^\circ \le \delta \le 25^\circ$   |
| -105                       | $dB(W/(m^2 \cdot MHz))$ | for | $25^\circ < \delta \le 90^\circ$    |

where  $\delta$  is the angle of arrival above the horizontal plane in degrees.

ADD COM5/384/9 (B16/401/9)

# RESOLUTION 148 (WRC-07)

# Satellite systems formerly listed in Part B of the Plan of Appendix 30B (WARC Orb-88)

The World Radiocommunication Conference (Geneva, 2007),

## considering

*a)* that WARC Orb-88 adopted a Plan for the fixed-satellite service in the frequency bands 4 500-4 800 MHz, 6725-7025 MHz, 10.70-10.95 GHz, 11.20-11.45 GHz and 12.75-13.25 GHz contained in Appendix **30B (WARC Orb-88)**;

*b)* that, when the Plan was adopted, some satellite systems in the same frequency bands were under coordination or had been recorded in the Master International Frequency Register (MIFR), or had information relating to advance publication that was received by the Radiocommunication Bureau before 8 August 1985, and which in all cases were listed in Part B of the Plan at WARC Orb-88;

*c)* that in the original provisions of Appendix **30B (WARC Orb-88)**, the satellite systems mentioned in *considering b)* above were referred to as "existing systems";

*d)* that satellite systems identified in *considering b)* have either been included in the List of Appendix **30B** or cancelled, and thus Part B of the Plan is empty;

e) that, therefore, this Conference suppressed Part B of the Plan in Appendix **30B**,

#### recognizing

a) that § 9.2 of Appendix **30B** (WARC Orb-88) indicates that "The existing systems listed in Part B of the Plan may continue in operation for a maximum period of 20 years from the date of entry into force of this Appendix", and consequently the period of operation of satellite systems in Part B of the Plan expires after 16 March 2010;

*b)* that some administrations expressed their wish to continue operation of these systems after the deadline mentioned in *recognizing a*);

*c)* that satellite systems referred to in *considering b)* are compatible with satellite networks in Appendix **30B**,

# resolves

1 that the notified period of validity of assignments to "existing system(s)" as referred to in *considering c*) for which the notified period of validity expires before 16 May 2011 shall be extended until that date;

2 that administrations intending to further operate assignments to "existing system(s)" as referred to in *considering c*) beyond 16 March 2010 shall so inform the Radiocommunication Bureau before 16 March 2008, indicating which assignments are concerned;

3 that, after the notifying administration has acted in accordance with *resolves* 2, assignments to "existing system(s)" as referred to in *considering c*) may continue to be operated in accordance with the notified period of validity, including the extension provided in *resolves* 1, if appropriate;

4 that an administration wishing to further extend the notified period of validity, extended under *resolves* 1, if applicable, of assignments to "existing system(s)" as referred to in *considering c*), shall inform the Bureau accordingly more than three years before the expiry of the notified period of validity, extended under *resolves* 1, if applicable, and if the characteristics of that assignment remain unchanged, the Bureau shall amend, as requested, the notified period of validity and publish that information in a special section of the Bureau's International Frequency Information Circular (BR IFIC),

# instructs the Radiocommunication Bureau

1 to cancel from the Master Register and the List assignments to "existing system(s)" as referred to in *considering c*) upon expiry of their notified period of validity, or if the notifying administration failed to comply with *resolves* 2 above;

2 to calculate aggregate C/I of the "existing systems" as referred to in *considering c*) without taking into account the interference between these systems;

3 to take the appropriate actions in accordance with *resolves* 1 and 4.

ADD COM5/385/103 (B18/405/108)

# RESOLUTION 149 (WRC-07)

# Implementation of the decisions of WRC-07 relating to Appendix 30B to the Radio Regulations

The World Radiocommunication Conference (Geneva, 2007),

#### considering

*a)* that WARC Orb-88 adopted a Plan for the fixed-satellite service in the frequency bands 4 500-4 800 MHz, 6725-7025 MHz, 10.70-10.95 GHz, 11.20-11.45 GHz and 12.75-13.25 GHz as contained in Appendix **30B (WARC Orb-88)**;

b) that this Conference revised the Appendix **30B** Plan and the associated regulatory procedures;

c) that this Conference has adopted new technical parameters, sharing criteria and associated calculation methods which are included or referred to in the Annexes to Appendix **30B** (**Rev.WRC-07**);

*d)* that in revising the regulatory procedures, this Conference decided that the principle of guaranteed access to spectrum resources for all Members of the Union must be maintained and, as a consequence, the highest priority should be given to submissions from countries not having a national allotment in the Plan or an assignment in the List stemming from the conversion of an allotment;

*e)* that under the regulatory provisions adopted by WARC Orb-88 and revised by subsequent conferences, submissions from Member States not having a national allotment in the Plan or an assignment in the List stemming from the conversion of an allotment are processed in order of receipt together with other submissions;

*f*) that, as a result of the decisions of this Conference, a large number of Rules of Procedure developed with respect to the application of the procedures of Appendix **30B** need to be reviewed;

*g)* that, at the conclusion of this Conference, there is a large number of submissions under Appendix **30B** waiting to be processed,

# recognizing

*a)* that the Radiocommunication Bureau needs clear instructions from this Conference on how to implement Appendix **30B** (**Rev.WRC-07**) and how to process submissions that have been received, but have not yet been processed;

*b)* that, since the establishment of the WARC Orb-88 Plan, the geographical situation of some ITU Member States has changed;

c) that some countries that have joined, or may join, the Union as a Member State do not have a national allotment or an assignment in the List stemming from the conversion of an allotment;

*d)* that the Radiocommunication Bureau needs some time to modify its software to implement the new criteria adopted by this Conference,

# resolves

1 that the revised Appendix **30B** as adopted by this Conference shall enter into force as of 17 November 2007;

2 that following WRC-07, the Bureau shall update and publish the reference situation of the Appendix **30B** Plan and List as of 17 November 2007, based on the decisions of this Conference;

3 that a single-entry C/I of 25 dB and an aggregate C/I of 21 dB shall be applied when processing requests from new Member States received before 17 November 2007 under Article 7 of Appendix **30B**;

4 that as of 17 November 2007 the Bureau shall use the revised Appendix **30B** as adopted by this Conference in its examination of submissions received after the Conference as well as submissions received before 17 November 2007, but not yet processed at that time<sup>1</sup>;

5 that an administration of a country which has joined the Union as a Member State and does not have a national allotment in the Plan or an assignment in the List stemming from the conversion of an allotment shall have the right to request the Bureau to exclude its territory from the service area of an allotment or an assignment, whereupon the Bureau shall exclude the territory accordingly without adversely affecting the rest of the service area and subsequently recalculate the new reference situation for the Appendix **30B** Plan and List;

6 that administrations, in compliance with Article 44 of the ITU Constitution, review their submissions under Appendix **30B** received before 17 November 2007 but not yet processed, with a view to reducing their number of submissions, and to indicate to the Bureau the networks which are no longer required to be considered and processed under Article 6 of Appendix **30B**;

<sup>&</sup>lt;sup>1</sup> With the exception of those cases identified in the revised Appendix **30B** as adopted by this Conference.

7 that, for submissions received under Appendix **30B** before 17 November 2007 but not yet processed, administrations may reduce the e.i.r.p. density to meet the limits of Annex 3 and supply new values before the Bureau's examination under § 6.3 of Article 6 of Appendix **30B** (**Rev.WRC-07**);

8 to urge administrations<sup>2</sup> to make utmost efforts to accommodate submissions received from new Member States of ITU,

## instructs the Radio Regulations Board

1 to review the current Rules of Procedure and make necessary revisions;

2 to prepare necessary Rules of Procedure in response to possible inconsistencies or difficulties encountered by the Radiocommunication Bureau in applying Appendix **30B** (Rev.WRC-07);

3 in compliance with Nos. **13.01** and **13.02**, report to the next World Radiocommunication Conference any possible modifications to the Radio Regulations to alleviate inconsistencies or difficulties encountered in applying the procedures of Appendix **30B** (**Rev.WRC-07**),

## instructs the Director of the Radiocommunication Bureau

1 to prepare a report for the next meeting of the ITU Council on the revised procedures of Appendix **30B (Rev.WRC-07)** for their consideration of required consequential changes to Council Decision 482;

2 to communicate to administrations the details of the interpolation method implemented for examination under Annex 4 of Appendix **30B (Rev.WRC-07)**;

3 to take all possible measures in order to make available, not later than 17 November 2008, the software for the application of revised Annexes 3 and 4 to Appendix **30B** (**Rev.WRC-07**),

#### invites administrations

whose geographical situation has changed to evaluate the technical parameters of their allotments in conjunction with the principles of Appendix **30B (Rev.WRC-07)**.

 $<sup>^2</sup>$  Those administrations which are the basis of unfavourable findings with respect to submissions from new Member States.

MOD COM4/332/74 (B13/347/171) (R7/411/213)

# RESOLUTION 212 (Rev.WRC-07)

# Implementation of International Mobile Telecommunications in the bands 1885-2025 MHz and 2110-2200 MHz

The World Radiocommunication Conference (Geneva, 2007),

## considering

a) that International Mobile Telecommunications (IMT) includes IMT-2000 and IMT Advanced;

*b)* that ITU-R, for WRC-97, recommended approximately 230 MHz for use by the terrestrial and satellite components of IMT-2000;

c) that ITU-R studies forecast that additional spectrum may be required to support the future services of IMT-Advanced and to accommodate future user requirements and network deployments;

*d*) that ITU-R has recognized that space techniques are an integral part of IMT;

*e)* that, in No. **5.388**, WARC-92 identified bands to accommodate certain mobile services, now called IMT,

#### noting

*a)* that the terrestrial component of IMT has already been deployed or is being considered for deployment in the bands 1885-2025 MHz and 2110-2200 MHz;

*b)* that the availability of the satellite component of IMT in the bands 1980-2010 MHz and 2170-2200 MHz simultaneously with the terrestrial component of IMT in the bands identified in No. **5.388** would improve the overall implementation and the attractiveness of IMT,

## resolves

that administrations which implement IMT:

a) should make the necessary frequencies available for system development;

*b*) should use those frequencies when IMT is implemented;

c) should use the relevant international technical characteristics, as identified by ITU-R and ITU-T Recommendations,

## invites administrations

to give due consideration to the accommodation of other services currently operating in these bands when implementing IMT,

# invites ITU-R

to continue its studies with a view to developing suitable and acceptable technical characteristics for IMT that will facilitate worldwide use and roaming, and ensure that IMT can also meet the telecommunication needs of the developing countries and rural areas. MOD COM6/338/1 (B12/346/15) (R6/410/72)

# RESOLUTION 221 (Rev.WRC-07)

# Use of high altitude platform stations providing IMT in the bands 1885-1980 MHz, 2010-2025 MHz and 2110-2170 MHz in Regions 1 and 3 and 1885-1980 MHz and 2110-2160 MHz in Region 2

The World Radiocommunication Conference (Geneva, 2007),

## considering

*a)* that the bands 1885-2025 MHz and 2110-2200 MHz are identified in No. **5.388** as intended for use on a worldwide basis for IMT, including the bands 1980-2010 MHz and 2170-2200 MHz for the terrestrial and satellite components of IMT;

*b)* that a high altitude platform station (HAPS) is defined in No. **1.66A** as "a station located on an object at an altitude of 20 to 50 km and at a specified, nominal, fixed point relative to the Earth";

c) that HAPS may offer a new means of providing IMT services with minimal network infrastructure as they are capable of providing service to a large footprint together with a dense coverage;

*d)* that the use of HAPS as base stations within the terrestrial component of IMT is optional for administrations, and that such use should not have any priority over other terrestrial IMT use;

*e)* that, in accordance with No. **5.388** and Resolution **212 (Rev.WRC-07)**, administrations may use the bands identified for IMT, including the bands referred to in this Resolution, for stations of other primary services to which they are allocated;

f) that these bands are allocated to the fixed and mobile services on a co-primary basis;

g) that, in accordance with No. **5.388A**, HAPS may be used as base stations within the terrestrial component of IMT in the bands 1885-1980 MHz, 2010-2025 MHz and 2110-2170 MHz in Regions 1 and 3 and 1885-1980 MHz and 2110-2160 MHz in Region 2. Their use by IMT applications using HAPS as base stations does not preclude the use of these bands by any station in the services to which they are allocated and does not establish priority in the Radio Regulations;

*h*) that ITU-R has studied sharing and coordination between HAPS and other stations within IMT, has considered compatibility of HAPS within IMT with some services having allocations in the adjacent bands, and has approved Recommendation ITU-R M.1456;

*i*) that radio interfaces of IMT HAPS are compliant with Recommendation ITU-R M.1457;

*j)* that ITU-R has addressed sharing between systems using HAPS and some existing systems, particularly PCS (personal communications system), MMDS (multichannel multipoint distribution system) and systems in the fixed service, which are currently operating in some countries in the bands 1 885-2 025 MHz and 2 110-2 200 MHz;

*k)* that HAPS stations are intended to transmit in the band 2110-2170 MHz in Regions 1 and 3 and in the band 2110-2160 MHz in Region 2;

*l*) that administrations planning to implement a HAPS as an IMT base station may need to exchange information, on a bilateral basis, with other concerned administrations, including data items describing the HAPS characteristics in a more detailed manner than the data items currently included in Annex 1 of Appendix **4**, as indicated in the Annex to this Resolution,

resolves

1 that:

1.1 for the purpose of protecting IMT mobile stations in neighbouring countries from co-channel interference, a HAPS operating as an IMT base station shall not exceed a co-channel power flux-density (pfd) of  $-117 \text{ dB}(W/(\text{m}^2 \cdot \text{MHz}))$  at the Earth's surface outside a country's borders unless explicit agreement of the affected administration is provided at the time of the notification of HAPS;

1.2 a HAPS operating as an IMT base station shall not transmit outside the frequency bands 2110-2170 MHz in Regions 1 and 3 and 2110-2160 MHz in Region 2;

1.3 in Region 2, for the purpose of protecting MMDS stations in some neighbouring countries in the band 2150-2160 MHz from co-channel interference, a HAPS operating as an IMT base station shall not exceed the following co-channel pfd at the Earth's surface outside a country's borders unless explicit agreement of the affected administration is provided at the time of the notification of the HAPS;

- $-127~dB(W/(m^2\cdot MHz))$  for angles of arrival (0) less than 7° above the horizontal plane;
- -127 + 0.666 ( $\theta$  7) dB(W/(m²  $\cdot$  MHz)) for angles of arrival between 7° and 22° above the horizontal plane; and
- $-117 \text{ dB}(\text{W}/(\text{m}^2 \cdot \text{MHz}))$  for angles of arrival between 22° and 90° above the horizontal plane;

1.4 in some countries (see No. **5.388B**), for the purpose of protecting fixed and mobile services, including IMT mobile stations, in their territories from co-channel interference caused by a HAPS operating as an IMT base station in accordance with No. **5.388A** in neighbouring countries, the limits of **5.388B** shall apply;

2 that the limits referred to in this Resolution shall apply to all HAPS operating in accordance with No. **5.388A**;

3 that administrations wishing to implement HAPS within a terrestrial IMT system shall comply with the following:

3.1 for the purpose of protecting IMT stations operating in neighbouring countries from cochannel interference, a HAPS operating as a base station within IMT shall use antennas that comply with the following antenna pattern:

| $G(\psi) = G_m - 3(\psi/\psi_b)^2$ | dBi | for $0^{\circ} \leq \psi \leq \psi_1$ |
|------------------------------------|-----|---------------------------------------|
| $G(\psi) = G_m + L_N$              | dBi | for $\psi_1 < \psi \leq \psi_2$       |
| $G(\psi) = X - 60 \log (\psi)$     | dBi | for $\psi_2 < \psi \leq \psi_3$       |
| $G(\psi) = L_F$                    | dBi | for $\psi_3 < \psi \le 90^\circ$      |

where:

- $G(\psi)$ : gain at the angle  $\psi$  from the main beam direction (dBi)
- $G_m$ : maximum gain in the main lobe (dBi)
- $\psi_b$ : one-half of the 3 dB beamwidth in the plane considered (3 dB below  $G_m$ ) (degrees)
- $L_N$ : near side-lobe level (dB) relative to the peak gain required by the system design, and has a maximum value of -25 dB
- $L_F$ : far side-lobe level,  $G_m 73$  dBi
- $\psi_1 = \psi_b \sqrt{-L_N/3}$  degrees
- $\psi_2 = 3.745 \ \psi_b$  degrees
- $X = G_m + L_N + 60 \log (\psi_2) \qquad \text{dBi}$
- $\psi_3 = 10^{(X L_F)/60} \qquad \text{degrees}$

The 3 dB beamwidth  $(2\psi_b)$  is estimated by:

 $(\Psi_b)^2 = 7\,442/(10^{0.1}G_m)$  degrees<sup>2</sup>;

3.2 for the purpose of protecting mobile earth stations within the satellite component of IMT from interference, a HAPS operating as an IMT base station, shall not exceed an out-of-band pfd of  $-165 \text{ dB}(\text{W}/(\text{m}^2 \cdot 4 \text{ kHz}))$  at the Earth's surface in the bands 2160-2200 MHz in Region 2 and 2170-2200 MHz in Regions 1 and 3;

3.3 a HAPS operating as an IMT base station, in order to protect fixed stations from interference, shall not exceed the following limits of out-of-band power flux-density (pfd) at the Earth's surface in the bands 2025-2110 MHz:

- -165 dB(W/(m^2 \cdot MHz)) for angles of arrival (0) less than 5° above the horizontal plane;
- $-165 + 1.75 (\theta 5) dB(W/(m^2 \cdot MHz))$  for angles of arrival between 5° and 25° above the horizontal plane; and
- -130 dB(W/(m^2  $\cdot$  MHz)) for angles of arrival between 25° and 90° above the horizontal plane;

4 that, for facilitating consultations between administrations, administrations planning to implement a HAPS as an IMT base station shall furnish to the concerned administrations the additional data elements listed in the Annex to this Resolution, if so requested;

5 that administrations planning to implement a HAPS as an IMT base station shall notify the frequency assignment(s) by submitting all mandatory elements of Appendix **4** to the Radiocommunication Bureau for the examination of compliance with *resolves* 1.1, 1.3 and 1.4 above;

6 that, since 5 July 2003, the Bureau and administrations provisionally apply Nos. **5.388A** and **5.388B** as revised by WRC-03 for the frequency assignments to HAPS referred to in this Resolution, including those received before this date but not yet processed by the Bureau,

# invites ITU-R

to develop, as a matter of urgency, an ITU-R Recommendation providing technical guidance to facilitate consultations with neighbouring administrations.

# ANNEX TO RESOLUTION 221 (Rev.WRC-07)

# Characteristics of a HAPS operating as an IMT base station in the frequency bands given in Resolution 221 (Rev.WRC-07)

# A General characteristics to be provided for the station

# A.1 Identity of the station

- *a)* Identity of the station
- b) Country

# A.2 Date of bringing into use

The date (actual or foreseen, as appropriate) of bringing the frequency assignment (new or modified) into use.

# A.3 Administration or operating agency

Symbols for the administration or operating agency and for the address of the administration to which communication should be sent on urgent matters regarding interference, quality of emissions and questions referring to the technical operation of the station (see Article 15).

# A.4 Position information of the HAPS

- *a)* The nominal geographical longitude for the HAPS
- b) The nominal geographical latitude for the HAPS
- c) The nominal altitude for the HAPS
- d) The planned longitudinal and latitudinal tolerance for the HAPS
- *e)* The planned tolerance of altitude for the HAPS

# A.5 Agreements

If appropriate, the country symbol of any administration or administration representing a group of administrations with which agreement has been reached, including where the agreement is to exceed the limits prescribed in Resolution **221** (**Rev.WRC-07**).

# B Characteristics to be provided for each antenna beam

# **B.1** HAPS antenna characteristics

- a) The maximum isotropic gain (dBi).
- b) HAPS antenna gain contours plotted on a map of the Earth's surface.

# C Characteristics to be provided for each frequency assignment for HAPS antenna beam

# C.1 Frequency range

# C.2 Power density characteristics of the transmission

The maximum value of the maximum power density (dB(W/MHz)), averaged over the worst 1 MHz supplied to the input of the antenna.

# D Calculated pfd limit produced over any country in visibility of HAPS

The maximum pfd calculated at the Earth's surface within each administration's territory over which the HAPS may be visible and over which these calculated pfd levels exceed the limits indicated in *resolves* 1.1, 1.3 and 1.4 of Resolution **221 (Rev.WRC-07)**.

# RESOLUTION 222 (Rev.WRC-07)

# Use of the bands 1525-1559 MHz and 1626.5-1660.5 MHz by the mobile-satellite service, and studies to ensure long-term spectrum availability for the aeronautical mobile-satellite (R) service

The World Radiocommunication Conference (Geneva, 2007),

#### considering

*a)* that prior to WRC-97, the bands 1530-1544 MHz (space-to-Earth) and 1626.5-1645.5 MHz (Earth-to-space) were allocated to the maritime mobile-satellite service and the bands 1545-1555 MHz (space-to-Earth) and 1646.5-1656.5 MHz (Earth-to-space) were allocated on an exclusive basis to the aeronautical mobile-satellite (R) service (AMS(R)S) in most countries;

*b)* that WRC-97 allocated the bands 1525-1559 MHz (space-to-Earth) and 1626.5-1660.5 MHz (Earth-to-space) to the mobile-satellite service (MSS) to facilitate the assignment of spectrum to multiple MSS systems in a flexible and efficient manner;

*c)* that WRC-97 adopted No. **5.353A** giving priority to accommodating spectrum requirements for and protecting from unacceptable interference distress, urgency and safety communications of the Global Maritime Distress and Safety System (GMDSS) in the bands 1 530-1 544 MHz and 1 626.5-1 645.5 MHz and No. **5.357A** giving priority to accommodating spectrum requirements for and protecting from unacceptable interference the AMS(R)S providing transmission of messages with priority categories 1 to 6 in Article **44** in the bands 1 545-1 555 MHz and 1 646.5-1 656.5 MHz;

*d)* that AMS(R)S is an essential element of ICAO CNS/ATM to provide safety and regularity of flight in the civil air transportation,

#### further considering

a) that coordination between satellite networks is required on a bilateral basis in accordance with the Radio Regulations, and, in the bands 1525-1559 MHz (space-to-Earth) and 1626.5-1660.5 MHz (Earth-to-space), coordination is partially assisted by regional multilateral meetings;

*b)* that, in these bands, geostationary satellite system operators currently use a capacityplanning approach at multilateral coordination meetings, with the guidance and support of their administrations, to periodically coordinate access to the spectrum needed to accommodate their requirements;

*c)* that spectrum requirements for MSS networks, including the GMDSS and AMS(R)S, are currently accommodated through the capacity-planning approach and that, in the bands to which Nos. **5.353A** or **5.357A** apply, this approach, and other methods may assist in accommodating the expected increase of spectrum requirements for GMDSS and AMS(R)S;

*d)* that Report ITU-R M.2073 has concluded that prioritization and inter-system preemption between different mobile-satellite systems is not practical and, without a significant advance in technology, is unlikely to be feasible for technical, operational and economical reasons. It summarized that prioritization and intersystem real-time pre-emption would not necessarily increase the efficiency of spectrum use compared to the current situation, but it would certainly complicate substantially the coordination process and network structure;

*e)* that there is existing and increasing demand for spectrum for AMS(R)S and non-AMS(R)S by several mobile satellite systems in the bands 1525-1559 MHz and 1626.5-1660.5 MHz, and that the application of this Resolution may impact the provision of services by non-AMS(R)S systems in the mobile satellite service;

f) that future requirements for AMS(R)S and GMDSS spectrum may require additional allocations,

# recognizing

*a)* that absolute priority to all telecommunications concerning safety of life at sea, on land, in air or in outer space is given by No. 191 of the ITU Constitution;

*b)* that the International Civil Aviation Organization (ICAO) has adopted Standards and Recommended Practices (SARPs) addressing satellite communications with aircraft in accordance with the Convention on International Civil Aviation;

*c)* that all air traffic communications as defined in Annex 10 to the Convention on International Civil Aviation fall within priority categories 1 to 6 of Article **44**;

*d)* that Table 15-2 of Appendix **15** identifies the bands 1530-1544 MHz (space-to-Earth) and 1626.5-1645.5 MHz (Earth-to-space) for distress and safety purposes in the maritime mobile-satellite service as well as for routine non-safety purposes,

#### resolves

1 that, in frequency coordination of MSS in the bands 1525-1559 MHz and 1626.5-1660.5 MHz, administrations shall ensure that the spectrum needed for distress, urgency and safety communications of GMDSS, as elaborated in Articles **32** and **33**, in the bands where No. **5.353A** applies, and for AMS(R)S communications within priority categories 1 to 6 of Article **44** in the bands where No. **5.357A** applies, is accommodated;

2 that administrations shall ensure the use of the latest technical advances, in order to achieve the most flexible and practical use of the generic allocations;

3 that administrations shall ensure that MSS operators carrying non-safety-related traffic yield capacity, as and when necessary, to accommodate the spectrum requirements for distress, urgency and safety communication of GMDSS communications, as elaborated in Articles **32** and **33**, and for AMS(R)S communications within priority categories 1 to 6 of Article **44**; this could be achieved in advance through the coordination process in *resolves* 1, and, when necessary, through other means if such means are identified as a result of studies in *invites ITU-R*,

## invites ITU-R

to conduct, in time for consideration by WRC-11, the appropriate technical, operational and regulatory studies to ensure long-term spectrum availability for the aeronautical mobile-satellite (R) service (AMS(R)S) including:

- i) to study, as a matter of urgency, the existing and future spectrum requirements of the aeronautical mobile-satellite (R) service;
- to assess whether the long-term requirements of the AMS(R)S can be met within the existing allocations with respect to No. 5.357A while retaining unchanged the generic allocation for the mobile-satellite service in the bands 1 525-1 559 MHz and 1 626.5-1 660.5 MHz, and without placing undue constraints on the existing systems operating in accordance with the Radio Regulations;
- iii) to complete studies to determine the feasibility and practicality of technical or regulatory means, other than the coordination process referred to in *resolves* 1 or the means considered in Report ITU-R M.2073, in order to ensure adequate access to spectrum to accommodate the AMS(R)S requirements as referenced in *resolves* 3 above, while taking into account the latest technical advances in order to maximize spectral efficiency;
- iv) if the assessment identified in *invites ITU-R* i) and ii) indicates that these requirements cannot be met, to study existing MSS allocations or possible new allocations only for satisfying the requirements of the aeronautical mobile satellite (R) service for communications with priority categories 1 to 6 of Article 44, for global and seamless operation of civil aviation taking into account the need to avoid undue constraints on existing systems and other services,

# invites WRC-11

to consider the results of the above ITU-R studies and to take appropriate action on this subject, while retaining unchanged the generic allocation to the mobile-satellite service in the bands 1 525-1 559 MHz and 1 626.5-1 660.5 MHz,

#### invites

the International Civil Aviation Organization (ICAO), the International Maritime Organization (IMO), the International Air Transport Association (IATA), administrations and other organizations concerned to participate in the studies identified in *invites ITU-R* above.

MOD COM4/332/82 (B13/347/172) (R7/411/214)

# RESOLUTION 223 (Rev.WRC-07)

# Additional frequency bands identified for IMT

The World Radiocommunication Conference (Geneva, 2007),

# considering

*a)* that International Mobile Telecommunications (IMT), including IMT-2000 and IMT-Advanced, is the ITU vision of global mobile access;

*b)* that IMT systems provide telecommunication services on a worldwide scale regardless of location, network or terminal used;

*c)* that IMT provides access to a wide range of telecommunication services supported by fixed telecommunication networks (e.g. PSTN/ISDN, high bitrate Internet access), and to other services which are specific to mobile users;

*d)* that the technical characteristics of IMT-2000 are specified in ITU-R and ITU-T Recommendations, including Recommendation ITU-R M.1457, which contains the detailed specifications of the radio interfaces of IMT-2000;

*e)* that the evolution of IMT is being studied within ITU-R;

*f*) that the review of IMT-2000 spectrum requirements at WRC-2000 concentrated on the bands below 3 GHz;

*g*) that at WARC-92, 230 MHz of spectrum was identified for IMT-2000 in the bands 1885-2025 MHz and 2110-2200 MHz, including the bands 1980-2010 MHz and 2170-2200 MHz for the satellite component of IMT-2000, in No. **5.388** and under the provisions of Resolution **212** (**Rev.WRC-07**);

*h*) that since WARC-92 there has been a tremendous growth in mobile communications including an increasing demand for broadband multimedia capability;

*i)* that the bands identified for IMT are currently used by mobile systems or applications of other radiocommunication services;

*j)* that Recommendation ITU-R M.1308 addresses the evolution of existing mobile communication systems to IMT-2000, and that Recommendation ITU-R M.1645 addresses the evolution of the IMT systems and maps out their future development;

k) that harmonized worldwide bands for IMT are desirable in order to achieve global roaming and the benefits of economies of scale;

*l*) that the bands 1710-1885 MHz and 2500-2690 MHz are allocated to a variety of services in accordance with the relevant provisions of the Radio Regulations;

*m*) that the band 2300-2400 MHz is allocated to the mobile service on a co-primary basis in the three ITU Regions;

*n*) that the band 2 300-2 400 MHz, or portions thereof, is used extensively in a number of administrations by other services including the aeronautical mobile service for telemetry in accordance with the relevant provisions in the Radio Regulations;

*o)* that IMT has already been deployed or is being considered for deployment in some countries in the band 1710-1885 MHz, 2300-2400 MHz and 2500-2690 MHz and equipment is readily available;

*p)* that the bands, or parts of the bands, 1710-1885 MHz, 2300-2400 MHz and 2500-2690 MHz are identified for use by administrations wishing to implement IMT;

q) that technological advancement and user needs will promote innovation and accelerate the delivery of advanced communication applications to consumers;

*r*) that changes in technology may lead to the further development of communication applications, including IMT;

s) that timely availability of spectrum is important to support future applications;

*t*) that IMT systems are envisaged to provide increased peak data rates and capacity that may require a larger bandwidth;

*u)* that ITU-R studies forecasted that additional spectrum may be required to support the future services of IMT and to accommodate future user requirements and network deployments,

# emphasizing

*a)* that flexibility must be afforded to administrations:

- to determine, at a national level, how much spectrum to make available for IMT from within the identified bands;
- to develop their own transition plans, if necessary, tailored to meet their specific deployment of existing systems;
- to have the ability for the identified bands to be used by all services having allocations in those bands;
- to determine the timing of availability and use of the bands identified for IMT, in order to meet particular user demand and other national considerations;

b) that the particular needs of developing countries must be met;

*c)* that Recommendation ITU-R M.819 describes the objectives to be met by IMT-2000 in order to meet the needs of developing countries,

# noting

a) Resolutions 224 (Rev.WRC-07) and 225 (Rev.WRC-07), which also relate to IMT;

*b)* that the sharing implications between services sharing the bands identified for IMT in No. **5.384A**, as relevant, will need further study in ITU-R;

c) that studies regarding the availability of the band 2300-2400 MHz for IMT are being conducted in many countries, the results of which could have implications for the use of those bands in those countries;

*d)* that, due to differing requirements, not all administrations may need all of the IMT bands identified at this Conference, or, due to the usage by and investment in existing services, may not be able to implement IMT in all of those bands;

*e)* that the spectrum for IMT identified by this Conference may not completely satisfy the expected requirements of some administrations;

*f*) that currently operating mobile communication systems may evolve to IMT in their existing bands;

*g)* that services such as fixed, mobile (second-generation systems), space operations, space research and aeronautical mobile are in operation or planned in the band 1710-1885 MHz, or in portions of that band;

h) that in the band 2300-2400 MHz, or portions of that band, there are services such as the fixed, mobile, amateur and radiolocation service which are currently in operation or planned to be in operation in the future;

*i)* that services such as broadcasting-satellite, broadcasting-satellite (sound), mobilesatellite and fixed (including multipoint distribution/communication systems) are in operation or planned in the band 2 500-2 690 MHz, or in portions of that band;

*j*) that the identification of several bands for IMT allows administrations to choose the best band or parts of bands for their circumstances;

k) that ITU-R has identified additional work to address further developments in IMT;

*l)* that the IMT-2000 radio interfaces as defined in Recommendation ITU-R M.1457 are expected to evolve within the framework of ITU-R beyond those initially specified, to provide enhanced services and services beyond those envisaged in the initial implementation;

m) that the identification of a band for IMT does not establish priority in the Radio Regulations and does not preclude the use of the band for any application of the services to which they are allocated;

*n*) that the provisions of Nos. **5.317A**, **5.384A** and **5.388** do not prevent administrations from having the choice to implement other technologies in the frequency bands identified for IMT, based on national requirements,

#### recognizing

that for some administrations the only way of implementing IMT would be spectrum refarming, requiring significant financial investment,

#### resolves

1 to invite administrations implementing IMT or planning to implement IMT to make available, based on user demand and other national considerations, additional bands or portions of the bands above 1 GHz identified in No. **5.384A** for the terrestrial component of IMT; due consideration should be given to the benefits of harmonized utilization of the spectrum for the terrestrial component of IMT, taking into account the services to which the frequency band is currently allocated;

2 to acknowledge that the differences in the texts of Nos. **5.384A** and **5.388** do not confer differences in regulatory status,

### invites ITU-R

1 to study the implications of sharing of IMT with other applications and services in the band 2300-2400 MHz and the implementation, sharing and frequency arrangements of IMT in the band 2300-2400 MHz;

2 to develop harmonized frequency arrangements for the 2300-2400 MHz band for operation of the terrestrial component of IMT, taking into account the results of the sharing studies;

3 to continue its studies on further enhancements of IMT, including the provision of Internet Protocol (IP)-based applications that may require unbalanced radio resources between the mobile and base stations;

4 to continue providing guidance to ensure that IMT can meet the telecommunication needs of the developing countries and rural areas in the context of the studies referred to above;

5 to include these frequency arrangements and the results of these studies in one or more ITU-R Recommendations,

# further invites ITU-R

to commence these studies forthwith.

MOD (R9/425/17)

# RESOLUTION 224 (Rev.WRC-07)

# Frequency bands for the terrestrial component of International Mobile Telecommunications below 1 GHz

The World Radiocommunication Conference (Geneva, 2007),

# considering

*a)* that International Mobile Telecommunications (IMT) is the root name, encompassing both IMT-2000 and IMT-Advanced (see Resolution ITU-R 56);

*b)* that IMT systems are intended to provide telecommunication services on a worldwide scale, regardless of location, network or terminal used;

*c)* that parts of the band 806-960 MHz are extensively used in the three Regions by mobile systems;

*d)* that IMT systems have already been deployed in the band 806-960 MHz in some countries of the three Regions;

*e)* that some administrations are planning to use the band 698-862 MHz, or part of that band, for IMT;

f) that, as a result of the transition from analogue to digital terrestrial television broadcasting, some countries are planning to make or are making the band 698-862 MHz, or parts of that band, available for applications in the mobile service (including uplinks);

g) that the band 450-470 MHz is allocated to the mobile service on a primary basis in the three Regions and that IMT systems have already been deployed in some countries of the three Regions;

h) that results of the sharing studies for the band 450-470 MHz are contained in Report ITU-R M.2110;

*i)* that cellular mobile systems in the three Regions in the bands below 1 GHz operate using various frequency arrangements;

*j)* that where cost considerations warrant the installation of fewer base stations, such as in rural and/or sparsely populated areas, bands below 1 GHz are generally suitable for implementing mobile systems including IMT;

*k)* that bands below 1 GHz are important, especially for some developing countries and countries with large areas where economic solutions for low population density areas are necessary;

*l)* that Recommendation ITU-R M.819 describes the objectives to be met by IMT-2000 in order to meet the needs of developing countries, and in order to assist them to "bridge the gap" between their communication capabilities and those in developed countries;

m) that Recommendation ITU-R M.1645 also describes the coverage objectives of IMT,

# recognizing

*a)* that cellular-based mobile networks' evolution to IMT can be facilitated if they are permitted to evolve within their current frequency bands;

*b)* that the band 450-470 MHz and parts of the bands 746-806 MHz and 806-862 MHz are used extensively in many countries by various other terrestrial mobile systems and applications, including public protection and disaster relief radiocommunications (see Resolution **646 (WRC-03)**);

*c)* that there is a need, in many developing countries and countries with large areas of low population density, for the cost-effective implementation of IMT, and that the propagation characteristics of frequency bands below 1 GHz identified in Nos **5.286AA** and **5.317A** result in larger cells;

*d)* that the band 450-470 MHz, or parts of that band, is also allocated to services other than the mobile service;

*e)* that the band 460-470 MHz is also allocated to the meteorological-satellite service in accordance with No. **5.290**;

f) that the frequency band 470-806/862 MHz is allocated to the broadcasting service on a primary basis in all three Regions and used predominantly by this service, and that the GE06 Agreement applies in all Region 1 countries, except Mongolia, and in the Islamic Republic of Iran in Region 3;

*g*) that the GE06 Agreement contains provisions for the terrestrial broadcasting service and other primary terrestrial services, a Plan for digital television, and a list of stations of other primary terrestrial services;

h) that the transition from analogue to digital television is expected to result in situations where the band 470-806/862 MHz will be used extensively for both analogue and digital terrestrial transmission, and the demand for spectrum during the transition period may be even greater than the stand-alone usage of analogue broadcasting systems;

*i)* that the time-frame and transition period for analogue to digital television switchover may not be the same for all countries;

*j)* that, after analogue to digital television switchover, some administrations may decide to use all or parts of the band 698-806/862 MHz for other services to which the band is allocated on a primary basis, in particular the mobile service for the implementation of IMT, while in other countries the broadcasting service will continue to operate in that band;

k) that in the band 470-862 MHz, or parts of that band, there is an allocation on a primary basis for the fixed service;

*l*) that, in some countries, the band 698-806/862 MHz is allocated to the mobile service on a primary basis;

m) that the band 645-862 MHz is allocated on a primary basis to the aeronautical radionavigation service in the countries listed in No. 5.312;

*n*) that the compatibility of the mobile service with the broadcasting, fixed and aeronautical radionavigation service in the band referred to in *recognizing k*) and *m*) will need further study in ITU-R,

## emphasizing

*a)* that in all administrations terrestrial broadcasting is a vital part of the communication and information infrastructure;

- *b)* that flexibility must be afforded to administrations:
- to determine, at a national level, how much spectrum to make available for IMT from within the identified bands, taking into account current uses of the spectrum and the needs of other applications;
- to develop their own transition plans, if necessary, tailored to meet their specific deployment of existing systems;
- to have the ability for the identified bands to be used by all services having allocations in those bands;
- to determine the timing of availability and use of the bands identified for IMT, in order to meet particular market demand and other national considerations;

*c)* that the particular needs and national conditions and circumstances of developing countries, including least-developed countries, highly-indebted poor countries with economies in transition, and countries with large territories and territories with a low-subscriber density, must be met;

*d)* that due consideration should be given to the benefits of harmonized utilization of the spectrum for the terrestrial component of IMT, taking into account the current and planned use of these bands by all services to which these bands are allocated;

## 384

*e)* that the use of frequency bands below 1 GHz for IMT also helps to "bridge the gap" between sparsely-populated areas and densely-populated areas in various countries;

*f*) that the identification of a band for IMT does not preclude the use of this band by other services or applications to which it is allocated;

*g*) that the use of the band 470-862 MHz by the broadcasting service and other primary services is also covered by the GE06 Agreement;

*h*) that the requirements of the different services to which the band is allocated, including the mobile and broadcasting services, need to be taken into account,

#### resolves

1 that administrations which are implementing, or planning to implement IMT, consider the use of bands identified for IMT below 1 GHz and the possibility of cellular-based mobile networks' evolution to IMT, in the frequency band identified in Nos **5.286AA** and **5.317A**, based on user demand and other considerations;

2 to encourage administrations to take into account the results of the ITU-R studies referred to in *invites ITU-R* below, and any recommended measures when implementing applications/systems in the bands 790-862 MHz in Region 1 and Region 3, in the band 698-806 MHz in Region 2, and in those administrations mentioned in No. **5.313A**;

3 that administrations should take into account the need to protect the existing and future broadcasting stations, both analogue and digital, in the 470-806/862 MHz band, as well as other primary terrestrial services;

4 that administrations planning to implement IMT in the bands mentioned in *resolves* 2 shall effect coordination with all neighbouring administrations prior to implementation;

5 that in Region 1 (excluding Mongolia) and in the Islamic Republic of Iran the implementation of stations in the mobile service shall be subject to the applications of procedures contained in the GE06 Agreement. In so doing:

- a) administrations which deploy stations in the mobile service for which coordination was not required, or without having obtained the prior consent of those administrations that may be affected, shall not cause unacceptable interference to, nor claim protection from, stations of the broadcasting service of administrations operating in conformity with the GE06 Agreement. This should include a signed commitment as required under § 5.2.6 of the GE06 Agreement;
- b) administrations which deploy stations in the mobile service for which coordination was not required, or without having obtained the prior consent of those administrations that may be affected, shall not object nor prevent the entry into the GE06 plan or recording in the MIFR of additional future broadcasting allotments or assignments of any other administration in the GE06 Plan with reference to those stations;

6 that, in Region 2, implementation of IMT shall be subject to the decision of each administration on the transition from analogue to digital television,

# invites ITU-R

1 to study the potential use of the band 790-862 MHz in Region 1 and Region 3, the band 698-806 MHz in Region 2 and in those administrations mentioned in No. **5.313A** in Region 3 by new mobile and broadcasting applications, including the impact on the GE06 Agreement, where applicable, and to develop ITU-R Recommendations on how to protect the services to which these bands are currently allocated, including the broadcasting service and in particular the GE06 Plan, as updated, and its future developments;

2 in the frequency bands mentioned in *invites ITU-R* 1, to study compatibility between mobile systems with different technical characteristics and provide guidance on any impact the new considerations may have on spectrum arrangements;

3 to include the results of the studies referred to in *invites ITU-R* 2, and in particular harmonization measures for IMT, in one or more ITU-R Recommendations by 2010;

4 to develop harmonized frequency arrangements for the 450-470 MHz band for operation of the terrestrial component of IMT, taking into account *considering h*) above.

# invites the Director of the Telecommunication Development Sector

to draw the attention of the Telecommunication Development Sector to this Resolution.

MOD COM4/332/79 (B13/347/173) (R7/411/215)

# RESOLUTION 225 (Rev.WRC-07)

# Use of additional frequency bands for the satellite component of IMT

The World Radiocommunication Conference (Geneva, 2007),

# considering

*a)* that the bands 1980-2010 MHz and 2170-2200 MHz are identified for use by the satellite component of International Mobile Telecommunications (IMT) through No. **5.388** and Resolution **212 (Rev.WRC-07)**;

*b)* Resolutions **212 (Rev.WRC-07), 223 (Rev.WRC-07)** and **224 (Rev.WRC-07)** on the implementation of the terrestrial and satellite components of IMT;

c) that the bands 1518-1544 MHz, 1545-1559 MHz, 1610-1626.5 MHz, 1626.5-1645.5 MHz, 1646.5-1660.5 MHz, 1668-1675 MHz, 2483.5-2500 MHz, 2500-2520 MHz and 2670-2690 MHz are allocated on a co-primary basis to the mobile-satellite service and other services in accordance with the Radio Regulations;

*d)* that distress, urgency and safety communications of the Global Maritime Distress and Safety System and the aeronautical mobile-satellite (R) service have priority over all other mobile-satellite service communications in accordance with Nos. **5.353A** and **5.357A**,

# recognizing

*a)* that services such as broadcasting-satellite, broadcasting-satellite (sound), mobilesatellite, fixed (including point-to-multipoint distribution/communication systems) and mobile are in operation or planned in the band 2 500-2 690 MHz, or in portions of that band;

*b)* that other services such as the mobile service, the radio astronomy service and radiodetermination-satellite service are in operation or planned, in accordance with the Table of Frequency Allocations, in the bands 1518-1559/1626.5-1660.5 MHz, 1610-1626.5/2483.5-2500 MHz and 1668-1670 MHz, or in portions of those bands, and that those bands, or portions thereof, are intensively used in some countries by applications other than the IMT satellite component, and the sharing studies within ITU-R are not finished;

c) that studies of potential sharing and coordination between the satellite component of IMT and the terrestrial component of IMT, mobile-satellite service applications and other high-density applications in other services such as point-to-multipoint communication/distribution systems in the bands 2500-2520 MHz and 2670-2690 MHz bands are not finished;

*d)* that the bands 2520-2535 MHz and 2655-2670 MHz are allocated to the mobilesatellite, except aeronautical mobile-satellite, service for operation limited to within national boundaries pursuant to Nos. **5.403** and **5.420**;

*e)* Resolution ITU-R 47 on studies under way on satellite radio transmission technologies for IMT,

## resolves

1 that, in addition to the frequency bands indicated in *considering a*) and *resolves* 2, the frequency bands 1518-1544 MHz, 1545-1559 MHz, 1610-1626.5 MHz, 1626.5-1645.5 MHz, 1646.5-1660.5 MHz, 1668-1675 MHz and 2483.5-2500 MHz may be used by administrations wishing to implement the satellite component of IMT, subject to the regulatory provisions related to the mobile-satellite service in these frequency bands;

2 that the bands 2500-2520 MHz and 2670-2690 MHz as identified for IMT in No. **5.384A** and allocated to the mobile-satellite service may be used by administrations wishing to implement the satellite component of IMT; however, depending on user demand, it may be possible in the longer term that the administrations decide to use these bands for the terrestrial component of IMT (see the Preamble of the ITU Constitution);

3 that this identification of frequency bands for the satellite component of IMT does not preclude the use of these bands by any applications of the services to which they are allocated and does not establish priority in the Radio Regulations,

# invites ITU-R

1 to study the sharing and coordination issues in the above bands related to use of the mobile-satellite service allocations for the satellite component of IMT and the use of this spectrum by the other allocated services, including the radiodetermination-satellite service;

2 to report the results of these studies to a future world radiocommunication conference,

# invites the Director of the Telecommunication Development Bureau

to draw the attention of the Telecommunication Development Sector to this Resolution.

#### 388

ADD PLEN/408/18 (B24/419/18)

# RESOLUTION 231 (WRC-07)

# Additional allocations to the mobile-satellite service with particular focus on the bands between 4 GHz and 16 GHz

The World Radiocommunication Conference (Geneva, 2007),

#### considering

*a)* that ITU has studied the spectrum requirements for the satellite component of IMT for the period 2010-2020, and the results are contained in Report ITU-R M.2077;

*b)* that the results in Report ITU-R M.2077 indicate a shortfall of spectrum available for the satellite component of IMT in the Earth-to-space direction of between 19 and 90 MHz for the year 2020;

*c)* that the results in Report ITU-R M.2077 indicate a shortfall of spectrum available for the satellite component of IMT in the space-to-Earth direction of between 144 and 257 MHz for the year 2020;

*d)* that MSS systems which are not part of the satellite component of IMT may also require additional spectrum,

#### resolves to invite ITU-R

to complete, for WRC-11, studies of possible bands for new allocations to the mobile-satellite service in the Earth-to-space and space-to-Earth directions, with particular focus on the range 4 GHz to 16 GHz, taking into account sharing and compatibility, without placing undue constraints on existing services in this band,

#### invites administrations

to participate in the studies by submitting contributions to ITU-R.

MOD COM4/296/56 (B9/305/58) (R5/336/6)

# RESOLUTION 331 (Rev.WRC-07)

# Transition to the Global Maritime Distress and Safety System (GMDSS)

The World Radiocommunication Conference (Geneva, 2007),

noting

that all ships subject to the International Convention for the Safety of Life at Sea (SOLAS), 1974, as amended, are required to be fitted for the Global Maritime Distress and Safety System (GMDSS),

### noting further

*a)* that a number of administrations have taken steps to implement the GMDSS also for classes of vessels not subject to SOLAS, 1974, as amended;

*b)* that an increasing number of vessels not subject to SOLAS, 1974, as amended, are making use of the techniques and frequencies of the GMDSS prescribed in Chapter **VII**;

*c)* that this Conference has amended Chapter **VII** to provide for maintaining interoperability between ships fitted for GMDSS and ships not yet fully equipped for GMDSS;

*d)* that there may be a need to maintain existing shore-based distress and safety services for the reception of distress, urgency and safety calling by voice on VHF channel 16 so that vessels not subject to SOLAS, 1974, as amended and not yet using the techniques and frequencies of the GMDSS will be able to attract attention and obtain assistance from these services;

*e)* that the International Maritime Organization (IMO) is of the view that SOLAS ships, while at sea, should be required to keep a listening watch on VHF channel 16, for the foreseeable future, with a view to providing:

- a distress alerting and communication channel for non-SOLAS ships; and

bridge-to-bridge communications;

f) that IMO has urged administrations to require all seagoing vessels under national legislation, and encourage all vessels voluntarily carrying VHF radio equipment to be fitted with facilities for transmitting and receiving distress alerts by digital selective calling (DSC) on VHF channel 70;

*g*) that the Radio Regulations require GMDSS ships to keep watch on the appropriate DSC distress frequencies;

*h*) that separate provisions in the existing Radio Regulations designate VHF channel 16 as the international channel for general calling by radiotelephony;

*i)* that several administrations have established Vessel Traffic Service (VTS) systems and require their vessels to keep watch on local VTS channels;

*j)* that ships that are required by SOLAS to carry a radio station have been equipped with DSC, and many vessels subject to national carriage requirements are also being equipped with DSC, but the majority of vessels that carry a radio station on a voluntary basis might not yet have DSC equipment;

*k)* that similarly, many administrations have established distress and safety service based on DSC watchkeeping, but the majority of port stations, pilot stations and other operational coast stations might not yet have been equipped with DSC facilities;

*l*) that Nos **52.190** to **52.192** and **52.232** to **52.234** allow frequency 2182 kHz and channel 16 to be used for call and reply,

# recognizing

*a)* that, as indicated in *noting further a*), *b*), *f*), *j*) and *k*) above, stations in the maritime mobile service are increasingly making use of the frequencies and techniques of GMDSS;

*b)* that this Conference has adopted provisions for distress, urgency and safety calling by radiotelephony on VHF channel 16, requiring ships, where practicable, to maintain watch on VHF channel 16;

*c)* the need to maintain existing shore-based distress and safety services for reception of distress, urgency and safety calling by voice on VHF channel 16 for some years after this Conference so that vessels not subject to SOLAS, 1974, as amended, and not yet using the techniques and frequencies of the GMDSS, will be able to attract attention and obtain assistance from these services until such time as they are able to participate in the GMDSS;

*d)* the need indicated in *noting further d)* above for maintaining existing shore-based distress, urgency and safety services on VHF channel 16,

# resolves

1 to retain the provisions permitting use of VHF channel 16 and the frequency 2182 kHz for general voice-calling;

- 2 to urge all administrations to assist in enhancing safety at sea by:
- encouraging all vessels to finalize the transition to the GMDSS as soon as possible;
- encouraging, where appropriate, establishment of suitable shore-based facilities for GMDSS, either on an individual basis or in cooperation with other relevant parties in the area;

- encouraging all vessels carrying maritime VHF equipment to be fitted with DSC on VHF channel 70 as soon as possible, taking into account the relevant decisions of IMO;
- encouraging vessels to limit their use of VHF channel 16 and the frequency 2182 kHz for calling to the minimum necessary, noting the provisions of No. 52.239;

3 that coast stations forming part of shore-based arrangements in the area concerned for reception of distress calling by radiotelephony on VHF channel 16 should maintain an efficient watch on VHF channel 16. Such watch should be indicated in the List of Coast Stations and Special Service Stations;

4 that administrations may release their ship stations and coast stations from the listening watch on VHF channel 16 in respect of distress, urgency and safety calling by voice, in accordance with relevant decisions of IMO and ITU on aural watch-keeping requirements on channel 16, taking into account the GMDSS radio systems available in the area concerned;

when doing so, administrations should:

- inform IMO of their decisions and submit to IMO details on the area concerned;
- inform the Secretary-General of the necessary details for inclusion in the List of Coast Stations and Special Service Stations,

## resolves further

that the Secretary-General should ensure that such arrangements and details regarding the area concerned be indicated in relevant maritime publications,

# invites ITU-R

to monitor the development of and changes to the GMDSS, in particular:

- watch-keeping requirements;
- distress alerting;
- carriage requirements,

and report to a future world radiocommunication conference on when further rationalization of Chapter VII should be considered,

# instructs the Secretary-General

to bring this Resolution to the attention of IMO, the International Civil Aviation Organization (ICAO) and the International Association of Marine Aids to Navigation and Lighthouse Authorities (IALA).

392

MOD COM4/332/178 (B14/365/43) (R7/411/217)

# RESOLUTION 339 (Rev.WRC-07)

# **Coordination of NAVTEX services**

The World Radiocommunication Conference (Geneva, 2007),

...

instructs the Secretary-General

to invite IMO to provide ITU with information on a regular basis on operational coordination for NAVTEX services on the frequencies 490 kHz, 518 kHz and 4209.5 kHz,

instructs the Director of the Radiocommunication Bureau

to publish this information in the *List of Coast Stations and Special Service Stations* (List IV) (see No. **20.7**).

MOD COM4/380/73 (B17/404/68)

# RESOLUTION 351 (Rev.WRC-07)

# Review of the frequency and channel arrangements in the HF bands allocated to the maritime mobile service contained in Appendix 17 with a view to improving efficiency through the use of new digital technology by the maritime mobile service

The World Radiocommunication Conference (Geneva, 2007),

# considering

*a)* that the introduction of new digital technology in the maritime mobile service (MMS) shall not disrupt the distress and safety communications in the HF bands including those established by the International Convention for the Safety of Life at Sea (SOLAS), 1974, as amended;

*b)* that changes made in Appendix **17** should not prejudice the future use of these frequencies or the capabilities of systems or new applications required for use by the MMS;

*c)* that the need to use new digital technologies in the MMS is growing rapidly;

*d)* that the use of new digital technology on HF frequencies allocated to the MMS will make it possible to better respond to the emerging demand for new services;

*e)* that the HF bands allocated to the MMS for A1A Morse telegraphy and narrow-band direct-printing (NBDP) contained in Appendix **17** are significantly under-utilized at present;

*f*) that there are new HF data exchange technologies capable of delivering maritime safety information;

*g)* that the International Maritime Organization (IMO) supports the frequencies of Appendix **15**, concerning NBDP, being retained for the foreseeable future;

*h*) that the ITU Radiocommunication Sector is conducting ongoing studies to improve the efficient use of these bands,

# noting

*a)* that different digital technologies have already been developed and are in use in the HF bands in several radiocommunication services;

*b)* that new maritime HF data transfer protocols have already been developed and are in operation using Appendix **17** frequencies and other frequencies outside Appendix **17**,

## resolves

to invite WRC-11 to consider necessary changes to Appendix **17** in order to implement the use of new technology by MMS, in accordance with *invites ITU-R*,

# invites ITU-R

to finalize studies currently ongoing:

- to identify any necessary modifications to the frequency table contained within Appendix 17;
- to identify any necessary transition arrangements for the introduction of new digital technologies and any consequential changes to Appendix 17;
- to recommend how digital technologies can be introduced while ensuring compliance with distress and safety requirements,

#### encourages Member States

when contributing to the implementation of this Resolution, to take into consideration other modifications to Articles and Appendices as necessary,

## instructs the Secretary-General

to bring this Resolution to the attention of IMO, the International Civil Aviation Organization (ICAO), the International Association of Marine Aids to Navigation and Lighthouse Authorities (IALA), the Comité International Radio-Maritime (CIRM), and International Electrotechnical Commission (IEC).

ADD COM4/332/179 (B14/365/47) (R7/411/223)

# RESOLUTION 354 (WRC-07)

# Distress and safety radiotelephony procedures for 2182 kHz

The World Radiocommunication Conference (Geneva, 2007),

noting

*a)* that all ships subject to the International Convention for the Safety of Life at Sea (SOLAS), 1974, as amended, are required to be fitted for the Global Maritime Distress and Safety System (GMDSS);

*b)* that some vessels not subject to SOLAS, 1974, as amended, may not be making use of the techniques and frequencies of GMDSS prescribed in Chapter **VII** and may wish to continue using radiotelephony procedures for distress and safety communications on 2182 kHz until such time as they are able to participate in the GMDSS;

*c)* that some administrations may have a need to maintain shore-based radiotelephony distress and safety services on 2182 kHz so that vessels not subject to SOLAS, 1974, as amended, and not yet using the techniques and frequencies of GMDSS will be able to obtain assistance from these services until such time as they are able to participate in GMDSS,

#### considering

that there needs to be some recognized guidance for the use of radiotelephony on 2182 kHz for distress and safety communications,

#### resolves

1 that ships, when in distress or when engaged in urgency or safety-related communications on 2182 kHz, use the radiotelephony procedures contained in the Annex to this Resolution;

2 that coast stations, in order to maintain communication with non-GMDSS ships that are in distress or engaged in urgency or safety related communications on 2182 kHz, use the radiotelephony procedures contained in the Annex to this Resolution.

# ANNEX TO RESOLUTION 354 (WRC-07)

# Distress and safety radiotelephony procedures for 2182 kHz\*

# PART A1 - GENERAL

§ 1 The frequencies and techniques specified in this Resolution may be used in the maritime mobile service for stations<sup>1</sup> not required by national or international regulation to fit GMDSS equipment and for communications between those stations and aircraft. However, stations of the maritime mobile service, when additionally fitted with any of the equipment used by stations operating in conformity with the provisions specified in Chapter **VII**, should, when using that equipment, comply with the appropriate provisions of that Chapter.

§ 2 1) No provision of this Resolution prevents the use by a mobile station or mobile earth station in distress of any means at its disposal to attract attention, make known its position, and obtain help.

2) No provision of this Resolution prevents the use by stations on board aircraft or ships engaged in search and rescue operations, in exceptional circumstances, of any means at their disposal to assist a mobile station or mobile earth station in distress.

3) No provision of this Resolution prevents the use by a land station or coast earth station, in exceptional circumstances, of any means at its disposal to assist a mobile station or mobile earth station in distress (see also No. **4.16**).

§ 3 In cases of distress, urgency or safety, communications by radiotelephony should be made slowly and distinctly, each word being clearly pronounced to facilitate transcription.

§ 4 The abbreviations and signals of Recommendation ITU-R M.1172 and the Phonetic Alphabet and Figure Code in Appendix **14** should be used where applicable<sup>2</sup>.

§ 5 Distress, urgency and safety communications may also be made using digital selective calling and satellite techniques and/or direct-printing telegraphy, in accordance with the provisions specified in Chapter **VII** and relevant ITU-R Recommendations.

<sup>\*</sup> Distress and safety communications include distress, urgency and safety calls and messages.

<sup>&</sup>lt;sup>1</sup> These stations may include rescue coordination centres. The term "Rescue Coordination Centre" as defined in the International Convention on Maritime Search and Rescue (1979) refers to a unit responsible for promoting the efficient organization of search and rescue services and for coordinating the conduct of search and rescue operations within a search and rescue region.

<sup>&</sup>lt;sup>2</sup> The use of the Standard Marine Communication Phrases and, where language difficulties exist, the International Code of Signals, both published by the International Maritime Organization, is also recommended.

Mobile stations<sup>3</sup> of the maritime mobile service may communicate for safety purposes with stations of the aeronautical mobile service. Such communications shall normally be made on the frequencies authorized, and under the conditions specified, in Section I of Part A2 (see also 2 1)).

§ 6A Mobile stations of the aeronautical mobile service may communicate for distress and safety purposes with stations of the maritime mobile service in conformity with the provisions of this Resolution.

§ 7 Any aircraft required by national or international regulations to communicate for distress, urgency or safety purposes with stations of the maritime mobile service shall be capable of transmitting and receiving class J3E emissions when using the carrier frequency 2182 kHz or the carrier frequency 4125 kHz.

# PART A2 - FREQUENCIES FOR DISTRESS AND SAFETY

# Section I – Availability of frequencies

# $A - 2182 \ kHz$

§ 1 1) The carrier frequency 2182 kHz is an international distress frequency for radiotelephony; it may be used by ship, aircraft and survival craft stations when requesting assistance from the maritime services. It is used for distress calls and distress traffic, for the urgency signal and urgency messages and for the safety signal. Safety messages should be transmitted, when practicable, on a working frequency, after a preliminary announcement on 2182 kHz. The class of emission to be used for radiotelephony on the frequency 2182 kHz shall be J3E. Distress traffic on 2182 kHz following the reception of a distress call using digital selective calling should take into account that some shipping in the vicinity may not be able to receive this traffic.

2) If a distress message on the carrier frequency 2182 kHz has not been acknowledged, the distress call and message may be transmitted again on a carrier frequency of 4125 kHz or 6215 kHz, as appropriate.

3) However, ship stations and aircraft which cannot transmit either on the carrier frequency 2182 kHz or on the carrier frequencies 4125 kHz or 6215 kHz may use any other available frequency on which attention might be attracted.

 $<sup>^{3}</sup>$  Mobile stations communicating with the stations of the aeronautical mobile (R) service in bands allocated to the aeronautical mobile (R) service shall conform to the provisions of the Regulations which relate to that service and, as appropriate, any special arrangements between the governments concerned by which the aeronautical mobile (R) service is regulated.

4) Coast stations using the carrier frequency 2182 kHz for distress purposes and to send navigational warnings may transmit an audible alarm signal<sup>4</sup> of short duration for the purpose of attracting attention to the message which follows.

# B - 4125 kHz

§ 2 1) The carrier frequency 4125 kHz is used to supplement the carrier frequency 2182 kHz for distress and safety purposes and for call and reply. This frequency is also used for distress and safety traffic by radiotelephony.

2) The carrier frequency 4125 kHz may be used by aircraft to communicate with stations of the maritime mobile service for distress and safety purposes, including search and rescue.

$$C = 6215 \, kHz$$

§ 3 The carrier frequency 6215 kHz is used to supplement the carrier frequency 2182 kHz for distress and safety purposes and for call and reply. This frequency is also used for distress and safety traffic by radiotelephony.

#### Section II – Protection of distress and safety frequencies

#### A - General

§ 4 Test transmissions on any of the distress and safety frequencies described above shall be kept to a minimum and, wherever practicable, be carried out on artificial antennas or with reduced power.

§ 5 Before transmitting on any of the frequencies identified for distress and safety communications, a station shall listen on the frequency concerned to make sure that no distress transmission is being sent (see Recommendation ITU-R M.1171). This does not apply to stations in distress.

#### $B - 2182 \ kHz$

§ 6 1) Except for transmissions authorized on the carrier frequency 2182 kHz and on the frequencies 2174.5 kHz, 2177 kHz, 2187.5 kHz and 2189.5 kHz, all transmissions on the frequencies between 2173.5 kHz and 2190.5 kHz are forbidden (see also Appendix **15**).

2) To facilitate the reception of distress calls, all transmissions on 2182 kHz should be kept to a minimum.

<sup>&</sup>lt;sup>4</sup> Alarm signals may consist of transmissions of sinusoidal audio frequency tones 1 300 Hz, 2 200 Hz, or both. Different tone generation patterns may be used to signal the type of message which follows, and an alarm signal ending in a 10-second continuous tone could be used to identify a transmission by a coast station.

## Section III - Watch on distress frequencies

$$A - 2182 kHz$$

§ 7 1) Coast stations may maintain a watch on the carrier frequency 2182 kHz if so directed by their Administration. Such assignments should be indicated in the List of Coast Stations and Special Service Stations.

2) Ship stations not fitted with equipment compatible with the GMDSS are encouraged to keep the maximum watch practicable on the carrier frequency 2182 kHz.

## B = 4125 kHz, 6215 kHz

§ 8 Coast stations may maintain additional watch, as permitted, on the carrier frequencies 4125 kHz and 6215 kHz. Such assignments should be indicated in the List of Coast Stations and Special Service Stations.

# PART A3 – DISTRESS COMMUNICATIONS

# Section I – General

§ 1 The general provisions for distress communications are found in Section I of Article 32 (see Nos. 32.1, 32.3, and 32.4).

# Section II - Distress signal, call and message

§ 2 The radiotelephone distress signal, call and message are described in Section II of Article 32 (see Nos. 32.13BA, 32.9, 32.13B, 32.13C, and 32.13D).

# Section III - Procedures

§ 3 After the transmission by radiotelephony of its distress message, the mobile station may be requested to transmit suitable signals, followed by its call sign or other identification, to permit direction-finding stations to determine its position. This request may be repeated at frequent intervals if necessary.

§ 4 1) The distress message, preceded by the distress call, shall be repeated at intervals until an answer is received.

2) The intervals shall be sufficiently long to allow time for replying stations, in their preparations, to start their sending apparatus.

§ 5 When the mobile station in distress receives no answer to a distress message sent on the distress frequency, the message may be repeated on any other available frequency on which attention might be attracted.

# Section IV - Transmission of a distress relay message by a station not itself in distress

§ 6 The radiotelephone procedures for the transmission of a distress relay message by a station not itself in distress are found in Section II of Article 32 (see Nos. 32.16 to 32.19A and 32.19D to 32.19F).

# Section V – Receipt and acknowledgement of a distress message

§ 7 The procedures relating to the receipt and acknowledgement of a distress message are found in Section II of Article **32** (see Nos. **32.23**, **32.26**, **32.28**, **32.29**, **32.30** and **32.35**).

# Section VI - Distress traffic

§ 8 The radiotelephone procedures relating to the distress traffic are found in Section III of Article 32 (see Nos. 32.39 to 32.42, 32.45 to 32.47, 32.49 to 32.52 and 32.54 to 32.59).

§ 9 1) Every mobile station acknowledging receipt of a distress message shall, on the order of the person responsible for the ship, aircraft or other vehicle, transmit the following information in the order shown as soon as possible:

- its name;
- its position;
- the speed at which it is proceeding towards, and the approximate time it will take to reach, the mobile station in distress;
- additionally, if the position of the ship in distress appears doubtful, ship stations should also transmit, when available, the true bearing of the ship in distress.

2) Before transmitting the message specified in  $\S 9 1$ ), the station shall ensure that it will not interfere with the emissions of other stations better situated to render immediate assistance to the station in distress.

# PART A4 – URGENCY AND SAFETY COMMUNICATIONS

# Section I – Urgency communications

§ 1 The radiotelephone procedures for urgency communications are found in Sections I and II of Article 33 (see Nos. 33.1 to 33.7 and 33.8, 33.8B to 33.9A and 33.11 to 33.16).

# Section II – Safety communications

§ 2 The radiotelephone procedures for safety communications are found in Sections I and IV of Article 33 (see Nos. 33.31, 33.31C, 33.32, 33.34 to 33.35 and 33.38B).

ADD COM4/332/180 (B14/365/48) (R7/411/224)

# **RESOLUTION 355 (WRC-07)**

# Content, formats and periodicity of the maritime related service publications

The World Radiocommunication Conference (Geneva, 2007),

noting

a) that Appendix 16 specifies the documents with which stations on board ships and aircraft shall be provided;

*b)* that Article **20** specifies the titles, content, preparation, and amendment of service publications and on-line information systems;

*c)* that stations in the maritime mobile service have an increasing requirement to have up-to-date information in the publications and on-line information systems,

## noting further

*a)* that administrations have indicated a need for establishing a functional series of service publications which will enhance safety on board ships;

*b)* that this Conference has modified the relevant provisions, concerning the preparation and amendments of service publications and on-line information systems in Article **20**;

c) that this Conference decided to merge certain Lists, previously mentioned in Article 20;

d) that this Conference also decided to modify the carriage requirements as stipulated in Appendix 16;

*e)* that there will be a transition period until 31 December 2010, during which the Radiocommunication Bureau will continue to issue service publications in their prior format,

# recognizing

*a)* that this Conference has adopted modifications with regard to the titles and content of List IV as well as of List V of the service publications;

*b)* that administrations may exempt ships from the carriage of the documents required in Appendix **16 (Rev.WRC-07)**,

## resolves to invite all administrations

1 to submit regular updates of the information for recording in the ITU maritime databases in accordance with provision **20.16**;

2 to assist in enhancing maritime safety by contributing to the continued work with regard to the content, formats and periodicity of the maritime service publications,

# invites ITU-R

1 to conduct studies with the active participation of the Radiocommunication Bureau in view of developing a functional series of maritime Service Publications (Lists IV and V), which will enhance safety of life at sea;

2 to complete these studies by 31 December 2010 (see *noting further e*));

3 to conduct studies with a view to developing a practice-oriented and user-friendly format of the current Manual for Use by the Maritime Mobile and Maritime Mobile-Satellite Services;

4 to periodically update the text of this Manual to cover the latest developments,

# instructs the Director of the Radiocommunication Bureau

1 to publish the maritime service publications in the current format in the transition period until 31 December 2010, and after that date in the new format in the six official languages of the Union in accordance with *invites ITU-R* 2 above;

2 to report to the next World Radiocommunication Conference on further rationalization of Lists IV and V and the Manual, and to include the results of the studies on further rationalization of these documents in the Report of the Director of the Radiocommunication Bureau,

# instructs the Secretary-General

to bring this Resolution to the attention of the International Maritime Organization (IMO), the International Civil Aviation Organization (ICAO) and the International Association of Marine Aids to Navigation and Lighthouse Authorities (IALA).

ADD COM4/380/57 (B17/404/73)

# **RESOLUTION 356 (WRC-07)**

# ITU maritime service information registration

The World Radiocommunication Conference (Geneva, 2007),

## noting

*a)* that the provisions of No. **20.16** of Article **20** require administrations to notify the Radiocommunication Bureau of operational information contained in the List of Coast Stations and Special Service Stations (List IV) and List of Ship Stations and Maritime Mobile Service Identity Assignments (List V);

*b)* that this Conference has modified Article **19** to provide for the assignment of a maritime mobile service identity (MMSI) to search and rescue aircraft, automatic identification system (AIS) aids to navigation, and craft associated with a parent ship;

*c)* that the provisions of No. **20.15**, however, give the Radiocommunication Bureau authority to change the content and form of this information in consultation with administrations;

*d)* that the International Maritime Organization (IMO) has already identified, in Resolution A.887(21) adopted on 25 November 1999, information to be included in search and rescue databases, including:

- vessel identification number (IMO number or national registration number);
- Maritime mobile service identity (MMSI);
- radio call sign;
- name, address and telephone number and, if applicable, telefax number of emergency contact person ashore;
- alternative 24-hour emergency telephone number;
- capacity for persons on board (passengers and crew),

## resolves to instruct the Director of the Radiocommunication Bureau

to maintain online information systems to allow rescue coordination centres to have immediate access to this information on a 24-hour per day, 7-day per week basis,

## invites ITU-R

to consult with administrations, IMO, the International Civil Aviation Organization (ICAO), the International Association of Marine Aids to Navigation and Lighthouse Authorities (IALA), and the International Hydrographic Organization (IHO) to identify elements for incorporation in ITU online information systems,

instructs the Secretary-General

to communicate this Resolution to IMO, ICAO, IALA, and IHO.

ADD PLEN/408/6 (B24/419/7)

# RESOLUTION 357 (WRC-07)

# Consideration of regulatory provisions and spectrum allocations for use by enhanced maritime safety systems for ships and ports

The World Radiocommunication Conference (Geneva, 2007),

## considering

*a)* that there is increasing need, on a global basis, to enhance ship and cargo identification, tracking, and surveillance as well as ship and port security and safety;

*b)* that the International Maritime Organization (IMO) adoption of the International Ship and Port Facility Security (ISPS) Code, specifically Safety of Life at Sea (SOLAS) Convention, Chapter XI-2, on special measures to enhance maritime security, requires long-range spectrum dependent systems;

*c)* that the introduction of the shipborne universal automatic identification system (AIS) supports maritime safety and offers potential enhancements to ship and port security and maritime safety;

*d)* that studies within ITU-R indicate that additional AIS channels in the mobile-satellite service may be required to enhance and accommodate global ship tracking capabilities;

*e)* that advanced maritime HF data systems may be used to deliver security alerts and safety information to, and to receive similar information and long-range identification and tracking (LRIT) information from, ships in global regions not under satellite coverage;

f) that use of existing maritime mobile allocations, where practicable, for ship and port security and enhanced maritime safety would be preferable, particularly where international interoperability is required;

*g)* that additional studies within ITU-R on spectrum efficient radio technologies may be required to resolve these multifaceted spectrum requirements;

*h*) that requirements for ITU Service Publications and specific revisions of content, format and structure of those publications may be required to support maritime security and safety systems,

# noting

*a)* Resolution **342 (Rev.WRC-2000)**: "New technologies to provide improved efficiency in the use of the band 156-174 MHz by stations in the maritime mobile service";

*b)* Resolution **351 (Rev.WRC-07)**: "Review of the frequency and channel arrangements in the HF bands allocated to the maritime mobile service contained in Appendix **17** with a view to improving efficiency through the use of new digital technology by the maritime mobile service",

# recognizing

*a)* that there is a global requirement to enhance maritime safety, ship and port security via spectrum dependent systems;

*b)* that existing and future technologies for Ship Security and Alerting Systems (SSAS), introduced as a result of the ISPS Code referred to in *considering b*), will require long-range communication links and networks between mobile ships and shore-based stations;

*c)* that due to the importance of these radio links in ensuring the safe and secure operation of international shipping and commerce, they must be resilient to interference;

*d)* that studies will be required to provide a basis for considering regulatory changes, including additional allocations and recommendations, designed to accommodate spectrum requirements of ship and port security, consistent with the protection of incumbent services;

*e)* that the ITU and international standards organizations have initiated related studies on spectrum efficient technology,

# resolves

1 that WRC-11 consider amendments to provisions of the Radio Regulations necessary to provide for the operation of ship and port security and maritime safety systems;

2 that WRC-11 consider additional allocations to the maritime mobile service below 1 GHz to support the requirements identified in *resolves* 1;

3 that WRC-11 consider additional allocations to the maritime mobile-satellite service in frequency bands allocated to the maritime mobile service between 156 and 162.025 MHz to support the requirements identified in *resolves* 1,

# invites ITU-R

1 to conduct, as a matter of urgency, studies to determine the spectrum requirements and potential frequency bands suitable to support ship and port security and enhanced maritime safety systems;

2 that the studies referred to in *invites ITU-R* 1 should include the applicability of spectrum efficient technologies, and sharing and compatibility studies with services already having allocations in potential spectrum for ship safety and port security systems,

## invites

all members of the Radiocommunication Sector, the International Maritime Organization (IMO), International Organization for Standardization (ISO), International Electrotechnical Commission (IEC), and the International Association of Marine Aids to Navigation and Lighthouse Authorities (IALA) to contribute to these studies,

## instructs the Secretary-General

to bring this Resolution to the attention of IMO, ISO, IEC, IALA and other international and regional organizations concerned.

MOD COM4/318/7 (B11/329/39) (R6/410/73)

# RESOLUTION 413 (Rev.WRC-07)

# Use of the band 108-117.975 MHz by the aeronautical mobile (R) service

The World Radiocommunication Conference (Geneva, 2007),

#### considering

*a)* the current allocation of the frequency band 108-117.975 MHz to the aeronautical radionavigation service (ARNS);

*b)* the current requirements of FM broadcasting systems operating in the frequency band 87-108 MHz;

*c)* that digital sound broadcasting systems are capable of operating in the frequency band at about 87-108 MHz as described in Recommendation ITU-R BS.1114;

*d)* the need for the aeronautical community to provide additional services by enhancing navigation systems through a radiocommunication data link;

*e)* the need for the broadcasting community to provide digital terrestrial sound broadcasting services;

*f*) that this allocation was made by this Conference in the knowledge that studies are ongoing with respect to the technical characteristics, sharing criteria and sharing capabilities;

*g*) the need for the aeronautical community to provide additional services for radiocommunications, relating to safety and regularity of flight, in the band 112-117.975 MHz;

h) that this Conference has modified the allocation of the band 112-117.975 MHz to the aeronautical mobile (R) services (AM(R)S) in order to make available this frequency band for new AM(R)S systems, and in doing so enabled further technical developments, investments and deployment;

*i)* that the frequency band 117.975-137 MHz currently allocated to the AM(R)S is reaching saturation in certain areas of the world;

*j*) that this new allocation is intended to support the introduction of applications and concepts in air traffic management which are data intensive, and which could support data links that carry safety-critical aeronautical data;

k) that additional information is needed about the new technologies which will be used, the amount of spectrum required, the characteristics and sharing capabilities/conditions, and that therefore studies are urgently required on which AM(R)S systems will be used, the amount of spectrum required, the characteristics and the conditions for sharing with ARNS systems,

# recognizing

*a)* that precedence must be given to the ARNS operating in the frequency band 108-117.975 MHz;

*b)* that, in accordance with Annex 10 of the Convention of the International Civil Aviation Organization (ICAO) on international civil aviation, all aeronautical systems must meet standards and recommended practices (SARPs) requirements;

*c)* that within ITU-R, compatibility criteria between FM broadcasting systems operating in the frequency band 87-108 MHz and the ARNS operating in the frequency band 108-117.975 MHz already exist, as indicated in the most recent version of Recommendation ITU-R SM.1009;

*d)* that all compatibility issues between FM broadcasting systems and ICAO standard ground-based systems for the transmission of radionavigation-satellite differential correction signals have been addressed,

### noting

*a)* that aeronautical systems are converging towards a radiocommunication data link environment to support aeronautical navigation and surveillance functions, which need to be accommodated in existing radio spectrum;

*b*) that some administrations are planning to introduce digital sound broadcasting systems in the frequency band at about 87-108 MHz;

*c)* that no compatibility criteria currently exist between FM broadcasting systems operating in the frequency band 87-108 MHz and the planned additional aeronautical systems in the adjacent band 108-117.975 MHz using aircraft transmission;

*d)* that no compatibility criteria currently exist between digital sound broadcasting systems capable of operating in the frequency band at about 87-108 MHz and aeronautical services in the band 108-117.975 MHz,

### resolves

1 that any aeronautical mobile (R) service systems operating in the band 108-117.975 MHz shall not cause harmful interference to, nor claim protection from ARNS systems operating in accordance with international aeronautical standards;

2 that any AM(R)S systems planned to operate in the frequency band 108-117.975 MHz shall, as a minimum, meet the FM broadcasting immunity requirements contained in Annex 10 of the ICAO Convention on International Civil Aviation for existing aeronautical radionavigation systems operating in this frequency band;

3 that AM(R)S systems operating in the band 108-117.975 MHz shall place no additional constraints on the broadcasting service or cause harmful interference to stations operating in the bands allocated to the broadcasting service in the frequency band 87-108 MHz and No. **5.43** does not apply to systems identified in *recognizing d*);

4 that frequencies below 112 MHz shall not be used for AM(R)S systems excluding the ICAO systems identified in *recognizing d*);

5 that any AM(R)S operating in the frequency band 108-117.975 MHz shall meet SARPs requirements published in Annex 10 of the ICAO Convention on International Civil Aviation;

6 that WRC-11 should consider, based on the results of the ITU-R studies mentioned under *invites ITU-R*, any further regulatory measure to facilitate introduction of new AM(R)S systems,

# invites ITU-R

1 to study any compatibility issues between the broadcasting and AM(R) services that may arise from the introduction of AM(R)S systems in the band 112-117.975 MHz, and to develop new or revised ITU-R Recommendations as appropriate;

2 to study any compatibility issues between the broadcasting and AM(R) services in the band 108-117.975 MHz that may arise from the introduction of appropriate digital sound broadcasting systems, described in Recommendation ITU-R BS.1114, and to develop new or revised ITU-R Recommendations as appropriate;

3 to report to WRC-11 on the results of these studies,

# instructs the Secretary-General

to bring this Resolution to the attention of ICAO.

ADD COM4/296/7 (B9/305/59) (R5/336/9)

# RESOLUTION 416 (WRC-07)

# Use of the bands 4400-4940 MHz and 5925-6700 MHz by an aeronautical mobile telemetry application in the mobile service

The World Radiocommunication Conference (Geneva, 2007),

#### considering

*a)* that there is a need to provide global spectrum to the mobile service for wideband aeronautical mobile telemetry (AMT) systems;

*b)* that studies have been conducted within ITU-R concerning the sharing and compatibility of AMT for flight testing with other services in the bands 4400-4940 MHz and 5925-6700 MHz;

c) that based on the results of these studies, in the bands 4400-4940 MHz and 5925-6700 MHz, technical and operational measures applied to AMT for flight testing purposes facilitate sharing with other services and applications in these bands;

*d)* that spectrum efficiency is enhanced in situations where new applications can be implemented compatibly in bands that are heavily occupied;

*e)* that there is extensive deployment of fixed-satellite service (FSS) earth stations in the band 5925-6425 MHz and to a lesser extent in the band 6425-6700 MHz;

f) that there is extensive deployment of fixed service stations in the bands 4400-4940 MHz and 5925-6700 MHz;

*g*) that in certain locations, availability of spectrum will be limited due to its extensive use by the various services while in other locations, this may not be the case;

*h*) that there are various techniques which can enhance sharing between co-primary services such as frequency or geographic separation;

*i*) that WRC-07 has adopted Nos. **5.440A** and **5.457C**,

## recognizing

*a)* that the bands 4400-4500 MHz and 4800-4940 MHz are allocated to the fixed and mobile services on a primary basis;

*b)* that the band 4500-4800 MHz is allocated to the fixed, fixed-satellite (space-to-Earth), and mobile services on a co-primary basis;

c) that the band 4800-4990 MHz is allocated to the radio astronomy service on a secondary basis worldwide and that No. **5.149** applies;

*d)* that the band 4825-4835 MHz referred to in *recognizing c)* is allocated on a primary basis to radio astronomy in Argentina, Australia and Canada (see No. **5.443**);

e) that No. **5.442** applies to AMT for flight testing operations in the band 4825-4835 MHz;

*f*) that the band 5925-6700 MHz is allocated to the fixed, fixed-satellite (Earth-to-space), and mobile services on a co-primary basis;

*g)* that the use of the band 4500-4800 MHz (space-to-Earth) by the FSS shall be in accordance with the provisions of Appendix **30B** (**Rev.WRC-07**) (see No. **5.441**);

h) that provisions for the coordination of terrestrial and space services exist in the Radio Regulations,

# resolves

1 that, in the bands 4400-4940 MHz and 5925-6700 MHz, administrations authorizing AMT for flight test purposes per Nos **5.440A**, **5.442** and **5.457C** shall utilize the criteria set forth below:

- emissions limited to transmission from aircraft stations only, see No. 1.83;
- in these bands, AMT in the aeronautical mobile service is not considered an application of a safety service as per No. 1.59;
- the peak e.i.r.p. density of a telemetry transmitter antenna shall not exceed -2.2 dB(W/MHz);
- transmissions limited to designated flight test areas, where flight test areas are airspace designated by administrations for flight testing;
- if operation of AMT aircraft stations is planned within 500 km of the territory of an administration in which the band 4825-4835 MHz is allocated to radio astronomy on a primary basis (see No. 5.443), consult with that administration to determine whether any special measures are needed to prevent interference to their radio astronomy observations;

- in the bands 4400-4940 MHz and 5925-6700 MHz, bilateral coordination of transmitting AMT aircraft stations with respect to receiving fixed or mobile stations must be effected if the AMT aircraft station will operate within 450 km of the receiving fixed or mobile stations of another administration. The following procedure should be used to establish whether a fixed or mobile service receiver within 450 km of the flight test area will receive an acceptable level of interference:
  - determine if the receiving fixed or mobile station's antenna main-beam axis, out to a distance of 450 km, passes within 12 km of the designated area used by transmitting AMT aircraft stations, where this distance is measured orthogonally from the main-beam axis projection on the Earth's surface to the nearest boundary of the projection of the flight test area on the Earth's surface;
  - if the main-beam axis does not intersect the flight test area or any point within the 12 km offset, the interference could be accepted. Otherwise, further bilateral coordination discussions would be needed;

2 that administrations authorizing AMT per Nos **5.440A**, **5.442** and **5.457C** in the bands 4400-4940 MHz and 5925-6700 MHz require the use of technical and/or operational measures on AMT where appropriate to facilitate sharing with other services and applications in these bands.

ADD COM4/318/10 (B11/329/43) (R6/410/78)

# **RESOLUTION 417 (WRC-07)**

# Use of the band 960-1164 MHz by the aeronautical mobile (R) service

The World Radiocommunication Conference (Geneva, 2007),

## considering

*a)* that this Conference has allocated the band 960 to 1164 MHz to the aeronautical mobile (R) service (AM(R)S) in order to make available this frequency band for new AM(R)S systems, and in doing so enabled further technical developments, investments and deployment;

*b)* the current allocation of the frequency band 960-1164 MHz to the aeronautical radionavigation service (ARNS);

c) the use of the band 960-1215 MHz by the ARNS is reserved on a worldwide basis for the operation and development of airborne electronic aids to air navigation and any directly associated ground-based facilities per No. **5.328**;

*d)* that new technologies are being developed to support communications and air navigation, including airborne and ground surveillance applications;

*e)* that this new allocation is intended to support the introduction of applications and concepts in air traffic management which are data intensive and which could support data links that carry safety critical aeronautical data;

*f*) that in countries listed in No. **5.312** the frequency band 960-1164 MHz is also used by systems in the ARNS for which standards and recommended practices (SARPs) have not been developed nor published by the International Civil Aviation Organization (ICAO);

*g)* that, furthermore, the frequency band 960-1164 MHz is also used by a non-ICAO system operating in the ARNS that has characteristics similar to those of ICAO standard distance measuring equipment;

*h*) that this allocation was made knowing that studies are ongoing with respect to the technical characteristics, sharing criteria and sharing capabilities;

*i)* that the frequency band 117.975-137 MHz currently allocated to the AM(R)S is reaching saturation within certain areas of the world, therefore that band would not be available to support additional medium- and long-range data communications;

*j*) that, additional information is needed on the new technologies which will be used, other than the AM(R)S system identified in *recognizing c*), the amount of spectrum required, and the characteristics and sharing capabilities/conditions. Therefore, studies are urgently required on which AM(R)S systems will be used, the amount of spectrum required and the characteristics and conditions for sharing with ARNS systems,

#### recognizing

*a)* that precedence must be given to the ARNS operating in the frequency band 960-1164 MHz;

*b)* that Annex 10 of the Convention of the ICAO contains SARPs for aeronautical radionavigation and radiocommunication systems used by international civil aviation;

*c)* that all compatibility issues between the ICAO Standard Universal Access Transceiver (UAT) and other systems which operate in the same frequency range, excluding the system identified in *considering f*), have been addressed;

*d)* that in the frequency band 1024-1164 MHz the sharing conditions are more complex than in the band 960-1024 MHz,

#### noting

that, excluding the system identified in *recognizing c*), no compatibility criteria currently exist between AM(R)S systems proposed for operations in the frequency band 960-1164 MHz and the existing aeronautical systems in the band,

#### resolves

1 that any AM(R)S system operating in the frequency band 960-1164 MHz shall meet SARPs requirements published in Annex 10 of the ICAO Convention on International Civil Aviation;

2 that any AM(R)S systems operating in the band 960-1164 MHz shall not cause harmful interference to, nor claim protection from, and shall not impose constraints on the operation and planned development of aeronautical radionavigation systems in the same band;

3 that compatibility studies between AM(R)S systems operating in the band 960-1164 MHz and ARNS systems in *considering f*) and g) need to be conducted to develop sharing conditions to ensure that the conditions of *resolves* 2 are satisfied, and that ITU-R Recommendations are developed as appropriate;

4 that the result of the studies pursuant to *resolves* 3 shall be reported to WRC-11 and the decision should be taken by WRC-11 to review, if appropriate, regulatory provisions in *resolves* 2 taking into account protection requirements of ARNS systems identified in *considering f*) and *g*) and the need for global facilitation of AM(R)S operating in accordance with ICAO standards;

5 that frequencies in the band 960-1164 MHz shall not be used by an AM(R)S system, except for the AM(R)S system identified in *recognizing c*), until all potential compatibility issues with the ARNS and, as necessary, the radionavigation-satellite service (RNSS) in the adjacent band have been resolved, also taking into account *recognizing d*),

## invites

administrations and ICAO, for the purposes of conducting the ITU-R studies mentioned in *resolves* 3 and 5, to provide to ITU-R the technical and operational characteristics of systems involved,

# invites ITU-R

1 to conduct studies in accordance with *resolves* 3 and 5 on operational and technical means to facilitate sharing between AM(R)S systems operating in the band 960-1164 MHz and ARNS systems identified in *considering f* ) and g);

2 to conduct studies in accordance with *resolves* 5 on operational and technical means to facilitate sharing between AM(R)S systems operating in the band 960-1164 MHz and the RNSS operating in the band 1164-1215 MHz;

3 to report the results of the studies to WRC-11,

instructs the Secretary-General

to bring this Resolution to the attention of ICAO.

ADD COM4/380/9 (B17/404/69)

# RESOLUTION 418 (WRC-07)

# Use of the band 5091-5250 MHz by the aeronautical mobile service for telemetry applications

The World Radiocommunication Conference (Geneva, 2007),

#### considering

*a)* that there is a need to provide global spectrum to the mobile service for wideband aeronautical telemetry systems;

b) that the operation of aircraft stations is subject to national and international rules and regulations;

c) that the frequency band 5030-5150 MHz is allocated to the aeronautical radionavigation service on a primary basis;

*d)* that the allocation of the 5091-5250 MHz band to the fixed-satellite service (Earth-to-space) is limited to feeder links of non-geostationary satellite systems in the mobile-satellite service;

*e)* that the band 5 000-5 150 MHz is also allocated to the aeronautical mobile-satellite (R) service on a primary basis, subject to agreement obtained under No. **9.21**;

*f*) that this Conference allocated the band 5091-5150 MHz to the aeronautical mobile service on a primary basis subject to No. **5.444B**;

g) that the band 5150-5250 MHz is also allocated to the mobile, except aeronautical mobile, service on a primary basis;

*h*) that this Conference additionally allocated the band 5150-5250 MHz to the aeronautical mobile service on a primary basis, subject to No. **5.446C**;

*i)* that aeronautical mobile telemetry (AMT) in the aeronautical mobile service is not considered an application of a safety service as defined in No. **1.59**,

## noting

*a)* that results of studies conducted in accordance with Resolution **230 (Rev.WRC-03)** show the feasibility of using the band 5091-5250 MHz for the aeronautical mobile service on a primary basis, limited to transmissions of telemetry for flight testing, under certain conditions and arrangements;

*b)* that the identification by ITU-R of technical and operational requirements for aircraft stations operating in the band 5091-5250 MHz should prevent unacceptable interference to other services;

*c)* that the band 5091-5150 MHz is to be used for the operation of the international standard microwave landing system (MLS) for precision approach and landing;

*d)* that MLS can be protected through the implementation of an adequate separation distance between an aeronautical mobile service transmitter to support telemetry and MLS receivers;

*e)* that ITU-R studies have generated methods, described in Report ITU-R M.2118, for ensuring compatibility and sharing between the aeronautical mobile service and the fixed-satellite service operating in the band 5091-5250 MHz, which result in interference of no more than 1%  $\Delta T_{satellite}/T_{satellite}$  from AMT aircraft station transmissions to fixed-satellite service spacecraft receivers;

*f*) that a method to facilitate sharing between MLS and aeronautical mobile service is contained in Recommendation ITU-R M.1829;

*g*) that Recommendation ITU-R M.1828 provides the technical and operational requirements for aircraft stations of the aeronautical mobile service, limited to transmissions of telemetry for flight testing;

*h*) that ITU-R compatibility studies have been performed for AMT, limited to flight testing; such application is for the testing of aircraft during non-commercial flights for the purpose of development, evaluation and/or certification of aircraft in airspace designated by administrations for this purpose,

# recognizing

*a)* that precedence is to be given to MLS in accordance with No. **5.444** in the frequency band 5030-5091 MHz;

*b)* that studies have been performed within ITU-R concerning the sharing and compatibility of AMT for flight testing with other services in the band 5091-5250 MHz;

c) that Resolutions **419 (WRC-07)** and **748 (WRC-07)** also provide guidance on the use of the band 5 091-5 150 MHz by the aeronautical mobile service,

## resolves

1 that administrations choosing to implement AMT shall limit AMT applications to those identified in *noting h*) in the band 5091-5250 MHz, and shall utilize the criteria set forth in Annex 1 to this Resolution;

2 that the pfd limits in § 3 and 4 of Annex 1 to this Resolution which protect terrestrial services may be exceeded on the territory of any country whose administration has so agreed,

# invites ITU-R

to continue studying the conditions and arrangements stipulated in *noting a*).

# ANNEX 1 TO RESOLUTION 418 (WRC-07)

1 In implementing aeronautical mobile telemetry (AMT), administrations shall utilize the following criteria:

- limit transmissions to those from aircraft stations only (see No. 1.83);
- the operation of aeronautical telemetry systems within the band 5091-5150 MHz shall be coordinated with administrations operating microwave landing systems (MLS) and whose territory is located within a distance D of the AMT flight area, where D is determined by the following equation:

$$D = 43 + 10^{(127.55 - 20\log(f) + E)/20}$$

where:

- D: separation distance (km) triggering the coordination
- f: minimum frequency (MHz) used by the AMT system
- *E*: peak equivalent isotropically radiated power density (dBW in 150 kHz) of the aircraft transmitter.

2 For the protection of the fixed-satellite service (FSS), a telemetry aircraft station in the band 5091-5250 MHz shall be operated in such a manner that one aircraft station transmitter power flux-density be limited to  $-198.9 \text{ dB}(W/(\text{m}^2 \cdot \text{Hz}))$  at the FSS satellite orbit for spacecraft using Earth coverage receive antennas. Such pfd limit per aircraft transmitter has been derived under the assumptions that the FSS satellite orbit is at 1414 km altitude and that a total of 21 co-frequency AMT transmitters operate concurrently within the field of view of the FSS satellite. In case of fewer than 21 AMT co-frequency transmitters operating simultaneously in view of the satellite, the transmitter power can be adjusted so as not to exceed an aggregate pfd at the satellite of  $-185.7 \text{ dB}(W/(\text{m}^2 \cdot \text{Hz}))$ , which corresponds to a  $\Delta T_{satellite}/T_{satellite}$  of 1%.

3 For the protection of the mobile service in the 5150-5250 MHz frequency band, the maximum pfd produced at the surface of the Earth by emissions from an aircraft station of an aeronautical mobile service system, limited to transmissions of telemetry for flight testing, shall not exceed:  $-79.4 \text{ dB}(\text{W}/(\text{m}^2 \cdot 20 \text{ MHz})) - G_r(\theta)$ .

 $G_r(\theta)$  represents the mobile service receiver antenna gain versus elevation angle  $\theta$  and is defined as follows:

| Elevation angle, θ<br>(degrees) | Gain G <sub>r</sub> (θ)<br>(dBi) |
|---------------------------------|----------------------------------|
| $45 < \theta \le 90$            | -4                               |
| $35 < \theta \le 45$            | -3                               |
| $0 < \theta \le 35$             | 0                                |
| $-15 < \theta \le 0$            | -1                               |
| $-30 < \theta \leq -15$         | -4                               |
| $-60 < \theta \le -30$          | -6                               |
| $-90 < \theta \le -60$          | -5                               |

#### Wireless access system elevation antenna pattern

4 For the protection of the aeronautical mobile (R) service (AM(R)S) in the frequency band 5091-5150 MHz, the maximum pfd produced at the surface of the Earth, where AM(R)S may be deployed in accordance with No. **5.444B**, by emissions from an aircraft station of an aeronautical mobile service system, limited to transmissions of telemetry for flight testing, shall not exceed:  $-89.4 \text{ dB}(W/(\text{m}^2 \cdot 20 \text{ MHz})) - G_r(\theta)$ .

 $G_r(\theta)$  represents the mobile service receiver antenna gain versus elevation angle  $\theta$  and is defined as follows:

$$G_r(\theta) = \max[G_1(\theta), G_2(\theta)]$$

$$G_1(\theta) = 6 - 12 \left(\frac{\theta}{27}\right)^2$$

$$G_2(\theta) = -6 + 10 \log \left[ \left( \max \left\{ \frac{|\theta|}{27}, 1 \right\} \right)^{-1.5} + 0.7 \right]$$

where:

- $G(\theta)$ : gain relative to an isotropic antenna (dBi)
  - ( $\theta$ ): absolute value of the elevation angle relative to the angle of maximum gain (degrees).

ADD COM4/380/11 (B17/404/71)

# RESOLUTION 419 (WRC-07)

# Considerations for use of the band 5091-5150 MHz by the aeronautical mobile service for certain aeronautical applications

The World Radiocommunication Conference (Geneva, 2007),

#### considering

*a)* the current allocation of the 5091-5150 MHz band to the fixed-satellite (FSS) (Earth-to-space), which is limited to feeder links of non-geostationary-satellite systems in the mobile-satellite service;

b) the current allocation of the frequency band 5000-5150 MHz to the aeronautical mobile-satellite (R) service, subject to agreement obtained under No. **9.21**, and the aeronautical radionavigation service (ARNS);

*c)* that this Conference allocated the band 5091-5150 MHz to the aeronautical mobile service (AMS) on a primary basis, subject to No. **5.444B**,

#### recognizing

*a)* that precedence is to be given to the microwave landing system (MLS) in accordance with No. **5.444** in the frequency band 5030-5091 MHz;

*b)* that Resolution **114 (Rev.WRC-03)** applies to the sharing conditions between FSS and ARNS in the band 5 091-5 150 MHz;

c) that Resolutions **418 (WRC-07)** and **748 (WRC-07)** also provide guidance on the use of the band 5 091-5 150 MHz by AMS,

#### noting

that Recommendation ITU-R M.1827 describes methods for ensuring compatibility between AMS for aeronautical security applications and FSS operating in the band 5091-5150 MHz,

#### resolves

1 that the use of AMS for aeronautical applications described in *noting* above is limited to stations providing confidential radiocommunications intended for systems used in response to interruption of aircraft operations that have not been permitted by the appropriate authorities;

2 that AMS stations for such aeronautical applications shall be designed to operate in accordance with Recommendation ITU-R M.1827;

3 that administrations, in making assignments, shall ensure that requirements for the aeronautical mobile (R) service take precedence over those of AMS for applications described in *resolves* 1 and 2 above.

ADD COM4/380/12 (B17/404/72)

# RESOLUTION 420 (WRC-07)

# Consideration of the frequency bands between 5000 and 5030 MHz for aeronautical mobile (R) service surface applications at airports

The World Radiocommunication Conference (Geneva, 2007),

## considering

a) the current allocation of the frequency band 5000-5010 MHz to the aeronautical mobile-satellite (R) service (AMS(R)S), subject to agreement obtained under No. 9.21, the aeronautical radionavigation service (ARNS) and the radionavigation-satellite service (RNSS) (Earth-to-space);

*b)* the current allocation of the frequency band 5010-5030 MHz to AMS(R)S, subject to agreement obtained under No. **9.21**, ARNS and RNSS (space-to-Earth and space-to-space);

*c)* the current allocation of the frequency band 4990-5000 MHz to the radio astronomy service;

*d)* that this Conference has additionally allocated the band 5091-5150 MHz to the aeronautical mobile (R) service (AM(R)S), for use by systems operating in accordance with international aeronautical standards, limited to surface applications at airports;

*e)* that the International Civil Aviation Organization (ICAO) is in the process of identifying the technical and operating characteristics of such AM(R)S systems, and that initial estimates for associated spectrum requirements are approximately 60-100 MHz in some portion of the band  $5_{000-5150}$  MHz (Report ITU-R M.2120);

*f*) that the band 5091-5150 MHz may not provide sufficient spectrum capacity to satisfy the requirement identified in *considering e*), and therefore additional spectrum may be required;

*g*) that the protection requirements for the radio astronomy service are given in Recommendation ITU-R RA.769,

## recognizing

*a)* that the RNSS allocations in these bands were made at WRC-2000;

*b)* that RNSS currently operates in the Earth-to-space direction in the band 5000-5010 MHz, and needs access to the space-to-Earth allocation in 5010-5030 MHz for service and feeder links in the longer term;

*c)* that RNSS and AM(R)S systems planned in the 5 GHz range are still evolving, and that technical characteristics and operational parameters for these systems have not been fully established within ITU-R;

*d)* that protection of RNSS and the radio astronomy service must first be demonstrated before additional services can be allocated in the bands between 5000-5030 MHz;

*e)* that, currently, there are no agreed studies within ITU-R for AM(R)S to ensure protection of RNSS and the radio astronomy service,

## resolves

1 that ITU-R investigate, with priority, AM(R)S spectrum requirements for surface applications in the 5 GHz range, in order to determine if they can be fulfilled in the band 5091-5150 MHz;

2 that ITU-R further investigate, if necessary, the feasibility of an allocation for AM(R)S for surface applications at airports, study the technical and operational issues relating to the protection of RNSS in the bands between 5000 and 5030 MHz and of the radio astronomy service in the band 4990-5000 MHz from AM(R)S, and develop appropriate Recommendations;

3 that WRC-11 consider results of the above studies and take appropriate actions,

# invites

1 administrations and ICAO to supply technical and operational characteristics for AM(R)S necessary for compatibility studies, and to participate actively in the studies;

2 administrations to supply technical and operational characteristics and protection criteria for RNSS necessary for compatibility studies, and to participate actively in the studies,

# instructs the Secretary-General

to bring this Resolution to the attention of ICAO.

ADD PLEN/408/2 (B24/419/5)

# RESOLUTION 421 (WRC-07)

# Consideration of appropriate regulatory provisions for the operation of unmanned aircraft systems

The World Radiocommunication Conference (Geneva, 2007),

## considering

*a)* that worldwide use of unmanned aircraft systems (UAS) is expected to increase significantly in the near future;

b) that unmanned aircraft need to operate seamlessly with piloted aircraft in nonsegregated airspaces and that there is a need to provide globally harmonized spectrum for that purpose;

*c)* that the safe flight operation of UAS needs reliable communication links and associated spectrum, especially for the remote pilot to command and control the flight and to relay the air traffic control communications;

*d)* that the safe flight operation of UAS necessitates advanced techniques to detect and track nearby aircraft, terrain and obstacles to navigation in order to ensure the UAS avoids these objects in a manner equivalent to that achieved by manned aircraft;

*e)* that satellite radiocommunications are part of UAS operations, in particular to relay transmissions beyond the horizon and maintain safety of flight;

*f*) that there is a need to protect existing services;

g) that some applications of UAS involve high data-rate payload transmissions from the aircraft to remote stations,

# recognizing

*a)* that UAS will operate in the same environment as manned aircraft;

*b)* that some UAS will operate below or above the current conventional air traffic of manned aircraft, including in specific environments not accessible to manned aircraft, such as volcanoes, hurricanes, poisonous or electromagnetic zones;

*c)* that studies are required to provide a basis for considering regulatory changes, including additional allocations, to accommodate spectrum requirements of UAS consistent with the protection of incumbent services;

*d)* that any new allocation should not place undue constraints on services to which the frequency bands are allocated;

*e)* that this agenda item is not intended to be used to identify bands for UAS use, but rather only to propose, as necessary, new allocations or modifications to existing allocations to accommodate UAS,

#### resolves

that WRC-11 consider, based on the results of ITU-R studies:

1 the spectrum requirements and possible regulatory actions, including additional allocations, to support the remote pilot in commanding and controlling the unmanned aircraft systems and in relaying the air traffic control communications, as mentioned in *considering c*);

2 the spectrum requirements and possible regulatory actions, including additional allocations, to support the safe operation of unmanned aircraft systems not covered by *resolves* 1, as mentioned in *considering d*),

# invites ITU-R

1 to conduct in time for WRC-11 the necessary studies leading to technical, regulatory and operational recommendations to the Conference, enabling that Conference to decide on appropriate allocations for the operation of UAS;

2 that the studies referred to in *invites ITU-R* 1 should include sharing and compatibility studies with services already having allocations in those bands;

3 to produce a report or a recommendation, as appropriate, on how to accommodate the radiocommunication requirements for UAS payloads,

# further invites

the International Civil Aviation Organization (ICAO), the International Air Transport Association (IATA), administrations and other organizations concerned to participate in the studies identified in *invites ITU-R* above,

# requests the Secretary-General

to bring this Resolution to the attention of ICAO.

MOD COM4/380/74 (B19/413/25)

# RESOLUTION 517 (Rev.WRC-07)

# Introduction of digitally modulated emissions in the high-frequency bands between 3200 kHz and 26100 kHz allocated to the broadcasting service

The World Radiocommunication Conference (Geneva, 2007),

## considering

*a)* that digital techniques are being introduced into many existing services;

*b)* that digital techniques allow more effective utilization of the frequency spectrum than double-sideband (DSB) techniques;

*c)* that digital techniques enable reception quality to be improved;

*d)* the relevant parts of Appendix **11** concerning the digital system specification in the HF broadcasting services;

*e)* that ITU-R, in its Recommendation ITU-R BS.1514, has recommended system characteristics for digital sound broadcasts in the broadcast bands below 30 MHz;

*f*) that digital modulation techniques are expected to provide the means to achieve the optimum balance between sound quality, circuit reliability and bandwidth;

*g)* that digitally modulated emissions can, in general, provide more efficient coverage than amplitude-modulated transmissions by using fewer simultaneous frequencies and less power;

*h*) that it may be economically attractive, using current technology, to convert modern conventional DSB broadcasting systems to digital operation in accordance with *considering d*);

*i)* that some DSB transmitters have been used with digital modulation techniques without transmitter modifications;

*j*) that ITU-R is carrying out further studies on the development of broadcasting using digitally modulated emissions in the bands allocated to the broadcasting service below 30 MHz;

*k)* that a long period could be needed for the introduction of digital broadcasting, taking into account the cost impact of replacement of transmitters and receivers,

# resolves

1 that the early introduction of digitally modulated emissions as recommended by ITU-R in the HF bands between 3200 kHz and 26100 kHz allocated to the broadcasting service is to be encouraged;

2 that digitally modulated emissions shall comply with the characteristics specified in the relevant parts of Appendix 11;

3 that whenever an administration replaces a DSB emission by an emission using digital modulation techniques, it shall ensure that the level of interference is not greater than that caused by the original DSB emission, and shall use the RF protection values specified in Resolution 543 (WRC-03) and Recommendation 517 (Rev.WRC-03)\*;

4 that the continued use of DSB emissions may be reviewed by a future competent world radiocommunication conference based on administrations' experience with the introduction of digital HF broadcasting services,

# instructs the Director of the Radiocommunication Bureau

to compile and provide to the future competent world radiocommunication conference referred to in *resolves* 4 the latest available complete statistics on the worldwide distribution of digital HF broadcasting receivers and transmitters,

## invites ITU-R

to continue its studies on digital techniques in HF broadcasting with a view to assisting in the development of this technology for future use,

# invites administrations

to encourage the inclusion in all new HF broadcasting transmitters put into service after 1 January 2004 of the capability to offer digital modulation,

# further invites administrations

1 to assist the Director of the Radiocommunication Bureau by providing the relevant statistical data and to participate in ITU-R studies on matters relating to the development and introduction of digitally modulated emissions in the HF bands between 3 200 kHz and 26 100 kHz allocated to the broadcasting service;

2 to bring to the notice of transmitter and receiver manufacturers the recent results of relevant ITU-R studies on spectrum-efficient modulation techniques suitable for use at HF as well as the information referred to in *considering d*) and e), and encourage the availability of affordable low-cost digital receivers.

<sup>\*</sup> Note by the Secretariat: This Recommendation was suppressed by WRC-07.

MOD COM6/340/1 (B14/365/45) (R7/411/220)

# RESOLUTION 525 (Rev.WRC-07)

# Introduction of high-definition television systems of the broadcasting-satellite service in the band 21.4-22.0 GHz in Regions 1 and 3

The World Radiocommunication Conference (Geneva, 2007),

considering

*a)* that WARC-92 reallocated the band 21.4-22.0 GHz in Regions 1 and 3 to the broadcasting-satellite service (BSS) to be implemented after 1 April 2007;

*b)* that until 1 April 2007 the existing services operating in the band 21.4-22.0 GHz in Regions 1 and 3 in accordance with the Table of Frequency Allocations were therefore entitled to continue operating without harmful interference from other services;

*c)* that as of 1 April 2007 the introduction of high-definition television (HDTV) systems in this band is to be regulated in a flexible and equitable manner until such time as a future competent world radiocommunication conference has adopted definitive provisions for this purpose in accordance with Resolution **507** (**Rev.WRC-03**);

d) that procedures are required for the circumstances envisaged in *considering c*) above,

# further considering

*a)* that mitigation techniques for rain attenuation for the BSS have been developed and given in Recommendation ITU-R BO.1659;

*b)* that in the band 21.4-22.0 GHz in Regions 1 and 3, a reference power flux-density for the BSS has been developed and given in Recommendation ITU-R BO.1776;

*c)* that in the band 21.4-22.0 GHz in Regions 1 and 3, intra-service sharing criteria for geostationary BSS systems have been developed and given in Recommendation ITU-R BO.1785;

*d)* that in the band 21.4-22.0 GHz in Regions 1 and 3, system parameters of BSS between 17.3 GHz and 42.5 GHz and associated feeder links have been developed and given in Report ITU-R BO.2071,

noting

a) that Recommendation ITU-R BT.1201 deals with extremely high resolution imagery (EHRI);

*b)* that Recommendation ITU-R BT.1769 contains parameter values for an expanded hierarchy of large screen digital imagery (LSDI) image formats for production and international programme exchange;

*c)* that, in future BSS systems in the band 21.4-22.0 GHz, HDTV applications may include such EHRI applications as shown in Report ITU-R BT.2042,

#### recognizing

that there might have been some broadcasting satellite networks that introduced operational HDTV systems in this band before 1 April 2007 without affecting the continued operation of existing services,

#### resolves

to adopt the interim procedures contained in the Annex hereto,

#### invites all administrations

to comply with the above procedures,

#### instructs the Radiocommunication Bureau

to apply the above procedures.

# ANNEX TO RESOLUTION 525 (Rev.WRC-07)

# Interim procedures for the introduction of broadcasting-satellite service (HDTV) systems in the band 21.4-22.0 GHz in Regions 1 and 3

# Section I – General provisions

1 All services other than the broadcasting-satellite service (BSS) in the band 21.4-22.0 GHz in Regions 1 and 3 operating in accordance with the Table of Frequency Allocations may operate subject to not causing harmful interference to BSS (HDTV) systems nor claiming protection from such systems. It shall be understood that the introduction of an operational BSS (HDTV) system in the band 21.4-22.0 GHz in Regions 1 and 3 should be regulated by an interim procedure in a flexible and equitable manner until the date to be decided by WRC-11.

# Section II – Interim procedure relating to BSS (HDTV) systems

2 For the purpose of introducing and operating BSS (HDTV) systems in the band 21.4-22.0 GHz in Regions 1 and 3 before the next conference has taken decisions on definitive procedures, all relevant provisions of Articles 9 to 14 except No. 9.11 shall be applied.

3 Administrations shall, to the maximum extent possible, seek to ensure that operational BSS (HDTV) systems introduced in the band 21.4-22.0 GHz in Regions 1 and 3 have characteristics which take into account the studies of the ITU-R for the preparation of WRC-11.

MOD COM5/307/32 (B11/329/41) (R6/410/75)

# RESOLUTION 547 (Rev.WRC-07)

# Updating of the "Remarks" columns in the Tables of Article 9A of Appendix 30A and Article 11 of Appendix 30 of the Radio Regulations

The World Radiocommunication Conference (Geneva, 2007),

#### considering

*a)* that this Conference updated the "Remarks" columns in the Tables of Article 9A of Appendix **30A** and Article 11 of Appendix **30** based on the results of studies by the Radiocommunication Bureau;

*b)* that this Conference updated the Tables, included in Article 9A of Appendix **30A** and Article 11 of Appendix **30**, that specify affected or affecting networks, terrestrial stations or beams of administrations based on the results of studies by the Radiocommunication Bureau;

*c)* that it would be appropriate to update the Tables referred to in *considering b)* to reflect the changes in status of the fixed-satellite service networks and modifications to the characteristics, contained in these Tables,

#### recognizing

*a)* that the integrity of the Region 2 Plan and its associated provisions must be preserved;

*b)* that the compatibility between the broadcasting-satellite service (BSS) in Regions 1 and 3 and the other services in all three Regions must be ensured,

#### resolves

that, in order to reduce the number of affected and affecting administrations or networks, the Bureau shall carry out the required analyses following any changes in the characteristics and any suppression of assignments contained in Tables 1A and 1B of Article 9A of Appendix **30A** and in Tables 2, 3 and 4 of Article 11 of Appendix **30**,

#### instructs the Director of the Radiocommunication Bureau

to report to WRC-11 and subsequent world radiocommunication conferences on the results of the implementation of this Resolution, with a view to updating the "Remarks" columns in the Tables of Article 9A of Appendix **30A** and Article 11 of Appendix **30** as well as the Tables, contained in the same Articles, that specify affected or affecting networks, terrestrial stations or beams of administrations.

ADD COM4/211/6 (B3/224/36) (R2/266/25)

# **RESOLUTION 549 (WRC-07)**

# Use of the frequency band 620-790 MHz for existing assignments to stations of the broadcasting-satellite service

The World Radiocommunication Conference (Geneva, 2007),

#### considering

*a)* that the Regional Radiocommunication Conference, (Geneva, 2006) (RRC-06) has adopted an Agreement and associated Plans for digital terrestrial broadcasting for Region 1, except Mongolia, and the Islamic Republic of Iran, in the frequency bands 174-230 MHz and 470-862 MHz;

*b)* that a number of notices have been submitted to the Radiocommunication Bureau for satellite systems and networks in the band 620-790 MHz under No. **5.311** of the Radio Regulations (Edition of 2004);

*c)* that many administrations have extensive infrastructure for the transmission and reception of analogue and digital television signals between 620 MHz and 790 MHz;

*d)* that it is necessary to protect terrestrial services such as terrestrial television broadcasting, fixed, mobile and aeronautical radionavigation services in the band 620-790 MHz (see also Nos. **5.293**, **5.300**, **5.309** and **5.312**);

*e)* that, as a result of the transition from analogue to digital terrestrial television broadcasting, some countries plan to make available part of that band for applications in the mobile service,

#### recognizing

*a)* that, in accordance with No. **5.311**, two frequency assignments to BSS stations, "STATSIONAR-T" and "STATSIONAR-T2", in the band 620-790 MHz were notified and brought into use and that their date of bringing into use was confirmed before 5 July 2003;

b) that this Conference has deleted No. 5.311, in the light of the protection requirements of the terrestrial television systems and other terrestrial systems mentioned in *considering a*) to e) above;

*c)* that, according to the records of the Bureau, there has been no complaint of any harmful interference to or request for claiming protection for these two frequency assignments from the terrestrial television systems of any administration;

*d)* that, by Resolution 1 (RRC-06) on the broadcasting-satellite service in the band 620-790 MHz, RRC-06 *resolves to invite the 2007 World Radiocommunication Conference* "to take appropriate and necessary measures to effectively protect the broadcasting Plans adopted by RRC-06 and their subsequent evolution from the GSO-BSS and/or non-GSO BSS networks/systems which were not brought into use prior to 5 July 2003",

## further recognizing

that there is a need to authorize these two frequency assignments to the BSS stations to continue their operation in providing the broadcasting-satellite service to their intended service area,

## resolves

1 that the frequency assignments to the BSS stations, "STATSIONAR-T" and "STATSIONAR-T2", as described in *recognizing a*) and recorded in the Master International Frequency Register with a favourable finding, shall be allowed to continue to operate during the period of validity of the assignments in question if so decided by the notifying administration;

2 that any submission of a frequency assignment relating to the broadcasting-satellite service in the frequency band 620-790 MHz, received by the Radiocommunication Bureau under Articles 9 and/or 11, as the case may be, other than those referred to in *resolves* 1, shall be returned to the submitting administration,

instructs the Director of the Radiocommunication Bureau

to implement this Resolution.

ADD COM4/380/77 (B19/413/28)

# RESOLUTION 550 (WRC-07)

# Information relating to the high-frequency broadcasting service

The World Radiocommunication Conference (Geneva, 2007),

## considering

*a)* that this Conference reviewed the case for relieving congestion in certain of the HF bands allocated to the broadcasting service;

*b)* that this Conference decided to maintain the present Table of Frequency Allocations in the HF bands, in view of the rapid development and use of the bands by all services;

*c)* that, as part of a general transition away from analogue transmission systems, digital modulation is being introduced into the HF broadcasting bands;

*d)* that, in common with the other services using the HF bands, the broadcasting service has an ongoing need to review the effectiveness of its use of spectrum,

#### noting

that Resolution **517** (**Rev.WRC-07**) deals with the introduction of digitally modulated emissions in the HF bands allocated to the broadcasting service,

#### noting further

that ITU-R Study Group 6 has prepared a wide-ranging report, namely Report ITU-R BS.2105 "Information relating to the HF broadcasting service",

## resolves to invite ITU-R

to continue studies on HF broadcasting taking into account:

- technical and operational factors,
- digital transmissions, including how the introduction of these emissions will affect HF broadcasting requirements and operations,

## invites administrations and Sector Members

to participate actively in the aforementioned studies by submitting contributions to ITU-R.

ADD PLEN/408/9 (B24/419/10)

# RESOLUTION 551 (WRC-07)

# Use of the band 21.4-22 GHz for broadcasting-satellite service and associated feeder-link bands in Regions 1 and 3

The World Radiocommunication Conference (Geneva, 2007),

#### considering

*a)* that WARC-92 allocated the band 21.4-22.0 GHz in Regions 1 and 3 to the broadcasting-satellite service and the allocation came into effect on 1 April 2007;

b) that after 1 April 2007 the introduction of BSS (HDTV) systems in this band should be regulated in a flexible and equitable manner until such time as a future competent world radio-communication conference has adopted definitive provisions for this purpose in accordance with Resolution **507 (Rev.WRC-03)**;

*c)* that the interim use of this band by the broadcasting-satellite service is subject to the provisions of Resolution **525 (Rev.WRC-07)**;

*d)* that future BSS systems in the band 21.4-22.0 GHz may provide extremely high resolution imagery (EHRI) applications as shown in Recommendation ITU-R BT.1201 and Report ITU-R BT.2042;

*e)* that, based on its studies, ITU-R has established basic operating parameters of BSS systems in this band, including methods of overcoming attenuation in countries with higher rainfall (Recommendation ITU-R BO.1659 and Report ITU-R BO.2071);

*f*) that in the band 21.4-22.0 GHz in Regions 1 and 3, reference power flux-density for the BSS has been developed and given in Recommendation ITU-R BO.1776;

*g*) that in the band 21.4-22.0 GHz in Regions 1 and 3, intra-service sharing criteria for GSO BSS systems have been developed and given in Recommendation ITU-R BO.1785;

*h*) that *a priori* planning is not necessary and should be avoided as it freezes access according to technological assumptions at the time of planning and then prevents flexible use taking account of real world demand and technical developments;

*i*) that interim arrangements for the use of the bands are on a first-come-first-served basis;

*j*) that further study is needed for the spectrum usage of the band 21.4-22.0 GHz in Regions 1 and 3,

# noting

that Resolution **525** (Rev.WRC-07) identifies interim procedures for introduction of HDTV BSS systems in the band 21.4-22 GHz in Regions 1 and 3,

## resolves

1 that ITU-R continue technical and regulatory studies on harmonization of spectrum usage, including planning methodologies, coordination procedures or other procedures, and BSS technologies, in preparation for WRC-11, in the 21.4-22 GHz band and the associated feeder-link bands in Regions 1 and 3, taking into account *considering h*) and *i*);

2 that WRC-11 review the results of the studies and decide the usage of the 21.4-22 GHz band and the associated feeder-link bands in Regions 1 and 3,

## invites administrations

to participate in ITU-R studies by providing contributions.

MOD COM6/341/23 (B14/365/46) (R7/411/221)

## RESOLUTION 609 (Rev.WRC-07)

# Protection of aeronautical radionavigation service systems from the equivalent power flux-density produced by radionavigationsatellite service networks and systems in the 1164-1215 MHz frequency band

The World Radiocommunication Conference (Geneva, 2007),

considering

• • •

*d)* that WRC-03 determined that protection of the ARNS from harmful interference can be achieved if the value of the equivalent pfd (epfd) produced by all the space stations of all RNSS (space-to-Earth) systems in the 1164-1215 MHz band does not exceed the level of  $-121.5 \text{ dB}(\text{W/m}^2)$  in any 1 MHz band;

• • •

*i)* that WRC-03 decided to apply the coordination provisions of Nos. **9.12**, **9.12A** and **9.13** to RNSS systems and networks for which complete coordination or notification information, as appropriate, is received by the Bureau after 1 January 2005,

•••

resolves

...

5 that in order to allow multiple RNSS systems to operate in the frequency band 1164-1215 MHz, no single RNSS system shall be permitted to use up the entire interference allowance specified in *resolves* 1 above in any 1 MHz of the 1164-1215 MHz band (see Recommendation **608** (**Rev.WRC-07**));

...

8 the administrations participating in the consultation meeting shall designate one administration that shall communicate to the Bureau the results of any aggregate sharing determinations made in application of *resolves* 2 above, without regard to whether such determinations result in any modifications to the published characteristics of their respective systems or networks (see Recommendation **608 (Rev.WRC-07)**);

9 that administrations operating or planning to operate ARNS systems in the 1164-1215 MHz band should participate, as appropriate, in discussions and determinations relating to the *resolves* above;

10 that the methodology and the reference worst-case ARNS system antenna contained in Recommendation ITU-R M.1642-2 shall be used by administrations for calculating the aggregate epfd produced by all the space stations within all RNSS systems in the band 1164-1215 MHz,

# instructs the Radiocommunication Bureau

1 to participate in consultation meetings mentioned under *resolves* 6 and to observe carefully results of the epfd calculation mentioned in *resolves* 1;

2 to determine whether the pfd level in *recommends* 1 of Recommendation **608** (**Rev.WRC-07**) is exceeded by any subject space station, and to report the findings of this determination to the participants in the consultation meeting;

3 to publish in the International Frequency Information Circular (BR IFIC), the information referred to in *resolves* 8 and *instructs the Radiocommunication Bureau* 2,

...

. . .

# ANNEX TO RESOLUTION 609 (Rev.WRC-07)

# Criteria for application of Resolution 609 (Rev.WRC-07)

440

ADD PLEN/408/10 (B24/419/11)

# **RESOLUTION 611 (WRC-07)**

# Use of portion of the VHF band by the radiolocation service

The World Radiocommunication Conference (Geneva, 2007),

## considering

*a)* that the band below 300 MHz is primarily allocated to terrestrial services;

b) that the radiolocation service has no global primary allocations in the band 30-300 MHz;

*c)* that the frequency band 138-144 MHz is allocated to the radiolocation service on a primary basis in Region 2, the frequency band 216-225 MHz is allocated to radiolocation service on a secondary basis in Region 2, and the frequency band 223-230 MHz is also allocated to radiolocation service on a secondary basis in Region 3;

*d)* the current regional allocations to radiolocation service are used on the shared basis with other services, specifically with fixed and mobile services;

*e)* that due to extensive development of broadcasting service in the frequency bands 174-230 MHz and 470-862 MHz there is an increasing need to accommodate the existing radiolocation service operating in these bands to different frequency bands, while improving the interference mitigation techniques and introducing modern technologies;

f) that there are emerging requirements for increased resolution and range for radars operation;

*g)* that VHF radiowaves propagate well through the ionosphere, thus enabling various space object detection applications including remote space sensing and asteroid detection, as well as for defining the position of natural and artificial Earth satellites, from terrestrial-based radiolocation systems;

*h*) that Recommendation ITU-R M.1372 identifies interference reduction techniques which enhance compatibility among radar systems;

*i)* that over the horizon operation of radiolocation in VHF frequency range is technically not feasible;

*j)* that current requirements for radiolocation systems for space-object detection from terrestrial locations in portion of the band 30-300 MHz are based on 2 MHz bandwidth systems, however allocation with a wider frequency range may provide flexibility and facilitate sharing with existing services;

*k)* that, to provide adequate spectrum for new radar systems, there is a need to allocate on a primary basis worldwide additional spectrum in the 30-300 MHz frequency range,

## recognizing

*a)* that it is important to ensure radiolocation radars can be operated compatibly with the existing primary services having allocations in the portions of the VHF band;

*b)* that ITU-R initiated studies in response to Question ITU-R 237/8 on characteristics and protection criteria for radars operating in the radiolocation service in the frequency band 30-300 MHz,

## resolves

1 to consider at WRC-11 a primary allocation to the radiolocation service in the portion of the band 30-300 MHz for the implementation of new applications in the radiolocation service, with bandwidth no larger than 2 MHz, taking into account the results of ITU-R studies;

2 that the introduction of new systems in the radiolocation service shall be avoided in the frequency bands 156.4875-156.8375 MHz and 161.9625-162.0375 MHz, which are used by distress and safety applications in the maritime mobile service,

## invites ITU-R

1 to continue to study, as a matter of urgency, the technical characteristics, protection criteria, and other factors to ensure that radiolocation systems can operate compatibly with systems operating in accordance with the Table in service in the 30-300 MHz frequency range band;

2 to include the results of the above studies in one or more new or existing ITU-R Recommendations, if appropriate;

3 to complete these studies in time for WRC-11.

ADD PLEN/408/11 (B24/419/12)

# RESOLUTION 612 (WRC-07)

# Use of the radiolocation service between 3 and 50 MHz to support high-frequency oceanographic radar operations

The World Radiocommunication Conference (Geneva, 2007),

## considering

*a)* that there is increasing interest, on a global basis, in the operation of high-frequency oceanographic radars for measurement of coastal sea surface conditions to support environmental, oceanographic, meteorological, climatological, maritime and disaster mitigation operations;

*b)* that high-frequency oceanographic radars are also known in parts of the world as HF ocean radars, HF wave height sensing radars or HF surface wave radars;

c) that high-frequency oceanographic radars operate through the use of ground-wave propagation;

*d)* that high-frequency oceanographic radar technology has applications in global maritime domain awareness by allowing the long-range sensing of surface vessels, which provides a benefit to the global safety and security of shipping and ports;

*e)* that operation of high-frequency oceanographic radars provides benefits to society through environmental protection, disaster preparedness, public health protection, improved meteorological operations, increased coastal and maritime safety and enhancement of national economies;

*f*) that high-frequency oceanographic radars have been operated on an experimental basis around the world, providing an understanding of spectrum needs and spectrum sharing considerations, as well as an understanding of the benefits these systems provide;

g) that between 3 and 50 MHz, no radiolocation allocations exist;

*h*) that performance and data requirements dictate the regions of spectrum that can be used by high-frequency oceanographic radar systems for ocean observations,

# recognizing

*a)* that high-frequency oceanographic radars have been operated on an experimental basis for more than 30 years;

*b)* that developers of the experimental systems have implemented techniques to make the most efficient use of the spectrum and mitigate interference to other radio services;

c) that the objective of Question ITU-R 240/8 is to study the most appropriate frequency bands for operation of high-frequency oceanographic radars considering both radar system requirements and the protection of existing services;

d) that high-frequency oceanographic radars operate with peak power levels on the order of 50 W,

# resolves

1 to invite ITU-R to identify high-frequency oceanographic radar system applications between 3 and 50 MHz, including bandwidth requirements, appropriate portions of this band for these applications, and other characteristics necessary to conduct sharing studies;

2 to invite ITU-R to conduct sharing analyses between the radiolocation service applications identified under *resolves* 1 and incumbent services in the bands identified to be suitable for the operation of high-frequency oceanographic radar systems;

3 that, if compatibility with existing services is confirmed under *resolves* 2, to recommend that WRC-11 consider allocations to the radiolocation service in several suitable bands between 3 and 50 MHz, as determined in the ITU-R studies, each band not exceeding 600 kHz, for the operation of oceanographic radars,

# invites administrations

to contribute to the sharing studies between the radiolocation service and incumbent services in portions of the 3 to 50 MHz band identified as suitable for high-frequency oceanographic radar operations,

# invites ITU-R

to complete the necessary studies, as a matter of urgency, taking into account the present use of the allocated band, with a view to presenting, at the appropriate time, the technical information likely to be required as a basis for the work of WRC-11,

# instructs the Secretary-General

to bring this Resolution to the attention of the International Maritime Organization (IMO), World Meteorological Organization (WMO) and other international and regional organizations concerned.

ADD PLEN/408/13 (B24/419/14)

# RESOLUTION 613 (WRC-07)

# Global primary allocation to the radiodetermination-satellite service in the frequency band 2483.5-2500 MHz (space-to-Earth)

The World Radiocommunication Conference (Geneva, 2007),

#### considering

*a)* that determination of position and time using satellite systems offers great societal benefits by, for example, enabling efficiencies in transport utilization, banking and location-based services;

*b)* that the accuracy of positions and timing determined by means of transmissions from space subject to ionospheric delays can be improved using multiple frequencies;

c) that the band 2483.5-2500 MHz is allocated worldwide to the fixed, mobile and mobile-satellite services (space-to-Earth) on a primary basis;

*d)* that the band 2400-2500 MHz is also designated for industrial, scientific and medical (ISM) applications. Radiocommunication services operating within this band must accept harmful interference which may be caused by these applications. ISM equipment operating in these bands is subject to the provisions of No. **15.13**;

*e)* that the band 2483.5-2500 MHz is also allocated to radiolocation on a primary basis in Regions 2 and 3 and on a secondary basis in Region 1;

*f*) that the band 2483.5-2500 MHz is already allocated to the radiodetermination-satellite service on a primary basis in Region 2 and on a secondary basis in Region 3, and that in addition No. **5.371** specifies a secondary allocation in Region 1 and No. **5.400** a primary allocation in 22 countries of Regions 1 and 3;

g) that systems in the radiodetermination-satellite service (RDSS) already use the band 2483.5-2500 MHz (space-to-Earth) in parts of Region 3 to provide position and timing determination;

h) that in Europe a radionavigation-satellite system is under development that intends to use the band 2 483.5-2 500 MHz in response to the growing need of public end users for positioning and timing applications,

## recognizing

*a)* that mobile satellite systems using the 2483.5-2500 MHz band provide telecommunication services in many remote areas;

b) that other bands are available for radiodetermination- and radionavigation-satellite services,

#### noting

that the proposed allocation is not intended to prevent the development of other services in the same frequency band but for this to be done in a regulated manner. ITU-R may need to develop the appropriate sharing criteria, taking into account other in-band services,

## resolves to invite ITU-R

to conduct, and complete in time for WRC-11, the appropriate technical, operational and regulatory studies leading to technical and procedural recommendations to the Conference enabling it to decide whether a global primary allocation for the radiodetermination-satellite service in the frequency band 2483.5-2500 MHz (space-to-Earth) is compatible with other services in the band,

## invites administrations

to participate in the studies by submitting contributions to ITU-R.

ADD PLEN/408/16 (B24/419/16)

# RESOLUTION 614 (WRC-07)

# Use of the band 15.4-15.7 GHz by the radiolocation service

The World Radiocommunication Conference (Geneva, 2007),

# considering

*a)* that the aeronautical radionavigation service (ARNS) has an allocation on a primary basis in the frequency range 15.4-15.7 GHz;

b) that the radionavigation service is a safety service used permanently or temporarily for the safeguarding of human life (No. 1.59);

c) that in accordance with No. **4.10** Member States are to recognize that the safety aspects of radionavigation and other safety services require special measures to ensure their freedom from harmful interference; it is necessary therefore to take this factor into account in the assignment and use of frequencies;

*d)* that the mobile aspect of the aeronautical radionavigation service may require the stations of this service to be used in unspecified points;

*e)* that the fixed-satellite service has an allocation on a primary basis in the frequency range 15.43-15.63 GHz taking into account the constraints of No. **5.511A**, as well as the bands 15.4-15.43 and 15.63-15.7 GHz taking into account constraints of No. **5.511D**;

f) that there are no ICAO-standard ARNS systems operating in this band and that those ARNS systems that do use this band are radars that have similar technical and operational characteristics as radiolocation systems;

*g)* that, to provide adequate spectrum for new radar systems, there is a need to allocate on a primary basis worldwide additional spectrum in the band 15.4-15.7 GHz for the radiolocation service;

*h*) that emerging requirements for increased resolution and range accuracy necessitate wider emission bandwidths;

*i)* that radiolocation services using system low duty cycle emissions, scanning beams and interference reduction have demonstrated compatible operations with radionavigation radars in several bands (2 900-3 100 MHz, 9 000-9 200 MHz and 9 300-9 500 MHz) over many years;

*j*) that radars in the radiolocation service operate on a primary basis worldwide in the band 15.7-17.3 GHz;

*k)* that Recommendation ITU-R M.1372 identifies interference reduction techniques which enhance compatibility among radar systems;

*l*) that Report ITU-R M.2076 contains further mitigation factors for radiolocation interference to radionavigation radars in the 9 GHz band, many of which apply to the band 15.4-15.7 GHz;

*m*) that Recommendation ITU-R M.1730 provides information on the technical characteristics and protection criteria for the radiolocation service in the band 15.7-17.3 GHz,

# recognizing

*a)* that it is important to ensure radiolocation radars can be operated compatibly with the existing primary services having allocations in the band 15.4-15.7 GHz and with the radio astronomy service (RAS) in the adjacent band 15.35-15.40 GHz;

*b)* that a primary allocation worldwide may be required to give developers of radar systems operating in the radiolocation service, manufacturers and investors confidence that their systems will have the regulatory assurance to operate globally;

c) that the safety aspects of the radionavigation service in No. **1.59** require special measures to ensure the freedom of harmful interference in accordance with No. **4.10**,

resolves

to consider at WRC-11 a primary allocation to the radiolocation service in the band 15.4-15.7 GHz, taking into account the results of ITU-R studies,

# invites ITU-R

1 to study, as a matter of urgency, the technical characteristics, protection criteria, and other factors to ensure that radiolocation systems can operate compatibly with systems in the aeronautical radionavigation and fixed-satellite services in the band 15.4-15.7 GHz, taking account of the safety nature of the aeronautical radionavigation service;

2 to study, as a matter of urgency, the compatibility between the radiolocation service in the band 15.4-15.7 GHz and RAS in the adjacent band 15.35-15.40 GHz;

3 to include the results of the above studies in one or more new or existing ITU-R Recommendations;

4 to complete these studies in time for WRC-11.

MOD COM6/258/1 (B5/267/3) (R3/292/101)

# RESOLUTION 644 (Rev.WRC-07)

# Radiocommunication resources for early warning, disaster mitigation and relief operations

The World Radiocommunication Conference (Geneva, 2007),

## considering

*a)* that administrations have been urged to take all practical steps to facilitate the rapid deployment and effective use of telecommunication resources for early warning, disaster mitigation and disaster relief operations by reducing and, where possible, removing regulatory barriers and strengthening global, regional and transborder cooperation between States;

*b)* the potential of modern telecommunication technologies as an essential tool for disaster mitigation and relief operations and the vital role of telecommunications and ICT for the safety and security of relief workers in the field;

*c)* the particular needs of developing countries and the special requirements of the inhabitants living in high risk areas exposed to disasters, as well as those living in remote areas;

*d)* the work carried out by the Telecommunication Standardization Sector in standardizing the common alerting protocol (CAP), through the approval of the relevant CAP Recommendation;

*e)* that, under the Strategic Plan of the Union 2008-2011, "encouraging the effective use of telecommunications/ICTs and modern technologies during critical emergencies, as a crucial part of disaster early warning, mitigation, management and relief strategies, in light of the accelerating pace of change in the global environment and of the action lines of WSIS", is considered one of the three major priorities for ITU in this period;

f) that the majority of terrestrial networks in affected areas were damaged during recent disasters,

#### recognizing

*a)* Article 40 of the Constitution, on priority of telecommunications concerning safety of life;

*b)* Article 46 of the Constitution, on distress calls and messages;

*c)* No. 91 of the Tunis Agenda for the Information Society adopted by the second phase of the World Summit on the Information Society and in particular provision c): "Working expeditiously towards the establishment of standards-based monitoring and worldwide early-warning systems linked to national and regional networks and facilitating emergency disaster response all over the world, particularly in high-risk regions";

*d)* Resolution 34 (Rev. Doha, 2006) of the World Telecommunication Development Conference on the role of telecommunications/ICT in early warning and mitigation of disasters and humanitarian assistance, as well as ITU-D Question 22/2 "Utilization of ICT for disaster management, resources and active and passive space-based sensing systems as they apply to disaster and emergency relief situations";

*e)* Resolution 36 (Rev. Antalya, 2006) of the Plenipotentiary Conference on telecommunications/information and communication technology in the service of humanitarian assistance;

*f*) Resolution 136 (Antalya, 2006) of the Plenipotentiary Conference on the use of telecommunications/information and communication technologies for monitoring and management in emergency and disaster situations for early warning, prevention, mitigation and relief;

*g)* Resolution ITU-R 53 of the Radiocommunication Assembly (Geneva, 2007), on the use of radiocommunications in disaster response and relief;

*h)* Resolution ITU-R 55 of the Radiocommunication Assembly (Geneva, 2007), on the ITU-R studies of disaster prediction, detection, mitigation and relief,

#### noting

the close relation of this Resolution with Resolution **646** (WRC-03) on public protection and disaster relief and Resolution **647** (WRC-07) on spectrum management guidelines for emergency and disaster relief radiocommunication, and the need to coordinate activities under these Resolutions in order to prevent any possible overlap,

#### resolves

1 that the ITU Radiocommunication Sector (ITU-R) continue to study, as a matter of urgency, those aspects of radiocommunications/ICT that are relevant to early warning, disaster mitigation and relief operations, such as decentralized means of telecommunications that are appropriate and generally available, including amateur terrestrial and satellite radio facilities, mobile and portable satellite terminals, as well as the use of passive space-based sensing systems;

2 to urge the ITU-R Study Groups, taking into account the scope of ongoing studies/ activities appended to Resolution ITU-R 55 of the Radiocommunication Assembly (Geneva, 2007), to accelerate their work, particularly in the areas of disaster prediction, detection, mitigation and relief,

#### 450

instructs the Director of the Radiocommunication Bureau

1 to support administrations in their work towards the implementation of both Resolutions 36 (Rev. Antalya, 2006) and 136 (Antalya, 2006), as well as the Tampere Convention;

2 to collaborate, as appropriate, with the United Nations Working Group on Emergency Telecommunications (WGET);

3 to participate actively in, and contribute to, the ITU Global Forum on Effective Use of Telecommunications/ICT for Disaster Management: Saving Lives (Geneva, 10-12 December 2007);

4 to participate in, and contribute to, Telecommunications for Disaster Relief and Mitigation – Partnership Coordination Panel (PCP-TDR);

5 to synchronize activities between this Resolution, Resolution **646** (WRC-03) and Resolution **647** (WRC-07) to prevent a possible overlap.

ADD COM6/258/2 (B5/267/5) (R3/292/106)

# RESOLUTION 647 (WRC-07)

# Spectrum management guidelines for emergency and disaster relief radiocommunication<sup>1</sup>

The World Radiocommunication Conference (Geneva, 2007),

#### considering

*a)* the Tampere Convention on the Provision of Telecommunications Resources for Disaster Mitigation and Relief Operations (Tampere, 1998)<sup>2</sup>, an international treaty deposited with the United Nations Secretary-General, calls on the States Parties, when possible, and in conformity with their national law, to develop and implement measures to facilitate the availability of tele-communication resources for such operations;

*b)* that some administrations may have different operational needs and spectrum requirements for emergency and disaster-relief applications, depending on the circumstances;

*c)* that the immediate availability of pre-identified and pre-coordinated frequencies, and/or spectrum-flexible technologies to allow near-instantaneous decisions to make use of available spectrum, are important for successful telecommunications in the very early stages of humanitarian assistance intervention for disaster relief,

#### recognizing

*a)* Resolution 36 (Rev. Antalya, 2006) of the Plenipotentiary Conference on telecommunications/information and communication technologies (ICTs) in the service of humanitarian assistance;

*b)* Resolution 136 (Antalya, 2006) of the Plenipotentiary Conference on the use of telecommunications/information and communication technologies for monitoring and management in emergency and disaster situations for early warning, prevention, mitigation and relief;

<sup>&</sup>lt;sup>1</sup> The term "emergency and disaster relief radiocommunication" refers to radiocommunications used by agencies and organizations dealing with a serious disruption of the functioning of society, posing a significant widespread threat to human life, health, property or the environment, whether caused by accident, natural phenomena or human activity, and whether occurring suddenly or as a result of complex, long-term processes.

<sup>&</sup>lt;sup>2</sup> However, a number of countries have not ratified the Tampere Convention.

453

*c)* Resolution 34 (Rev.Doha, 2006) of the World Telecommunication Development Conference (WTDC) on the role of telecommunications/ICT in early warning and mitigation of disasters and humanitarian assistance, as well as ITU-D Question 22/2 "Utilization of ICT for disaster management, resources, and active and passive space-based sensing systems as they apply to disaster and emergency relief situations";

*d)* Resolution 48 (Doha, 2006) of WTDC on strengthening cooperation among telecommunication regulators;

*e)* Resolution **644** (**Rev.WRC-07**) on radiocommunication resources for early warning, disaster mitigation and relief operations;

*f*) Programme 6 (Least developed countries and small island developing states, and emergency communications), a revised version of which was adopted by WTDC (Doha, 2006);

g) Resolution 646 (WRC-03) on public protection and disaster relief;

*h*) Recommendation ITU-R M.1637, which offers guidance to facilitate the global circulation of radiocommunication equipment in emergency and disaster relief situations;

*i)* Report ITU-R M.2033, which contains information on some bands or parts thereof which have been designated for disaster relief operations,

## aware

of the progress made in regional organizations around the world, and in particular in regional telecommunication organizations, on matters related to emergency communications planning and response,

## recognizing further

*a)* Resolution ITU-R 55 of the Radiocommunication Assembly (Geneva, 2007), which invites the ITU-R Study Groups to take into consideration the scope of ongoing studies/activities outlined in the annex to the Resolution, and to develop guidelines related to the management of radiocommunications in disaster prediction, detection, mitigation and relief, collaboratively and cooperatively, within ITU and with organizations external to the Union, in order to avoid duplication of effort;

*b)* Resolution ITU-R 53 of the Radiocommunication Assembly (Geneva, 2007), which instructs the Director of the Radiocommunication Bureau to assist Member States with their emergency radiocommunication preparedness activities such as the listing of currently available frequencies for use in emergency situations for inclusion in a database maintained by the Bureau,

## noting

*a)* that when a disaster occurs, the disaster relief agencies are usually the first on the scene using their day-to-day communication systems, but that in most cases other agencies and organizations may also be involved in disaster relief operations;

*b)* that there is a critical requirement to perform immediate spectrum management actions, including frequency coordination, sharing and spectrum reuse, within a disaster area;

*c)* that national spectrum planning for emergency and disaster relief should take into account the need for cooperation and bilateral consultation with other concerned administrations, which can be facilitated by spectrum harmonization and/or spectrum-flexible technology, as well as agreed spectrum management guidelines pertaining to disaster relief and emergency planning;

*d)* that in times of disasters, radiocommunication facilities may be destroyed or impaired and the national regulatory authorities may not be able to provide the necessary spectrum management services for the deployment of radio systems for relief operations;

*e)* that the identification of frequency availability within individual administrations within which equipment could operate, or the use of spectrum-flexible equipment that allows for operation in various spectrum-access scenarios, may ease the interoperability and/or interworking, with mutual cooperation and consultation, especially in national, regional and cross-border emergency situations and disaster relief activities,

## noting further

*a)* that flexibility must be afforded to disaster relief agencies and organizations to use current and future radiocommunications, so as to facilitate their humanitarian operations;

*b)* that it is in the interest of administrations and disaster relief agencies and organizations to have access to updated information on national spectrum planning for emergency and disaster relief,

#### resolves

1 to encourage administrations to consider global and/or regional frequency bands/ranges for emergency and disaster relief when undertaking their national planning and to communicate this information to the Bureau;

2 to encourage administrations to maintain available frequencies for use in the very early stages of humanitarian assistance intervention for disaster relief,

#### instructs the Director of the Radiocommunication Bureau

1 to assist Member States with their emergency communication preparedness activities by establishing a database of currently available frequencies for use in emergency situations, which are not limited to those listed in Resolution **646 (WRC-03)**, and by issuing an appropriate listing, taking into account Resolution ITU-R 53 of the Radiocommunication Assembly (Geneva, 2007);

2 to maintain the database and facilitate online access thereto by administrations, national regulatory authorities, disaster relief agencies and organizations, in particular the United Nations Emergency Relief Coordinator, in accordance with the operating procedures developed for disaster situations;

3 to collaborate with the United Nations Office for the Coordination of Humanitarian Affairs and other organizations, as appropriate, in the development and dissemination of standard operating procedures and relevant spectrum management practices for use in the event of a disaster situation;

4 to take into consideration all relevant activities in ITU's other two Sectors and General Secretariat;

5 to report on the progress on this Resolution to subsequent World Radiocommunication Conferences,

#### invites ITU-R

to conduct studies as necessary, and as a matter of urgency, in support of the establishment of appropriate spectrum management guidelines applicable in emergency and disaster relief operations,

#### urges administrations

1 to participate in the emergency communication preparedness activities described above and to provide the relevant information to the Bureau concerning their national frequency allocations and spectrum management practices for emergency and disaster relief radiocommunications, taking into account Resolution ITU-R 53 of the Radiocommunication Assembly (Geneva, 2007);

2 to assist in keeping the database up to date by advising the Bureau on an ongoing basis of any modifications to the information requested above.

ADD PLEN/408/12 (B24/419/13)

# RESOLUTION 671 (WRC-07)

# Recognition of systems in the meteorological aids service in the frequency range below 20 kHz

The World Radiocommunication Conference (Geneva, 2007),

## considering

*a)* that lightning detection systems used by meteorological organizations are longestablished, passive applications which have operational, safety-of-life considerations providing warnings of extreme weather events to a range of organizations and customers including emergency services, aviation, defence, the utilities and the public;

*b)* that although lightning strikes emit electromagnetic waves over a range of frequencies, the propagation characteristics below 20 kHz make the frequency range of about 9 kHz to 20 kHz the most suitable for detection;

*c)* that to avoid interference in certain parts of the world, the centre frequency of a current international network of lightning detection stations, which had been centred on 9.765625 kHz since 1939, has recently had to be moved to 13.733 kHz;

*d)* that other lightning detection systems often use a combination of UHF and LF frequencies, but these provide more limited coverage than systems operating at VLF frequencies;

*e)* that it is expected that between 30 and 40 reception stations would be needed at VLF frequencies to provide global coverage;

f) that these systems have coexisted with services already having allocations in potential spectrum for systems in the meteorological aid service for a considerable period of time without interference,

#### recognizing

*a)* that the accurate location of lightning is important to public safety. As well as the dangers of the lightning strike itself, thunderstorms can result in intense precipitation with consequent flooding, severe icing, wind shear, turbulence and gusting winds;

*b)* that recent instances of interference have increased concerns that lightning detection systems may not be able to maintain the quality of service or to provide global coverage unless recognition is afforded to these systems in the Radio Regulations, and coordination with other services is carried out properly;

*c)* that this passive use is poorly protected at present;

*d)* that it is desirable to allocate frequencies to the meteorological aids service for lightning detection systems in spectrum which is not shared with high-power systems,

## noting

*a)* that the 3 dB bandwidth of existing lightning detection systems is approximately 2.5 kHz and hence an allocation of between 3 and 5 kHz bandwidth would be required;

b) that the proposed allocation is not intended to prevent the development of other services in the same frequency band but for this to be done in a regulated manner. ITU-R may need to develop the appropriate sharing criteria, taking into account both in-band and adjacent band services,

# resolves

1 to invite ITU-R to conduct, and complete in time for WRC-11, the required studies leading to technical and procedural recommendations to the Conference enabling it to decide on an appropriate method of providing recognition to long-established systems, including the possibility of making an allocation to the meteorological aids service in the frequency range below 20 kHz;

2 that the studies referred to in *resolves* 1, without placing constraints on existing services operating in accordance with the Radio Regulations, shall include sharing and compatibility studies with services already having allocations in potential spectrum for systems in the meteorological aids service taking into account the needs of other services,

# invites administrations

to participate in the studies by submitting contributions to ITU-R.

ADD PLEN/408/17 (B24/419/17)

# RESOLUTION 672 (WRC-07)

# Extension of the allocation to the meteorological-satellite service in the band 7750-7850 MHz

The World Radiocommunication Conference (Geneva, 2007),

## considering

*a)* that the band 7750-7850 MHz is allocated to the fixed, the meteorological-satellite (space-to-Earth) and the mobile services;

*b)* that this band is currently used by non-geostationary polar orbiting meteorological satellites transmitting typically in data dump modes to large earth stations;

*c)* the maximum contact times between satellites and corresponding earth stations occur at high latitudes resulting in optimum deployment of such earth stations at high latitudes in the northern and the southern hemispheres;

*d)* that the bandwidth requirements for transmission of data from high-resolution sensors on the next-generation non-geostationary meteorological satellites planned to be launched in the time-frame 2017-2020 are in excess of 100 MHz;

*e)* that an extension of the current allocation by 50 MHz would be necessary to accommodate future data transmission requirements;

f) that the band 7850-7900 MHz is allocated to exactly the same services as the band 7750-7850 MHz and would be a prime candidate for extension of the current allocation to the meteorological-satellite service;

*g*) that ITU-R studies conducted prior to WRC-97 concluded that sharing between the meteorological-satellite service and the fixed service is possible with ample margins resulting to the allocation of the band 7750-7850 MHz,

## recognizing

1 that the data obtained by these meteorological satellites are essential for global weather forecast, climate changes and hazard predictions;

2 that existing systems need to be duly protected,

## resolves

1 to invite ITU-R to conduct sharing analyses between non-geostationary meteorological satellites operating in the space-to-Earth direction and the fixed and mobile services in the band 7 850-7 900 MHz with a view to extending the current allocation in the space-to-Earth direction to this band;

2 to recommend that WRC-11 review the results of the studies under *resolves* 1;

3 to make appropriate modifications to the Table of Frequency Allocations with respect to *resolves* 1, based on proposals from administrations,

## invites administrations

to contribute to the sharing studies between the meteorological-satellite service and the fixed and mobile services in the frequency range 7850-7900 MHz,

## invites ITU-R

to complete the necessary studies, taking into account the present use of allocated bands, with a view to presenting its results to WRC-11.

ADD COM6/409/1 (B22/416/4)

# RESOLUTION 673 (WRC-07)

# **Radiocommunications use for Earth observation applications**

The World Radiocommunication Conference (Geneva, 2007),

## considering

*a)* that *in situ* and remote Earth observation capabilities depend on the availability of radio frequencies under a number of radio services, allowing for a wide range of passive and active applications on satellite- or ground-based platforms;

*b)* that the collection and exchange of Earth observation data are essential for maintaining and improving the accuracy of weather forecasts that contribute to the protection of life, preservation of property and sustainable development throughout the world;

*c)* that Earth observation data are also essential for monitoring and predicting climate changes, for disaster prediction, monitoring and mitigation, for increasing the understanding, modelling and verification of all aspects of climate change, and for related policy-making;

*d)* that Earth observations are also used to obtain pertinent data regarding natural resources, this being particularly crucial for the benefit of developing countries;

*e)* that Earth observations are performed for the benefit of the whole international community and all mankind, are shared among all countries and are generally available at no cost,

#### recognizing

*a)* that § 20 c) of the Plan of Action of the World Summit on Information Society (Geneva, 2003), on e-environment, calls for the establishment of monitoring systems, using information and communication technologies (ICT), to forecast and monitor the impact of natural and man-made disasters, particularly in developing countries, least developed countries and small economies;

*b)* Resolution 34 (Rev. Doha, 2006) of the World Telecommunication Development Conference, on the role of telecommunications/ICT in early warning and mitigation of disasters and humanitarian assistance;

c) ITU-D Question 22/2 "Utilization of ICT for disaster management, resources and active and passive space-based sensing systems as they apply to disaster and emergency relief situations",

# noting

*a)* that Earth observation applications are conducted under the Earth exploration-satellite (active and passive), meteorological satellite, meteorological aids and radiolocation services;

b) that some essential passive frequency bands are covered by No. 5.340,

# noting further

*a)* that the importance of Earth observation radiocommunications applications has been stressed by a number of international bodies such as the Group on Earth Observation (GEO), the World Meteorological Organization (WMO) and the Intergovernmental Panel on Climate Change (IPCC) and that collaboration of ITU-R with these bodies could be important;

b) that, in particular, GEO is leading a worldwide effort to build a Global Earth Observation System of Systems (GEOSS) to provide comprehensive and coordinated Earth observations from thousands of instruments worldwide, transforming the collected data into vital information for society and mankind;

*c)* that GEOSS provides a broad range of societal benefits, including disaster management and aspects related to human health, energy, climate, water, weather, ecosystems, agriculture and biodiversity;

*d*) that more than 90 per cent of natural disasters are climate- or weather-related;

*e)* that some essential passive Earth observation operations currently suffer radio interference resulting in erroneous data or even complete loss of data;

f) that, although meteorological and Earth observation satellites are currently only operated by a limited number of countries, the data and/or related analyses resulting from their operation are distributed and used globally, in particular by national weather services in developed and developing countries and by climate-change-related organizations,

# resolves to invite ITU-R

to carry out studies on possible means to improve the recognition of the essential role and global importance of Earth observation radiocommunications applications and the knowledge and understanding of administrations regarding the utilization and benefits of these applications,

# instructs the Director of the Radiocommunication Bureau

to include the results of these studies in his Report to WRC-11 for the purposes of considering adequate actions in response to *resolves to invite ITU-R* above, noting that neither new allocations nor additional protection would be objectives of such studies,

# invites administrations

to participate actively in the studies by submitting contributions to ITU-R.

# RESOLUTION 703 (Rev.WRC-07)

# Calculation methods and interference criteria recommended by ITU-R for sharing frequency bands between space radiocommunication and terrestrial radiocommunication services or between space radiocommunication services

The World Radiocommunication Conference (Geneva, 2007),

#### considering

*a)* that, in frequency bands shared with equal rights by space radiocommunication and terrestrial radiocommunication services, it is necessary to impose certain technical limitations and coordination procedures on each of the sharing services for the purpose of limiting mutual interference;

*b)* that, in frequency bands shared by space stations located on geostationary satellites, it is necessary to impose coordination procedures for the purpose of limiting mutual interference;

*c)* that the calculation methods and interference criteria relating to coordination procedures referred to in *considering a*) and *b*) are based upon ITU-R Recommendations;

*d)* that, in recognition of the successful sharing of the frequency bands by space radiocommunication and terrestrial radiocommunication services, and the continuing improvements in space technology and that of the Earth segment, each Radiocommunication Assembly has improved upon some of the technical criteria recommended by the preceding Assembly;

*e)* that the ITU Radiocommunication Assembly has approved a procedure for approving Recommendations between Radiocommunication Assemblies;

f) that the Constitution recognizes the right of Member States to make special arrangements on telecommunication matters; however, such arrangements shall not be in conflict with the terms of the Constitution, Convention or of the Regulations annexed thereto as far as harmful interference to the radio services of other countries is concerned;

*g*) that the use of this Resolution may reduce the need for incorporation by reference of some ITU-R Recommendations,

## is of the opinion

*a)* that future decisions of ITU-R are likely to make further changes in the recommended calculation methods and interference criteria;

*b)* that the administrations should whenever possible apply the current ITU-R Recommendations on sharing criteria when planning systems for use in frequency bands shared with equal rights between space radiocommunication and terrestrial radiocommunication services, or between space radiocommunication services,

## invites administrations

to submit contributions to the Radiocommunication Study Groups, providing information on practical results and experience of sharing between terrestrial and space radiocommunication services or between space services, which help to bring about significant improvements in coordination procedures, calculation methods and harmful interference thresholds, and thereby to optimize the available orbit/spectrum resources,

## resolves

1 that the Director of the Radiocommunication Bureau, in consultation with Study Group Chairmen, shall annually prepare a list identifying the relevant newly approved ITU-R Recommendations relating to sharing between space radiocommunication and terrestrial radiocommunication services, or between space radiocommunication services;

2 that the Director of the Radiocommunication Bureau shall, once a year, publish this list electronically for the information of all administrations.

MOD COM4/380/76 (B19/413/27)

# RESOLUTION 729 (Rev.WRC-07)

# Use of frequency adaptive systems in the MF and HF bands\*

The World Radiocommunication Conference (Geneva, 2007),

## considering

*a)* that the efficiency of spectrum use will be improved by the use of frequency adaptive systems in the MF and HF bands shared by the fixed and the mobile services;

*b)* that trials and deployment of frequency adaptive systems have been under way during the past 30 years and have demonstrated the effectiveness of such systems and improved spectrum efficiency;

- *c)* that such improved efficiency is attained through:
- shorter call set-up and improved transmission quality by selection of the most suitable assigned channels;
- reduced channel occupancy, permitting the same channels to be used by different networks, yet decreasing the probability of harmful interference;
- minimization of the transmitter power required for each transmission;
- continued optimization of the emissions owing to the sophistication of the systems;
- simple operation by the use of intelligent peripheral equipment;
- reduced need for skilled radio operators;

*d)* that following WRC-95, the Radiocommunication Bureau no longer undertakes examination with respect to the probability of harmful interference caused by new assignments recorded in the Master International Frequency Register (MIFR) in the non-planned bands below 28 MHz;

e) that WRC-97 introduced a means for notification of block assignments;

f) that frequency adaptive systems will actively contribute to the avoidance of interference since, when other signals are observed on the channel, the frequency adaptive system will move to another frequency,

<sup>\*</sup> This Resolution should be brought to the attention of ITU-D Study Group 2.

## resolves

1 that, in authorizing the operation of frequency adaptive systems in the fixed and mobile services for the MF and HF bands, administrations shall:

1.1 not make assignments in those bands:

- governed by the Appendix 25 frequency allotment Plan for the maritime mobile service or the Appendix 27 frequency allotment Plan for the aeronautical mobile (R) service;
- shared on a co-primary basis with the broadcasting service, radiodetermination service or the amateur services;
- allocated to the radio astronomy service;

1.2 avoid use which may affect frequency assignments involving safety services made in accordance with Nos. **5.155**, **5.155A** and **5.155B**;

1.3 take into account any footnotes applicable to the proposed bands and the implications regarding compatibility;

2 that frequency adaptive systems shall automatically limit simultaneous use of frequencies to the minimum necessary for communication requirements;

3 that, with a view to avoiding harmful interference, frequency adaptive systems should evaluate the channel occupancy prior to and during operation;

4 that assignments for frequency adaptive systems shall be notified to the Bureau in accordance with the provisions of Article 11 and Appendix 4.

MOD PLEN/408/15 (B24/419/2)

# RESOLUTION 734 (Rev.WRC-07)

# Studies for spectrum identification for gateway links for high-altitude platform stations in the range from 5850 to 7075 MHz

The World Radiocommunication Conference (Geneva, 2007),

#### considering

*a)* that ITU has among its purposes "to promote the extension of the benefit of the new telecommunication technologies to all the world's inhabitants" (No. 6 of the Constitution);

*b)* that systems based on new technologies using high altitude platform stations (HAPS) can potentially be used for various applications such as the provision of high-capacity services to urban and rural areas;

*c)* that provision has been made in the Radio Regulations for the deployment of HAPS in specific bands, including as base stations to serve IMT-2000 networks (Article **11**);

d) that it is desirable to have adequate provision for gateway links to serve HAPS operations;

*e)* that ITU-R has studied spectrum sharing between HAPS as a fixed service with other fixed services and with fixed-satellite services in much higher bands, as well as the regulatory considerations to avoid interference to services in neighbouring countries,

#### recognizing

*a)* that ITU-R has studied the sharing of HAPS with fixed services in part of the 6 GHz band resulting in Recommendation ITU-R F.1764, which provides a methodology for interference evaluation that could be used for sharing studies between fixed services systems and HAPS;

*b)* that as in some areas the bands may be saturated with other fixed service use and it would be desirable to have greater flexibility in the choice of spectrum for gateway operations in support of HAPS networks;

*c)* that the World Summit on the Information Society has encouraged the development and application of emerging technologies to facilitate infrastructure and network development worldwide with special focus on underserved regions and areas;

*d)* that the allocations to the fixed-satellite service in the band 5925-6425 MHz are heavily used for Earth-to-space links providing telecommunication services, and that are particularly important for the development of infrastructure in developing countries through the deployment of VSAT capabilities;

*e)* that more than 160 geostationary satellites currently in operation use frequencies in the range 5850-6725 MHz and such use will continue to grow in the future;

*f*) that the band 6725-7025 MHz is used by uplinks in the FSS Plan of Appendix **30B** of the Radio Regulations (see No. **5.441**), while the band 5150-5250 MHz is used by uplinks on non-geostationary-satellite systems (see No. **5.447A**);

g) that the Earth-to-space transmissions in the FSS described in "*recognizing*" d), e) and f) above will have levels much higher than those in HAPS systems and have therefore the potential for causing interference to HAPS receivers either on the ground or on the platform;

*h)* that in view of *recognizing g*), HAPS use of frequencies around 6 GHz may be limited by current FSS transmit earth stations while protection of HAPS receivers may limit future deployment of these FSS earth stations,

## resolves

1 to invite ITU-R to extend the sharing studies, with a view to identifying two channels of 80 MHz each for gateway links for HAPS in the range from 5850 to 7075 MHz, in bands already allocated to the fixed service, while ensuring the protection of existing services;

2 to recommend to WRC-11 to review the results of these studies, with a view to taking an appropriate decision for the deployment of HAPS gateway links to service the relevant stratospheric base station operations and support for these networks,

## encourages administrations

to contribute actively to the sharing studies in accordance with this Resolution.

MOD COM5/265/7 (B6/268/96) (R5/336/7)

# RESOLUTION 739 (Rev.WRC-07)

# Compatibility between the radio astronomy service and the active space services in certain adjacent and nearby frequency bands

The World Radiocommunication Conference (Geneva, 2007),

## considering

*a)* that adjacent or nearby primary service allocations have been made to the radio astronomy service, and to various space services, such as the fixed-satellite service (FSS), radionavigation-satellite service (RNSS), mobile-satellite service (MSS) and broadcasting-satellite service (BSS), hereafter referred to as "active space services";

*b)* that, in many cases, the frequencies used by the radio astronomy service (RAS) are chosen to study natural phenomena producing radio emissions at frequencies fixed by the laws of nature, so shifting frequency to avoid or mitigate interference problems may not be possible;

*c)* that Report ITU-R SM.2091 provides a methodology for conducting, and a framework for documenting the results of, compatibility studies between active space service and the radio astronomy service band-pairs;

*d)* that Report ITU-R SM.2091 also provides the results of compatibility studies between the radio astronomy service and an active space service in certain adjacent and nearby bands;

*e)* that appropriate consultation between administrations has the potential to lead to the development of innovative solutions and to the rapid deployment of systems;

f) that, for technical or operational reasons, more stringent spurious emission limits than the general limits in Appendix **3** may be required to protect the RAS from active services in specific bands,

# noting

*a)* that the additional burden of undertaking any technical examination should not be placed on the Radiocommunication Bureau;

*b)* that a consultation procedure, as contained in this Resolution, would not place an additional burden on the Bureau;

*c)* that Recommendation ITU-R M.1583 provides a methodology based on the equivalent power flux-density (epfd) concept for calculation of interference resulting from unwanted emissions from non-geostationary (non-GSO) satellite systems of the MSS or RNSS into radio astronomy stations;

*d)* that Recommendation ITU-R S.1586 provides a methodology based on the epfd concept for calculation of interference resulting from unwanted emissions from non-GSO systems of the FSS into radio astronomy stations;

*e)* that the methodology described in these Recommendations may also be used to study the case of non-GSO systems in the BSS;

*f*) that Recommendation ITU-R RA.1631 provides antenna patterns to be used for compatibility analyses between non-GSO systems and RAS stations, based on the epfd concept;

g) that Recommendation ITU-R RA.1513 provides acceptable levels of data loss to radio astronomy observations, stating in particular that the percentage of data loss caused by any system should be lower than 2%;

*h*) that some of the results documented in Report ITU-R SM.2091 may be used as threshold levels to initiate the consultation procedure;

*i)* that the results of successful consultation between concerned administrations would ensure that the interests of both the active and radio astronomy services are considered;

*j*) that measures taken by active space services to protect radio astronomy stations from interference may result in increased costs and/or reduced capabilities for those services;

*k)* that conversely, not taking such measures may result in additional operating costs and reduced operational effectiveness for the radio astronomy stations concerned;

*l)* that the implementation of additional interference mitigation measures at the radio astronomy station may increase operating costs and reduce observational effectiveness;

*m*) that conversely, not implementing such measures may impose upon the active space services an additional cost burden and reduction in service capability,

## recognizing

*a)* that unwanted emissions produced by stations of the active space services may cause unacceptable interference to stations of the RAS;

b) that, although some unwanted emissions from transmitters on space stations can be controlled through careful design methods and appropriate testing procedures, other unwanted emissions, such as narrow-band spurious emissions, generated by uncontrollable and/or unpredictable physical mechanisms, may only be detected after the spacecraft is launched;

c) that there is an uncertainty in the pre-launch assessment of the levels of unwanted emissions;

*d)* that it is necessary to ensure an equitable sharing of burden for achieving compatibility between the active space services and the RAS;

*e)* that for those cases where difficulties are encountered in meeting the values in Annex 1, a consultation procedure could be used to resolve the difficulties,

#### resolves

1 that an administration takes all reasonable steps to ensure that any space station or satellite system being designed and constructed to operate in the bands in Annex 1 meets the values given therein at any radio astronomy station operating in the corresponding bands identified in this Annex;

2 that in the event that during construction and prior to launch it is determined that, after having considered all reasonable means, the unwanted emissions from the space station or satellite system cannot meet the values given in Annex 1, the administration that notified the space station or satellite system contacts, as soon as possible, the administration operating the radio astronomy station to confirm that *resolves* 1 has been fulfilled, and the concerned administrations enter into a consultation process in order to achieve a mutually acceptable solution;

3 that in the event, following the space station launch, an administration operating a radio astronomy station determines that, due to unexpected circumstances, a space station or satellite system does not meet the values for unwanted emissions given in Annex 1 at that radio astronomy station, it contacts the administration that notified the space station or satellite system so that the administration that notified the space station or satellite system confirms that *resolves* 1 has been fulfilled, and the concerned administrations enter into a consultation process in order to identify further steps with a view to achieving a mutually acceptable solution;

4 that the radio astronomy stations to be taken into account in applying *resolves* 1, 2 and 3 are those which are operating in the frequency band(s) identified in Annex 1 and which are notified before the date of reception of the advance publication information of the space station or satellite system to which this Resolution applies;

5 that the space stations or satellite systems to be considered in the application of *resolves* 1 to 4 above are those designed to operate in the space service frequency bands listed in the tables of Annex 1 for which advance publication information (API) is received by the Bureau following the entry into force of the Final Acts of the appropriate conference, as specified in these tables;

6 that the objective of the consultation process in *resolves* 1, 2 and 3 is to achieve a mutually acceptable solution, using as guidance Report ITU-R SM.2091 and any other ITU-R Recommendations deemed relevant by the concerned administrations;

7 that the Bureau shall make no examination or finding with respect to this Resolution under either Article 9 or 11,

#### invites administrations

1 to take all appropriate and practicable steps, from the design phase onward, to ensure that unwanted emissions are minimized from space stations that are planned to operate in one or more space service allocations, in order to avoid exceeding the threshold levels of unwanted emissions identified in Annex 1 at any radio astronomy station;

2 to take all practicable steps, from the design phase onward, to minimize the sensitivity of radio astronomy stations to interference and to take into account the need to implement interference mitigation measures.

## ANNEX 1 TO RESOLUTION 739 (Rev.WRC-07)

## Unwanted emission threshold levels

The unwanted emission threshold levels applicable to geostationary space stations are given in Table 1-1 in terms of power flux-density (pfd) in a reference bandwidth produced at a radio astronomy station.

In Table 1-1 the unwanted emission threshold levels given in the fourth, sixth and eighth columns (associated with the reference bandwidth contained in the adjacent columns) should be met by any geostationary space station operating in the bands indicated in the second column at the radio astronomy station operating in the band mentioned in the third column.

The unwanted emission threshold levels applicable to space stations of a non-geostationary system are given in Table 1-2 in terms of the equivalent power flux-density (epfd), produced at a radio astronomy station in a reference bandwidth by all the space stations in a non-geostationary satellite system that are visible to the radio astronomy station considered, not to be exceeded during a given percentage of time, over the whole sky.

In Table 1-2 the epfd value given in the fourth, sixth and eighth columns (associated with the reference bandwidths contained in the adjacent column) should be met by all the space stations of a non-geostationary satellite system operating in the bands indicated in the second column at the radio astronomy station operating in the band mentioned in the third column. The epfd value at a given radio astronomy station shall be evaluated by using the antenna pattern and the RAS maximum antenna gain given in Recommendation ITU-R RA.1631. Guidance on the calculation of epfd can be found in Recommendations ITU-R S.1586 and ITU-R M.1583. The elevation angles of the radio astronomy station angle  $\theta_{min}$  of the radio telescope. In the absence of such information a value of 5° shall be taken. The percentage of time during which the epfd level shall not be exceeded is mentioned in Note <sup>(1)</sup> of Table 1-2.

Some sections of Report ITU-R SM.2091 indicate levels of unwanted emissions in radio astronomy bands that certain satellite systems, by design, do not exceed.

#### TABLE 1-1

## pfd thresholds for unwanted emissions from any geostationary space station at a radio astronomy station

|                                              | Space service<br>band          |                                        | Single dish, continuum<br>observations |                        | Single dish, spectral line<br>observations |                        | VLBI                    |                        | Condition of<br>application: the API<br>is received by the          |
|----------------------------------------------|--------------------------------|----------------------------------------|----------------------------------------|------------------------|--------------------------------------------|------------------------|-------------------------|------------------------|---------------------------------------------------------------------|
| Space service                                |                                |                                        | pfd <sup>(1)</sup>                     | Reference<br>bandwidth | pfd <sup>(1)</sup>                         | Reference<br>bandwidth | pfd <sup>(1)</sup>      | Reference<br>bandwidth | Bureau following<br>the entry into force<br>of the Final Acts of:   |
|                                              | (MHz)                          | (MHz)                                  | (dB(W/m <sup>2</sup> ))                | (MHz)                  | (dB(W/m <sup>2</sup> ))                    | (kHz)                  | (dB(W/m <sup>2</sup> )) | (kHz)                  |                                                                     |
| MSS (space-to-Earth)                         | 387-390                        | 322-328.6                              | -189                                   | 6.6                    | -204                                       | 10                     | -177                    | 10                     | WRC-07                                                              |
| BSS<br>MSS (space-to-Earth)                  | 1 452-1 492<br>1 525-1 559     | 1 400-1 427                            | -180                                   | 27                     | -196                                       | 20                     | -166                    | 20                     | WRC-03                                                              |
| MSS (space-to-Earth)<br>MSS (space-to-Earth) | 1 525-1 559<br>1 613.8-1 626.5 | 1 610.6-1 613.8                        | NA                                     | NA                     | -194                                       | 20                     | -166                    | 20                     | WRC-03                                                              |
| RNSS (space-to-Earth)                        | 1 559-1 610                    | 1 610.6-1 613.8                        | NA                                     | NA                     | -194                                       | 20                     | -166                    | 20                     | WRC-07                                                              |
| BSS<br>FSS (space-to-Earth)                  | 2 655-2 670                    | 2 690-2 700                            | -177                                   | 10                     | NA                                         | NA                     | -161                    | 20                     | WRC-03                                                              |
| FSS (space-to-Earth)                         | 2 670-2 690                    | 2 690-2 700<br>(in Regions 1<br>and 3) | -177                                   | 10                     | NA                                         | NA                     | -161                    | 20                     | WRC-03                                                              |
|                                              | (GHz)                          | (GHz)                                  | _                                      | -                      | -                                          | -                      | -                       | -                      |                                                                     |
| BSS                                          | 21.4-22.0                      | 22.21-22.5                             | -146                                   | 290                    | -162                                       | 250                    | -128                    | 250                    | WRC-03 for VLBI,<br>and WRC-07 for<br>other types of<br>observation |

NA: Not applicable, measurements of this type are not made in this band.

<sup>(1)</sup> Integrated over the reference bandwidth with an integration time of 2 000 s.

#### TABLE 1-2

## epfd thresholds<sup>(1)</sup> for unwanted emissions from all space stations of a non-GSO satellite system at a radio astronomy station

|                                      | Space service Radio<br>band band |                 | Single dish, continuum<br>observations |                     | Single dish, spectral line<br>observations |                     | VLBI                    |                     | Condition of application: the API |
|--------------------------------------|----------------------------------|-----------------|----------------------------------------|---------------------|--------------------------------------------|---------------------|-------------------------|---------------------|-----------------------------------|
| Space service                        |                                  | band            | band                                   | epfd <sup>(2)</sup> | Reference<br>bandwidth                     | epfd <sup>(2)</sup> | Reference<br>bandwidth  | epfd <sup>(2)</sup> | Reference<br>bandwidth            |
|                                      | (MHz)                            | (MHz)           | (dB(W/m <sup>2</sup> ))                | (MHz)               | (dB(W/m <sup>2</sup> ))                    | (kHz)               | (dB(W/m <sup>2</sup> )) | (kHz)               | of the Final Acts of:             |
| MSS (space-to-Earth)                 | 137-138                          | 150.05-153      | -238                                   | 2.95                | NA                                         | NA                  | NA                      | NA                  | WRC-07                            |
| MSS (space-to-Earth)                 | 387-390                          | 322-328.6       | -240                                   | 6.6                 | -255                                       | 10                  | -228                    | 10                  | WRC-07                            |
| MSS (space-to-Earth)                 | 400.15-401                       | 406.1-410       | -242                                   | 3.9                 | NA                                         | NA                  | NA                      | NA                  | WRC-07                            |
| MSS (space-to-Earth)                 | 1 525-1 559                      | 1 400-1 427     | -243                                   | 27                  | -259                                       | 20                  | -229                    | 20                  | WRC-07                            |
| RNSS (space-to-Earth) <sup>(3)</sup> | 1 559-1 610                      | 1 610.6-1 613.8 | NA                                     | NA                  | -258                                       | 20                  | -230                    | 20                  | WRC-07                            |
| MSS (space-to-Earth)                 | 1 525-1 559                      | 1 610.6-1 613.8 | NA                                     | NA                  | -258                                       | 20                  | -230                    | 20                  | WRC-07                            |
| MSS (space-to-Earth)                 | 1 613.8-1 626.5                  | 1 610.6-1 613.8 | NA                                     | NA                  | -258                                       | 20                  | -230                    | 20                  | WRC-03                            |

NA: Not applicable, measurements of this type are not made in this band.

<sup>(1)</sup> These epfd thresholds should not be exceeded for more than 2% of time.

<sup>(2)</sup> Integrated over the reference bandwidth with an integration time of 2 000 s.

(3) This Resolution does not apply to current and future assignments of the radionavigation-satellite system GLONASS/GLONASS-M in the band 1559-1610 MHz, irrespective of the date of reception of the related coordination or notification information, as appropriate. The protection of the radio astronomy service in the 1610.6-1613.8 MHz band is ensured and will continue to be in accordance with the bilateral agreement between the Russian Federation, the notifying administration of the GLONASS/GLONASS-M system, and IUCAF, and subsequent bilateral agreements with other administrations.

MOD COM5/230/8 (B4/234/7) (R3/292/104)

## RESOLUTION 744 (Rev.WRC-07)

## Sharing between the mobile-satellite service (Earth-to-space) and the fixed and mobile services in the band 1668.4-1675 MHz

The World Radiocommunication Conference (Geneva, 2007),

#### considering

*a)* that WRC-03 made a global allocation to the mobile-satellite service (MSS) (Earth-to-space) in the band 1668-1675 MHz and a global allocation to the MSS (space-to-Earth) in the band 1518-1525 MHz;

b) that the band 1 668.4-1 675 MHz is also allocated to the fixed and mobile services;

*c)* that due to sharing conditions between MSS (space-to-Earth) and the aeronautical mobile service for telemetry in the band 1518-1525 MHz (see No. **5.348B**), MSS operation in the United States of America is unlikely to be feasible;

*d)* that the above constraints on the MSS in the band 1518-1525 MHz therefore limit the possible use of the band 1668-1675 MHz by the MSS in the United States of America;

*e)* that the band 1670-1675 MHz is used in Canada and the United States of America for the fixed and mobile services;

*f*) that some administrations operate transportable radio-relay systems in the band 1668.4-1675 MHz which could operate as part of the fixed or mobile service allocations;

*g*) that sharing between the mobile service and the mobile-satellite service (Earth-to-space) in the band 1 668.4-1 675 MHz has been studied in Recommendation ITU-R M.1799,

#### resolves

1 that the use of the band 1668.4-1675 MHz by systems in the mobile service is limited to transportable radio-relay systems;

2 that administrations operating transportable radio-relay systems should take into account Recommendation ITU-R M.1799, which states that, to adequately protect MSS networks, the e.i.r.p. of transportable radio-relay stations should not exceed -27 dB(W/4 kHz) in the band 1 668.4-1 675 MHz in the direction of the geostationary orbit;

3 that from 1 January 2015 administrations operating such systems in the mobile service shall limit the e.i.r.p. spectral density radiated in the direction of the geostationary orbit by these systems to -27 dB(W/4 kHz) in the band 1 668.4-1 675 MHz;

4 that, in the band 1670-1675 MHz, stations in the MSS shall not claim protection from stations in the fixed and mobile services operating in Canada and the United States of America;

5 that *resolves* 1, 2 and 3 do not apply to stations in the fixed and mobile services operating in Canada and the United States of America.

ADD COM4/318/11 (B11/329/42)

## **RESOLUTION 748 (WRC-07)**

## Compatibility between the aeronautical mobile (R) service and the fixed-satellite service (Earth-to-space) in the band 5091-5150 MHz

The World Radiocommunication Conference (Geneva, 2007),

#### considering

*a)* that the allocation of the 5091-5150 MHz band to the fixed-satellite service (FSS) (Earth-to-space) is limited to feeder links of non-geostationary-satellite (non-GSO) systems in the mobile-satellite service (MSS);

*b)* that the frequency band 5000-5150 MHz is currently allocated to the aeronautical mobile-satellite (R) service (AMS(R)S), subject to agreement obtained under No. **9.21**, and to the aeronautical radionavigation service (ARNS);

*c)* that this Conference has allocated the band 5091-5150 MHz to the aeronautical mobile service (AMS) on a primary basis subject to No. **5.444B**;

*d)* that the International Civil Aviation Organization (ICAO) is in the process of identifying the technical and operating characteristics of new systems operating in the AM(R)S in the band 5091-5150 MHz;

e) that the compatibility of one AM(R)S system, to be used by aircraft operating on the airport surface, and the FSS has been demonstrated in the 5 091-5 150 MHz band;

f) that ITU-R studies have examined potential sharing among AMS applications and have shown that the aggregate interference from aeronautical security, aeronautical telemetry and AM(R)S should total no more than  $3\% \Delta T_s/T_s$ ;

g) that the frequency band 117.975-137 MHz currently allocated to the AM(R)S is reaching saturation in certain areas of the world, and therefore that band would not be available to support additional surface applications at airports;

*h*) that this new allocation is intended to support the introduction of applications and concepts in air traffic management which are data intensive, and which will support data links that carry safety-critical aeronautical data,

#### recognizing

*a)* that in the frequency band 5 030-5 091 MHz precedence is to be given to the microwave landing system (MLS) in accordance with No. **5.444**;

b) that ICAO publishes recognized international aeronautical standards for AM(R)S systems;

*c)* that Resolution **114 (Rev.WRC-03)** applies to the sharing conditions between the FSS and ARNS in the 5 091-5 150 MHz band,

#### noting

*a)* that the number of FSS transmitting stations required may be limited;

*b)* that the use of the band 5091-5150 MHz by the AM(R)S needs to ensure protection of the current or planned use of this band by the FSS (Earth-to-space);

c) that ITU-R studies describe methods for ensuring compatibility between the AM(R)S and FSS operating in the band 5091-5150 MHz, and compatibility has been demonstrated for the AM(R)S system referred to in *considering e*),

#### resolves

1 that any AM(R)S systems operating in the band 5091-5150 MHz shall not cause harmful interference to, nor claim protection from, systems operating in the ARNS;

2 that any AM(R)S systems operating in the frequency band 5091-5150 MHz shall meet the SARPs requirements published in Annex 10 of the ICAO Convention on International Civil Aviation and the requirements of Recommendation ITU-R M.1827, to ensure compatibility with FSS systems operating in that band;

3 that, in part to meet the provisions of No. **4.10**, the coordination distance with respect to stations in the FSS operating in the band 5091-5150 MHz shall be based on ensuring that the signal received at the AM(R)S station from the FSS transmitter does not exceed -143 dB(W/MHz), where the required basic transmission loss shall be determined using the methods described in Recommendations ITU-R P.525-2 and ITU-R P.526-10,

#### invites

1 administrations to supply technical and operational criteria necessary for sharing studies for the AM(R)S, and to participate actively in such studies;

2 ICAO and other organizations to actively participate in such studies,

instructs the Secretary-General

to bring this Resolution to the attention of ICAO.

ADD (R9/425/18)

### RESOLUTION 749 (WRC-07)

# Studies on the use of the band 790-862 MHz by mobile applications and by other services

The World Radiocommunication Conference (Geneva, 2007),

#### considering

*a)* that the favourable propagation characteristics of the band 470-806/862 MHz are beneficial to provide cost-effective solutions for coverage, including large areas of low population density;

*b)* that the operation of broadcasting stations and base stations in the same geographical area may create incompatibility issues;

*c)* that, according to Resolution **646** (WRC-03), the bands 764-776 MHz and 794-806 MHz are currently used in some countries for Public Protection and Disaster Relief (PPDR); and the bands 806-866 MHz (in Region 2) and 806-824 MHz and 851-869 MHz (in Region 3) are currently identified for PPDR;

*d*) that many communities are particularly underserved compared to urban centres;

*e)* that applications ancillary to broadcasting are sharing the band 470-862 MHz with the broadcasting service in all three Regions, and are expected to continue their operations in this band;

*f*) that it is necessary to adequately protect, *inter alia*, terrestrial television broadcasting and other systems in this band,

#### recognizing

*a)* that, in Article **5** of the Radio Regulations, the band 790-862 MHz, or parts of that band, is allocated, and is used on a primary basis for services other than broadcasting;

*b)* that the frequency band 470-806/862 MHz is allocated to the broadcasting service on a primary basis in all three Regions and used predominantly by this service, and that the GE06 Agreement applies in all Region 1 countries except Mongolia and one country in Region 3;

c) that the transition from analogue to digital television is expected to result in situations where the band 790-862 MHz will be used for both analogue and digital terrestrial transmission; and the demand for spectrum during the transition period may be even greater than the stand-alone usage of analogue broadcasting systems;

*d*) the switch-over to digital may result in spectrum opportunities for new applications;

*e)* the timing of the switch-over to digital is likely to vary from country to country;

*f*) that the use of spectrum for different services should take into account the need for sharing studies;

g) that the Radio Regulations provide that the identification of a given band for IMT does not preclude the use of that band by any application of the services to which it is allocated and does not establish priority in the Radio Regulations;

*h*) that the GE06 Agreement contains provisions for the terrestrial broadcasting service and other terrestrial services, a Plan for digital TV, and the List of other primary terrestrial services,

#### noting

that Resolution ITU-R 57 provides principles for the process of development of IMT-Advanced and this process is planned to start after this Conference,

#### emphasizing

*a)* that the use of the band 470-862 MHz by broadcasting and other primary services is also covered by the GE06 Agreement;

*b)* that the requirements of the different services to which the band is allocated, including mobile and broadcasting services, shall be taken into account,

#### resolves

1 to invite ITU-R to conduct sharing studies for Regions 1 and 3 in the band 790-862 MHz between the mobile service and other services in order to protect the services to which the frequency band is currently allocated;

2 to invite ITU-R to report the results of the studies referred to in *resolves* 1 for consideration by WRC-11 to take appropriate action,

#### invites administrations

to participate in the studies by submitting contributions to ITU-R.

invites the Director of the Telecommunication Development Bureau

to draw the attention of the Telecommunication Development Sector to this Resolution.

ADD COM5/372/7 (B15/396/15)

## RESOLUTION 750 (WRC-07)

# Compatibility between the Earth exploration-satellite service (passive) and relevant active services

The World Radiocommunication Conference (Geneva, 2007),

#### considering

a) that primary allocations have been made to various space services such as the fixedsatellite service (Earth-to-space), the space operation service (Earth-to-space) and the inter-satellite service and/or to terrestrial services such as the fixed service, the mobile service and the radiolocation service, hereinafter referred to as "active services", in bands adjacent or nearby to bands allocated to the Earth exploration-satellite service (EESS) (passive) subject to No. **5.340**;

*b)* that unwanted emissions from active services have the potential to cause unacceptable interference to EESS (passive) sensors;

c) that, for technical or operational reasons, the general limits in Appendix **3** may be insufficient in protecting the EESS (passive) in specific bands;

*d)* that, in many cases, the frequencies used by EESS (passive) sensors are chosen to study natural phenomena producing radio emissions at frequencies fixed by the laws of nature, and therefore shifting frequency to avoid or mitigate interference problems is not possible;

*e)* that the band 1400-1427 MHz is used for measuring soil moisture, and also for measuring sea-surface salinity and vegetation biomass;

f) that long-term protection of the EESS in the bands 23.6-24 GHz, 31.3-31.5 GHz, 50.2-50.4 GHz and 52.6-54.25 GHz is vital to weather prediction and disaster management, and measurements at several frequencies must be made simultaneously in order to isolate and retrieve each individual contribution;

*g*) that, in many cases, the bands adjacent or nearby to passive service bands are used and will continue to be used for various active service applications;

*h*) that it is necessary to ensure equitable burden sharing for achieving compatibility between active and passive services operating in adjacent or nearby bands,

#### noting

*a)* that the compatibility studies between relevant active and passive services operating in adjacent and nearby bands are documented in Report ITU-R SM.2092;

b) that Recommendation ITU-R RS.1029 provides the interference criteria for satellite passive remote sensing,

#### noting further

that, for the purpose of this Resolution:

- point-to-point communication is defined as radiocommunication provided by a link, for example a radio-relay link, between two stations located at specified fixed points;
- point-to-multipoint communication is defined as radiocommunication provided by links between a single station located at a specified fixed point (also called "hub station") and a number of stations located at specified fixed points (also called "customer stations"),

#### recognizing

that studies documented in Report ITU-R SM.2092 do not consider point-to-multipoint communication links in the fixed service in the bands 1 350-1 400 MHz and 1 427-1 452 MHz,

#### resolves

1 that unwanted emissions of stations brought into use in the bands and services listed in Table 1-1 below shall not exceed the corresponding limits in that table, subject to the specified conditions;

2 to urge administrations to take all reasonable steps to ensure that unwanted emissions of active service stations in the bands and services listed in Table 1-2 below do not exceed the recommended maximum levels contained in that table, noting that EESS (passive) sensors provide worldwide measurements that benefit all countries, even if these sensors are not operated by their country;

3 that the Radiocommunication Bureau shall not make any examination or finding with respect to compliance with this Resolution under either Article 9 or 11.

| EESS<br>(passive) band | Active<br>service band             | Active service                           | Limits of unwanted emission power from<br>active service stations in a specified bandwidth<br>within the EESS (passive) band <sup>1</sup>                                                                                                                                                                                                                                                                                              |
|------------------------|------------------------------------|------------------------------------------|----------------------------------------------------------------------------------------------------------------------------------------------------------------------------------------------------------------------------------------------------------------------------------------------------------------------------------------------------------------------------------------------------------------------------------------|
| 23.6-24.0 GHz          | 23.6-24.0 GHz 22.55-23.55 GHz Inte |                                          | -36 dBW in any 200 MHz of the EESS (passive) band<br>for non-geostationary (non-GSO) inter-satellite service (ISS)<br>systems for which complete advance publication information<br>is received by the Bureau before 1 January 2020, and<br>-46 dBW in any 200 MHz of the EESS (passive) band for<br>non-GSO ISS systems for which complete advance<br>publication information is received by the Bureau on or after<br>1 January 2020 |
| 31.3-31.5 GHz          | 31-31.3 GHz                        | Fixed<br>(excluding HAPS)                | For stations brought into use after 1 January 2012: -38 dBW in any 100 MHz of the EESS (passive) band. This limit does not apply to stations that have been authorized prior to 1 January 2012                                                                                                                                                                                                                                         |
| 50.2-50.4 GHz          | 49.7-50.2 GHz                      | Fixed-satellite<br>(E-to-s) <sup>2</sup> | For stations brought into use after the date of entry into force<br>of the Final Acts of WRC-07:<br>-10 dBW into the 200 MHz of the EESS (passive) band for<br>earth stations having an antenna gain greater than or equal to<br>57 dBi<br>-20 dBW into the 200 MHz of the EESS (passive) band for<br>earth stations having an antenna gain less than 57 dBi                                                                           |
| 50.2-50.4 GHz          | 50.4-50.9 GHz                      | Fixed-satellite<br>(E-to-s) <sup>2</sup> | For stations brought into use after the date of entry into force<br>of the Final Acts of WRC-07:<br>-10 dBW into the 200 MHz of the EESS (passive) band for<br>earth stations having an antenna gain greater than or equal to<br>57 dBi<br>-20 dBW into the 200 MHz of the EESS (passive) band for<br>earth stations having an antenna gain less than 57 dBi                                                                           |
| 52.6-54.25 GHz         | 51.4-52.6 GHz                      | Fixed                                    | For stations brought into use after the date of entry into force<br>of the Final Acts of WRC-07:<br>-33 dBW in any 100 MHz of the EESS (passive) band                                                                                                                                                                                                                                                                                  |

<sup>1</sup> The unwanted emission power level is to be understood here as the level measured at the antenna port.

<sup>2</sup> The limits apply under clear-sky conditions. During fading conditions, the limits may be exceeded by earth stations when using uplink power control.

| EESS (passive)<br>band | Active service<br>band                               | Active service                          | Recommended maximum level of unwanted emission<br>power from active service stations in a specified<br>bandwidth within the EESS (passive) band <sup>1</sup>                                                                                            |
|------------------------|------------------------------------------------------|-----------------------------------------|---------------------------------------------------------------------------------------------------------------------------------------------------------------------------------------------------------------------------------------------------------|
|                        |                                                      | Radiolocation <sup>2</sup>              | -29 dBW in the 27 MHz of the EESS (passive) band                                                                                                                                                                                                        |
|                        |                                                      | Fixed                                   | -45 dBW in the 27 MHz of the EESS (passive) band for point-to-point                                                                                                                                                                                     |
|                        | 1 350-1 400 MHz                                      | Mobile                                  | <ul> <li>-60 dBW in the 27 MHz of the EESS (passive) band for mobile service stations except transportable radio-relay stations</li> <li>-45 dBW in the 27 MHz of the EESS (passive) band for transportable radio-relay stations</li> </ul>             |
|                        | 1 427-1 429 MHz                                      | Space operation<br>(E-to-s)             | -36 dBW in the 27 MHz of the EESS (passive) band                                                                                                                                                                                                        |
| 1 400-1 427 MHz        | 1 427-1 429 MHz                                      | Mobile except<br>aeronautical<br>mobile | <ul> <li>-60 dBW in the 27 MHz of the EESS (passive) band for mobile service stations except transportable radio-relay stations<sup>3</sup></li> <li>-45 dBW in the 27 MHz of the EESS (passive) band for transportable radio-relay stations</li> </ul> |
|                        |                                                      | Fixed                                   | -45 dBW in the 27 MHz of the EESS (passive) band for point-to-point                                                                                                                                                                                     |
|                        |                                                      |                                         | -60 dBW in the 27 MHz of the EESS (passive) band for mobile service stations except transportable radio-relay stations <sup>3</sup>                                                                                                                     |
|                        | 1 429-1 452 MHz                                      | Mobile                                  | -45 dBW in the 27 MHz of the EESS (passive) band for transportable radio-relay stations                                                                                                                                                                 |
|                        | 1 429-1 432 Minz                                     |                                         | -28 dBW in the 27 MHz of the EESS (passive) band for aeronautical telemetry stations <sup>4</sup>                                                                                                                                                       |
|                        |                                                      | Fixed                                   | -45 dBW in the 27 MHz of the EESS (passive) band for point-to-point                                                                                                                                                                                     |
| 31.3-31.5 GHz          | 30.0-31.0 GHz Fixed-satelli<br>(E-to-s) <sup>5</sup> |                                         | -9 dBW into the 200 MHz of the EESS (passive) band<br>for earth stations having an antenna gain greater than or<br>equal to 56 dBi                                                                                                                      |
|                        |                                                      |                                         | -20 dBW into the 200 MHz of the EESS (passive) band<br>for earth stations having an antenna gain less than 56 dBi                                                                                                                                       |

<sup>1</sup> The unwanted emission power level is to be understood here as the level measured at the antenna port.

<sup>2</sup> The mean power is to be understood here as the total power measured at the antenna port (or an equivalent thereof) in the band 1 400-1 427 MHz, averaged over a period of the order of 5 s.

- <sup>3</sup> Stations of the mobile service for cellular systems, including those complying with Recommendation ITU-R M.1457 or IMT standards, are likely to meet this unwanted emission power level.
- <sup>4</sup> The band 1 429-1 435 MHz is also allocated to the aeronautical mobile service in eight Region 1 administrations on a primary basis exclusively for the purposes of aeronautical telemetry within their national territory (No. 5.342).
- <sup>5</sup> The recommended maximum levels apply under clear-sky conditions. During fading conditions, these levels may be exceeded by earth stations when using uplink power control.

ADD COM5/373/4 (B15/396/16)

## RESOLUTION 751 (WRC-07)

## Use of the frequency band 10.6-10.68 GHz

The World Radiocommunication Conference (Geneva, 2007),

#### considering

*a)* that the frequency band 10.6-10.7 GHz is allocated to the Earth exploration-satellite service (EESS) (passive) and to the space research service (passive) on a primary basis;

*b)* that the band 10.6-10.7 GHz is of primary interest for the measurement of rain, snow, sea state, ocean wind and soil moisture;

c) that this frequency band is used by passive sensors to study natural phenomena producing radio emissions at frequencies fixed by the laws of nature, and therefore shifting frequency to avoid or mitigate interference problems may not be possible;

*d)* that any limitation of the operation of passive sensors in the band 10.68-10.7 GHz covered by No. **5.340** would degrade the sensitivity of those sensors;

*e)* that the frequency band 10.6-10.68 GHz is also allocated to the mobile, except aeronautical mobile, and the fixed services on a primary basis;

f) that experience has shown that EESS (passive) sensors currently operating in the band 10.6-10.68 GHz are facing high interference levels from the emissions of systems of active services in some parts of the world;

*g)* that studies have concluded that appropriate sharing criteria applicable to both passive and active services would reduce this interference to a level that would permit passive sensors to operate successfully, while allowing continuing operation of active services in the same band,

#### noting

that, for the purpose of this Resolution:

- point-to-point communication is defined as radiocommunication provided by a link, for example a radio-relay link, between two stations located at specified fixed points;
- point-to-multipoint communication is defined as radiocommunication provided by links between a single station located at a specified fixed point (also called "hub station") and a number of stations located at specified fixed points (also called "customer stations");

– automatic transmit-power control (ATPC) is a technique in which the output power of a microwave transmitter is automatically varied to compensate for path propagation conditions; in normal propagation conditions, ATPC maintains the transmitter output power at a reduced level; ATPC is characterized by its range, which is defined as the difference between the maximum and minimum values of transmitted power, and has no impact on the design of the related link,

#### resolves

1 to urge administrations to take all reasonable steps to comply with the sharing criteria in Tables 1 to 4 contained in Annex 1 to this Resolution when bringing into use stations in the Earth exploration-satellite service (passive), the fixed service and the mobile, except aeronautical mobile, service, noting that EESS (passive) sensors provide worldwide measurements that benefit all countries, even if these sensors are not operated by their country;

2 that the Radiocommunication Bureau shall not make any examination or finding with respect to compliance with this Resolution under either Article 9 or 11.

## ANNEX 1 TO RESOLUTION 751 (WRC-07)

## Sharing criteria in the band 10.6-10.68 GHz

#### TABLE 1

#### Earth exploration-satellite service (passive)

| Parameter                                                                                                                                                                            | Value                     |
|--------------------------------------------------------------------------------------------------------------------------------------------------------------------------------------|---------------------------|
| Incidence angle (defined as the angle at the Earth's surface between the local vertical and the direction of the passive sensor)                                                     | $\leq 60^{\circ}$         |
| Spatial resolution (defined as the maximum cross-section of the passive sensor $-3$ dB contour on the Earth's surface)                                                               | $\leq$ 50 km (See Note 1) |
| Main-beam efficiency (defined as the energy of main and cross-polarization components within 2.5 times the $-3$ dB beamwidth region, relative to the total energy within all angles) | $\geq$ 85% (See Note 1)   |

NOTE 1 – These parameters only apply to real-aperture EESS (passive) systems.

#### TABLE 2

#### Stations of point-to-point systems in the fixed service

| Parameter                                     | Value                       |
|-----------------------------------------------|-----------------------------|
| Maximum elevation angle                       | 20°                         |
| Maximum transmitter power at the antenna port | -15 dBW (See Notes 2 and 3) |

NOTE 2 – In the case of point-to-point systems using ATPC, the maximum transmitter power at the antenna port may be increased by a value corresponding to the ATPC range, up to a maximum of -3 dBW.

NOTE 3 – In the case of point-to-point fixed service used for unidirectional transmissions for broadcasting applications, the maximum transmitter power at the antenna port may be increased up to -3 dBW. For such applications, administrations are urged to limit the off-axis e.i.r.p. above 20° elevation to a level of -10 dBW.

#### TABLE 3

#### Stations of point-to-multipoint systems in the fixed service

| Parameter                                                     | Value                |
|---------------------------------------------------------------|----------------------|
| Hub stations (See Note 4)                                     |                      |
| Maximum transmitter power at the antenna port                 | -7 dBW               |
| Maximum off-axis e.i.r.p. above 20° from the horizontal plane | -6 dBW               |
| Maximum off-axis e.i.r.p. above 45° from the horizontal plane | -11 dBW              |
| Maximum off-axis e.i.r.p. at 90° from the horizontal plane    | -13 dBW              |
| Customer stations (See Note 4)                                |                      |
| Maximum elevation angle                                       | 20°                  |
| Maximum transmitter power at the antenna port                 | -8 dBW               |
| Maximum off-axis e.i.r.p. above 45° from the horizontal plane | -18 dBW (See Note 5) |

NOTE 4 – Administrations planning point-to-multipoint deployment in the band 10.6-10.68 GHz, paired with another frequency band, are encouraged to only deploy return links (i.e. emissions from customer stations) in the 10.6-10.68 GHz band.

NOTE 5 – In the case of point-to-multipoint systems using ATPC, the maximum transmitter power at the antenna port may be increased by a value corresponding to the ATPC range, up to a maximum of -3 dBW.

#### TABLE 4

#### Stations in the mobile service

| Parameter                                     | Value                |  |  |
|-----------------------------------------------|----------------------|--|--|
| Maximum transmitter power at the antenna port | -17 dBW (See Note 6) |  |  |

NOTE 6 – In the case of mobile service systems used for broadcasting applications, the maximum transmitter power at the antenna port may be increased up to -3 dBW. For such applications, administrations are urged to limit the off-axis e.i.r.p. above 20° elevation to a level of -10 dBW.

ADD COM5/373/8 (B15/396/17)

## RESOLUTION 752 (WRC-07)

## Use of the frequency band 36-37 GHz

The World Radiocommunication Conference (Geneva, 2007),

#### considering

*a)* that the frequency band 36-37 GHz is allocated to the Earth exploration-satellite service (EESS) (passive) and to the space research service (passive) on a primary basis;

*b)* that the band 36-37 GHz is of primary interest for the measurement of rain, snow, ocean ice and water vapour;

c) that this frequency band is used by passive sensors to study natural phenomena producing radio emissions at frequencies fixed by the laws of nature, and therefore shifting frequency to avoid or mitigate interference problems may not be possible;

*d)* that the frequency band 36-37 GHz is also allocated to the fixed service and to the mobile service on a primary basis;

*e)* that the EESS (passive) operating in the band 36-37 GHz may suffer from interference from the emissions of systems of active services;

f) that studies have concluded that appropriate sharing criteria applicable to both passive and active services would reduce this interference to a level that would permit passive sensors to operate successfully in this band, while allowing continuing operation of active services in the same band,

#### noting

that, for the purpose of this Resolution:

- point-to-point communication is defined as radiocommunication provided by a link, for example a radio-relay link, between two stations located at specified fixed points;
- point-to-multipoint communication is defined as radiocommunication provided by links between a single station located at a specified fixed point (also called "hub station") and a number of stations located at specified fixed points (also called "customer stations");

- automatic transmit-power control (ATPC) is a technique in which the output power of a microwave transmitter is automatically varied to compensate for path propagation conditions; in normal propagation conditions, ATPC maintains the transmitter output power at a reduced level; ATPC is characterized by its range, which is defined as the difference between the maximum and minimum values of transmitted power,

#### resolves

1 that, in order to facilitate sharing between active and passive services in the band 36-37 GHz, EESS (passive) stations brought into use after the date of entry into force of the Final Acts of WRC-07 shall comply with the sharing criteria contained in Table 1 of Annex 1 to this Resolution;

2 that, in order to facilitate sharing between active and passive services in the band 36-37 GHz, stations of point-to-point systems in the fixed service brought into use after 1 January 2012 shall comply with the sharing criteria contained in Table 2 of Annex 1 to this Resolution;

3 that, in order to facilitate sharing between active and passive services in the band 36-37 GHz, stations of point-to-multipoint systems in the fixed service brought into use after the date of entry into force of Final Acts of WRC-07 shall comply with the sharing criteria contained in Table 2 of Annex 1 to this Resolution;

4 that, in order to facilitate sharing between active and passive services in the band 36-37 GHz, stations in the mobile service brought into use after the date of entry into force of the Final Acts of WRC-07 shall comply with the sharing criteria contained in Table 3 of Annex 1 to this Resolution;

5 that the Radiocommunication Bureau shall not make any examination or finding with respect to compliance with this Resolution under either Article 9 or 11.

#### 488

## ANNEX 1 TO RESOLUTION 752 (WRC-07)

## Sharing criteria in the band 36-37 GHz

#### TABLE 1

#### Earth exploration-satellite service (passive)

| Parameter                                                                                                                                                                            | Value                     |
|--------------------------------------------------------------------------------------------------------------------------------------------------------------------------------------|---------------------------|
| Incidence angle (defined as the angle at the Earth's surface between the local vertical and the direction of the passive sensor)                                                     | $\leq 60^{\circ}$         |
| Spatial resolution (defined as the maximum cross-section of the passive sensor $-3$ dB contour on the Earth's surface)                                                               | $\leq$ 50 km (See Note 1) |
| Main-beam efficiency (defined as the energy of main and cross-polarization components within 2.5 times the $-3$ dB beamwidth region, relative to the total energy within all angles) | $\geq$ 92% (See Note 1)   |

NOTE 1 - These parameters only apply to real-aperture EESS (passive) systems.

#### TABLE 2

#### **Fixed service**

| Parameter                                                          | Value                |
|--------------------------------------------------------------------|----------------------|
| Maximum elevation angle                                            | 20°                  |
| Point-to-point systems                                             |                      |
| Maximum transmitter power at the antenna port                      | -10 dBW (See Note 2) |
| Point-to-multipoint systems                                        |                      |
| Maximum transmitter power at the antenna port of hub stations      | -5 dBW               |
| Maximum transmitter power at the antenna port of customer stations | -10 dBW (See Note 2) |

NOTE 2 – In the case of fixed service systems using ATPC, the maximum transmitter power at the antenna port may be increased by a value corresponding to the ATPC range, up to a maximum of -7 dBW.

#### TABLE 3

#### Mobile service

| Parameter                                     | Value                |  |
|-----------------------------------------------|----------------------|--|
| Maximum transmitter power at the antenna port | -10 dBW (See Note 3) |  |

NOTE 3 – The maximum transmitter power at the antenna port may be increased up to -3 dBW for stations used for public safety and disaster management.

ADD PLEN/408/7 (B24/419/8)

## RESOLUTION 753 (WRC-07)

## Use of the band 22.55-23.15 GHz by the space research service

The World Radiocommunication Conference (Geneva, 2007),

#### considering

*a)* that there is growing interest around the world in the comprehensive space exploration in particular around the Moon;

*b)* that the lunar exploration missions, examining the terrain, environment and potential landing sites, will be robotic for the foreseeable future and manned in the long term;

c) that a primary space research service (space-to-Earth) allocation in the band 25.5-27.0 GHz was added to the Table of Frequency Allocations to support a wide range of space research missions;

*d)* that space research service (space-to-Earth) transmissions in the 25.5-27.0 GHz band will be used to support space research service missions in near-Earth orbit, including missions in transit to the Moon and at or near the Moon;

*e)* that the space research service (space-to-Earth) transmissions in the 25.5-27.0 GHz band will be used for both scientific data retrieval and voice/videocommunication with the Earth;

*f*) that there is a need for a companion uplink space research service (Earth-to-space) band to provide the mission data, command and control links for the lunar exploration missions;

*g)* that due to the potential for many concurrent exploration-related systems and the large bandwidth requirements of these systems, especially those supporting manned missions, it is envisaged that a total uplink bandwidth of at least several hundred MHz will be needed;

h) that the 22.55-23.15 GHz band is far enough from the 25.5-27.0 GHz band to provide adequate frequency separation;

*i)* that the 22.55-23.55 GHz band is used by data relay satellite systems to communicate with user satellites (forward links) in the existing primary inter-satellite service allocation;

*j*) that the 22.55-23.15 GHz band is the logical companion band to provide the necessary uplink bandwidth and by using the same band as data relay satellite systems in *considering i*) for radiocommunication in the Earth-to-space direction, it provides a degree of redundancy and coverage that may prove vital for future missions,

#### recognizing

1 that the band 22.55-23.55 GHz is allocated to the fixed, inter-satellite and mobile services;

2 that the inter-satellite forward links in the 22.55-23.55 GHz band are paired with inter-satellite return links in the 25.25-27.5 GHz band;

3 that non-GSO inter-satellite service links have been operating for several years and are expected to continue to operate in the 23.183-23.377 GHz band and that these links are increasingly being used in situations of emergencies and natural disasters;

4 that systems referred to in *recognizing* 1 need to be protected and their future requirements be taken into account,

#### resolves

1 to invite ITU-R to conduct sharing studies between space research service systems operating in the Earth-to-space direction and the fixed, inter-satellite and mobile services in the band 22.55-23.15 GHz, and to recommend appropriate sharing criteria for an allocation to the space research service in the Earth-to-space direction;

2 to invite WRC-11 to review the results of the studies under *resolves* 1 and consider the inclusion of the sharing criteria within the Radio Regulations and appropriate modifications to the Table of Frequency Allocations,

#### invites administrations

to contribute to the sharing studies between the space research service and the fixed, inter-satellite and mobile services in the 22.55-23.15 GHz band,

#### invites ITU-R

to complete the necessary studies, as a matter of urgency, taking into account the present use of the allocated band, with a view to presenting, at the appropriate time, the technical information likely to be required as a basis for the work of the conference,

#### instructs the Secretary-General

to bring this Resolution to the attention of the international and regional organizations concerned.

ADD PLEN/408/8 (B24/419/9)

## RESOLUTION 754 (WRC-07)

## Consideration of modification of the aeronautical component of the mobile service allocation in the 37-38 GHz band for protection of other primary services in the band

The World Radiocommunication Conference (Geneva, 2007),

#### considering

*a)* that the band 37-38 GHz is allocated on a primary basis to the fixed, mobile and space research (space-to-Earth) services, and the 37.5-38 GHz portion of this band is also allocated on a primary basis to the fixed-satellite service (space-to-Earth);

*b)* that an aeronautical mobile station can cause unacceptable interference to receivers in the fixed service (including high-density applications), as well as land mobile, maritime mobile and fixed-satellite (space-to-Earth) receivers within line-of-sight;

*c)* that an aeronautical mobile station can cause unacceptable interference to receivers in the space research service whenever it is within line-of-sight of the receiver, as indicated in Recommendation ITU-R SA.1016;

*d)* that interference from the emissions of an aeronautical mobile station to a space research service earth station receiver may significantly exceed the permissible interference levels for extended periods of time, thus jeopardizing the success of a space mission,

#### recognizing

*a)* that the Table of Frequency Allocations already excludes the operation of aeronautical mobile stations in the bands 2.29-2.3 GHz, 8.4-8.5 GHz and 22.21-22.5 GHz where the mobile service is co-allocated on a primary basis with the space research service (space-to-Earth), and in the 31.5-31.8 GHz band where the mobile service is allocated on a secondary basis;

*b)* that the Table of Frequency Allocations also already excludes the operation of aeronautical mobile stations in many bands where the mobile service is co-allocated on a primary basis with the fixed service, such as in the band 11.7-12.5 GHz and the fixed service and the fixed-satellite service (space-to-Earth), such as 7300-7750 MHz;

c) that No. **5.547** indicates that the 37-38 GHz band is available for high-density applications in the fixed service;

*d)* that use of the 37-38 GHz band is required to support the increased data requirements of planned manned and scientific missions,

#### noting

*a)* that aeronautical mobile service systems are currently neither deployed nor planned in the 37-38 GHz band;

b) that sharing studies between the space research service (space-to-Earth) and the aeronautical mobile service have already begun,

#### resolves

1 to invite ITU-R to conduct appropriate studies involving the aeronautical mobile service and the affected primary services in the band 37-38 GHz in order to determine the compatibility of the aeronautical mobile service with these other services;

2 to invite WRC-11 to review the results of the studies under *resolves* 1 and consider the inclusion of any appropriate compatibility criteria within the Radio Regulations or appropriate modifications to the Table of Frequency Allocations,

#### invites ITU-R

to complete the necessary studies, as a matter of urgency, taking into account the present use of the allocated band, with a view to presenting, at the appropriate time, the technical information likely to be required as a basis for the work of the Conference,

#### invites administrations

to contribute to the compatibility studies between the aeronautical mobile service and the other services in the 37-38 GHz band,

#### instructs the Director of the Radiocommunication Bureau

to bring this Resolution to the attention of the international and regional organizations concerned.

ADD COM6/338/3 (B12/346/17) (R6/410/80)

## RESOLUTION 804 (WRC-07)

# Principles for establishing agendas for world radiocommunication conferences

The World Radiocommunication Conference (Geneva, 2007),

#### considering

*a)* that, in accordance with No. 118 of the ITU Convention, the general scope of the agendas for world radiocommunication conferences (WRCs) should be established four to six years in advance;

*b)* Article 13 of the ITU Constitution relating to the competence and scheduling of WRCs and Article 7 of the Convention relating to their agendas;

*c)* that No. 92 of the Constitution and Nos. 488 and 489 of the Convention require conferences to be fiscally responsible;

*d)* that in Resolution 71 (Rev. Marrakesh, 2002), concerning the strategic plan of the Union, the Plenipotentiary Conference noted the increasingly complex and lengthy agendas for world radiocommunication conferences;

*e)* that Resolution 80 (Rev. Marrakesh, 2002) of the Plenipotentiary Conference and Resolution **72** (**Rev.WRC-07**) recognize the positive contribution of regional and informal groups and the need for improved efficiency and fiscal prudence;

*f*) the relevant Resolutions of previous WRCs,

#### noting

*a)* that the number of issues addressed in agendas for WRCs has been growing, and that some issues could not be resolved adequately in the time allotted to the Conference, including conference preparations;

b) that some agenda items may have a greater impact on the future of radiocommunications than others;

*c)* that the human and financial resources of ITU are limited;

*d)* that there is a need to limit the agenda of conferences, taking account of the needs of developing countries, in a manner that allows the major issues to be dealt with equitably and efficiently,

#### resolves

that the principles in Annex 1 should be used when developing future WRC agendas,

#### resolves to invite administrations

- 1 to use the template in Annex 2 in proposing agenda items for WRCs;
- 2 to participate in regional activities for the preparation of future WRC agendas.

## ANNEX 1 TO RESOLUTION 804 (WRC-07)

### Principles for establishing agendas for WRCs

A conference agenda shall include:

- 1) items assigned to it by the ITU Plenipotentiary Conference;
- 2) items on which the Director of the Radiocommunication Bureau has been requested to report;
- 3) items concerning instructions to the Radio Regulations Board and the Radiocommunication Bureau regarding their activities, and concerning the review of those activities.

In general, a conference may include on a future conference agenda an item proposed by a group of administrations or an administration, if all the following conditions are met:

- 1) it addresses issues of a worldwide or regional character;
- 2) it is expected that changes in the Radio Regulations, including WRC Resolutions and Recommendations, may be necessary;
- 3) it is expected that required studies can be completed (e.g. that appropriate ITU-R Recommendations will be approved) prior to that conference;
- 4) resources associated with the subject are kept within a range which is manageable for Member States and Sector Members, the Radiocommunication Bureau and ITU-R Study Groups, Conference Preparatory Meeting (CPM) and the Special Committee.

To the extent possible, agenda items arising from previous conferences, normally reflected in Resolutions, and which have been considered by two successive conferences, should not be considered, unless justified.

In developing the conference agenda, efforts should be made to:

- *a)* encourage regional and interregional coordination on the subjects to be considered in the preparatory process for the WRC, in accordance with Resolution **72** (**Rev.WRC-07**) and Resolution 80 (Rev. Marrakesh, 2002) of the Plenipotentiary Conference;
- *b)* include, to the extent possible, agenda items that are prepared within regional groups, taking into account the equal right of individual administrations to submit proposals for agenda items;
- *c)* ensure that proposals are submitted with an indication of priority;
- d) include in proposals an assessment of their financial and other resource implications (with the assistance of the Radiocommunication Bureau) to ensure that they are within the agreed budgetary limits for ITU-R;
- e) ensure that the objectives and scope of proposed agenda items are complete and unambiguous;
- *f*) take into account the status of the ITU-R studies related to the potential agenda items before considering them as possible candidates for future agendas;
- *g*) distinguish between items intended to result in changes to the Radio Regulations and those dealing solely with the progress of studies.

## ANNEX 2 TO RESOLUTION 804 (WRC-07)

Template for the submission of proposals for agenda items

| Subject:                                                                      |                            |
|-------------------------------------------------------------------------------|----------------------------|
| Origin:                                                                       |                            |
| Proposal:                                                                     |                            |
| Background/reason:                                                            |                            |
| Radiocommunication services concerned:                                        |                            |
| Indication of possible difficulties:                                          |                            |
| Previous/ongoing studies on the issue:                                        |                            |
| Studies to be carried out by:                                                 | with the participation of: |
| ITU-R Study Groups concerned:                                                 |                            |
| ITU resource implications, including financial implications (refer to CV126): |                            |

| Common regional proposal: Yes/No | Multicountry proposal: Yes/No |
|----------------------------------|-------------------------------|
|                                  | Number of countries:          |

Remarks

ADD PLEN/408/1 (B24/419/4)

## **RESOLUTION 805 (WRC-07)**

## Agenda for the 2011 World Radiocommunication Conference

The World Radiocommunication Conference (Geneva, 2007),

#### considering

*a)* that, in accordance with No. 118 of the ITU Convention, the general scope of the agenda for a world radiocommunication conference should be established four to six years in advance and a final agenda shall be established by the Council two years before the conference;

*b)* Article 13 of the ITU Constitution relating to the competence and scheduling of world radiocommunication conferences and Article 7 of the Convention relating to their agendas;

*c)* the relevant resolutions and recommendations of previous world administrative radio conferences (WARCs) and world radiocommunication conferences (WRCs),

#### recognizing

*a)* that this Conference has identified a number of urgent issues requiring further examination by WRC-11;

*b)* that, in preparing this agenda, many items proposed by administrations could not be included and have had to be deferred to future conference agendas,

#### resolves

to recommend to the Council that a world radiocommunication conference be held in 2011 for a period of four weeks, with the following agenda:

1 on the basis of proposals from administrations, taking account of the results of WRC-07 and the Report of the Conference Preparatory Meeting, and with due regard to the requirements of existing and future services in the bands under consideration, to consider and take appropriate action with respect to the following items:

1.1 to consider and take appropriate action on requests from administrations to delete their country footnotes or to have their country name deleted from footnotes, if no longer required, taking into account Resolution **26 (Rev.WRC-07)**;

1.2 taking into account the ITU-R studies carried out in accordance with Resolution **951** (**Rev.WRC-07**), to take appropriate action with a view to enhancing the international regulatory framework;

1.3 to consider spectrum requirements and possible regulatory actions, including allocations, in order to support the safe operation of unmanned aircraft systems (UAS), based on the results of ITU-R studies, in accordance with Resolution **421 (WRC-07)**;

1.4 to consider, based on the results of ITU-R studies, any further regulatory measures to facilitate introduction of new aeronautical mobile (R) service (AM(R)S) systems in the bands 112-117.975 MHz, 960-1164 MHz and 5000-5030 MHz in accordance with Resolutions **413** (Rev.WRC-07), 417 (WRC-07) and 420 (WRC-07);

1.5 to consider worldwide/regional harmonization of spectrum for electronic news gathering (ENG), taking into account the results of ITU-R studies, in accordance with Resolution **954 (WRC-07)**;

1.6 to review No. **5.565** of the Radio Regulations in order to update the spectrum use by the passive services between 275 GHz and 3000 GHz, in accordance with Resolution **950** (**Rev.WRC-07**), and to consider possible procedures for free-space optical-links, taking into account the results of ITU-R studies, in accordance with Resolution **955** (**WRC-07**);

1.7 to consider the results of ITU-R studies in accordance with Resolution 222 (**Rev.WRC-07**) in order to ensure long-term spectrum availability and access to spectrum necessary to meet requirements for the aeronautical mobile-satellite (R) service, and to take appropriate action on this subject, while retaining unchanged the generic allocation to the mobile-satellite service in the bands 1 525-1 559 MHz and 1 626.5-1 660.5 MHz;

1.8 to consider the progress of ITU-R studies concerning the technical and regulatory issues relative to the fixed service in the bands between 71 GHz and 238 GHz, taking into account Resolutions **731 (WRC-2000)** and **732 (WRC-2000)**;

1.9 to revise frequencies and channelling arrangements of Appendix 17 to the Radio Regulations, in accordance with Resolution **351 (Rev.WRC-07)**, in order to implement new digital technologies for the maritime mobile service;

1.10 to examine the frequency allocation requirements with regard to operation of safety systems for ships and ports and associated regulatory provisions, in accordance with Resolution **357** (WRC-07);

1.11 to consider a primary allocation to the space research service (Earth-to-space) within the band 22.55-23.15 GHz, taking into account the results of ITU-R studies, in accordance with Resolution **753 (WRC-07)**;

1.12 to protect the primary services in the band 37-38 GHz from interference resulting from aeronautical mobile service operations, taking into account the results of ITU-R studies, in accordance with Resolution **754 (WRC-07)**;

1.13 to consider the results of ITU-R studies in accordance with Resolution **551 (WRC-07)** and decide on the spectrum usage of the 21.4-22 GHz band for the broadcasting-satellite service and the associated feeder-link bands in Regions 1 and 3;

1.14 to consider requirements for new applications in the radiolocation service and review allocations or regulatory provisions for implementation of the radiolocation service in the range 30-300 MHz, in accordance with Resolution **611 (WRC-07)**;

1.15 to consider possible allocations in the range 3-50 MHz to the radiolocation service for oceanographic radar applications, taking into account the results of ITU-R studies, in accordance with Resolution **612 (WRC-07)**;

1.16 to consider the needs of passive systems for lightning detection in the meteorological aids service, including the possibility of an allocation in the frequency range below 20 kHz, and to take appropriate action, in accordance with Resolution **671 (WRC-07)**;

1.17 to consider results of sharing studies between the mobile service and other services in the band 790-862 MHz in Regions 1 and 3, in accordance with Resolution **749 (WRC-07)**, to ensure the adequate protection of services to which this frequency band is allocated, and take appropriate action;

1.18 to consider extending the existing primary and secondary radiodetermination-satellite service (space-to-Earth) allocations in the band 2483.5-2500 MHz in order to make a global primary allocation, and to determine the necessary regulatory provisions based upon the results of ITU-R studies, in accordance with Resolution **613 (WRC-07)**;

1.19 to consider regulatory measures and their relevance, in order to enable the introduction of software-defined radio and cognitive radio systems, based on the results of ITU-R studies, in accordance with Resolution **956 (WRC-07)**;

1.20 to consider the results of ITU-R studies and spectrum identification for gateway links for high altitude platform stations (HAPS) in the range 5850-7075 MHz in order to support operations in the fixed and mobile services, in accordance with Resolution **734 (Rev.WRC-07)**;

1.21 to consider a primary allocation to the radiolocation service in the band 15.4-15.7 GHz, taking into account the results of ITU-R studies, in accordance with Resolution **614 (WRC-07)**;

1.22 to examine the effect of emissions from short-range devices on radiocommunication services, in accordance with Resolution **953** (WRC-07);

1.23 to consider an allocation of about 15 kHz in parts of the band 415-526.5 kHz to the amateur service on a secondary basis, taking into account the need to protect existing services;

1.24 to consider the existing allocation to the meteorological-satellite service in the band 7750-7850 MHz with a view to extending this allocation to the band 7850-7900 MHz, limited to non-geostationary meteorological satellites in the space-to-Earth direction, in accordance with Resolution **672 (WRC-07)**;

1.25 to consider possible additional allocations to the mobile-satellite service, in accordance with Resolution **231 (WRC-07)**;

2 to examine the revised ITU-R Recommendations incorporated by reference in the Radio Regulations communicated by the Radiocommunication Assembly, in accordance with Resolution **28** (Rev.WRC-03), and to decide whether or not to update the corresponding references in the Radio Regulations, in accordance with principles contained in the Annex 1 to Resolution **27** (Rev.WRC-07);

3 to consider such consequential changes and amendments to the Radio Regulations as may be necessitated by the decisions of the Conference;

4 in accordance with Resolution **95** (**Rev.WRC-07**), to review the resolutions and recommendations of previous conferences with a view to their possible revision, replacement or abrogation;

5 to review, and take appropriate action on, the Report from the Radiocommunication Assembly submitted in accordance with Nos. 135 and 136 of the Convention;

6 to identify those items requiring urgent action by the Radiocommunication Study Groups in preparation for the next world radiocommunication conference;

7 to consider possible changes in response to Resolution 86 (Rev. Marrakesh, 2002) of the Plenipotentiary Conference: "Advance publication, coordination, notification and recording procedures for frequency assignments pertaining to satellite networks", in accordance with Resolution **86** (Rev.WRC-07);

8 in accordance with Article 7 of the Convention:

8.1 to consider and approve the Report of the Director of the Radiocommunication Bureau:

8.1.1 on the activities of the Radiocommunication Sector since WRC-07;

8.1.2 on any difficulties or inconsistencies encountered in the application of the Radio Regulations; and

8.1.3 on action in response to Resolution **80 (Rev.WRC-07)**;

8.2 to recommend to the Council items for inclusion in the agenda for the next WRC, and to give its views on the preliminary agenda for the subsequent conference and on possible agenda items for future conferences, taking into account Resolution **806 (WRC-07)**,

### resolves further

to activate the Conference Preparatory Meeting and the Special Committee on Regulatory/ Procedural Matters,

## invites the Council

to finalize the agenda and arrange for the convening of WRC-11, and to initiate as soon as possible the necessary consultations with Member States,

### instructs the Director of the Radiocommunication Bureau

to make the necessary arrangements to convene meetings of the Conference Preparatory Meeting and to prepare a report to WRC-11,

#### instructs the Secretary-General

to communicate this Resolution to international and regional organizations concerned.

ADD PLEN/408/19 (B24/419/19)

## RESOLUTION 806 (WRC-07)

## Preliminary agenda for the 2015 World Radiocommunication Conference

The World Radiocommunication Conference (Geneva, 2007),

#### considering

*a)* that, in accordance with No. 118 of the ITU Convention, the general scope of the agenda for WRC-15 should be established four to six years in advance;

*b)* Article 13 of the ITU Constitution relating to the competence and scheduling of world radiocommunication conferences and Article 7 of the Convention relating to their agendas;

*c)* the relevant resolutions and recommendations of previous world administrative radio conferences (WARCs) and world radiocommunication conferences (WRCs),

#### resolves to give the view

that the following items should be included in the preliminary agenda for WRC-15:

1 to take appropriate action in respect of those urgent issues that were specifically requested by WRC-11;

2 on the basis of proposals from administrations and the Report of the Conference Preparatory Meeting, and taking account of the results of WRC-11, to consider and take appropriate action in respect of the following items:

2.1 to consider spectrum requirements and possible additional spectrum allocations in the radiodetermination service to support the operation of unmanned aerial systems (UAS) in non-segregated airspace;

2.2 to review the use of the band 5091-5150 MHz by the fixed-satellite service (Earth-to-space) (limited to feeder links of the non-GSO mobile-satellite service) in accordance with Resolution **114 (Rev.WRC-03)**;

3 to examine the revised ITU-R Recommendations incorporated by reference in the Radio Regulations communicated by the Radiocommunication Assembly, in accordance with Resolution **28** (**Rev.WRC-03**), and to decide whether or not to update the corresponding references in the Radio Regulations, in accordance with the principles contained in Annex 1 to Resolution **27** (**Rev.WRC-07**);

4 to consider such consequential changes and amendments to the Radio Regulations as may be necessitated by the decisions of the Conference;

5 in accordance with Resolution **95** (**Rev.WRC-07**), to review the resolutions and recommendations of previous conferences with a view to their possible revision, replacement or abrogation;

6 to review, and take appropriate action on, the Report from the Radiocommunication Assembly submitted in accordance with Nos. 135 and 136 of the Convention;

7 to identify those items requiring urgent action by the Radiocommunication Study Groups;

8 to consider possible changes in response to Resolution 86 (Rev. Marrakesh, 2002) of the Plenipotentiary Conference: "Advance publication, coordination, notification and recording procedures for frequency assignments pertaining to satellite networks", in accordance with Resolution **86** (Rev.WRC-07);

9 in accordance with Article 7 of the Convention:

9.1 to consider and approve the Report of the Director of the Radiocommunication Bureau on the activities of the Radiocommunication Sector since WRC-11;

9.2 to recommend to the Council items for inclusion in the agenda for the following WRC,

#### invites the Council

to consider the views given in this Resolution,

#### instructs the Director of the Radiocommunication Bureau

to make the necessary arrangements to convene meetings of the Conference Preparatory Meeting and to prepare a report to WRC-15,

### instructs the Secretary-General

to communicate this Resolution to international and regional organizations concerned.

## RESOLUTION 901 (Rev.WRC-07)

## Determination of the orbital arc separation for which coordination would be required between two satellite networks operating in a space service not subject to a Plan

The World Radiocommunication Conference (Geneva, 2007),

•••

invites ITU-R

...

2 to recommend, as appropriate, the orbital separation required for triggering inter-service and intra-service coordination concerning the satellite services in frequency bands above 3.4 GHz for geostationary-satellite (GSO) networks not subject to a Plan and not already covered by the coordination arc concept specified in No. 9.7 (GSO/GSO) of Table 5-1 (Appendix 5), under items 1) to 8) of the frequency band column, and subject to Section II of Article 9,

• • •

ADD COM4/392/16 (B19/413/29)

# RESOLUTION 903 (WRC-07)

# Transitional measures for certain broadcasting-satellite/fixed-satellite service systems in the band 2500-2690 MHz

The World Radiocommunication Conference (Geneva, 2007),

#### considering

*a)* that this Conference revised the limits of power flux-density from space stations in Article **21**, Table **21-4** for the band 2 500-2 690 MHz;

*b)* that use of the bands 2500-2690 MHz in Region 2 and 2500-2535 MHz and 2655-2690 MHz in Region 3 by the fixed-satellite service (FSS) is limited to national and regional systems, subject to agreement obtained under No. **9.21** (see No. **5.415** and No. **5.2.1**);

c) that in the band 2520-2670 MHz, the broadcasting-satellite service (BSS) is limited to national and regional systems, subject to agreement obtained under No. 9.21 (see No. 5.416 and No. 5.2.1);

*d)* that, in No. **5.384A**, the 2500-2690 MHz band is identified as one of the bands for use by administrations wishing to implement International Mobile Telecommunications (IMT) in accordance with Resolution **223 (Rev.WRC-07)**;

*e)* that, due to the specific national and regional allocation status applied to the space services mentioned above, and the identification for use by administrations wishing to implement IMT, it is advantageous to apply the revised Article **21**, Table **21-4** limits in the band 2500-2690 MHz at an early date;

*f*) that certain space systems are at advanced stages of development and need to be taken into account;

g) that agenda item 1.9 of this Conference mentioned a requirement to not place undue constraints on the services to which the band is allocated,

#### resolves

1 that in the band 2500-2690 MHz space stations of satellite networks listed in Annex 1 to this Resolution shall not exceed the following pfd values:

| $-152 \ dB(W/m^2)$                          | for | $\delta < 5^{\circ}$                      |
|---------------------------------------------|-----|-------------------------------------------|
| $-152 \pm 0.75\;(\delta-5) \  \  dB(W/m^2)$ | for | $5^\circ \leq \delta \! \leq \! 25^\circ$ |
| $-137 \text{ dB}(\text{W/m}^2)$             | for | $\delta > 25^{\circ}$                     |

in any 4 kHz band, where  $\delta$  is the angle of arrival above the horizontal plane. The limits in Table **21-4** do not apply;

2 that, for systems other than those addressed in *resolves* 1, Nos **5.418**, **5.417A** and Resolution **539** (**Rev.WRC-03**), the Bureau shall examine any coordination and notification information with respect to the provisions Nos **9.35** and **11.31** (respectively) for frequency assignments in the FSS or BSS received by the Bureau after 14 November 2007 using the pfd limits for the band 2 500-2 690 MHz in Table **21-4** of Article **21**, as revised by this Conference,

#### instructs the Bureau

to implement resolves 1 and resolves 2.

| Notifying<br>administration | Name of space station | Orbital position | Coordination<br>request<br>Special Section | Date of receipt of<br>Advance Publication<br>Information |
|-----------------------------|-----------------------|------------------|--------------------------------------------|----------------------------------------------------------|
| ARS/ARB                     | ARABSAT 5A-30.5E      | 30.50 E          | CR/C/1626 M2                               | 10.01.05                                                 |
| ARS/ARB                     | ARABSAT 5B-26E        | 26.00 E          | CR/C/1627 M2                               | 10.01.05                                                 |
| CHN                         | CHINASAT-MSB4         | 115.50 E         | CR/C/1448 M1 and<br>CR/C/1448 M2           | 03.11.03                                                 |
| CHN                         | CHNBSAT-113E          | 113.20 E         | CR/C/1564 M1 and<br>CR/C/1564 M2           | 18.06.04                                                 |
| CHN                         | CHNBSAT-119E          | 119.00 E         | CR/C/1565 M1 and<br>CR/C/1565 M2           | 18.06.04                                                 |
| IND                         | INSAT-2(74)           | 74.00 E          | CR/C/1311 and<br>CR/C/1311 M1              | 07.08.85                                                 |
| IND                         | INSAT-2(83)           | 83.00 E          | CR/C/1312 and<br>CR/C/1312 M1              | 07.08.85                                                 |
| IND                         | INSAT-2(93.5)         | 93.50 E          | CR/C/1313 and<br>CR/C/1313 M1              | 07.08.85                                                 |
| INS                         | INDOSTAR-107.7E       | 107.70 E         | CR/C/1940                                  | 31.07.06                                                 |
| INS                         | INDOSTAR-118E         | 118.00 E         | CR/C/1941                                  | 31.07.06                                                 |

# ANNEX 1 TO RESOLUTION 903 (WRC-07)

ADD COM5/230/6 (B4/234/8) (R3/292/105)

# RESOLUTION 904 (WRC-07)

# Transitional measures for coordination between the mobile-satellite service (Earth-to-space) and the space research (passive) service in the band 1 668-1 668.4 MHz for a specific case

The World Radiocommunication Conference (Geneva, 2007),

## considering

*a)* that WRC-03 made a global allocation to the mobile-satellite service (MSS) (Earth-to-space) in the band 1668-1675 MHz and a global allocation to the MSS (space-to-Earth) in the band 1518-1525 MHz;

b) that the band 1 660.5-1 668.4 MHz is allocated to the space research (passive) service;

*c)* that in the band 1 668-1 668.4 MHz, mobile earth stations and space research (passive) stations are subject to coordination under No. **9.11A**;

*d*) that the relevant coordination threshold condition is given in Appendix **5**;

*e)* that before WRC-07, Appendix **4** did not contain the relevant information for the request for coordination for passive services;

*f*) that before WRC-07, Appendix **4** contained all necessary data for request for coordination for MSS systems, and coordination information was submitted after WRC-03 for some MSS systems;

*g)* that there is one satellite system (SPECTR-R) in the space research (passive) service in the band 1 668-1 668.4 MHz for which relevant advance publication information has been communicated to the Bureau prior to WRC-07, and that it is necessary to provide some transitional measures for the treatment of this information by the Bureau,

## noting

*a)* that Report ITU-R M.2124 contains an assessment of sharing between the mobile-satellite service and space research (passive) service in the band 1668-1668.4 MHz;

*b)* that the satellite system SPECTR-R is associated with the RADIOASTRON project, which is an international project for a space very long baseline interferometry system,

#### resolves

that, in the band 1668-1668.4 MHz, mobile-satellite service systems that exceed the relevant coordination threshold condition shall be coordinated with the SPECTR-R system operating in the space research service (passive), for which advance publication information was received by the Bureau on 7 December 2005<sup>1</sup>, provided that the complete coordination information is received by the Bureau within the time-limit mentioned in No. **9.5D**.

<sup>&</sup>lt;sup>1</sup> API/A/3957 dated 24 January 2006.

ADD COM5/308/22 (B10/326/20) (R6/410/79)

# RESOLUTION 905 (WRC-07)

# Date of entry into force of certain provisions of the Radio Regulations relating to the non-payment of cost-recovery fees

The World Radiocommunication Conference (Geneva, 2007),

#### considering

*a)* that Council 2005 modified Decision 482 to apply satellite network cost recovery to all satellite network filings concerning notification for recording of frequency assignments in the Master International Frequency Register (Article 11, Article 5 of Appendices 30/30A and Article 8 of Appendix 30B) received by the Radiocommunication Bureau on or after 1 January 2006 if they refer to advance publication or modification of the space service Plans or Lists (Part A) or requests for the implementation of the fixed-satellite service Plan, as appropriate, received on or after 19 October 2002;

*b)* that Council 2005 also modified Decision 482 to apply satellite network cost recovery to all requests for the implementation of the fixed-satellite service Plan (Sections IA and III of Article 6 of Appendix **30B**) received by the Radiocommunication Bureau on or after 1 January 2006;

c) that this Conference adopted certain provisions in Article 11, Appendices 30, 30A and 30B relating to the consequences of the non-payment of cost-recovery fees for notification of satellite networks and the implementation of the fixed-satellite service Plan (Sections IA and III of Article 6 of Appendix 30B) as adopted by the Council in Decision 482 (as modified),

#### recognizing

that Resolution 88 (Rev. Marrakesh, 2002) of the Plenipotentiary Conference recognizes that the provisions adopted by WRC-2000 established a linkage between the rights acquired by Member States in applying the relevant procedures of the Radio Regulations after 7 November 1998 and the payment of the fees for cost recovery for satellite network filings,

#### noting

that invoices have been issued for cost-recovery fees for notifications since 1 January 2006, as indicated in *considering a*) and b),

#### resolves

1 that the date of entry into force of footnote **A.11.6** to the title of Article **11**, footnote 17A to the title of Article 5 in Appendix **30**, footnote 21A to the title of Article 5 in Appendix **30A**, footnote 1 to the title of Article 6 in Appendix **30B** and footnote 3A to the title of Article 8 in Appendix **30B** shall be 17 November 2007;

2 that satellite network filings subject to satellite network cost recovery for notification in accordance with Decision 482 (modified 2005) as summarized in *considering a*) and *b*) and for which complete information was received by the Radiocommunication Bureau before 17 November 2007 and the corresponding invoice was issued before that date but the payment was not yet made, shall be cancelled if payment has not been received by 17 May 2008;

3 that satellite network filings subject to satellite network cost recovery for notification in accordance with Decision 482 (modified 2005) as summarized in *considering a*) and *b*) and for which complete information was received by the Radiocommunication Bureau before 17 November 2007 but the corresponding invoice was not issued before 17 November 2007, shall be cancelled if the payment has not been made by the due date specified in that invoice,

## instructs the Director of the Radiocommunication Bureau

1 to send, to the notifying administrations responsible for satellite networks to which *resolves* 2 or 3 applies, a reminder concerning the deadline for the payment in Council Decision 482 (modified 2005) and of the consequences of non-payment according to *resolves* 2 or 3 not later than two months prior to 17 May 2008, in the case of *resolves* 2, or the invoice payment due date in the case of *resolves* 3, unless the payment has already been received;

2 to take necessary action, as appropriate, with respect to the consequential changes to Appendix **30B**.

ADD COM6/207/1 (B2/213/4) (R1/221/10)

## RESOLUTION 906 (WRC-07)

# Submission of notices for terrestrial services to the Radiocommunication Bureau

The World Radiocommunication Conference (Geneva, 2007),

considering

*a)* that the electronic format for submission of notifications concerning terrestrial services under Article **11** and Plans annexed to Regional Agreements has been used by the Radiocommunication Bureau since September 1994;

*b)* that the "BR High Frequency Broadcasting Schedule" (HFBC Schedule) and the "BR International Frequency Information Circular" (BR IFIC) are the only regulatory publications resulting from the application of Chapter **III** and the associated Regional Agreements, and that the HFBC Schedule has been published every month, except the month of June, in CD-ROM format since January 1999, while the BR IFIC has been published every two weeks in CD-ROM format since 11 January 2000 and, subsequently, for terrestrial services, in DVD-ROM format since September 2005;

*c)* that, since 8 December 1998, submission of HFBC requirements under Article **12** has been in electronic format only;

*d)* that, since 3 June 2001 for space services, all notice forms (AP4/II and AP4/III), radio astronomy notices (AP4/IV) and advanced publication information (AP4/V and AP4/VI) and due diligence information (Resolution **49** (**Rev.WRC-07**)) for satellite networks and earth stations submitted to the Radiocommunication Bureau pursuant to Articles **9** and **11** have been submitted in electronic format only;

*e)* that, from 7 December 2004, the submission of digital broadcasting requirements to be used for the planning exercise and the development of a draft plan for the second session of the Regional Radiocommunication Conference for the planning of digital terrestrial broadcasting in parts of Regions 1 and 3, in the frequency bands 174-230 MHz and 470-862 MHz (RRC-06), were only provided in electronic format;

*f*) that RRC-06 decided that all submissions in the application of Articles 4 and 5 of the GE06 Regional Agreement shall be in electronic format only;

#### RES906

*g*) that preparation of notices for terrestrial services in electronic format would allow administrations to validate the data prior to submission using Radiocommunication Bureau software tools;

h) that submission of notices for terrestrial services in electronic format would remove the need for the Radiocommunication Bureau to transcribe the data, avoid the potential for the introduction of errors and reduce the data processing effort required by the Radiocommunication Bureau;

*i)* that the introduction of the submission of notices for terrestrial services only in electronic format may require appropriate training on the Radiocommunication Bureau's software tools, especially in developing countries;

*j)* that, for some administrations, the submission of notices for terrestrial services only in electronic format may require the adaptation of their national procedures and the development of appropriate electronic facilities;

k) that information in electronic format could be used to fulfil administrations' database requirements and facilitate the exchange of information between administrations and with the Radiocommunication Bureau,

## further considering

*a)* that the use of an electronic format for the submission of notices for terrestrial services to the Radiocommunication Bureau would reduce its costs;

*b)* that the revision of Appendix **4**, at this Conference, would facilitate the administrations' and the Radiocommunication Bureau's transition to the use of an electronic format for the submission of notices for terrestrial services;

*c)* that the Radiocommunication Bureau has already developed an electronic format for submission of all notice types for terrestrial services;

*d)* that the large majority of notices for terrestrial services received by the Radiocommunication Bureau are already submitted only in electronic format,

#### resolves

1 that, from 1 January 2009, the submission of notices for terrestrial services to the Radiocommunication Bureau shall be in electronic format only;

2 that administrations are encouraged to discontinue usage of paper notices as soon as possible and to inform the Radiocommunication Bureau accordingly;

3 that administrations are encouraged to use, as soon as possible, an electronic format and electronic facilities for the exchange of coordination data between administrations,

#### **RES906**

#### instructs the Director of the Radiocommunication Bureau

1 to refine and complete the specification of the electronic format to be used for the submission of notices for terrestrial services, as may be required after the revision of Appendix **4** at this Conference;

2 to provide assistance, as required, to any administration, particularly in the transition to use of the electronic format for the submission of notices for terrestrial services;

3 to include in radiocommunication seminars appropriate training in the use of the electronic format for the submission of notices for terrestrial services,

#### invites the Secretary-General

to consider the provision free of charge of suitable software and/or hardware for any least developed countries that so request.

MOD PLEN/408/3 (B24/419/3)

# RESOLUTION 950 (Rev.WRC-07)

# Consideration of the use of the frequencies between 275 and 3000 GHz

The World Radiocommunication Conference (Geneva, 2007),

#### considering

a) that, in the Table of Frequency Allocations, frequency bands above 275 GHz are not allocated;

*b)* that, notwithstanding *considering a)*, No. **5.565** makes provision for the use of the frequency band 275-1000 GHz for experimentation with, and development of various passive services and all other services and recognizes the need to conduct further research;

*c)* that No. **5.565** also makes provision for the protection of passive services until, and if, such time as the Table of Frequency Allocations may be extended;

*d)* that, in addition to the spectral lines identified by No. **5.565**, research activities in the bands above 275 GHz may yield other spectral lines of interest, such as those listed in Recommendation ITU-R RA.314;

*e)* that within various Radiocommunication Study Groups, studies on systems between 275 and 3 000 GHz, including system characteristics of suitable applications, are being considered;

f) that the present use of the bands between 275 and 3000 GHz is mainly related to the passive services, however, with anticipated technology development, the bands may become increasingly important for suitable active service applications;

*g*) that sharing studies in ITU-R among passive services and all other services operating in frequencies between 275 and 3 000 GHz have not been completed;

*h*) that the lack of use to date of the band 275-3000 GHz by the various active services indicates a general consideration of frequency allocations above 275 GHz may be premature,

#### recognizing

*a)* that propagation characteristics at frequencies above 275 GHz, such as atmospheric absorption and scattering, have a significant impact on the performance of both active and passive systems and need to be studied;

#### **RES950**

*b)* that it is necessary to investigate further the potential uses of the bands between 275 and 3 000 GHz by suitable applications,

#### noting

*a)* that significant infrastructure investments are being made under international collaboration for the use of these bands between 275 and 3000 GHz, for example, the Atacama Large Millimetre Array (ALMA), a facility under construction that will provide new insights on the structure of the universe;

*b)* that Radiocommunication Bureau Circular Letter CR/137 identified additional information for the Bureau to record characteristics of active and passive sensors for Earth exploration-satellite service and space research service satellites, in frequency bands below 275 GHz,

## further noting

*a)* that a process and format similar to that provided in *noting b)* could be used to record systems operating in the 275 to 3 000 GHz band;

*b)* that recording active and passive systems operating in the 275 to 3000 GHz band will provide information until the date when, and if, it is determined that changes to the Radio Regulations are needed,

## resolves

1 to review No. **5.565**, excluding frequency allocations, in order to update the spectrum use between 275 GHz and 3000 GHz by the passive services at WRC-11, taking into account the result of the ITU-R studies;

2 that administrations may submit for inclusion in the Master International Frequency Register details on systems which operate between 275 and 3000 GHz and which may be recorded by the Radiocommunication Bureau under Nos. **8.4**, **11.8** and **11.12**,

## invites ITU-R

to conduct the necessary studies in time for consideration by WRC-11 with a view to the modification of No. **5.565**, including advice on the applications suitable for the band  $275-3\,000$  GHz,

## instructs the Director of the Radiocommunication Bureau

to accept submissions referred to in *resolves* 2, and to record them in the Master International Frequency Register.

MOD COM6/301/2 (B10/326/19) (R6/410/76)

# RESOLUTION 951 (Rev.WRC-07)

# Enhancing the international spectrum regulatory framework

The World Radiocommunication Conference (Geneva, 2007),

## considering

*a)* that radio spectrum is a finite resource and there is a continued increase and evolution in demand and multiplicity of existing and future applications for radiocommunications;

*b)* that the current technological environment for some applications is substantively different from the one which prevailed when the current allocation principles and definitions were established;

c) that past WRCs were able to respond to the developments mentioned under *considering a*) and *b*) in certain cases;

d) that there is a keen interest in the rational, efficient and economic use of spectrum;

*e)* that allocations to radiocommunication services should aim to reach the best outcome in terms of spectrum efficiency;

*f*) that applications are emerging in which elements of different radiocommunication services (as defined in the Radio Regulations) are combined;

*g)* that there is a convergence of radio technologies, inasmuch as the same radio technology can be used in systems that operate in different radiocommunication services or with different allocation status (primary or secondary), that might have an impact on the allocation scenario;

*h*) that similar data rates and quality of service attributes are available with different radiocommunication systems operating in different radiocommunication services;

*i)* that the use of modern underlying communication architectures and protocols, such as those used in packet radio systems, enables the concurrent provision of different applications from the same platform operating in the same frequency bands;

*j)* that evolving and emerging radiocommunication technologies may enable sharing possibilities and may lead to more frequency-agile and interference-tolerant equipment and consequently to more flexible use of spectrum;

*k)* that these evolving and emerging technologies may not require band segmentation within the traditional spectrum allocation framework;

*l)* that the regulatory procedures should be continually assessed in order to meet the demands of administrations,

## recognizing

*a)* that the rights of administrations to deploy, operate and protect services should be the guiding principle;

*b)* that the studies in response to Resolution **951 (WRC-03)** have shown that any change intended to improve the flexibility of administrations in accommodating converging services has to rely on a combination of service definitions, allocations and procedures,

## noting

*a)* that one of the purposes of the Radio Regulations is the effective management and use of spectrum;

*b)* that World Radiocommunication Conferences shall normally be convened every three to four years for possible amending of the Radio Regulations;

c) that the studies initiated under Resolution 951 (WRC-03) have shown a need for additional studies,

## resolves

1 that, as a matter of urgency, taking into account Annexes 1 and 2, studies are to be continued by ITU-R, in order to develop concepts and procedures for enhancing the Radio Regulations to meet the demands of current, emerging and future radio applications, while taking into account existing services and usage;

2 that the studies mentioned in *resolves* 1 shall be limited to general allocation or procedural issues relating to general spectrum management solutions, such as those already developed in Annex 1, in line with the process contained in Annex 2;

3 to invite WRC-11 to take into consideration the results of these studies, including sharing and their impact on allocations in the concerned frequency bands, and take appropriate action in accordance with Annex 2,

## invites ITU-R

to conduct the necessary studies in time for consideration by WRC-11 and in accordance with this Resolution,

## invites administrations

to participate actively in the studies by submitting contributions to ITU-R.

#### **RES951**

## ANNEX 1 TO RESOLUTION 951 (Rev.WRC-07)

## Options for enhancing the international spectrum regulatory framework\*

The following four possible options have been so far identified in order to develop concepts and procedures for enhancing the Radio Regulations; a combination of these options as well as other options may also be used.

Option 1 is keeping the current practice as it is.

Option 2 is reviewing and possibly revising the current service definitions or adding a new service to the list of service definitions, which would encompass several of the existing ones.

Option 3 is the introduction of a new provision in the Radio Regulations enabling substitution<sup>1</sup> between assignments of specific services.

Option 4 is the introduction of composite services in the Table of Frequency Allocations.

NOTE - For Options 2, 3 and 4, improved forms of notices associated with existing Appendix 4, and/or relevant adjustments to this Appendix, should be considered.

## **1 Option 1: Keeping current practice**

Under this option, it is considered that there is sufficient flexibility within the present Radio Regulations and the WRC process to meet any current or likely future requirements within the time-frame typically set forth for WRCs.

Under this option, national regulation may be appropriate to provide relevant solutions to the changing environment.

Although new applications may be introduced in a shorter time-frame, this would be without protection against harmful interference, which may not be practical for the vast majority of emerging wireless applications, including IMT, scientific, public safety, radiolocation, radio-navigation, broadcast and fixed/mobile/broadcast satellite systems.

The current service definitions in Article 1 of the Radio Regulations appear to have generally enabled the Radio Regulations to be adapted dynamically to latest technology evolution such as IMT, HAPS, RLANs, digital TV, public protection and disaster relief (PPDR) and scientific community interests.

<sup>\*</sup> Further information can be found in Document 24 to WRC-07.

<sup>&</sup>lt;sup>1</sup> This term needs to be clarified and defined properly.

It was noted that, in spite of different definitions for the fixed and mobile (except aeronautical and maritime) services, in most frequency bands where one of the two services is allocated, the other one is also allocated. This indicates that convergence is already achieved in the ITU Table of Frequency Allocations, except in some frequency bands, where allocations to both services may be considered on a band-by-band basis by future WRCs, as required.

# 2 Option 2: Review and possibly revise some of the service definitions

Under this approach, the current service definitions in Article 1 of the Radio Regulations would be reviewed in order to ensure that they adequately and clearly cover actual use while providing flexibility for emerging technologies. After an extensive consultation within the ITU-R Study Groups, this review may encompass the fixed and mobile (except aeronautical and maritime mobile) services and possibly other services, if considered appropriate<sup>2</sup>. It may lead to reviewing the current definitions for these services and modifying them as necessary.

Possible changes to the service definitions would need to be addressed from the point of view of their regulatory implications in the assignment and use of frequencies, in particular in the ITU coordination, notification and recording processes, impact on assignments made under the current definitions, and impact on other services.

# **3** Option 3: Introduction of a new provision in the Radio Regulations enabling substitution between assignments of specific services

Under this approach, a new provision would be introduced in the Radio Regulations in order to enable substitution between assignments of specific services. For example, in the context of fixed and mobile (except maritime and aeronautical mobile) services, substitution could be applied in the same way as it is applied by Nos. **5.485** or **5.492** in the context of the fixed-satellite and broadcasting-satellite services.

Using the example of fixed and mobile services, this could reflect the current convergence between the services, address the current ambiguities between the definitions of these services, facilitate the timely implementation of new applications, provide adequate regulatory protection for such applications, and protect the rights of other administrations against interference caused by them.

A new provision enabling substitution would need to be addressed from the point of view of its regulatory implications in the assignment and use of frequencies, in particular in the ITU coordination, notification and recording processes, impact on assignments made under the current definitions, and impact on other services.

<sup>&</sup>lt;sup>2</sup> The ITU-R studies indicated that the current definition of the fixed-satellite service has been able to accommodate new technologies and applications in the fixed-satellite service.

# 4 Option 4: Introduction of composite services in the Table of Frequency Allocations

Under this approach, which could reflect the convergence between some radiocommunication services in a specific frequency band, the Table of Frequency Allocations (Article **5** of the RR) could be modified by replacing the current separate allocations to some radiocommunication services by a joint allocation to these services (e.g. a specific frequency band allocated to the "fixed service" and to the "land mobile service" could be modified to a composite allocation of "fixed and land mobile service"). The above approach would only be applicable if all concerned services referred to in the allocation to the composite services have equal regulatory status.

This approach would provide administrations with increased flexibility. In the example above, administrations could opt for either the fixed service alone, for the land mobile service alone, for separate applications in both services in an independent manner, or for a composite application which would include both services. This option would not require any revision to the current definitions of the concerned radiocommunication services (i.e. neither to the fixed nor to the land mobile service).

To enable the notification and recording of frequency assignments in such a composite service, a new class of station could be introduced named "Station in the fixed and land mobile service" (with a separate symbol than those used for the fixed and land mobile service), with appropriate forms of notice, or other adequate notification mechanisms.

# ANNEX 2 TO RESOLUTION 951 (Rev.WRC-07)

# **Guidelines for implementing this Resolution**

## These guidelines contain three steps:

1 Step 1: Evaluate various options including those in Annex 1 as to their usefulness regarding the enhancement of spectrum management solutions to meet the objectives of this Resolution.

2 *Step 2*: Develop concepts and procedures based on the options evaluated in Step 1 including sharing studies on a band-by-band basis.

3 *Step 3*: Prepare, based on Step 2, technical and regulatory solutions for consideration and appropriate action at WRC-11.

ADD COM6/339/2 (B12/346/18) (R6/410/81)

# **RESOLUTION 953 (WRC-07)**

# Protection of radiocommunication services from emissions by short-range radio devices

The World Radiocommunication Conference (Geneva, 2007),

#### considering

*a)* that short-range radio devices (SRDs) are radio transmitters or receivers, or both, and hence are not considered as industrial, scientific and medical (ISM) applications under No. **1.15**;

b) that SRDs, including devices using ultra-wideband (UWB) technologies, radiofrequency identification devices (RFIDs), and other similar devices, generate and use radio frequencies locally;

*c)* that SRDs cannot claim protection from interference from radio services and therefore have been developed in priority in ISM frequency bands;

*d)* that there is an increasing amount of SRDs proliferating across various frequencies throughout the spectrum, such as devices using UWB technologies or RFIDs, etc.;

*e)* that in some cases considerable energy may be radiated by RFIDs;

*f*) that some radio services, especially those using low field strengths, may suffer harmful interference from SRDs, in particular RFIDs, a risk which is unacceptable, particularly in the case of radionavigation or other safety services,

#### recognizing

*a)* the work carried out by ITU-R resulting in relevant ITU-R Recommendations (see ITU-R SM.1538, ITU-R SM.1754, ITU-R SM.1755, ITU-R SM.1756, ITU-R SM.1757);

*b*) the work carried out by ITU-T on RFID;

*c)* that SRDs, in particular RFIDs, hold promise for an array of new applications that may provide benefits for users;

*d)* that the characteristics of RFIDs, including the power of the transmitter, are standardized in the framework of the International Organization for Standardization (ISO),

#### recognizing further

Resolution ITU-R 54 of the Radiocommunication Assembly (Geneva, 2007), which resolves that ITU-R should study the capabilities of SRDs while ensuring protection of radiocommunication services,

#### resolves

that, to ensure that radiocommunication services are adequately protected, further studies are required on the emissions from SRDs, inside and outside the frequency bands designated in the Radio Regulations for ISM applications,

## invites ITU-R

to study emissions from SRDs, in particular RFIDs, inside and outside the frequency bands designated in the Radio Regulations for ISM applications to ensure adequate protection of radiocommunication services,

## invites administrations

to participate in the studies by submitting contributions to ITU-R,

## instructs the Director of the Radiocommunication Bureau

1 to bring this Resolution to the attention of ITU-T, ISO and the International Electrotechnical Commission (IEC);

2 to provide the results of these studies to WRC-11 for its considerations and actions.

ADD COM6/340/2 (B14/365/50) (R7/411/226)

# RESOLUTION 954 (WRC-07)

# Harmonization of spectrum for use by terrestrial electronic news gathering<sup>1</sup> systems

The World Radiocommunication Conference (Geneva, 2007),

## considering

*a)* that the use of terrestrial portable radio equipment by services ancillary to broadcasting, commonly described as electronic news gathering (ENG), operating in the bands allocated to the broadcasting, fixed and mobile services has become an important element in the comprehensive coverage of a wide range of internationally noteworthy events, including natural disasters;

*b)* that WRC-03 initiated studies concerned with spectrum usage and operational characteristics of portable and nomadic links for terrestrial ENG systems operation on a global basis, in accordance with Recommendation **723** (WRC-03);

*c)* that modularization and miniaturization of terrestrial ENG systems has increased the portability for these systems and has thus increased the trend towards cross-border operation of ENG equipment;

*d)* that the technical characteristics for television outside broadcast, ENG and electronic field production systems in the fixed and mobile services for use in sharing studies have been established in ITU-R Recommendations,

#### noting

*a)* that studies undertaken by ITU-R indicate that national spectrum management could benefit from globally harmonized band planning for ENG systems;

*b)* that ENG-related studies in ITU-R are based on data for current and anticipated ENG spectrum requirements collected from many administrations in all regions;

*c)* that some of the frequency bands currently used for ENG have a number of technical and operational attributes making them suitable for continued long-term use for ENG;

*d)* that lower frequency spectrum bands tend to provide better propagation characteristics over obstructed paths, thereby increasing the reliability of ENG links operating in these bands,

<sup>&</sup>lt;sup>1</sup> For the purpose of this Resolution, ENG represents all applications ancillary to broadcasting, such as terrestrial electronic news gathering, electronic field production, TV outside broadcast, wireless radio microphones and radio outside production and broadcast.

## recognizing

*a)* that broadcasters now embrace advanced digital technologies that open new opportunities for both fixed and mobile ENG operations, and that these developments have spectrum related implications;

*b)* that the dynamic nature of the use of ENG is driven by scheduled, unscheduled and unpredictable events such as breaking news, emergencies and disasters;

*c)* that news gathering and electronic production typically takes place in an environment where several television broadcasters/organizations/networks attempt to cover the same event, creating a demand for multiple ENG links and increased demand for access to spectrum in suitable frequency bands;

*d)* that access to a globally harmonized spectrum is highly desirable to facilitate the rapid and less restricted deployment and operation of ENG systems from one country to another,

## resolves

1 that, based on studies undertaken by ITU-R, WRC-11 should address the feasibility of achieving a satisfactory degree of worldwide/regional harmonization of spectrum for ENG use in terms of the frequency bands and tuning ranges;

2 that methods should be identified for the possible harmonization of frequency bands and tuning ranges for ENG usage,

# invites ITU-R

1 to carry out studies of ENG regarding possible solutions for global/regional harmonization in frequency bands and tuning ranges, taking into account:

- available technologies to maximize efficient and flexible use of frequency;
- system characteristics and operational practices which facilitate the implementation of these solutions;

2 to include in the studies referred to above sharing and compatibility issues with services already having allocations in frequency bands and tuning ranges which have potential for ENG use;

3 to propose operational measures to facilitate operation of ENG equipment consistent with global circulation of radiocommunication equipment, taking into account Recommendation ITU-R M.1637;

4 to report the results of those studies to the World Radiocommunication Conference 2011,

# invites administrations

to participate in the studies by submitting contributions to ITU-R.

ADD PLEN/408/4 (B24/419/6)

# **RESOLUTION 955 (WRC-07)**

# Consideration of procedures for free-space optical links

The World Radiocommunication Conference (Geneva, 2007),

## considering

*a)* that frequencies above 3 000 GHz are already used for various optical applications from telecommunication links to satellite remote sensing;

b) that optical links are currently under consideration by several ITU-R Study Groups;

*c)* that Recommendations ITU-R P.1621, ITU-R P.1622, ITU-R S.1590, ITU-R RA.1630, ITU-R SA.1742, ITU-R SA.1805 and ITU-R RS.1744 contain information pertaining to free-space optical links and remote sensing;

*d)* that ITU-R is in the process of preparing reports regarding the possibility and relevance of including in the Radio Regulations frequency bands above 3000 GHz as well as fixed service applications using such frequency bands,

## recognizing

*a)* that Resolution 118 (Marrakesh, 2002) of the Plenipotentiary Conference *instructs the Director of the Badiocommunication Bureau* to report to world radiocommunication conferences on the progress of ITU-R studies concerning the use of frequencies above 3 000 GHz;

*b)* that ITU-R has identified technical aspects regarding the use of optical free-space telecommunications as an item requiring urgent study by the ITU-R Study Groups,

#### resolves

to consider possible procedures for free-space optical links, taking into account the results of ITU-R studies covering at least sharing aspects with other services, a clear definition of the band limits and measures to be considered if allocations to various services in the Radio Regulations above 3 000 GHz are considered feasible,

## invites ITU-R

to conduct the necessary studies in time for consideration by WRC-11.

## RESOLUTION 956 (WRC-07)

# Regulatory measures and their relevance to enable the introduction of software-defined radio and cognitive radio systems

The World Radiocommunication Conference (Geneva, 2007),

#### considering

*a)* that cognitive radio and self-configuring networks are expected to provide additional flexibility and improved efficiency to the overall spectrum use;

*b)* that ITU-R is already studying such advanced radio technologies, their functionalities, the key technical characteristics, requirements, performance and benefits (Question ITU-R 241/8);

*c)* that studies have shown that software defined radio using cognitive control mechanisms is an approach for achieving better spectrum utilization, dynamic spectrum management, and flexible spectrum use (Report ITU-R M.2064)\*;

*d)* that considerable research and development is being carried out on cognitive radio systems and related network configurations such as self-configuring networks;

*e)* that cognitive radio systems may cover a number of radio access techniques (RATs);

*f*) that cognitive radio systems include self-configuring networks of different network topologies that will be able to set their spectrum usage based on the locally available spectrum;

*g*) that without any information about the location and characteristics of other RATs within the covered frequency range reachable from the mobile terminal, it will be necessary to scan the whole tuning range in order to discover the local spectrum usage, which will result in a huge power and time consumption;

*h*) that without additional means, it may not be possible to discover receive-only usage;

*i)* that some studies indicate usefulness to have means to assist in the determination of the local spectrum usage, such as wireless or wired access to a database or to other networks;

j) that some studies indicate a possible need for a worldwide harmonized cognitive supporting pilot channel with a bandwidth less than 50 kHz, whilst other studies indicate that the availability of a database could support access and connectivity, and therefore support the use of these systems,

<sup>\*</sup> Note by the Secretariat: This Report was suppressed in June 2007. The subject matter is now covered by Report ITU-R M.2117.

#### resolves to invite ITU-R

1 to study whether there is a need for regulatory measures related to the application of cognitive radio system technologies;

 $2\,$  to study whether there is a need for regulatory measures related to the application of software-defined radio,

#### resolves further

that WRC-11 consider the results of these studies and take the appropriate actions.

# RECOMMENDATIONS

# PAGE LAISSEE EN BLANC INTENTIONNELLEMENT

# PAGE INTENTIONALLY LEFT BLANK

## RECOMMENDATION 206 (WRC-07)

# Consideration on the possible use of integrated mobile-satellite service and ground component systems in some frequency bands identified for the satellite component of International Mobile Telecommunications

The World Radiocommunication Conference (Geneva, 2007),

considering

*a)* that mobile-satellite service (MSS) systems may provide service to a wide area;

b) that MSS systems have a limited capacity for providing reliable radiocommunication services in urban areas on account of natural or man-made obstacles and that the ground component of an integrated MSS system can mitigate blockage areas, as well as allow for indoor service coverage;

*c)* that MSS systems can improve coverage of rural areas, thus being one element that can bridge the digital divide in terms of geography;

d) that MSS systems are suitable for public protection and disaster relief communications, as stated in Resolution **646** (WRC-03);

*e)* that the bands 1525-1544 MHz, 1545-1559 MHz, 1610-1626.5 MHz, 1626.5-1645.5 MHz, 1646.5-1660.5 MHz and 2483.5-2500 MHz are among those identified in Resolution **225 (Rev.WRC-07)** for administrations wishing to implement the satellite component of International Mobile Telecommunications (IMT);

f) that the bands mentioned in *considering e*) are allocated on a primary basis to the mobile-satellite services and other services and that not all of them are allocated to the mobile service;

g) that the bands 1980-2010 MHz and 2170-2200 MHz are identified for use by the satellite component of IMT-2000 in accordance with Resolution **212** (**Rev.WRC-07**);

#### **REC206**

h) that within their territories in some or parts of the bands identified in *considering e*) and g) and in parts of the band 2010-2025 MHz in some countries in Region 2, some administrations have authorized or plan to authorize MSS system operators to establish an integrated ground component to their MSS systems ("Integrated System") and under certain conditions determined at the national level such as:

- i) the ground component is complementary to, and operates as an integral part, of the MSS system and, together with the satellite component, provides an integrated service offering;
- ii) the ground component is controlled by the satellite resource and network management system;
- iii) the ground component uses the same designated portions of the frequency band as the associated operational MSS system;

*i)* that ITU-R has performed frequency sharing studies and has determined that the coexistence between independent systems in the MSS and systems in the mobile services in the same spectrum without harmful interference is not feasible in the same or adjacent geographical area,

## recognizing

*a)* that ITU-R has not performed studies on sharing, technical or regulatory issues with regard to integrated MSS and ground component systems, but that some administrations have performed such studies;

b) that the radionavigation-satellite service in the 1559-1610 MHz band and the radio astronomy service in the bands 1610.6-1613.8 MHz and 1660-1670 MHz need to be protected from harmful interference;

*c)* that the MSS needs to be protected from harmful interference that may be caused by the introduction of the ground component of Integrated Systems;

*d)* that Nos. **5.353A** and **5.357A** are applicable to MSS systems in different portions of the bands 1525-1559 MHz and 1626.5-1660.5 MHz with respect to the spectrum requirements and prioritization of communications for the Global Maritime Distress and Safety System and the aeronautical mobile-satellite (R) service,

## noting

*a)* that the combined wide-area and urban coverage capabilities of Integrated Systems may contribute to meeting the particular needs of developing countries such as is noted in Resolution **212** (**Rev.WRC-07**);

## 532

#### **REC206**

b) that some administrations that are planning to implement or are implementing Integrated Systems within their national territories have imposed limitations, in rules and authorization actions, on the e.i.r.p. density that the ground component of such systems may produce into bands allocated to the radionavigation-satellite service;

c) that there are a limited number of frequency bands allocated to the MSS, that these bands are already congested, and that the introduction of integrated ground components may in some instances make spectrum access for other MSS systems more difficult;

*d)* that administrations implementing Integrated Systems may provide, in bilateral consultations of administrations, information on system characteristics of the ground component,

#### recommends

to invite ITU-R to conduct studies, as appropriate, taking into account existing systems and those proposed to be used soon and the above *considering*, *recognizing* and *noting*,

#### invites administrations

to participate as necessary in the ITU-R studies taking into account recognizing a).

ADD COM4/426/1 (B19/413/30)

# RECOMMENDATION 207 (WRC-07)

# **Future IMT systems**

The World Radiocommunication Conference (Geneva, 2007),

## considering

*a)* that the future development of IMT is being studied by ITU-R in accordance with Recommendation ITU-R M.1645 and further Recommendations are to be developed for IMT-Advanced;

*b)* that the future development of IMT is foreseen to address the need for higher data rates than those of currently deployed IMT systems;

*c)* the need to define the requirements associated with ongoing enhancement of future IMT systems,

#### noting

*a)* the ongoing relevant studies by ITU-R on IMT-Advanced, in particular the outputs from Question ITU-R 229-1/8;

b) the need to take into consideration requirements of applications of other services,

#### recommends

to invite ITU-R to study as necessary technical, operational and spectrum related issues to meet the objectives of future IMT systems.

MOD COM6/341/24 (B14/365/51) (R7/411/227)

## RECOMMENDATION 608 (Rev.WRC-07)

# Guidelines for consultation meetings established in Resolution 609 (Rev.WRC-07)

The World Radiocommunication Conference (Geneva, 2007),

#### considering

*a)* that in accordance with the Radio Regulations (RR), the band 960-1215 MHz is allocated on a primary basis to the aeronautical radionavigation service (ARNS) in all the ITU Regions;

b) that WRC-2000 introduced a co-primary allocation for the radionavigation-satellite service (RNSS) in the frequency band 1164-1215 MHz (subject to the conditions specified under No. **5.328A**), with a provisional limit on the aggregate power flux-density (pfd) produced by all the space stations within all radionavigation-satellite systems at the Earth's surface of  $-115 \text{ dB}(\text{W/m}^2)$  in any 1 MHz band for all angles of arrival;

c) that WRC-03 revised this provisional limit and decided that the level of  $-121.5 \text{ dB}(\text{W/m}^2)$  in any 1 MHz for the aggregate equivalent pfd (epfd) applying for all the space stations within all RNSS systems, taking into account the reference worst-case ARNS system antenna characteristics described in Annex 2 of Recommendation ITU-R M.1642-2, is adequate to ensure the protection of the ARNS in the band 1164-1215 MHz;

*d)* that WRC-03 decided that to achieve the objectives in *resolves* 1 and 2 of Resolution **609** (**Rev.WRC-07**), administrations operating or planning to operate RNSS systems will need to agree cooperatively through consultation meetings to achieve the level of protection for ARNS systems, and shall establish mechanisms to ensure that all potential RNSS system operators are given full visibility of the process but that only real systems are taken into account in the calculation of the aggregate epfd,

#### recommends

1 that in the implementation of *resolves* 5 of Resolution **609** (**Rev.WRC-07**), in the frequency band 1164-1215 MHz, the maximum pfd produced at the surface of the Earth by emissions from a space station in the RNSS, for all angles of arrival, should not exceed  $-129 \text{ dB}(W/m^2)$  in any 1 MHz band under free space propagation conditions;

2 that the RNSS characteristics listed in the Annex 1, used when applying the methodology contained in Recommendation ITU-R M.1642-2, as well as the calculated aggregate epfd in  $dB(W/m^2)$  in each 1 MHz in the range 1164-1215 MHz, should be made available in electronic format by the consultation meetings.

# ANNEX 1 TO RECOMMENDATION 608 (Rev.WRC-07)

# List of RNSS system characteristics and format of the result of the aggregate epfd calculation to be provided to the Radiocommunication Bureau for publication for information

ADD COM4/318/4 (B11/329/44) (R6/410/83)

# **RECOMMENDATION 724 (WRC-07)**

# Use by civil aviation of frequency allocations on a primary basis to the fixed-satellite service

The World Radiocommunication Conference (Geneva, 2007),

#### considering

*a)* that remote and rural areas often still lack a terrestrial communication infrastructure that meets the evolving requirements of modern civil aviation;

*b)* that the cost of providing and maintaining such an infrastructure could be expensive, particularly in remote regions;

*c)* that satellite communication systems operating in the fixed-satellite service (FSS) may be the only medium to satisfy the requirements of the International Civil Aviation Organization's (ICAO) communication, navigation, surveillance and air traffic management (CNS/ATM) systems, where an adequate terrestrial communication infrastructure is not available;

*d)* that the use of VSAT systems, operating in the FSS and being deployed on a large scale in aeronautical communications, has the potential to significantly enhance communications between air traffic control centres as well as with remote aeronautical stations;

*e)* that establishing and utilizing satellite communication systems for civil aviation would also bring benefits for developing countries and countries with remote and rural areas by enabling the use of VSAT systems for non-aeronautical communications;

*f*) that in the cases identified in *considering e*) it is necessary to draw attention to the importance of aeronautical communications as opposed to non-aeronautical communications,

noting

*a)* that the FSS is not a safety service;

b) that Resolution **20** (**Rev.WRC-03**) resolves to instruct the Secretary-General "to encourage ICAO to continue its assistance to developing countries which are endeavouring to improve their aeronautical telecommunications ...",

#### recommends

1 that administrations, in particular in developing countries and in countries with remote and rural areas, recognize the importance of VSAT operations to the modernization of civil aviation telecommunications systems and encourage the implementation of VSAT systems that could support both aeronautical and other communication requirements;

2 that administrations in developing countries be encouraged, to the maximum extent possible and as necessary, to expedite the authorization process to enable aeronautical communications using VSAT technology;

3 that arrangements should be made to provide for urgent service restoration or alternative routing in case of a disruption of a VSAT link associated with the aeronautical communications;

4 that administrations implementing VSAT systems in accordance with *recommends* 1 to 3 should do so in satellite networks operating in frequency bands with a primary allocation to the satellite services;

5 to invite ICAO, noting Resolution **20** (**Rev.WRC-03**), to continue its assistance to developing countries to improve their aeronautical telecommunications, including interoperability of VSAT networks, and provide guidance to developing countries on how they could best use VSAT technology for this purpose,

## requests the Secretary-General

to bring this Recommendation to the attention of ICAO.



Printed in Switzerland Geneva, 2008 ISBN 92-61-12201-9